

DESIGNATION	PROJECT DESCRIPTION
1800082	US 31 FROM SOUTH MAIN STREET TO ISRAEL LANE
1800272	US 31 AT CANARY DITCH, 1.30 MILE NORTH OF SR 44, STRUCTURE 031-41-10392
2001610	US 31 AT YOUNG'S CREEK, STRUCTURE 031-41-7875

INDIANA DEPARTMENT OF TRANSPORTATION



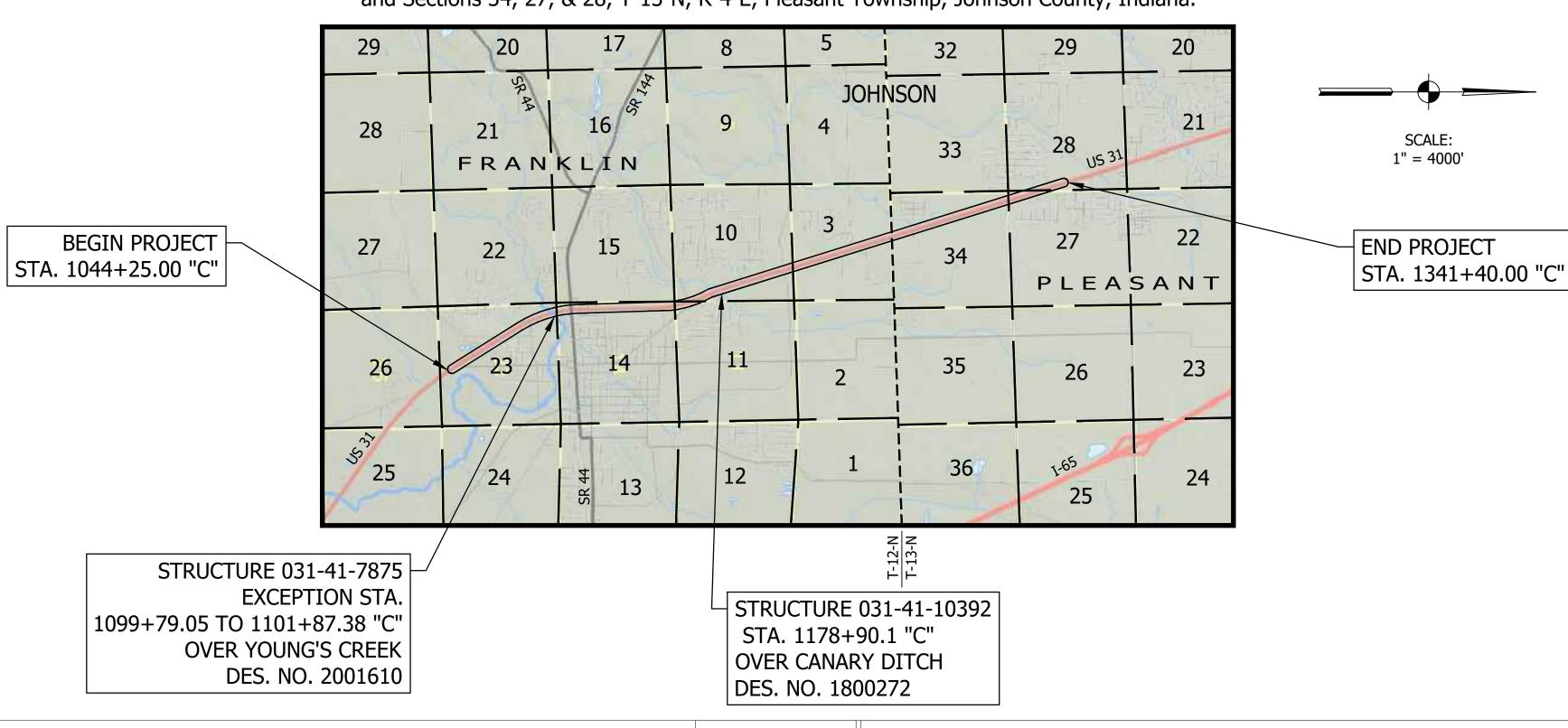
ROAD PLANS US 31

FROM RP 90+19 TO RP 95+51

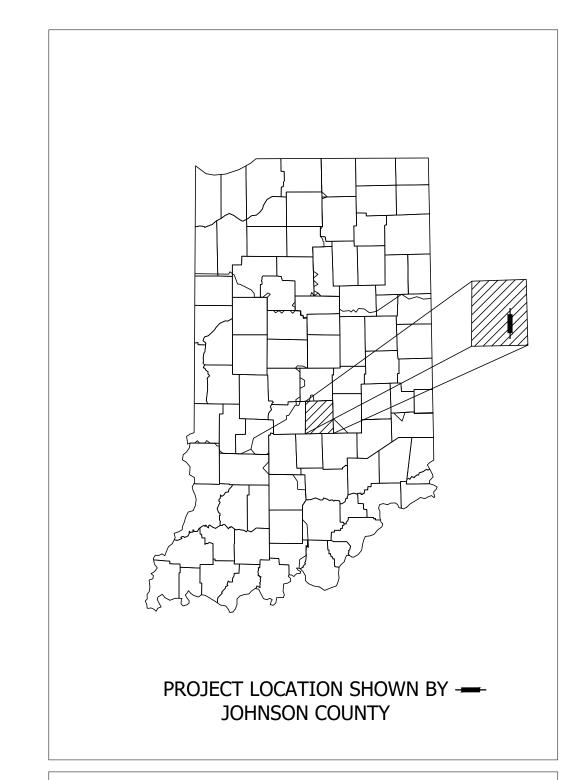
PROJECT NO. 1800082 PE 1800082 R/W 1800082 CONSTR

Project Description

Improvement of Functionality and Safety of US 31 Corridor from South Main Street to Israel Lane. Located in Sections 23, 15, 14, 11, 10, & 3, T-12-N, R-4-E, Franklin Township, and Sections 34, 27, & 28, T-13-N, R-4-E, Pleasant Township, Johnson County, Indiana.



TRAFFIC DATA	US 31		
A.A.D.T. (2019)	31,479 V.P.D.		
A.A.D.T. (2043)	34,781 V.P.D.		
D.H.V (2043)	3,235 V.P.H.		
DIRECTIONAL DISTRIBUTION	49% POS.		
TRUCKS	9% A.A.D.T.		
	5% D.H.V.		
DESIGN DATA			
DESIGN SPEED	40 to 45 M.P.H.		
PROJECT DESIGN CRITERIA	3R NON FREEWAY		
FUNCTIONAL CLASSIFICATION	OTHER PRINCIPAL ARTERIAL		
RURAL/URBAN	URBAN (INTERMEDIATE)		
TERRAIN	LEVEL		
ACCECC CONTROL	NONE		



BEGIN LATITUDE: 39°27'53" N LONGITUDE: 86°03'16" W END LATITUDE: 39°32'26" N LONGITUDE: 86°05'00" W

	<u>US 31</u>
GROSS LENGTH:	5.63 MI.
ROAD LENGTH:	5.59 MI.
BRIDGE LENGTH:	0.04 MI.
MAX. GRADE:	2.40 % (Exist.)

STAGE 2 PLANS JUNE 2021

INDIANA DEPARTMENT OF TRANSPORTATION STANDARD SPECIFICATIONS DATED 2022 TO BE USED WITH THESE PLANS

	D	DESIGNATION		
		1800082		
SURVEY BOOK	SHEETS			
	1	of	294	
CONTRACT		PROJECT		
R-41481		1800082		

PLANS PREPARED BY



TRANSPORTATION &
DEVELOPMENT CONSULTANTS

3417 SHERMAN DRIVE
BEECH GROVE, IN 46107

(317) 780-1555
CROSSROADENGINEERS.COM

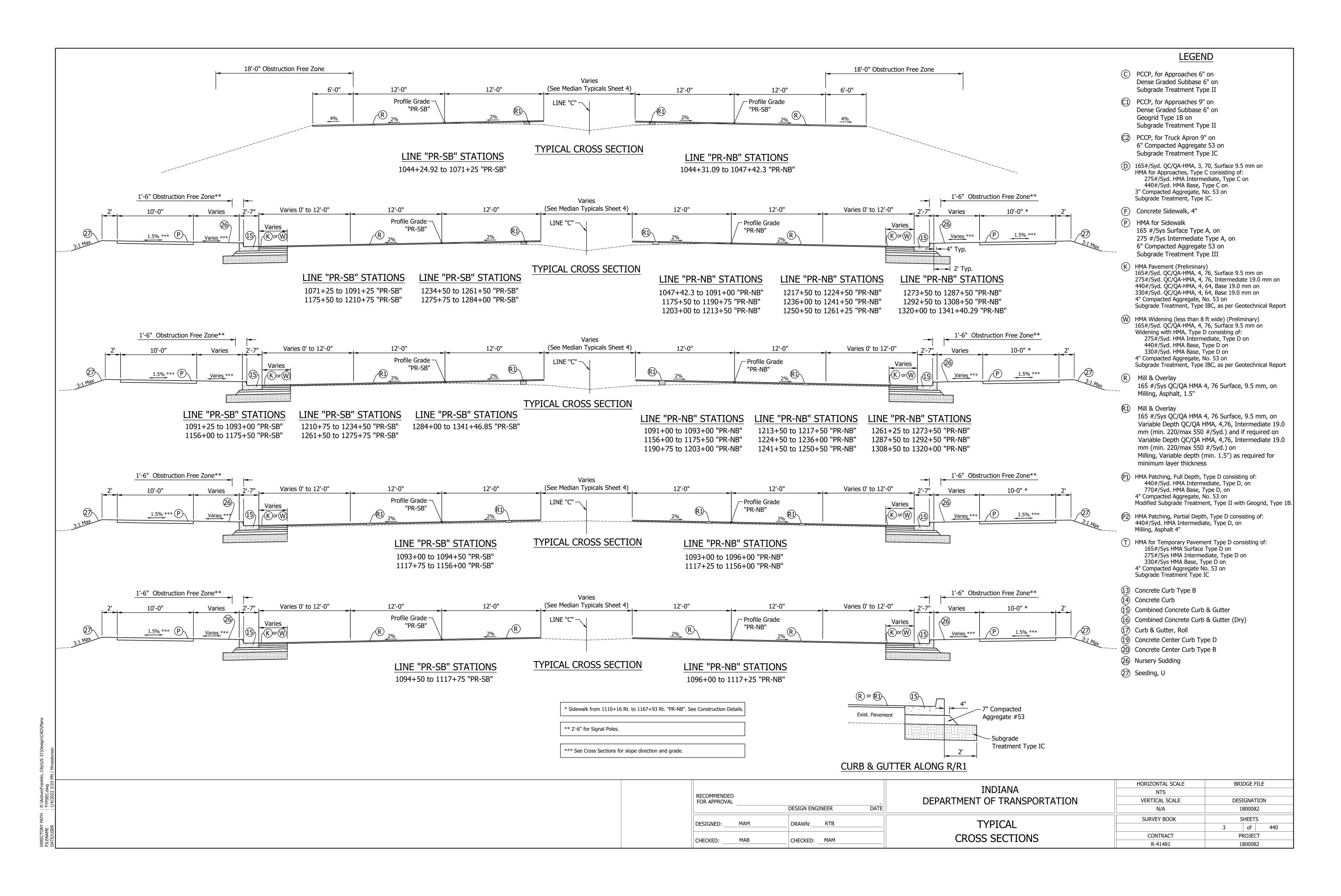
PLANS PREPARED BY: CROSSROAD ENGINEERS, P.C. (317) 780-1555
PHONE NUMBER

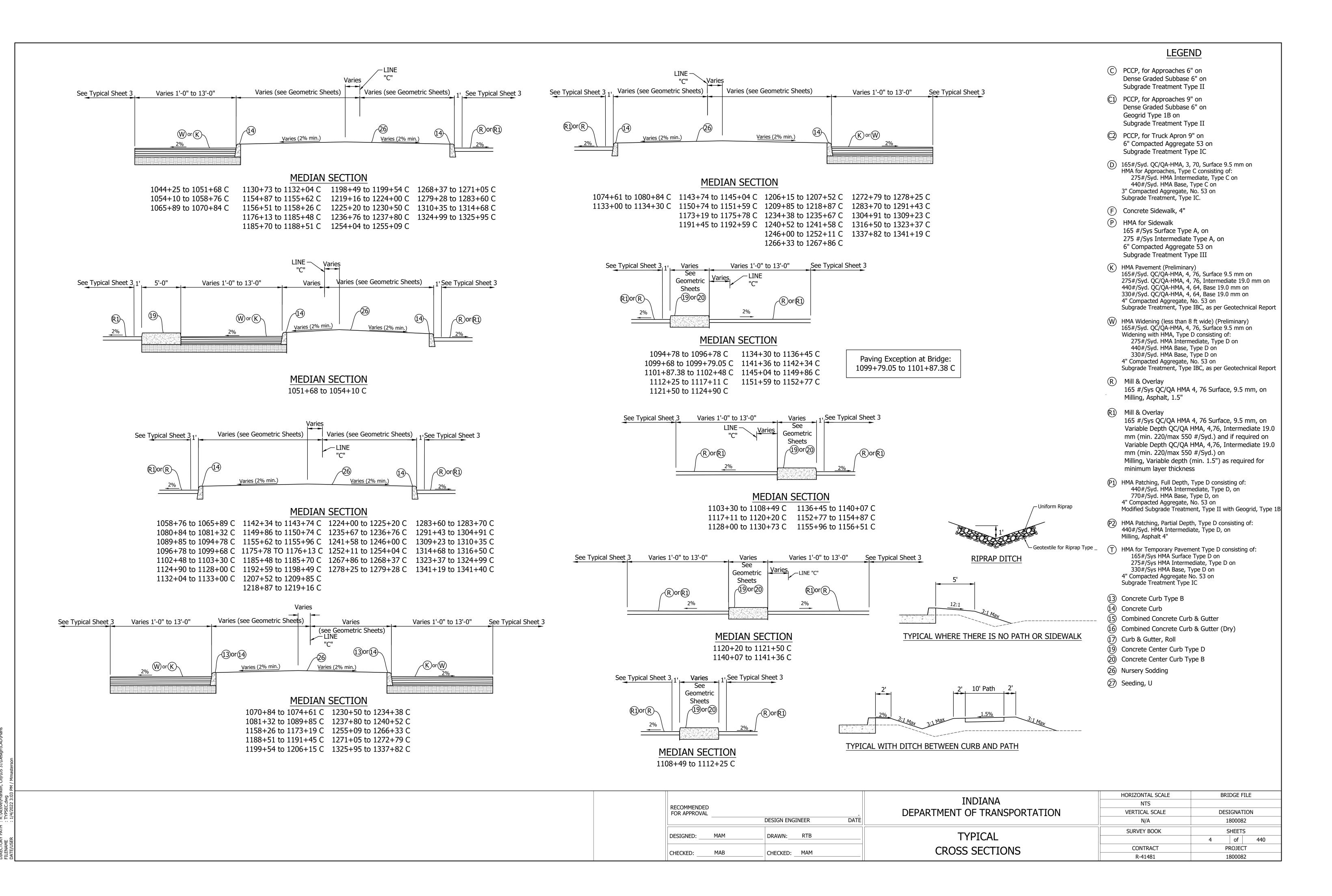
CERTIFIED BY:

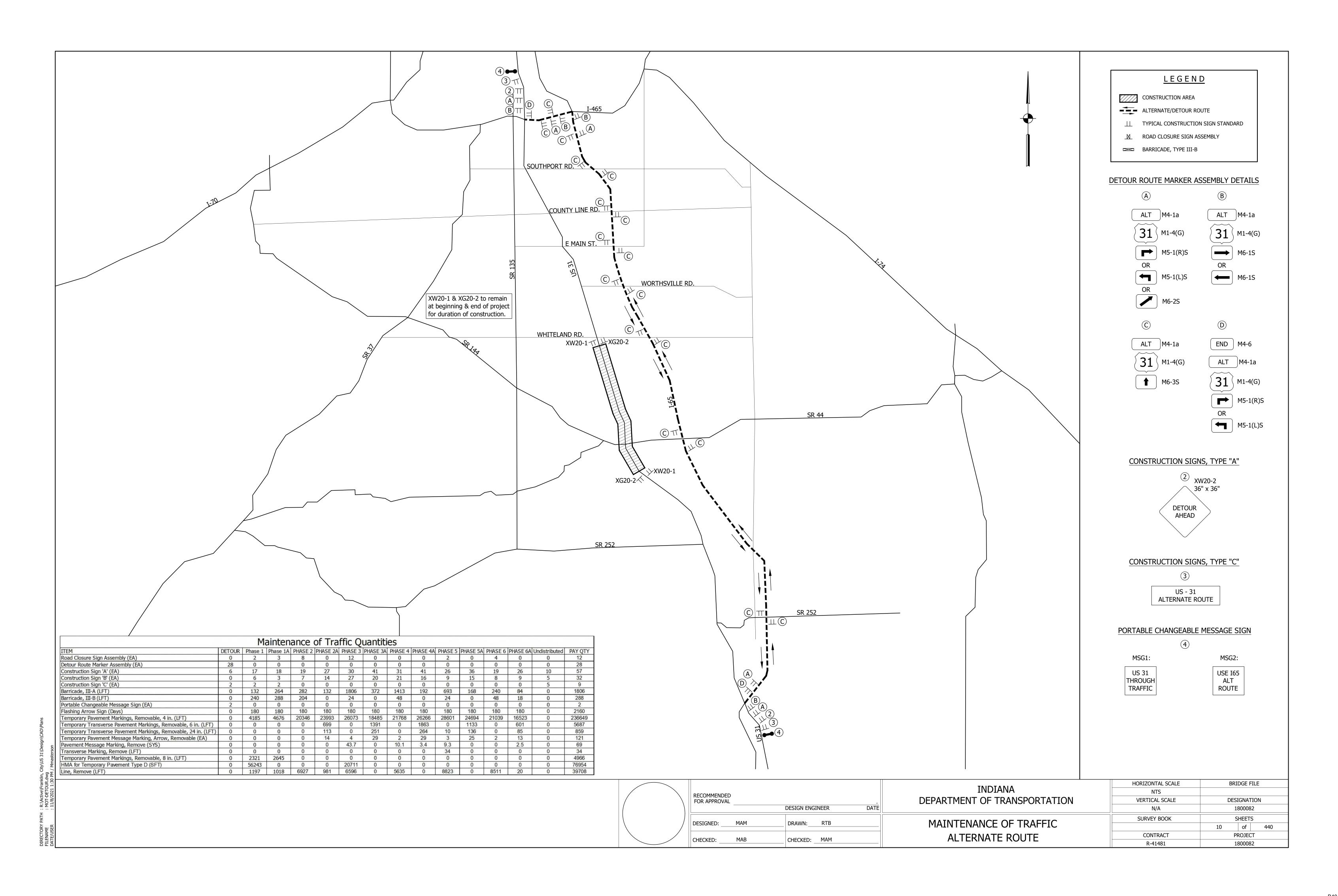
APPROVED FOR LETTING:

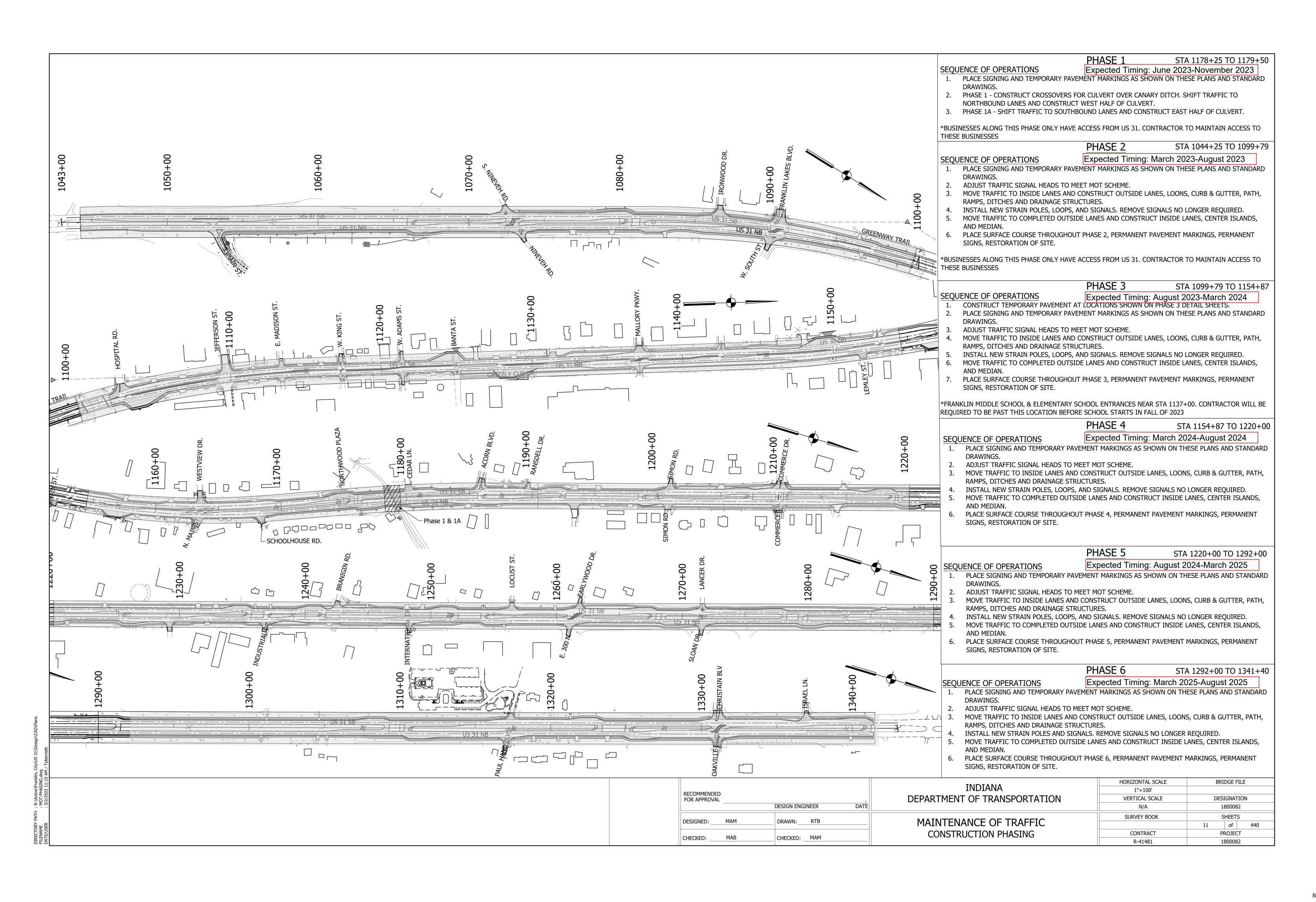
INDIANA DEPARTMENT OF TRANSPORTATION

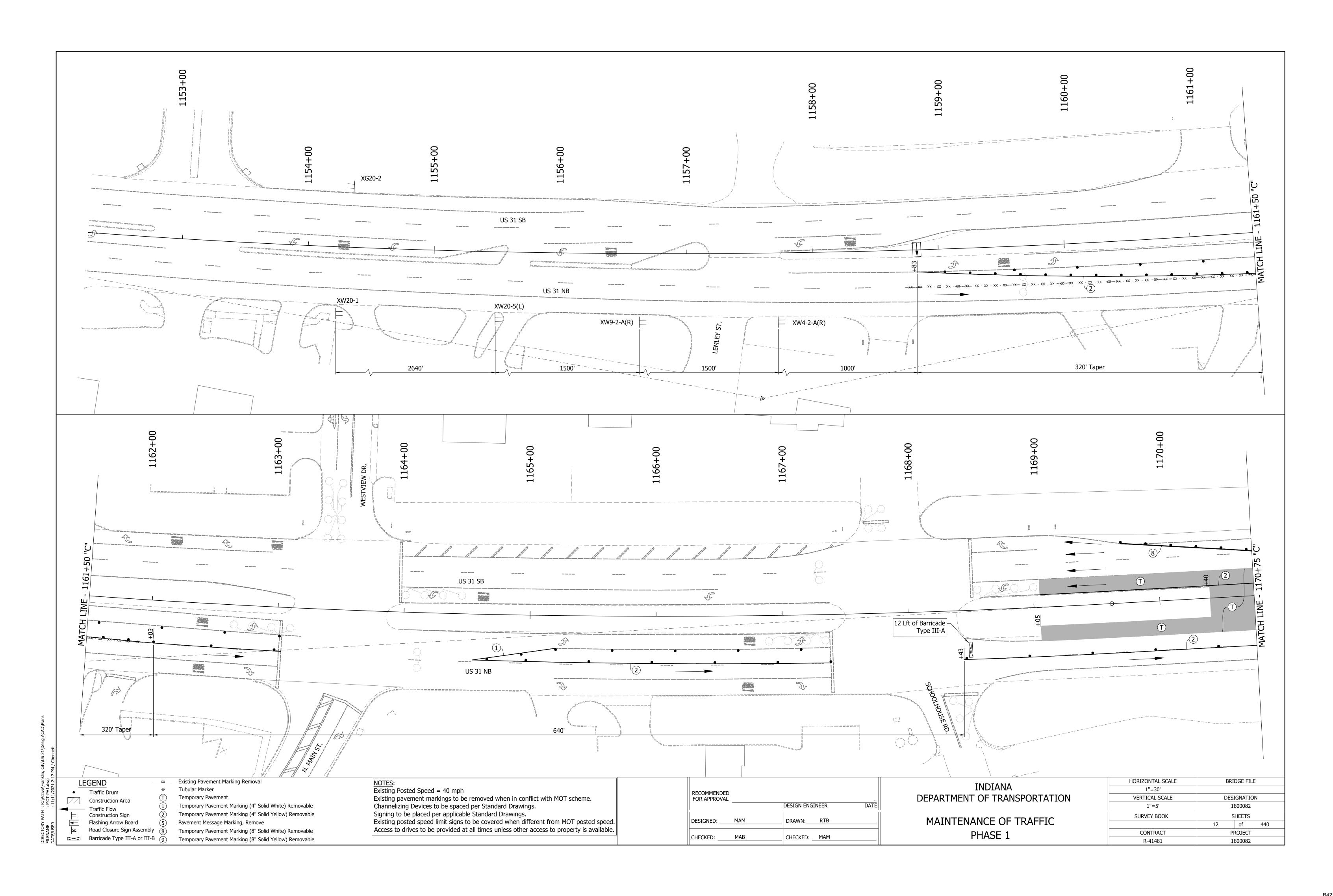
DATE

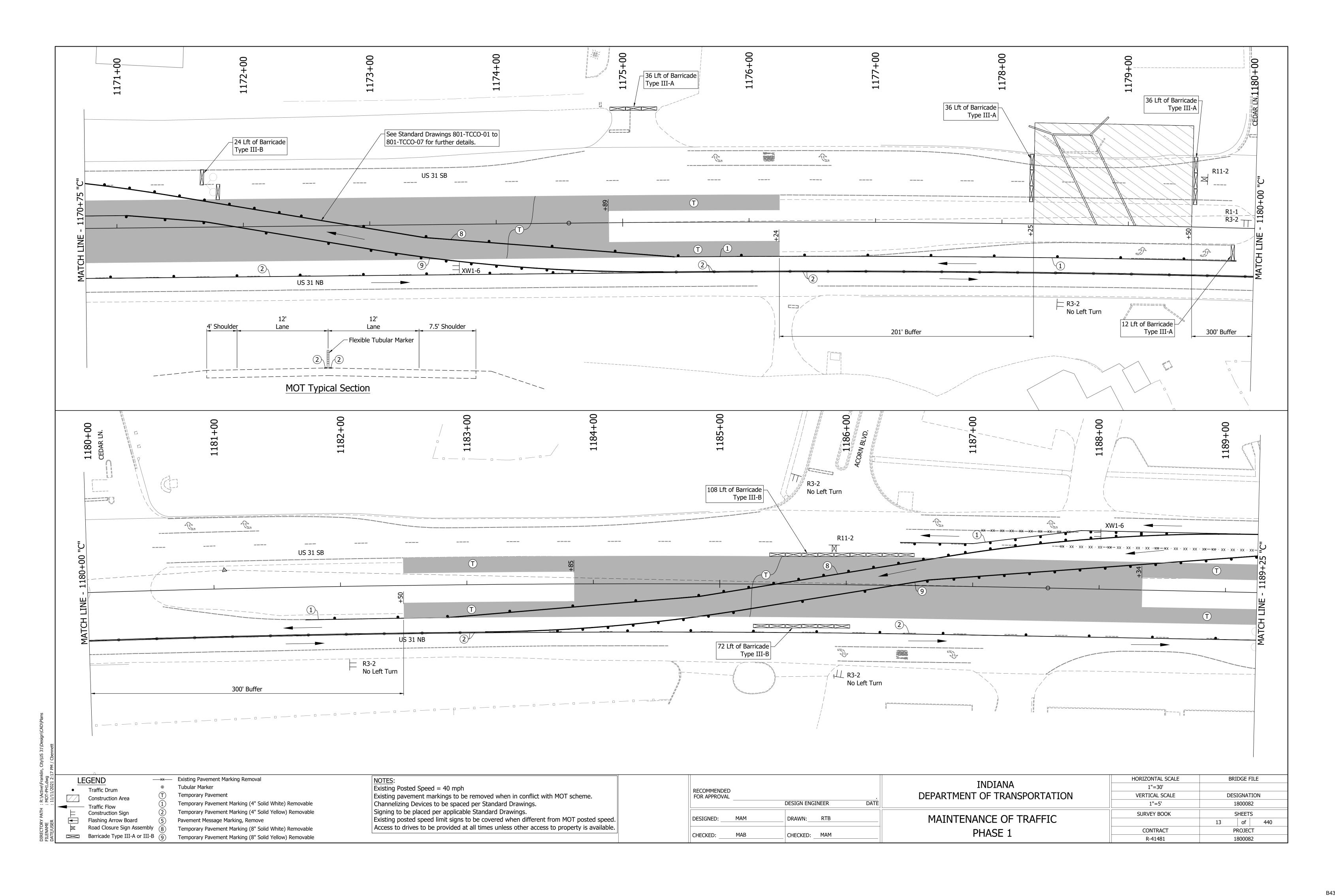


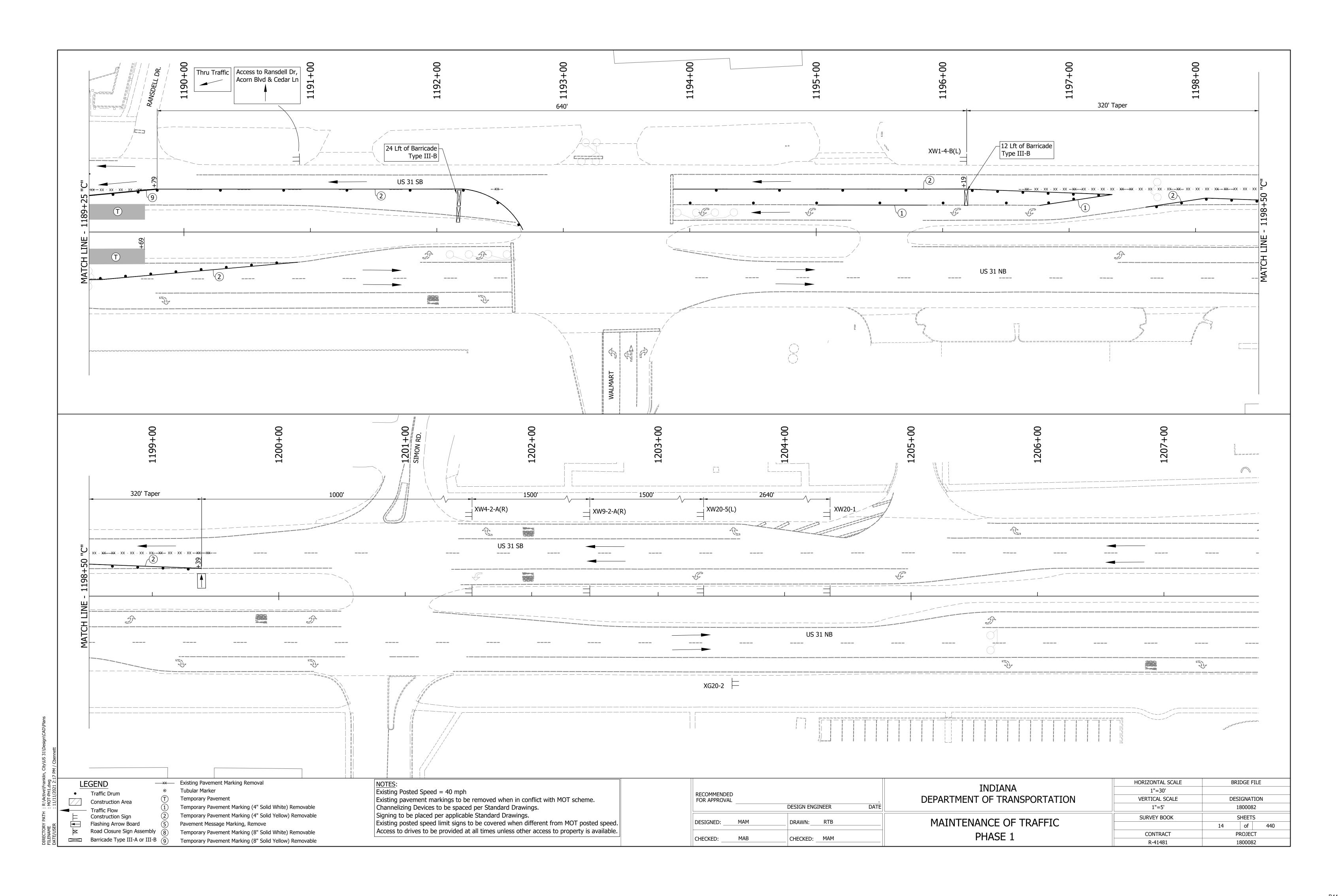


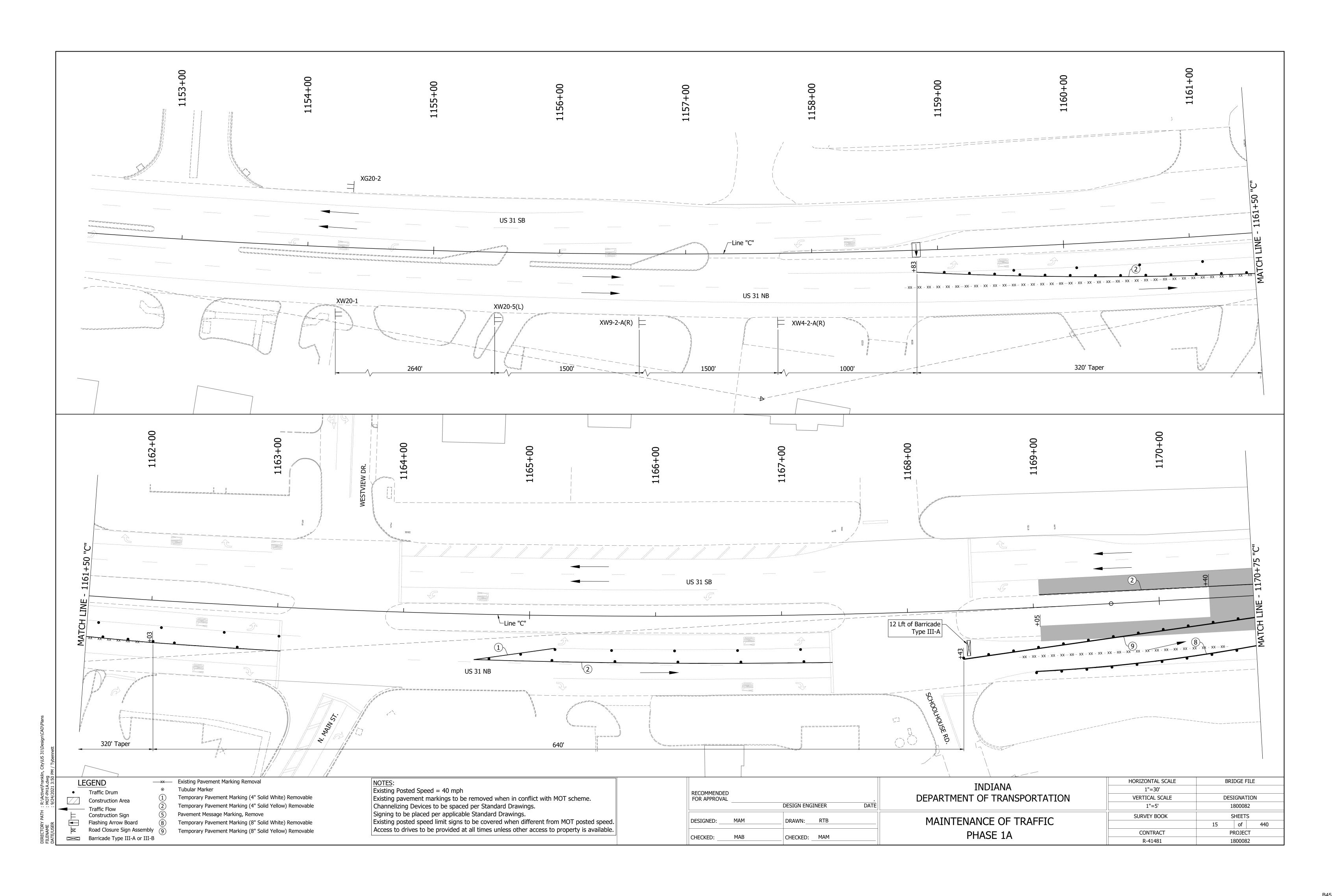


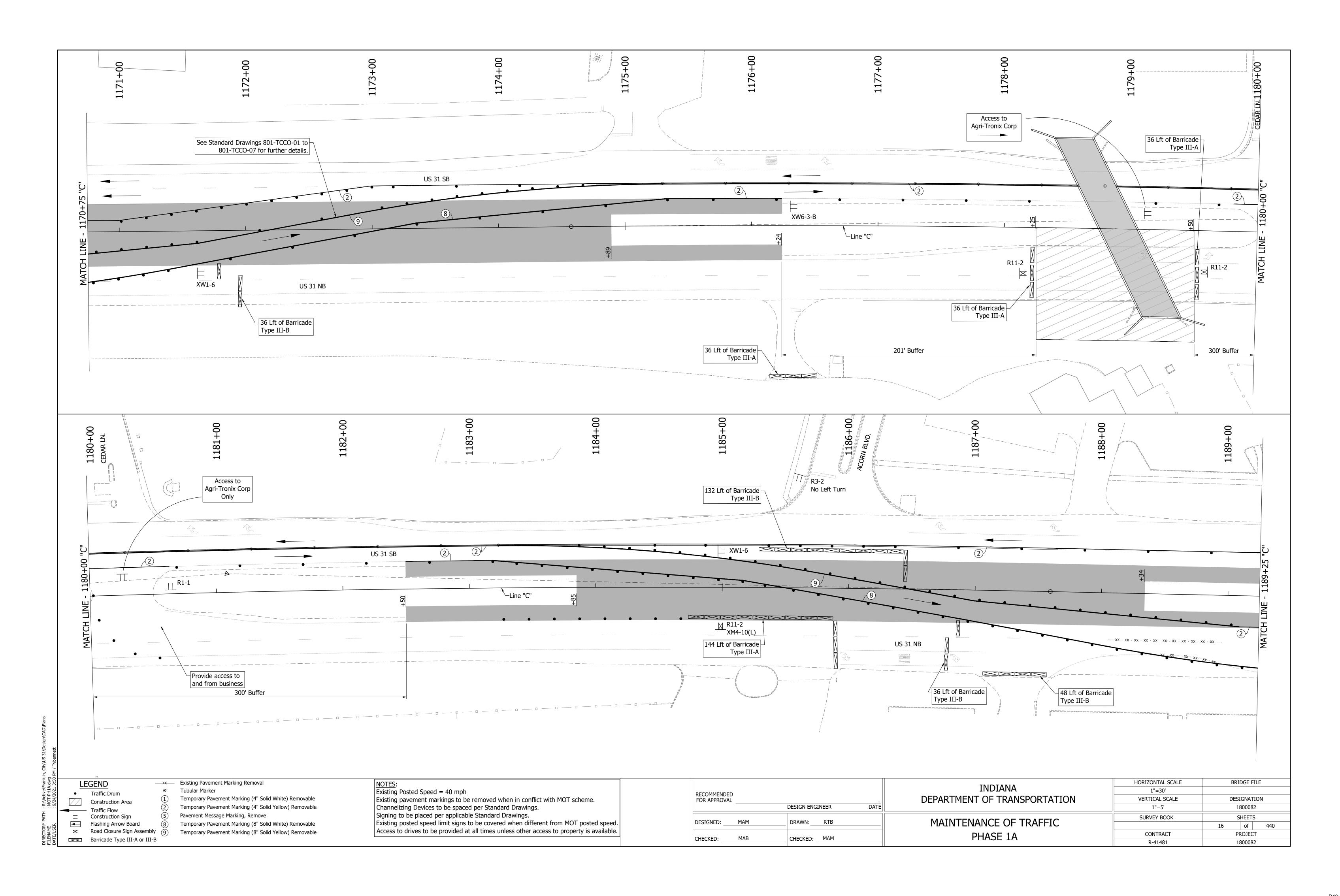


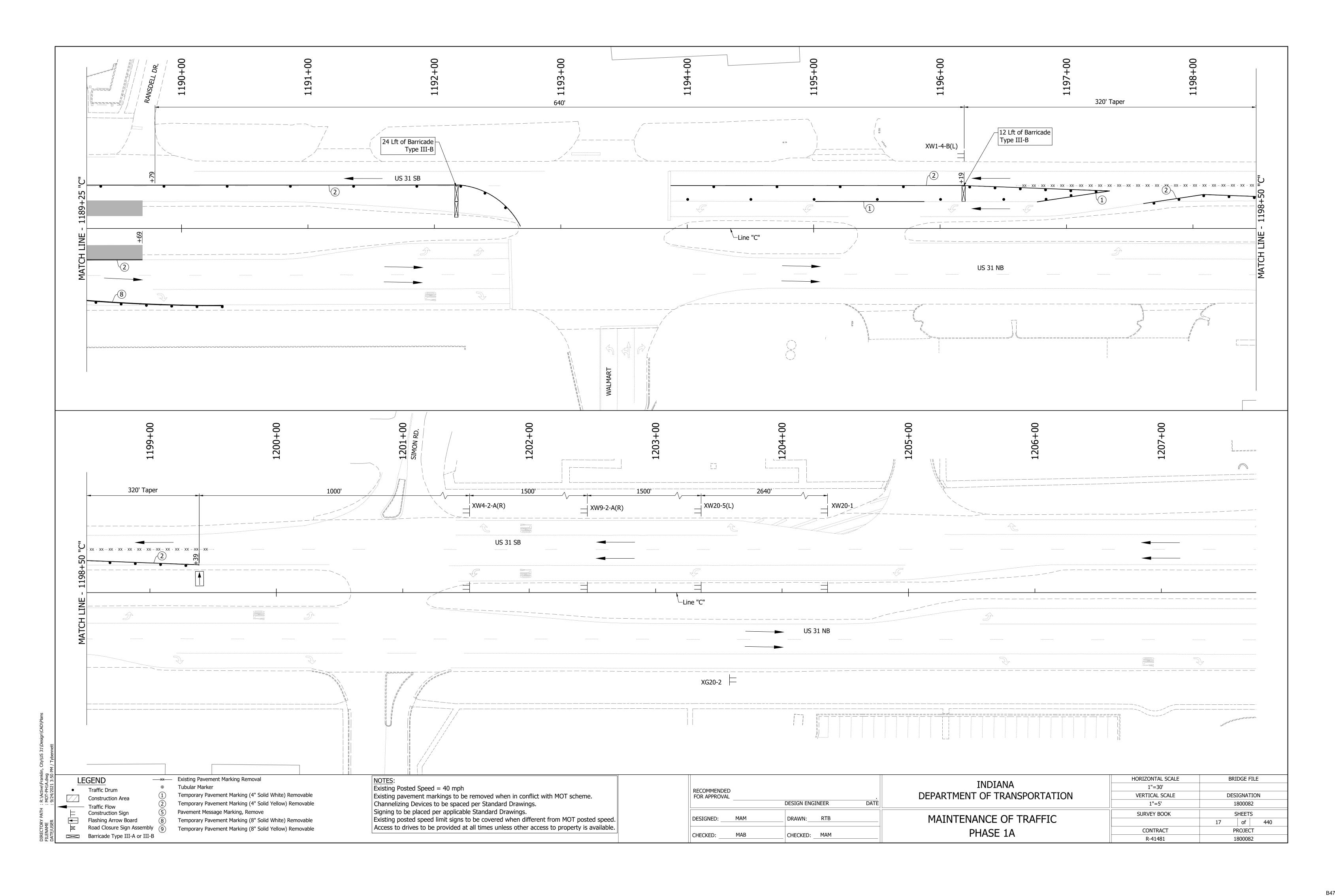


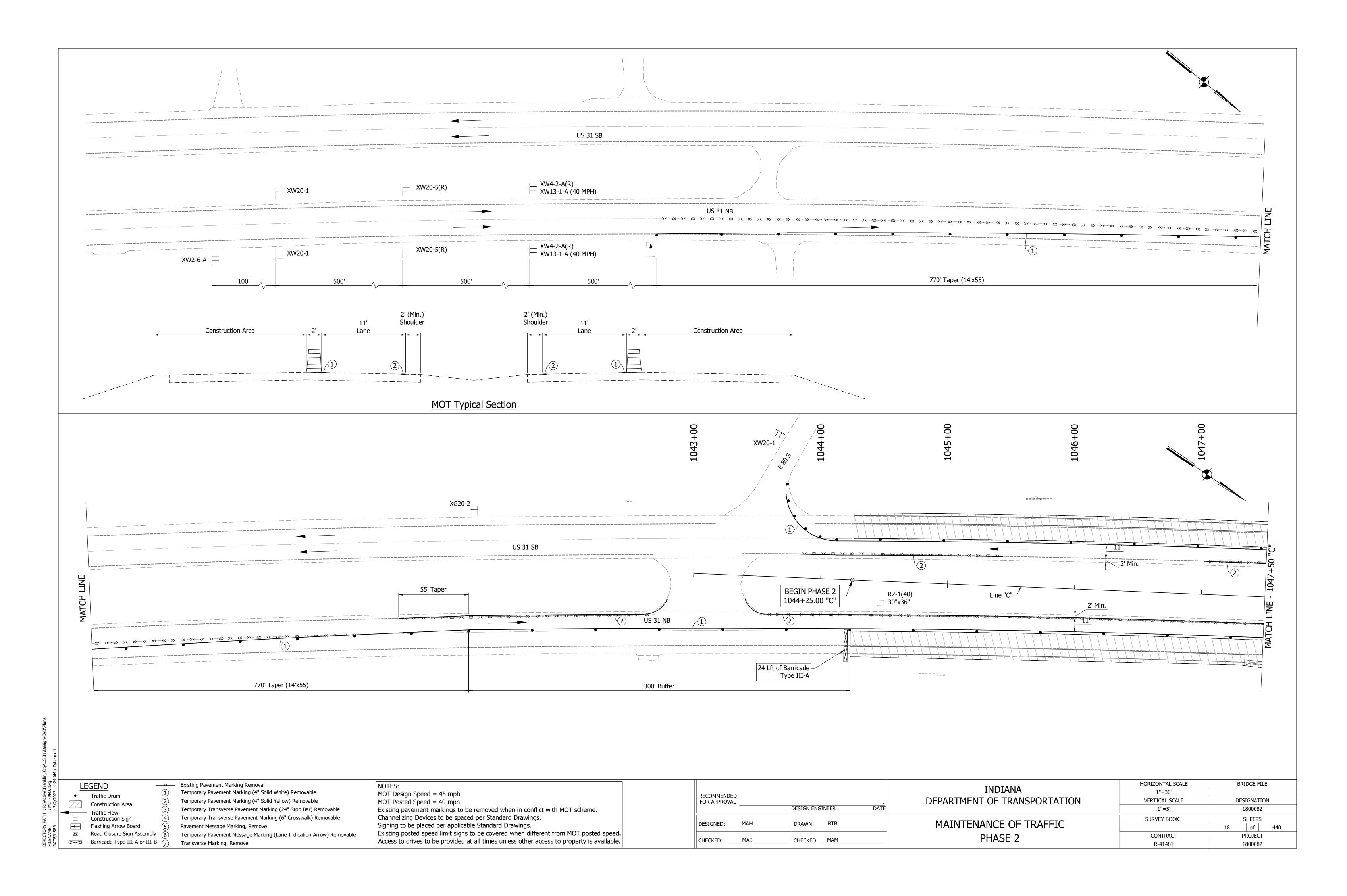


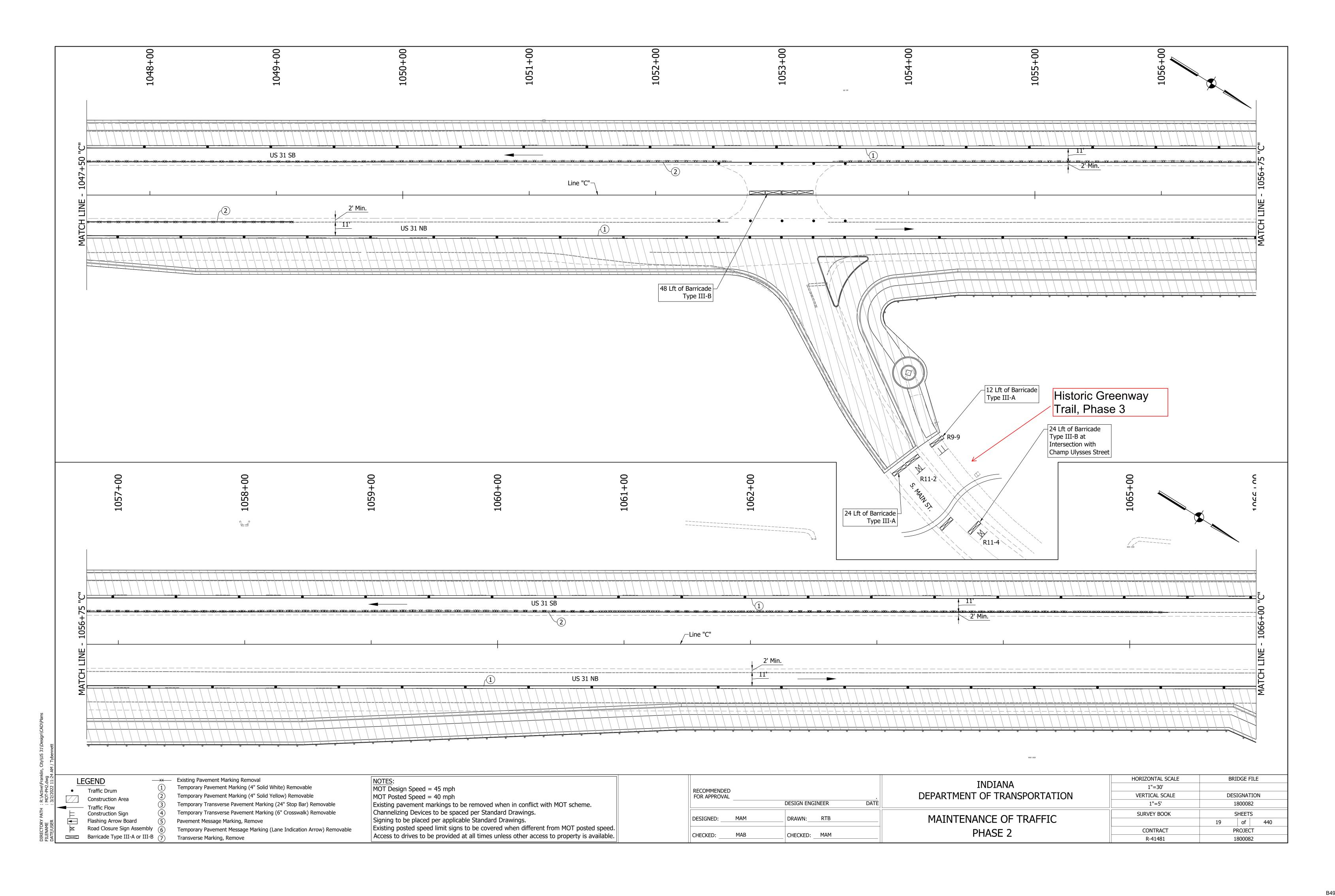


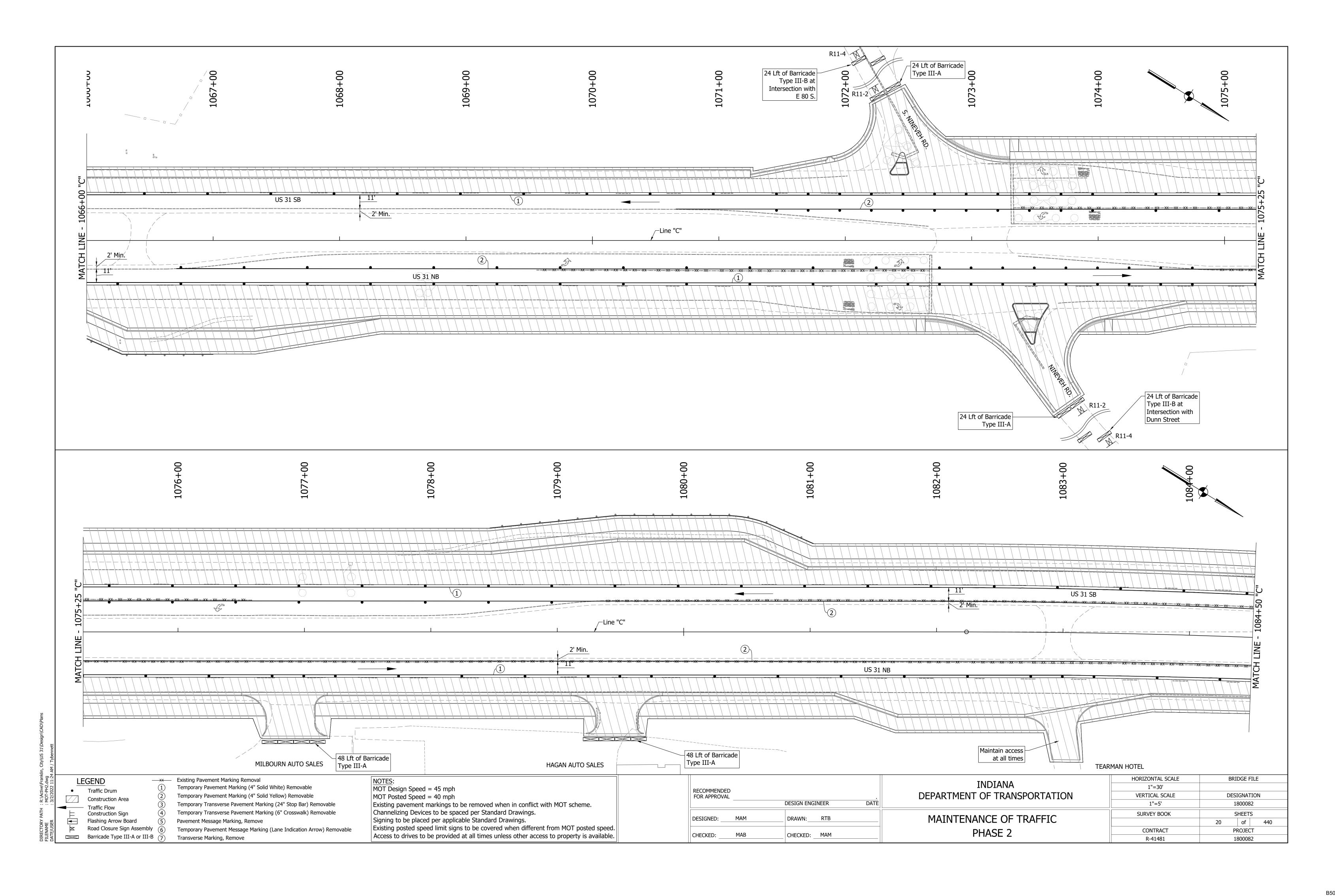


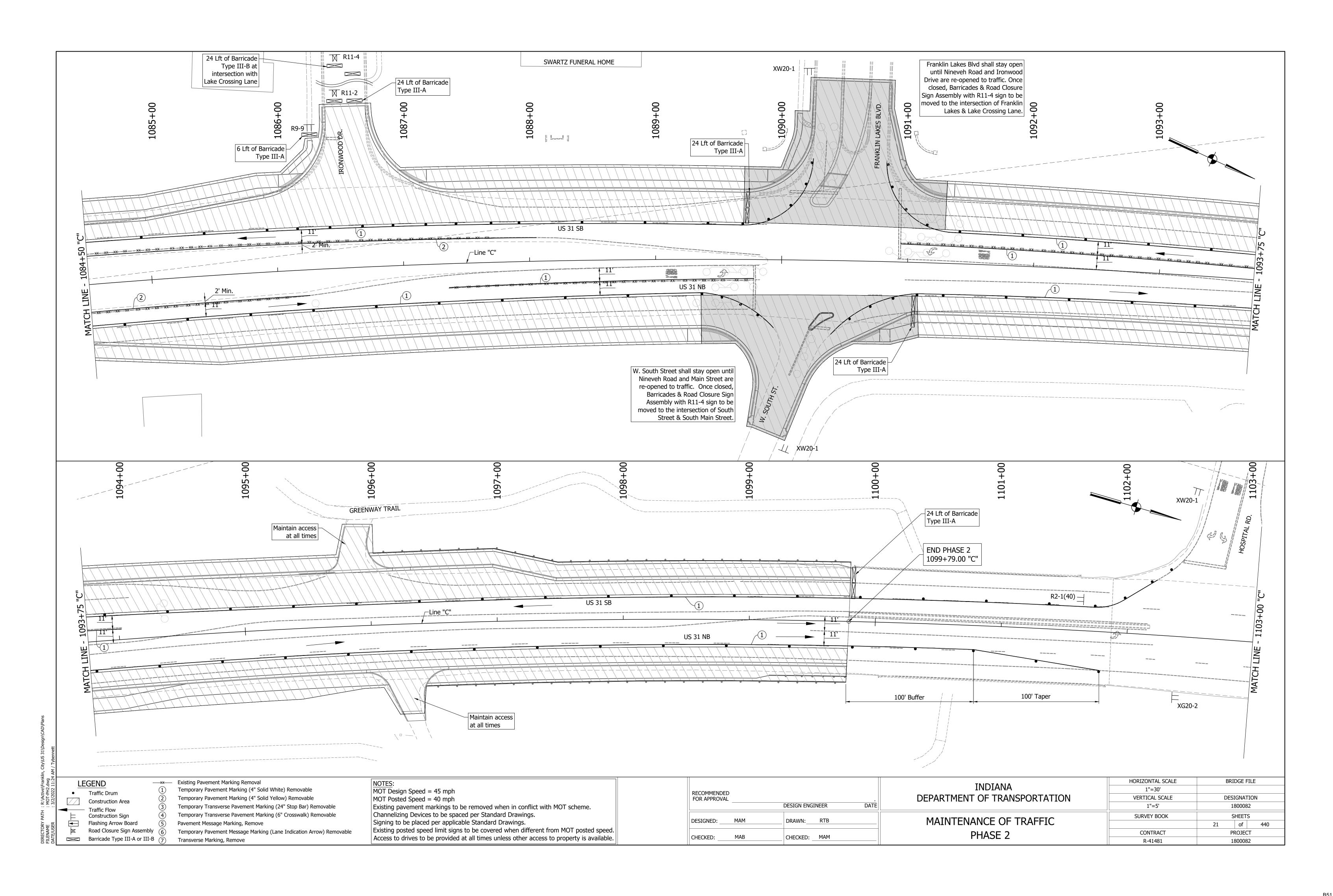


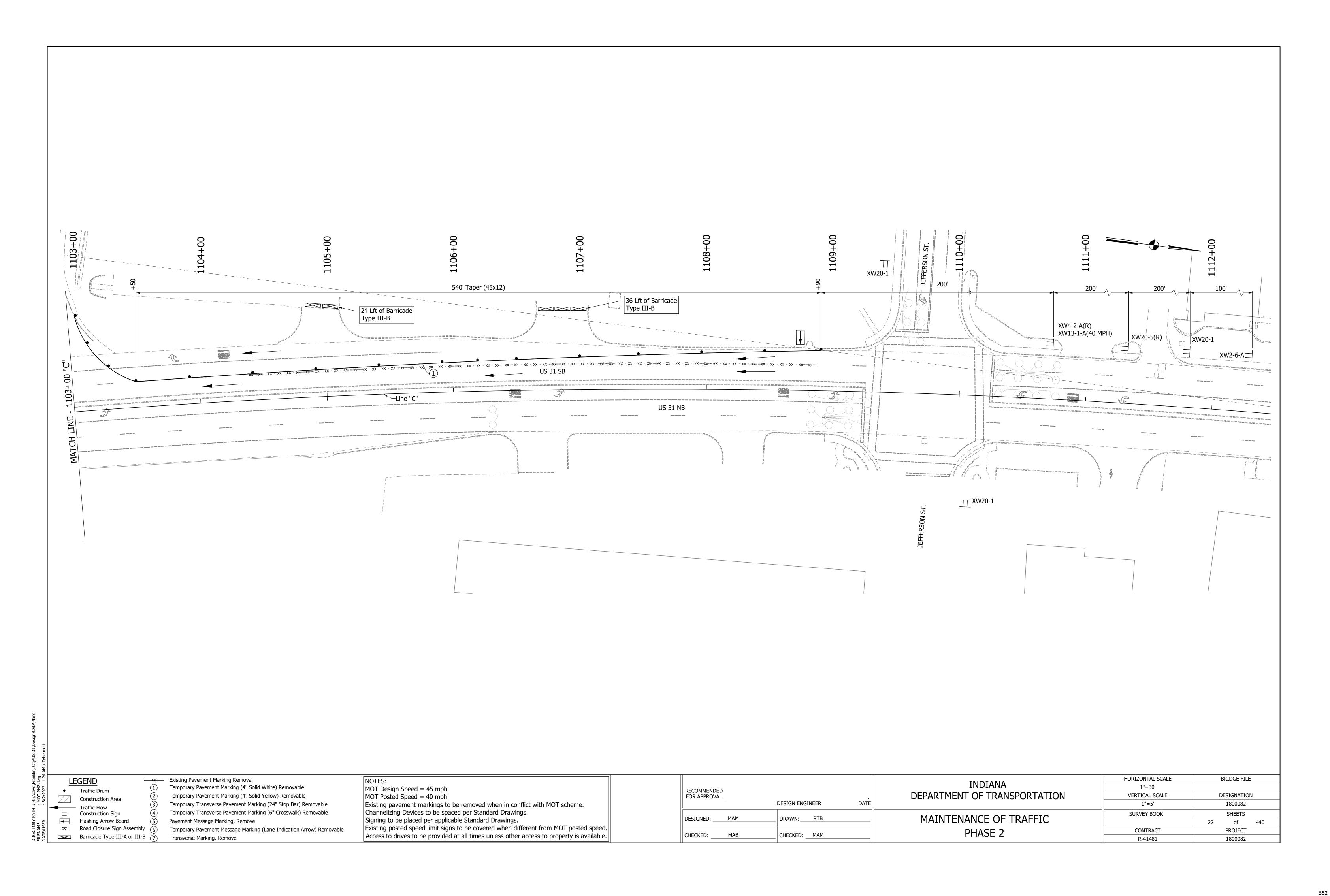


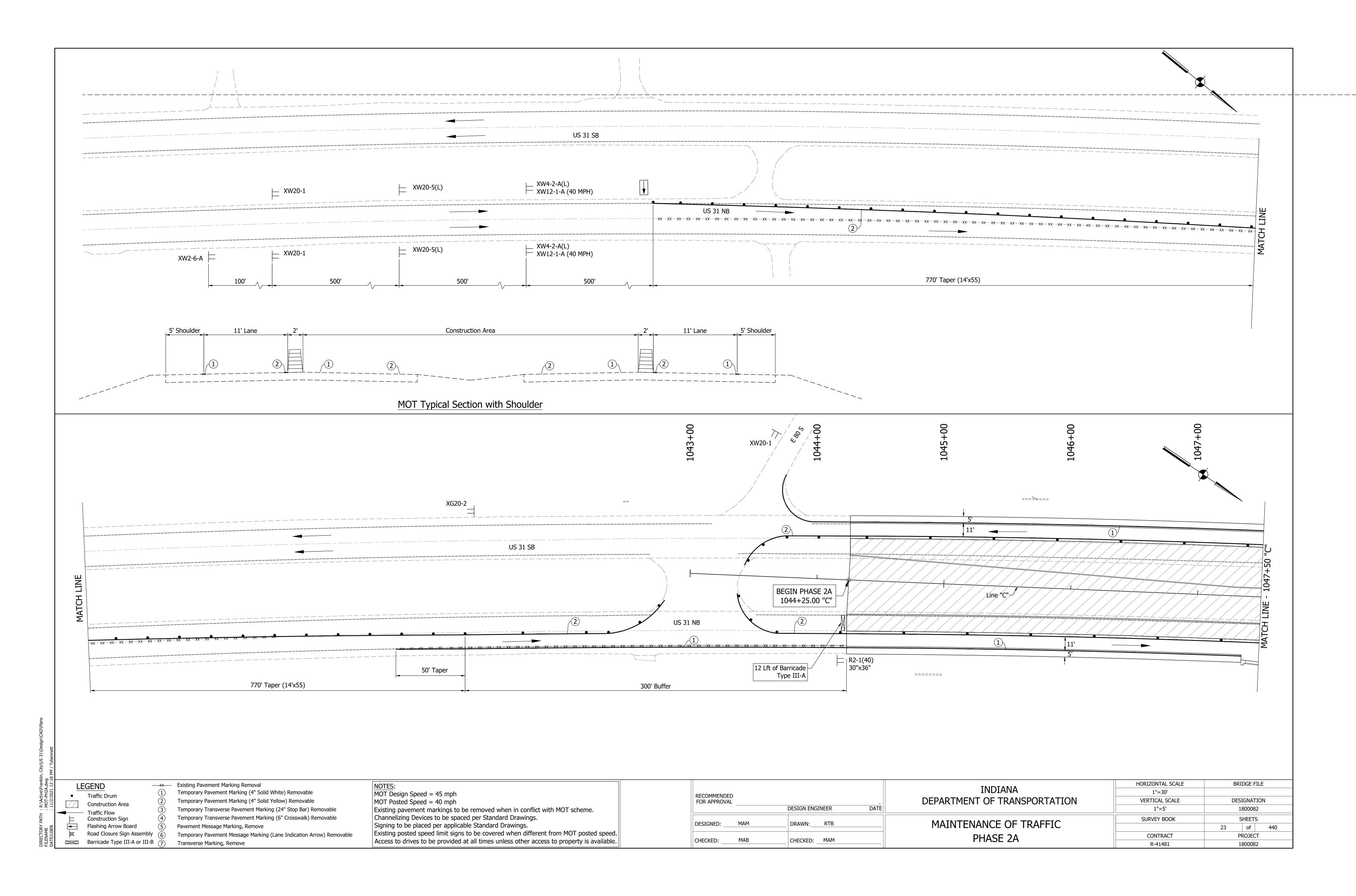


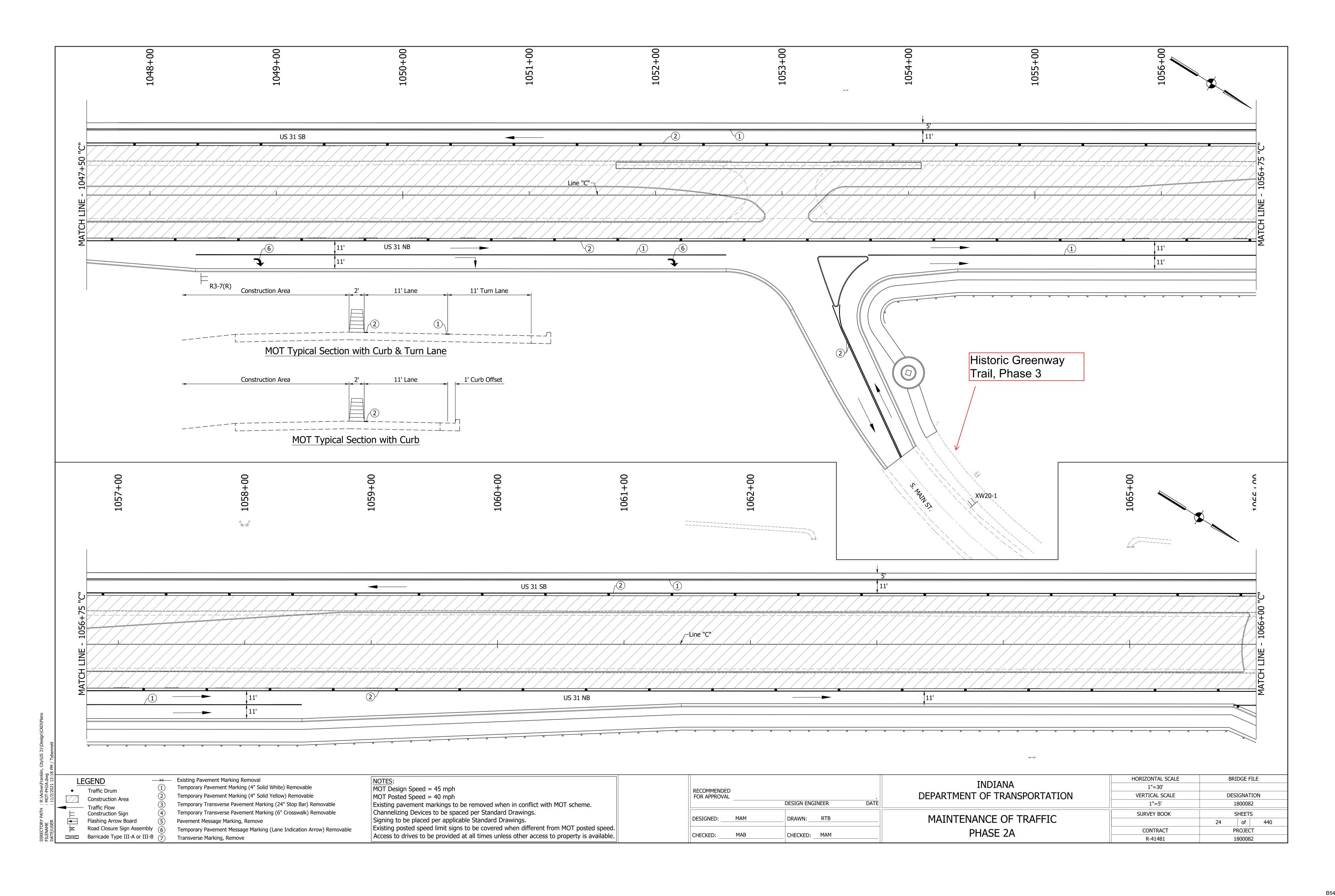


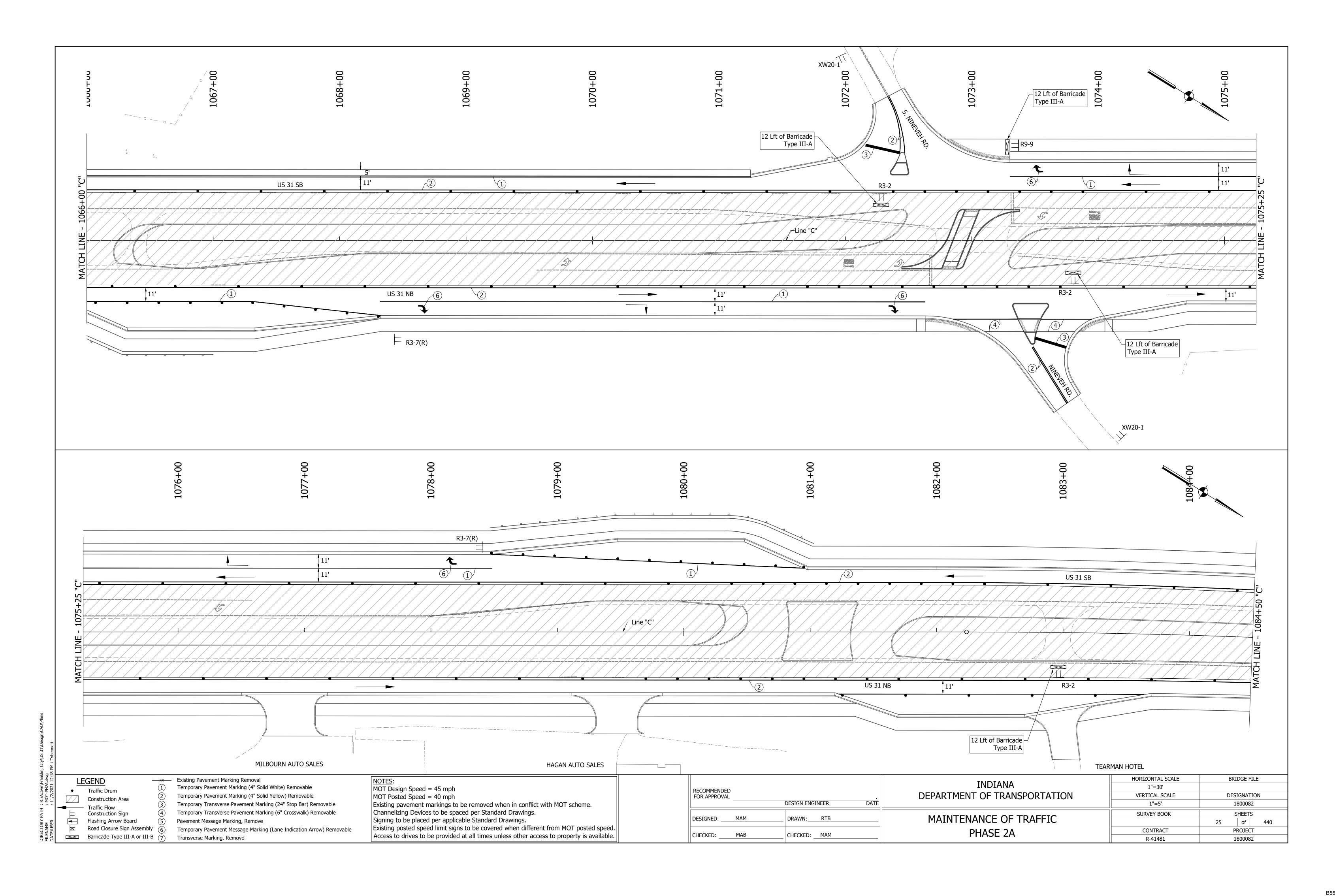


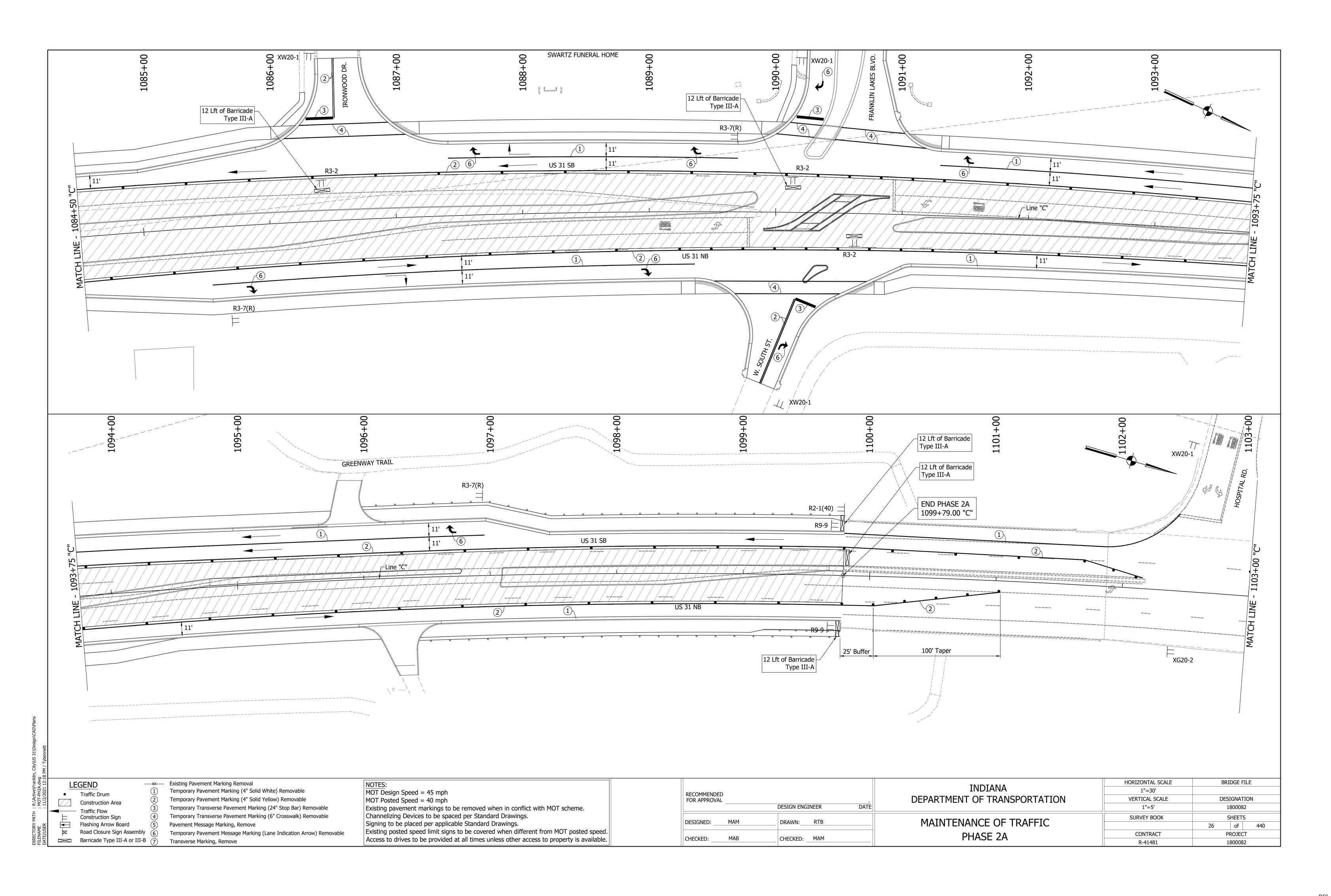


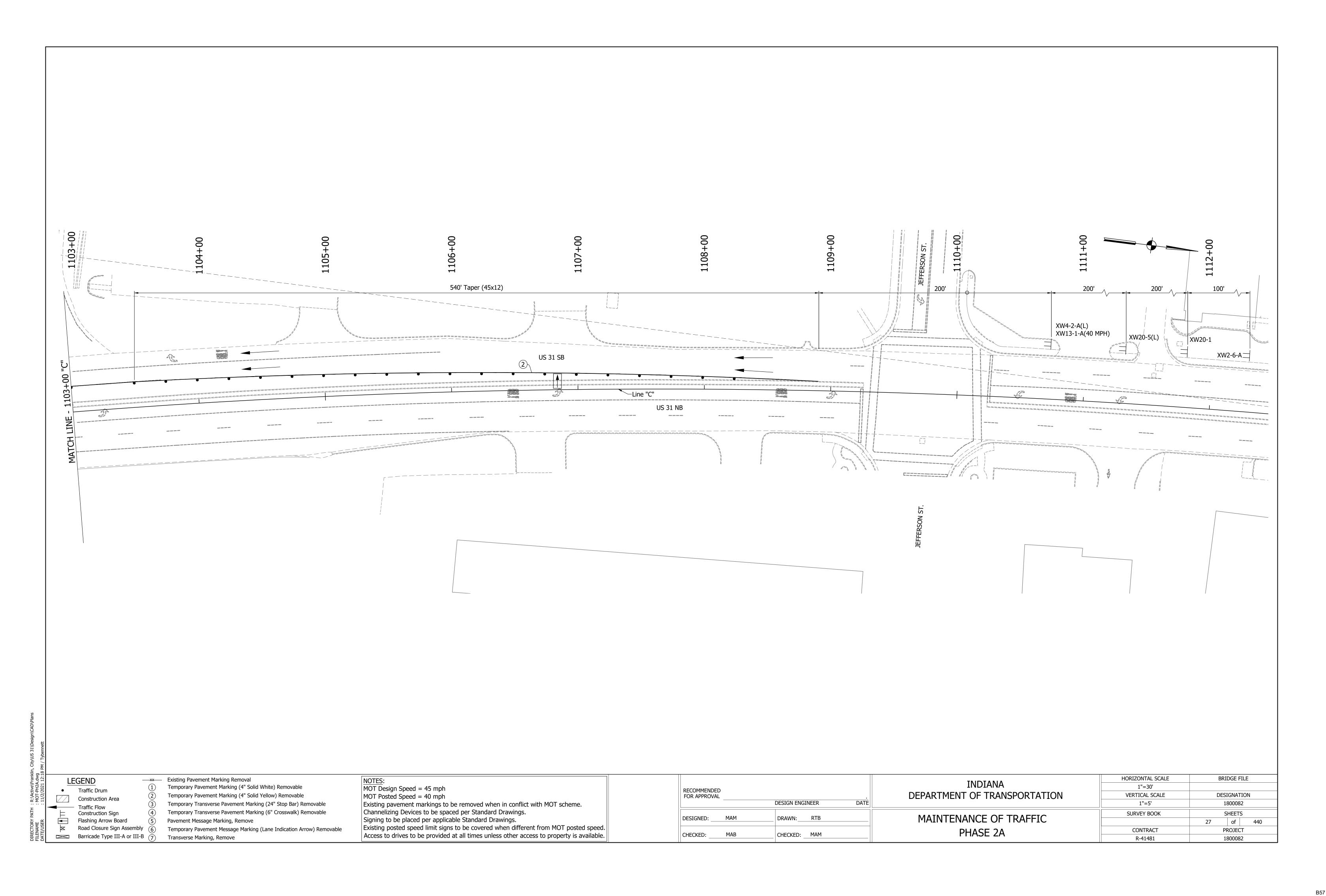


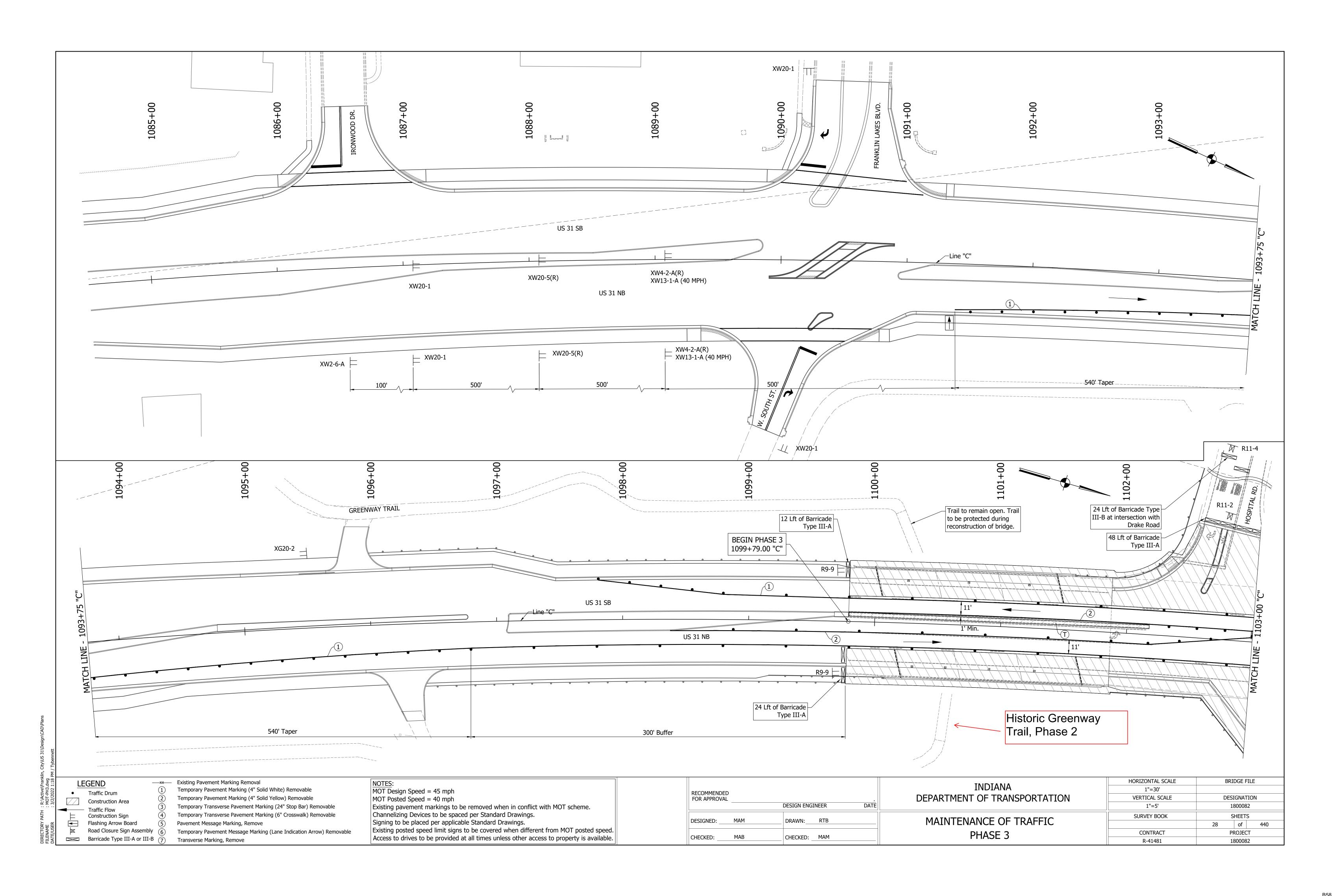


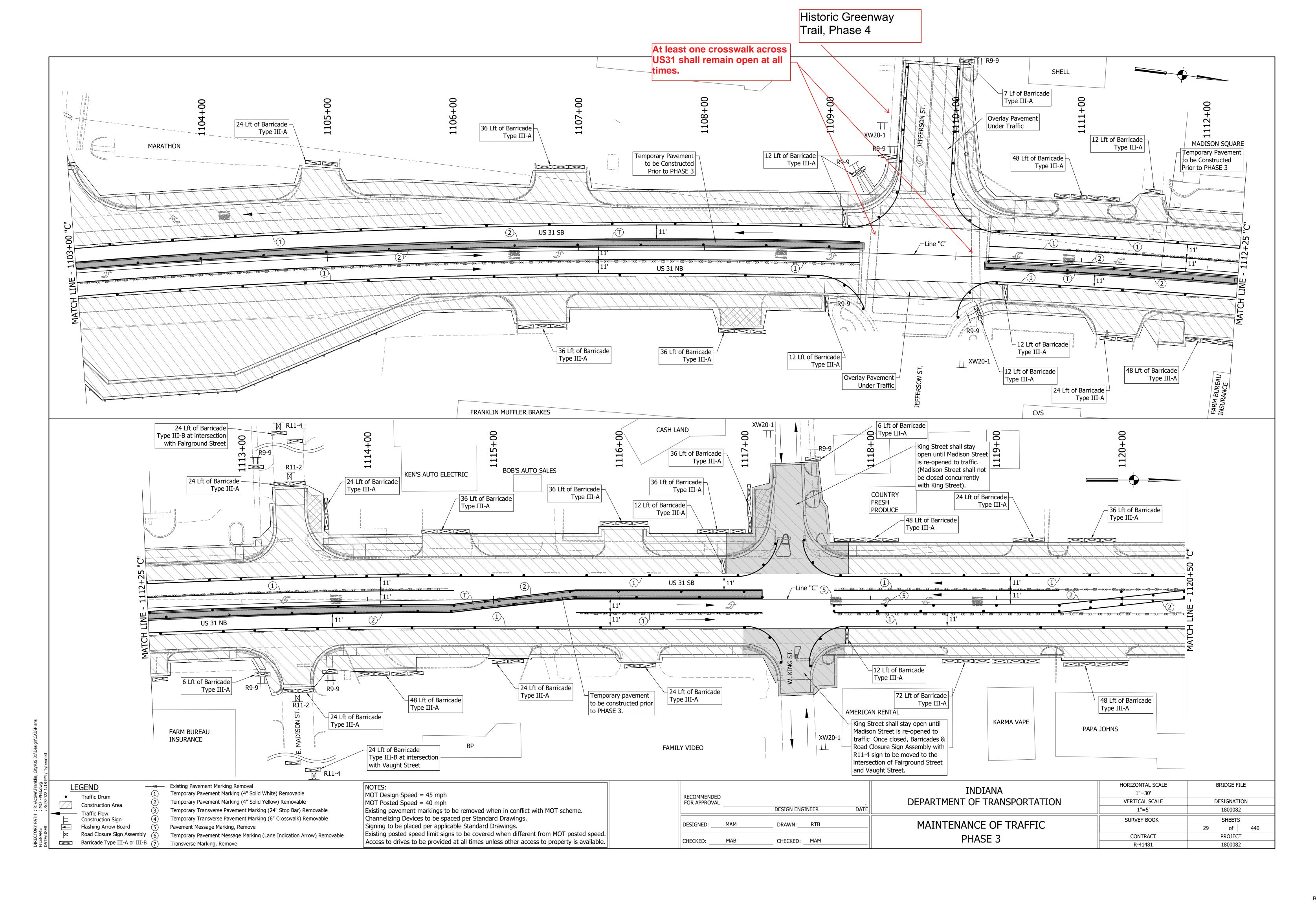


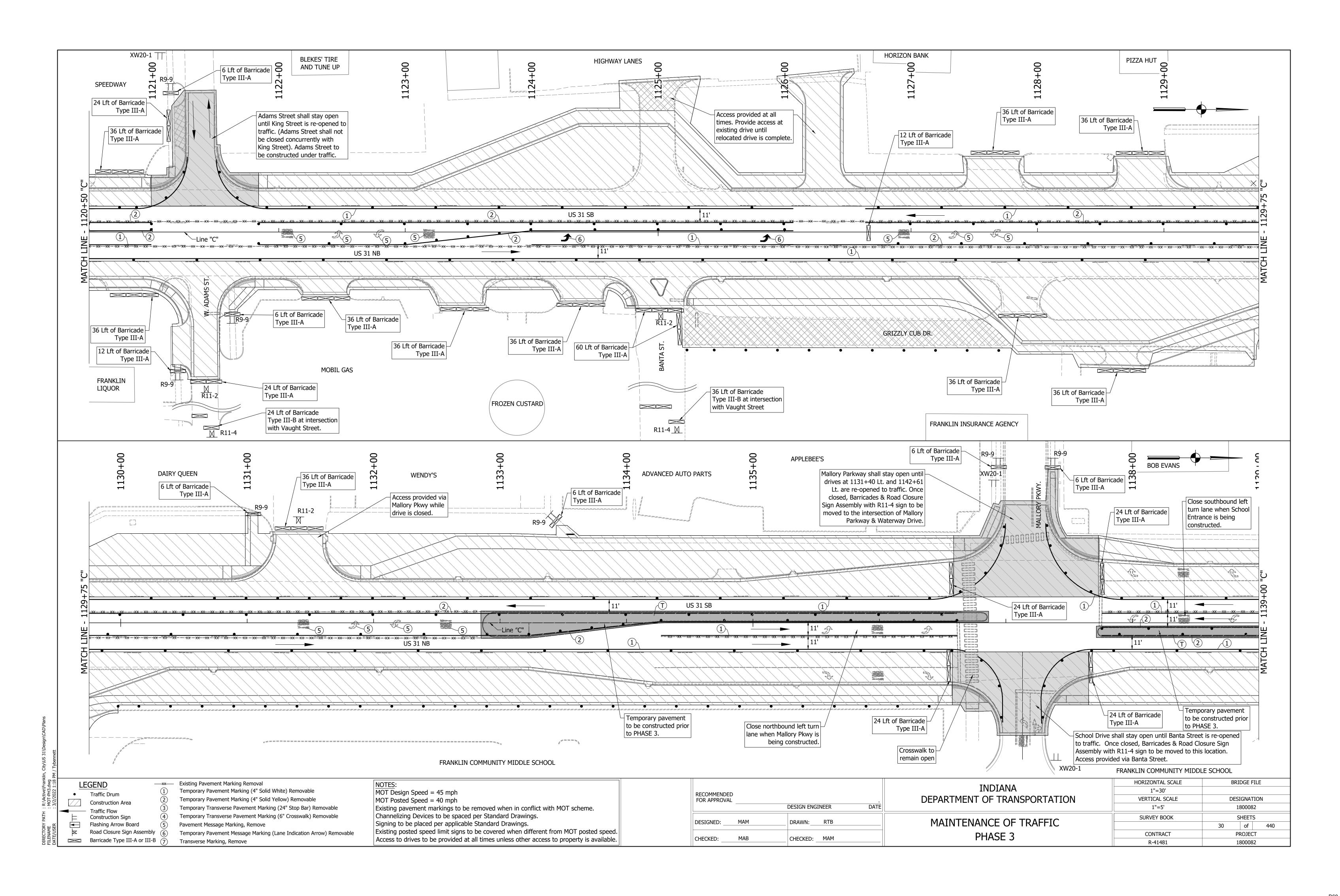


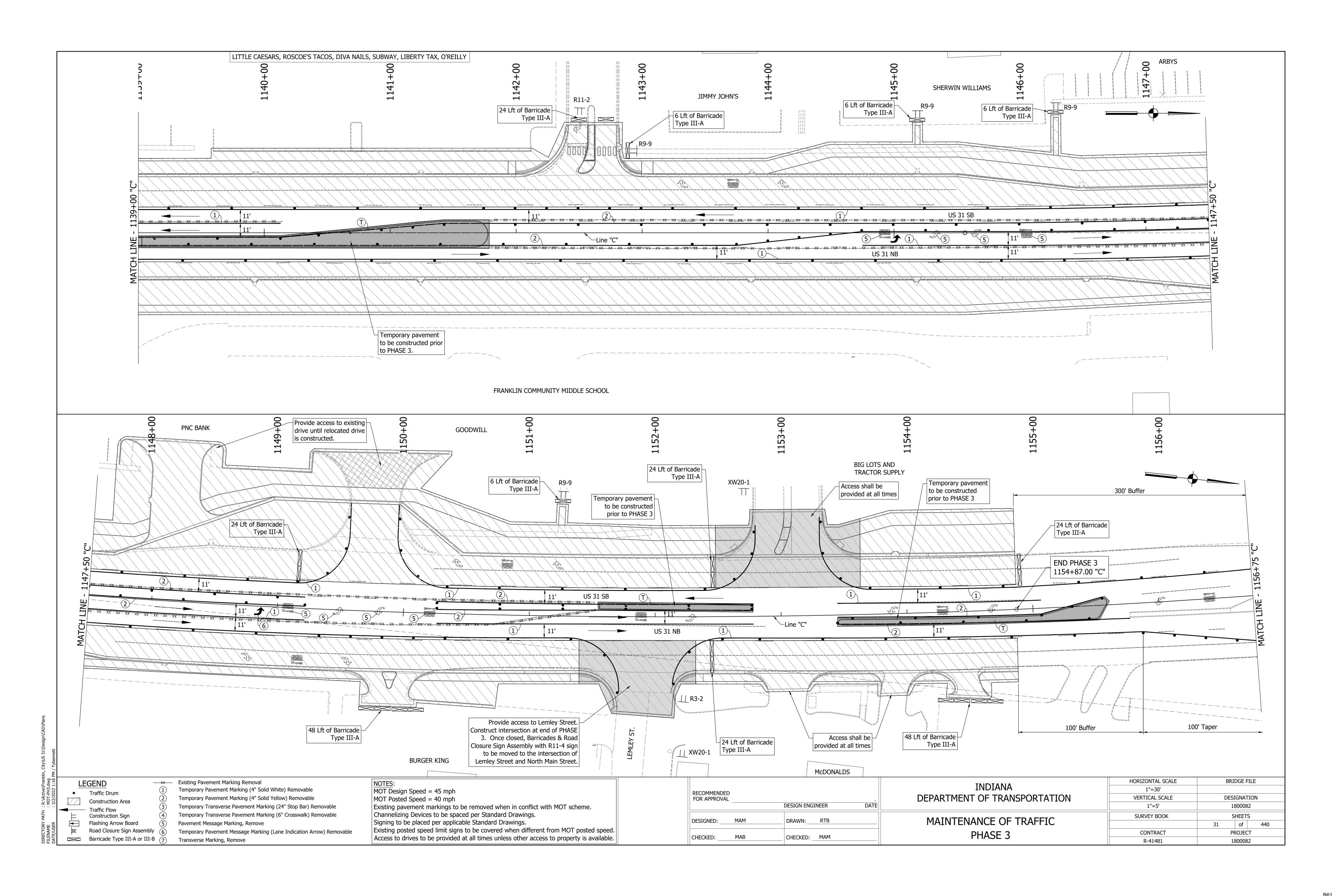


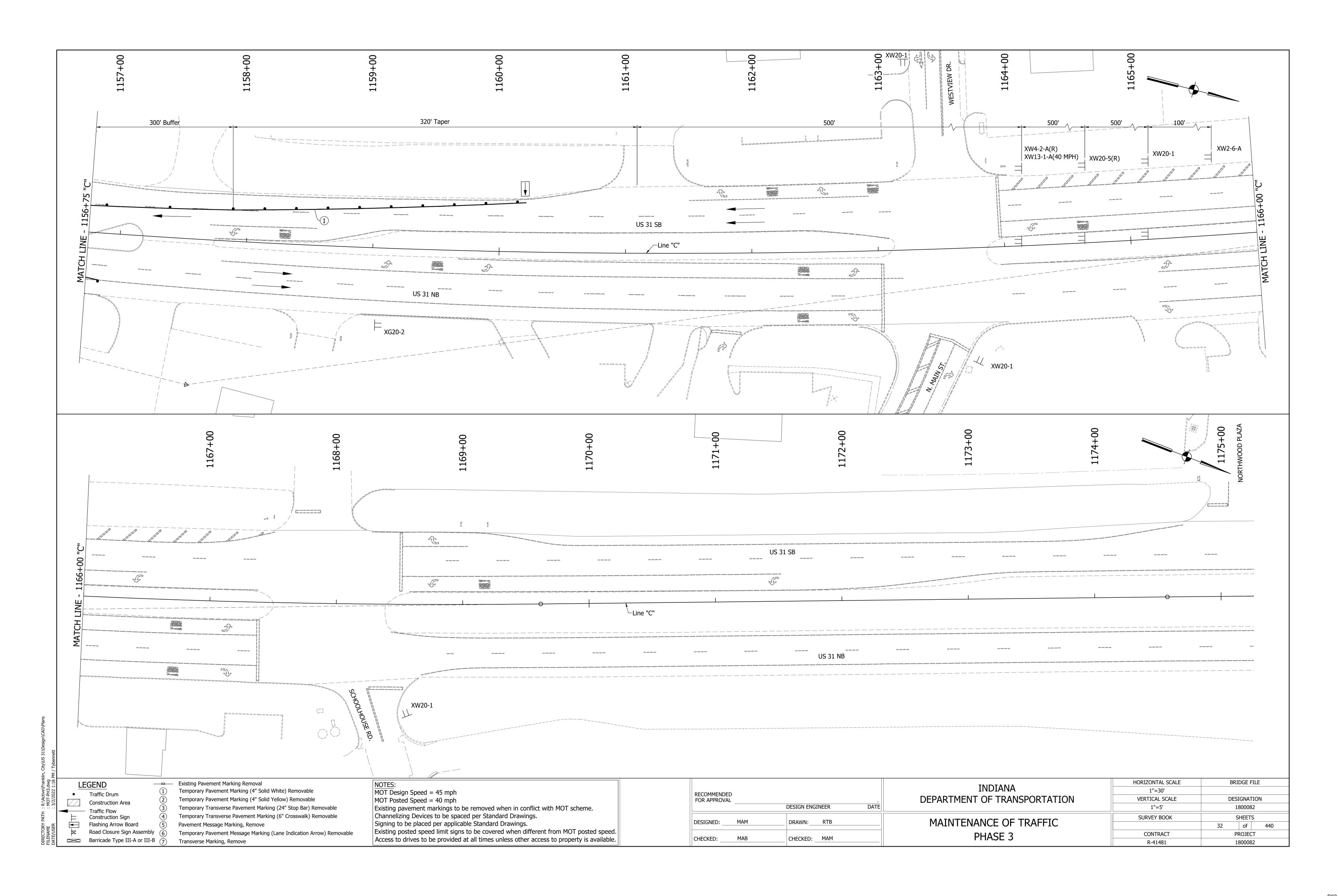


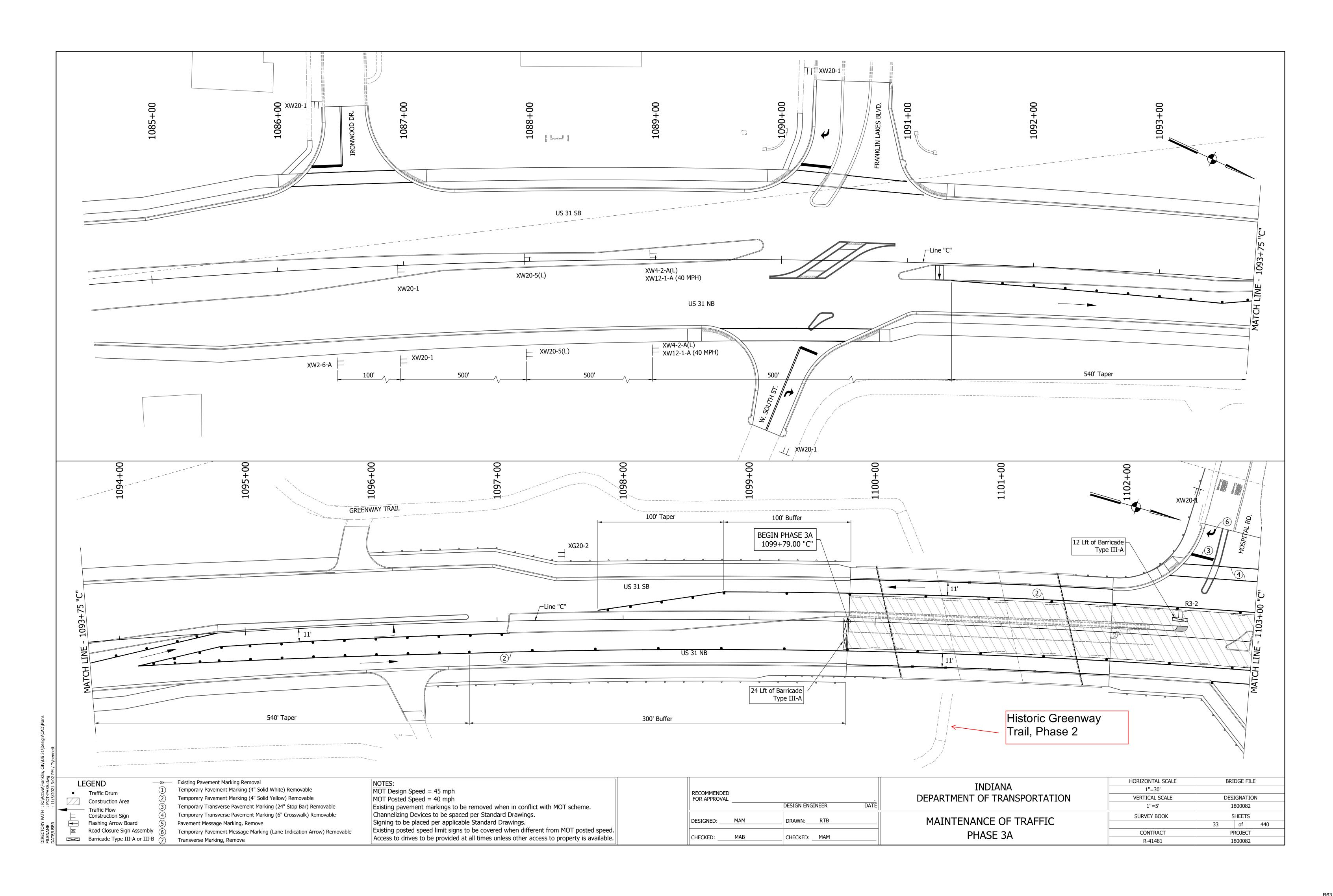


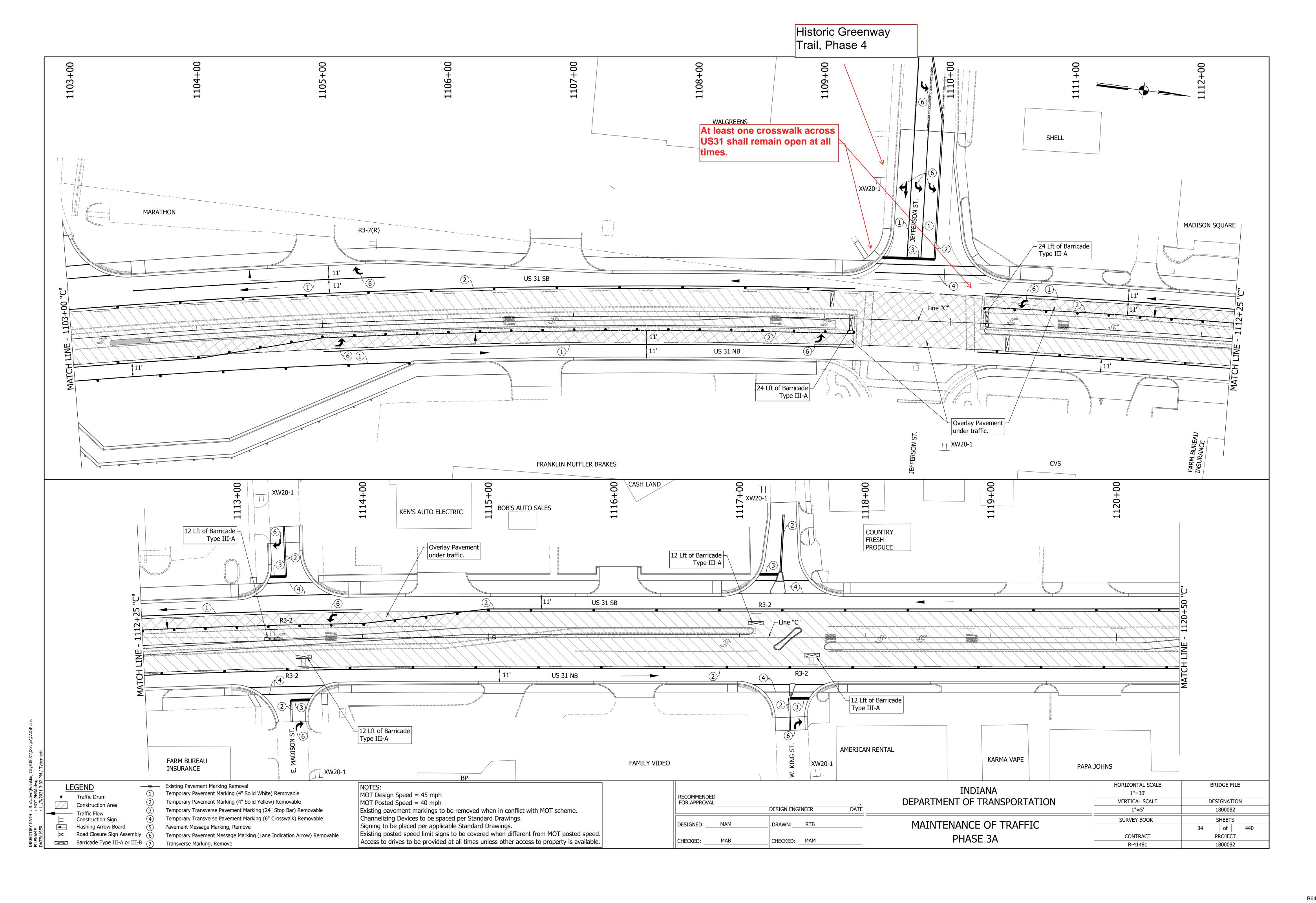


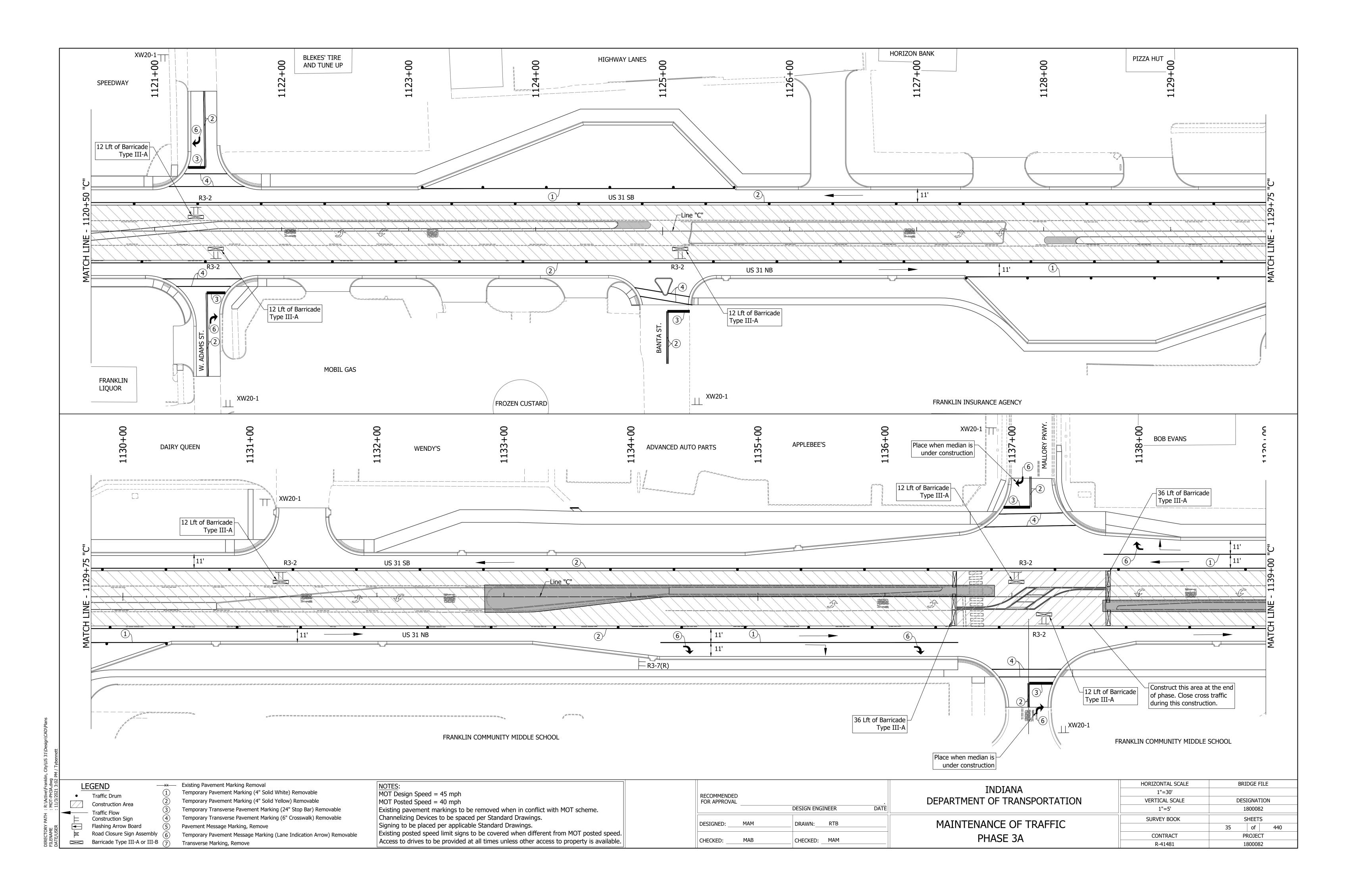


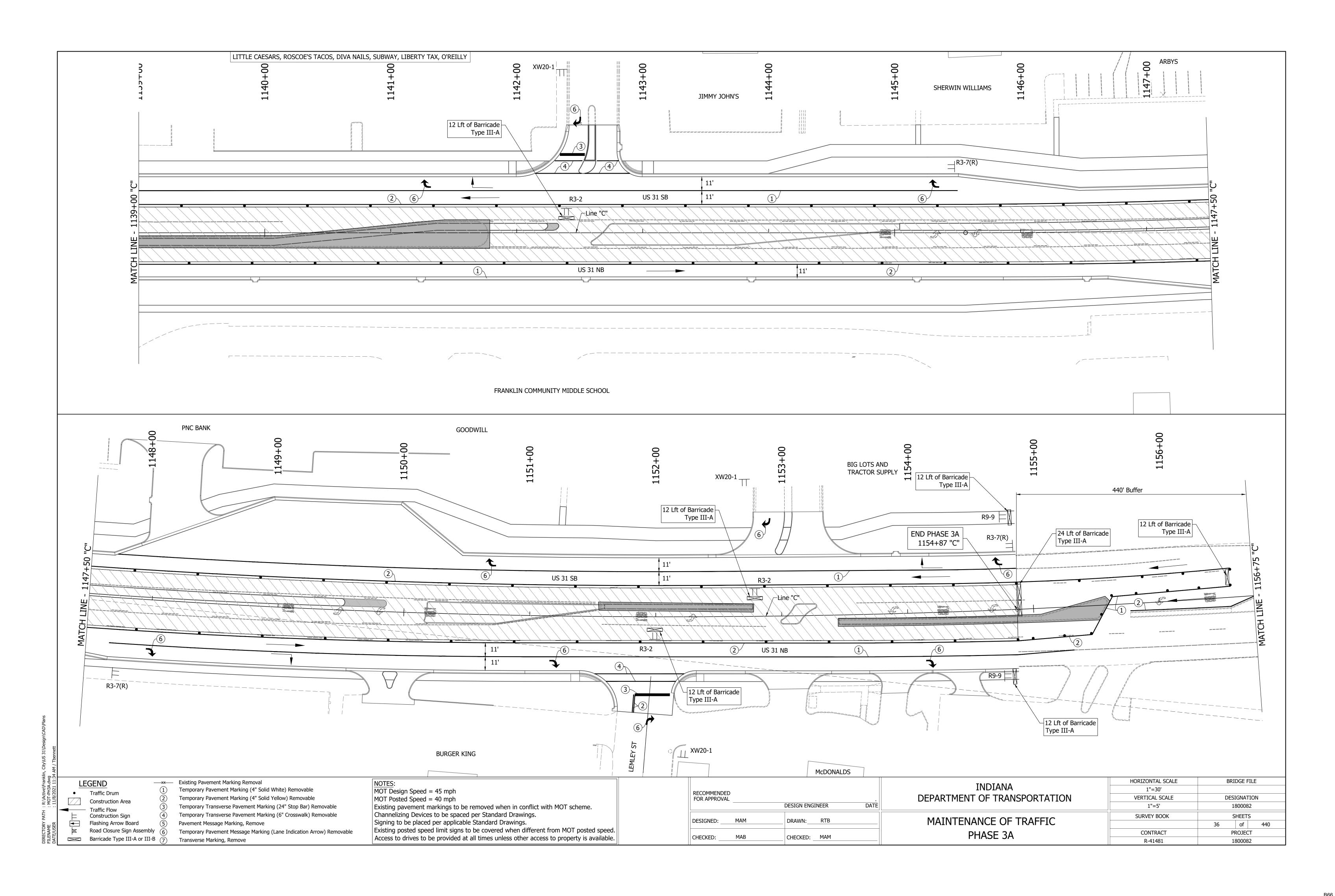


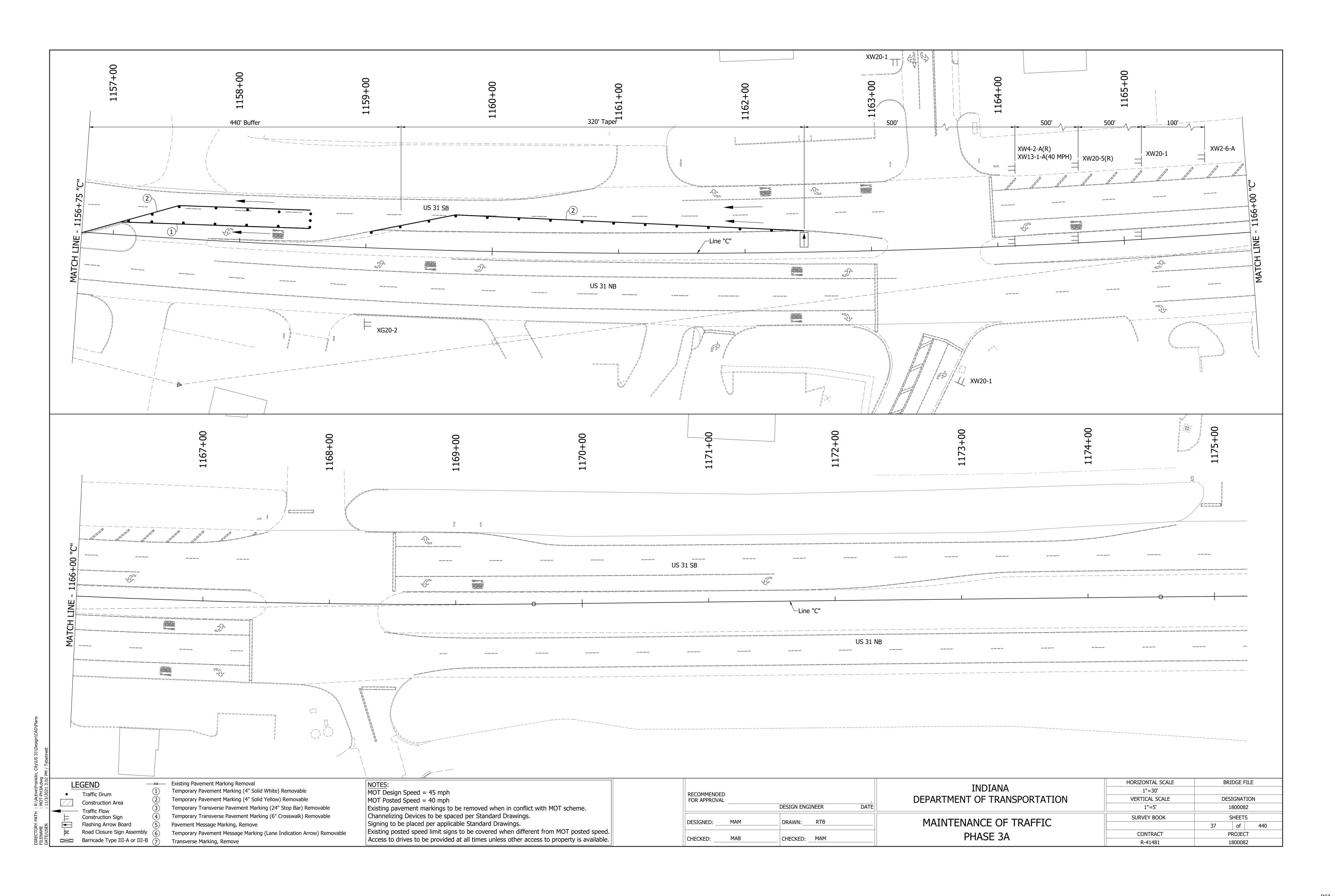


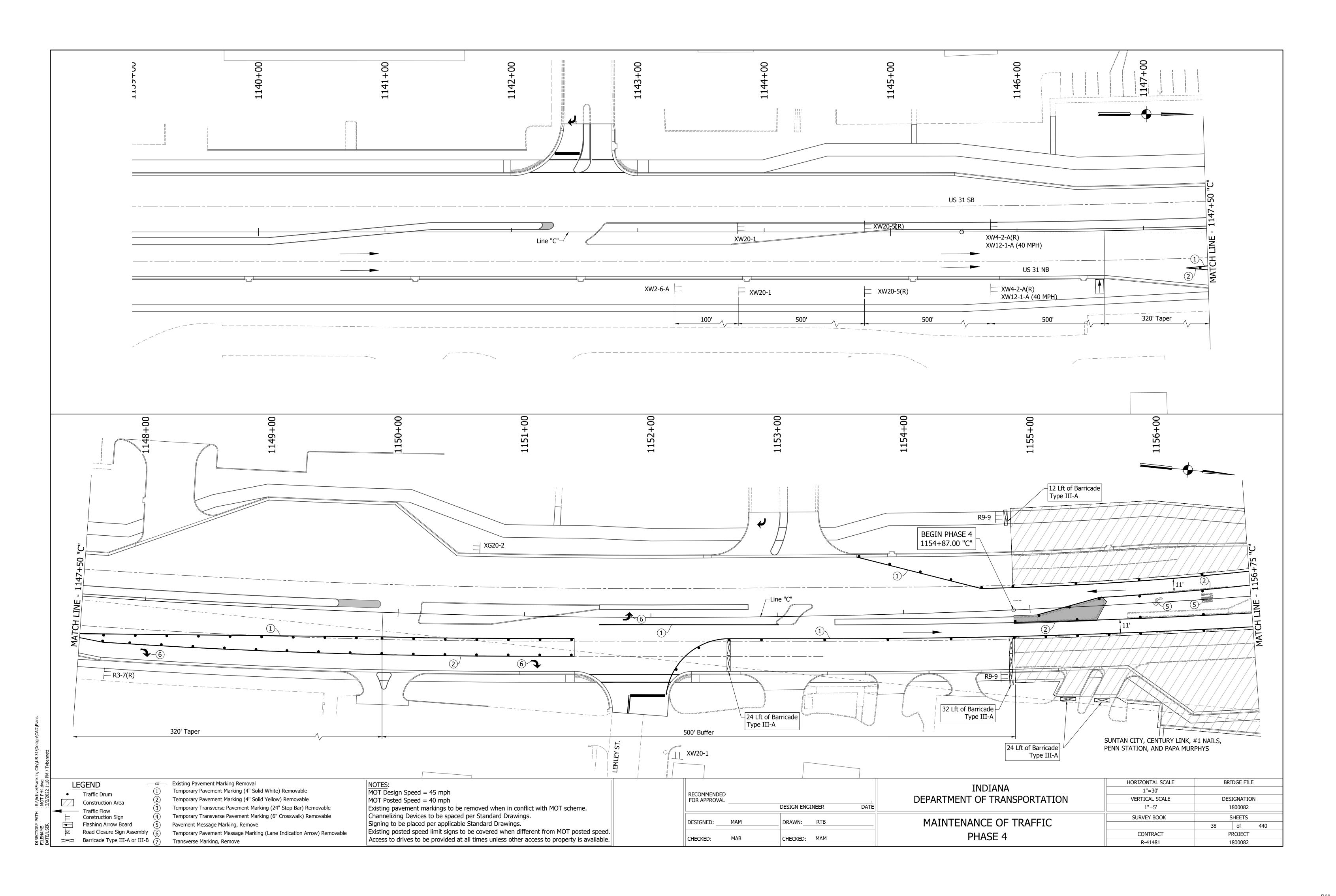


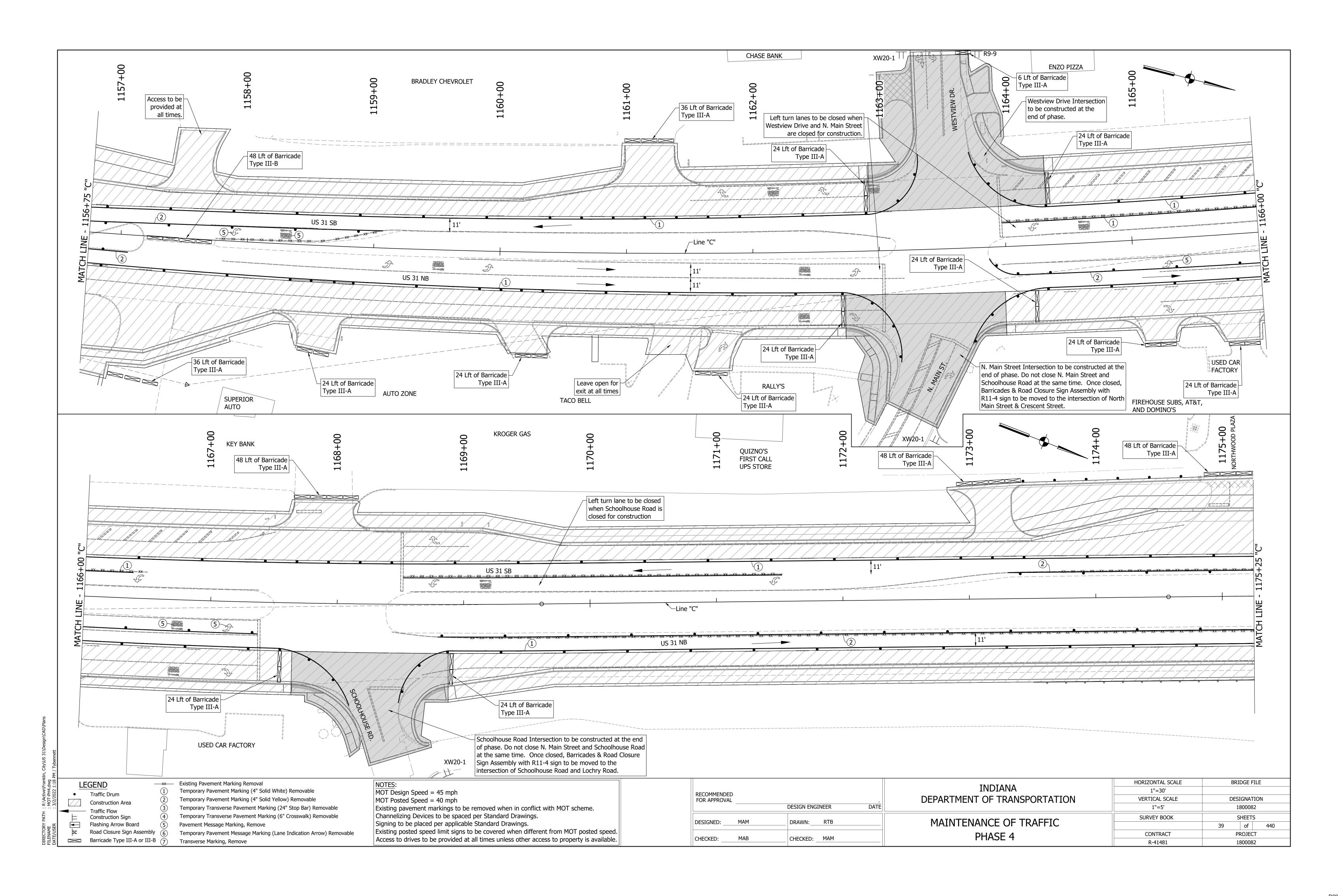


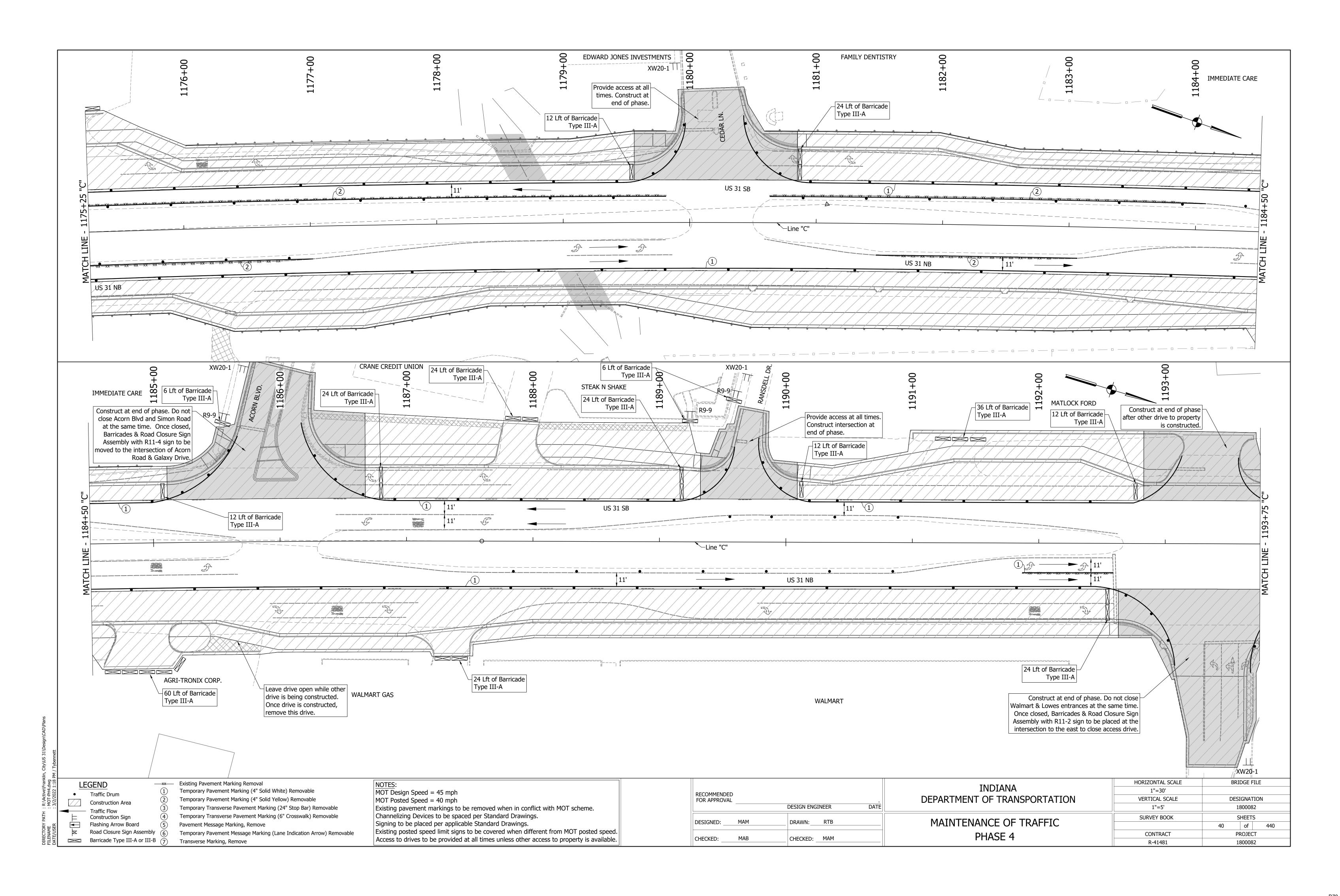




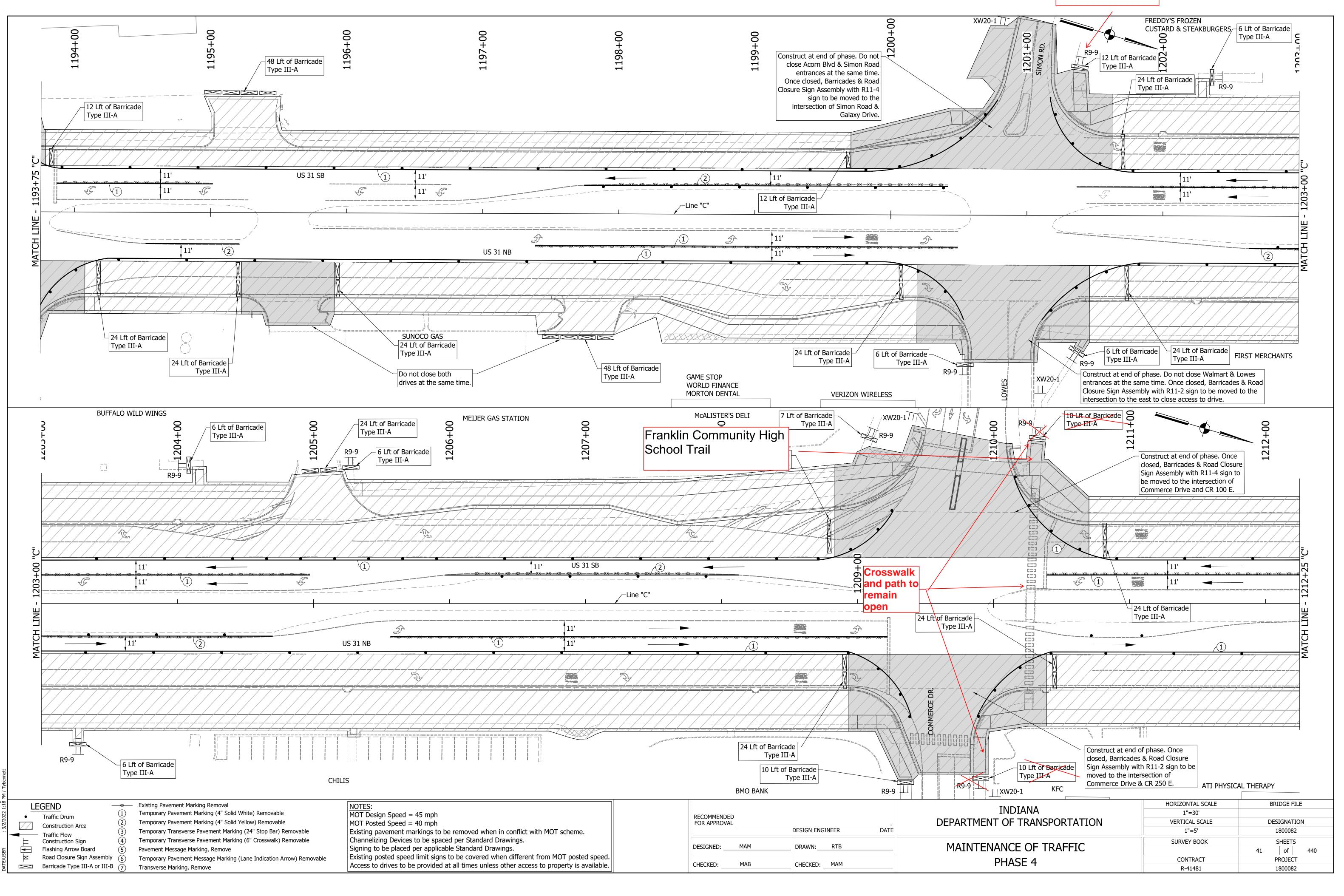


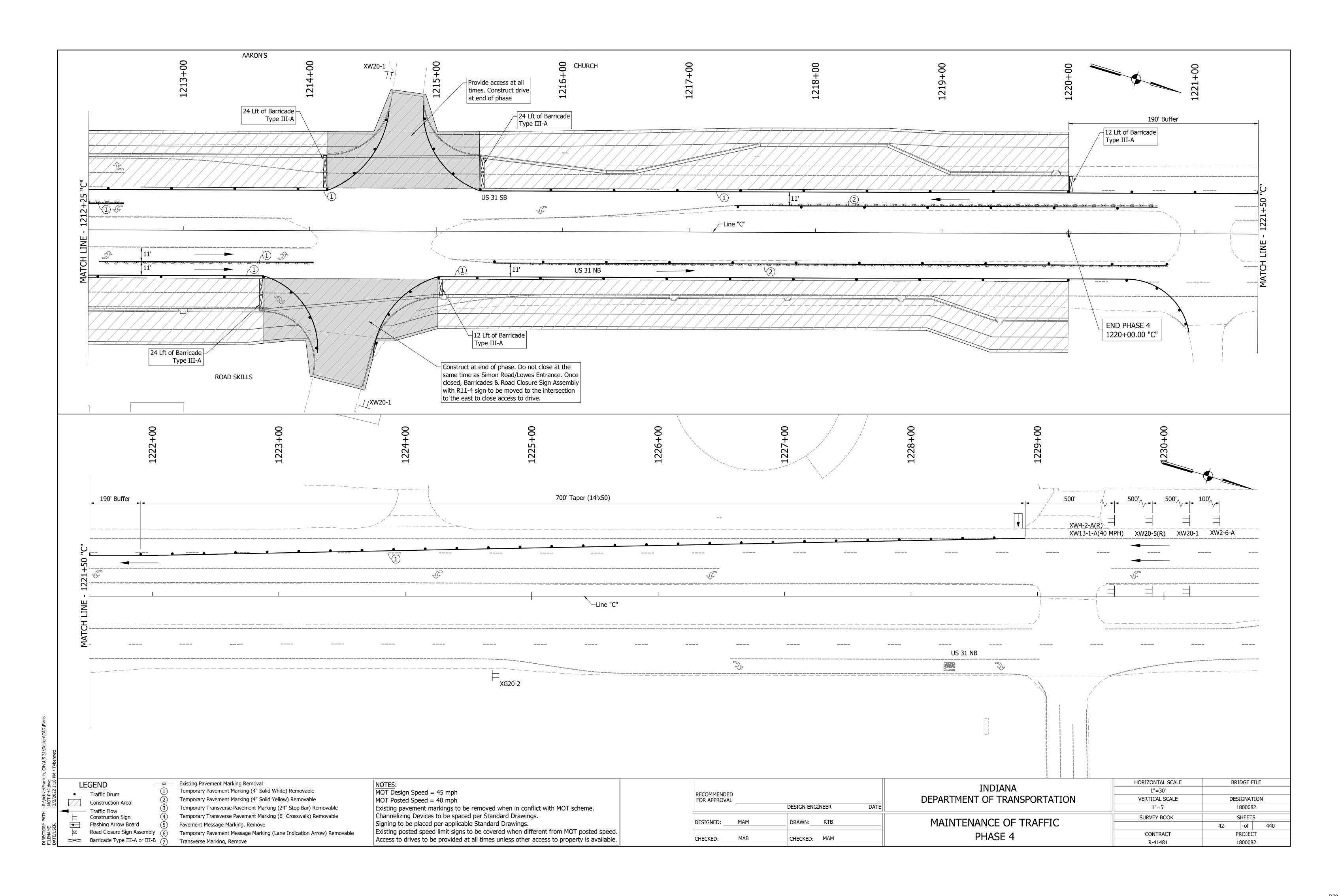


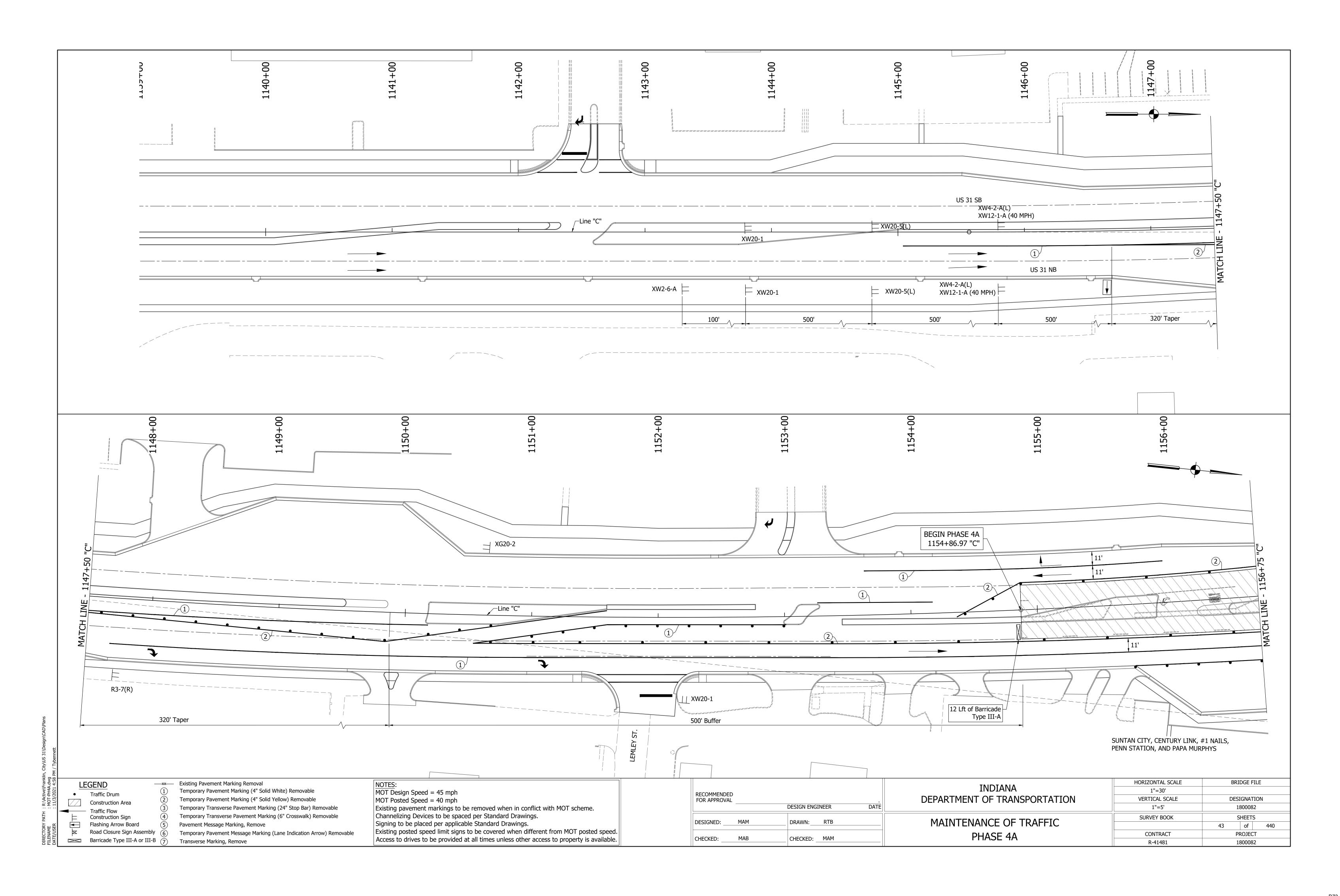


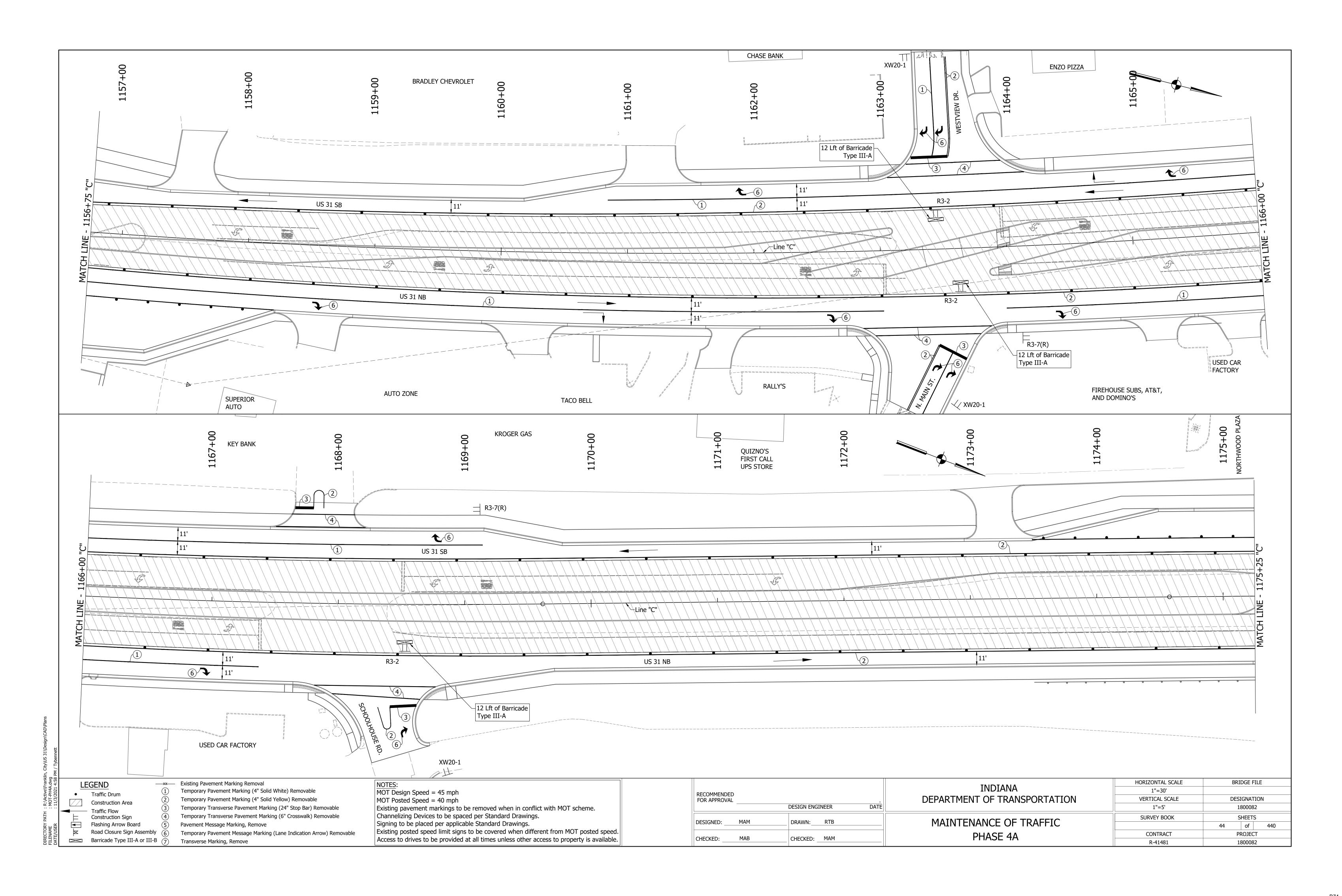


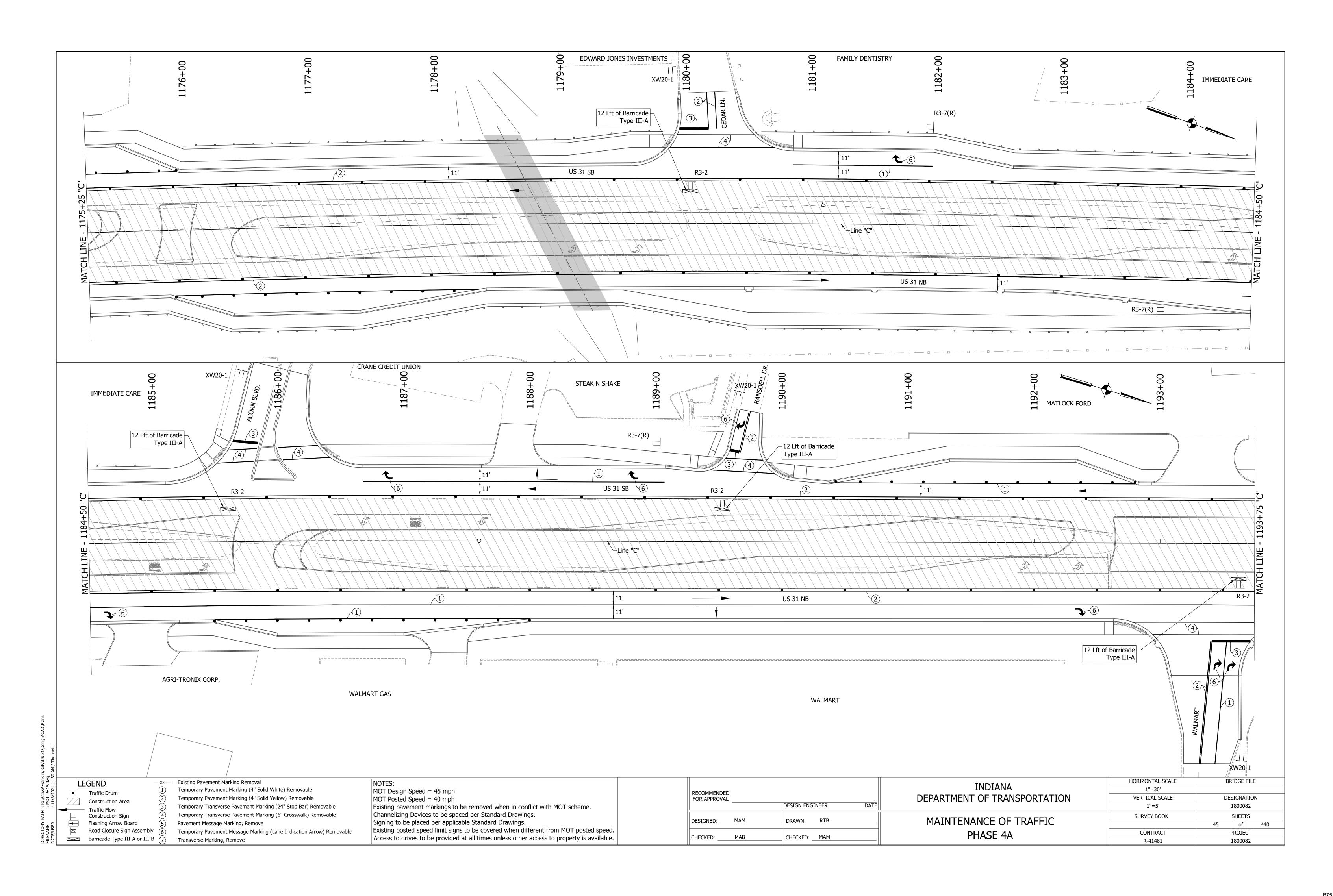
Simon Road Trail











Simon Road Trail

