

125. View of upland area, looking northeast. (Taken 5/11/2021)



126. View of upland area, looking southwest. (Taken 5/11/2021)





127. View of upland area, looking southwest. (Taken 5/11/2021)



128. View of upland area, looking northeast. (Taken 5/11/2021)





129. View of upland area, looking south. (Taken 5/11/2021)



130. View of upland area, looking northeast. (Taken 5/11/2021)



131. View of upland area, looking southeast. (Taken 5/11/2021)





132. View of upland area, looking southwest. (Taken 5/11/2021)



134. View of upland area, looking southwest. (Taken 5/11/2021)



133. View of upland area, looking southwest. (Taken 5/11/2021)



135. View of Walnut Grove Rd. ROW from PSL, looking southeast. (Taken 5/11/2021)





136. View of upland area, looking southeast. (Taken 5/11/2021)



138. View of upland area, looking south. (Taken 5/11/2021)



137. View of upland area, looking southeast. (Taken 5/11/2021)



139. View of upland area, looking southwest. (Taken 5/11/2021)





140. View of upland area, looking northwest. (Taken 5/11/2021)



142. View of upland area, looking southwest. (Taken 5/11/2021)



141. View of upland area, looking northeast. (Taken 5/11/2021)



143. View of upland area, looking southwest. (Taken 5/11/2021)





144. View of upland area, looking northeast. (Taken 5/11/2021)



146. View of Blackiston Mill Rd ROW, looking west. (Taken 5/11/2021)



145. View of upland area, looking southeast. (Taken 5/11/2021)



147. View of SP-4, Upland Sampling Point 4, soil profile. (Taken 5/11/2021)





148. View of SP-4, Upland Sampling Point 4, looking southwest. (Taken 5/11/2021)



149. View of SP-4, Upland Sampling Point 4, looking northeast. (Taken 5/11/2021)



APPENDIX B: Graphics Part 2: Pages B-37 to B-65

PROJECT	DESIGNATION
1700788	1700788
CONTRACT	
B-40311	

STRUCTURE INFORMATION				
STRUCTURE	TYPE	SPAN AND SKEW	OVER	STATION
22-00051	PRESTRESSED CONCRETE I-BEAM	3 SPANS: 66'-9", 80'-0" & 66'-9" SKEW: 25° Rt.	SILVER CREEK	23+62,25 Line "A"

APPROVED BY:		DATE:
FLOYD COUNTY	BOARD	OF COMMISSIONERS

Shawn Carruthers, President _____

John Schellenberger, Member _

Tim Kamer, Member

EMPLOYEE IN RESPONSIBLE CHARGE

FLOYD COUNTY ATTORNEY

Richard Fox ___

FLOYD COUNTY ENGINEER

Horacio Urieta, P.E.

INDIANA DEPARTMENT OF TRANSPORTATION

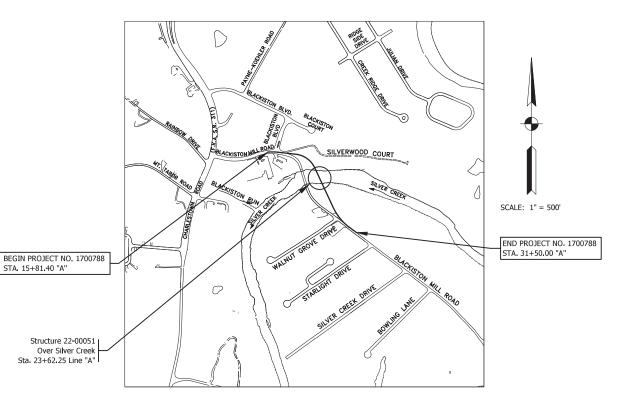


BRIDGE PLANS

FOR SPANS OVER 20 FEET ROUTE: BLACKISTON MILL ROAD

PROJECT NO. 1700788 P.E. PROJECT NO. 1700788 R/W PROJECT NO. 1700788 CONST

Bridge No. 51 Replacement on Blackiston Mill Road over Silver Creek Located 0.2 Miles East of Charlestown Road in Survey Nos. 63 & 45 of the Clark Military Grant in New Albany Township, Floyd County, and Jeffersonville Township, Clark County, Indiana



TRAFFIC DATA	
A.A.D.T. (2016)	14,132 V.P.D.
A.A.D.T. (2042)	16,335 V.P.D.
D.H.V. (2042)	1,272 V.P.H.
DIRECTIONAL DISTRIBUTION	50 %
TRUCKS	7 % A.A.D.T.
	8.5 % D.H.V.
DESIGN DATA	
DESIGN DATA DESIGN SPEED	30 M.P.H.
	30 M.P.H. 3R (NON-FREEWAY)
DESIGN SPEED	
DESIGN SPEED PROJECT DESIGN CRITERIA	3R (NON-FREEWAY)
DESIGN SPEED PROJECT DESIGN CRITERIA FUNCTIONAL CLASSIFICATION	3R (NON-FREEWAY) MINOR ARTERIAL



LATITUDE: 38°20'03" LONGITUDE: 85°47'39"

BRIDGE LENGTH:	0.041	MI.
ROADWAY LENGTH: _	0.256	MI.
TOTAL LENGTH: _	0.297	MI.
MAX. GRADE:	4.45	%

HUC: 051401010806

[INDIANA DEPARTMENT OF TRANSPORTATION STANDARD SPECIFICATIONS DATED 2021 TO BE USED WITH THESE PLANS]

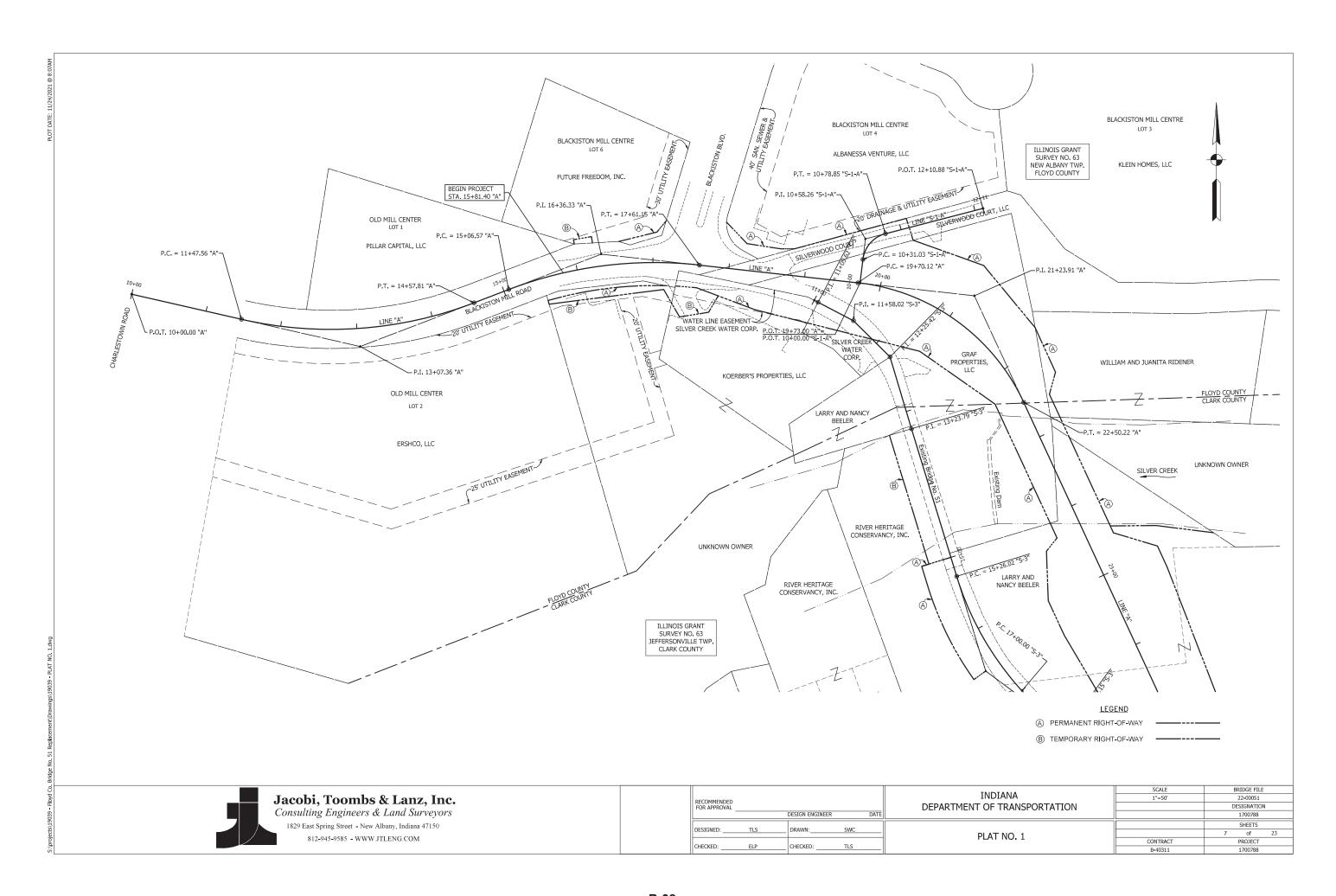


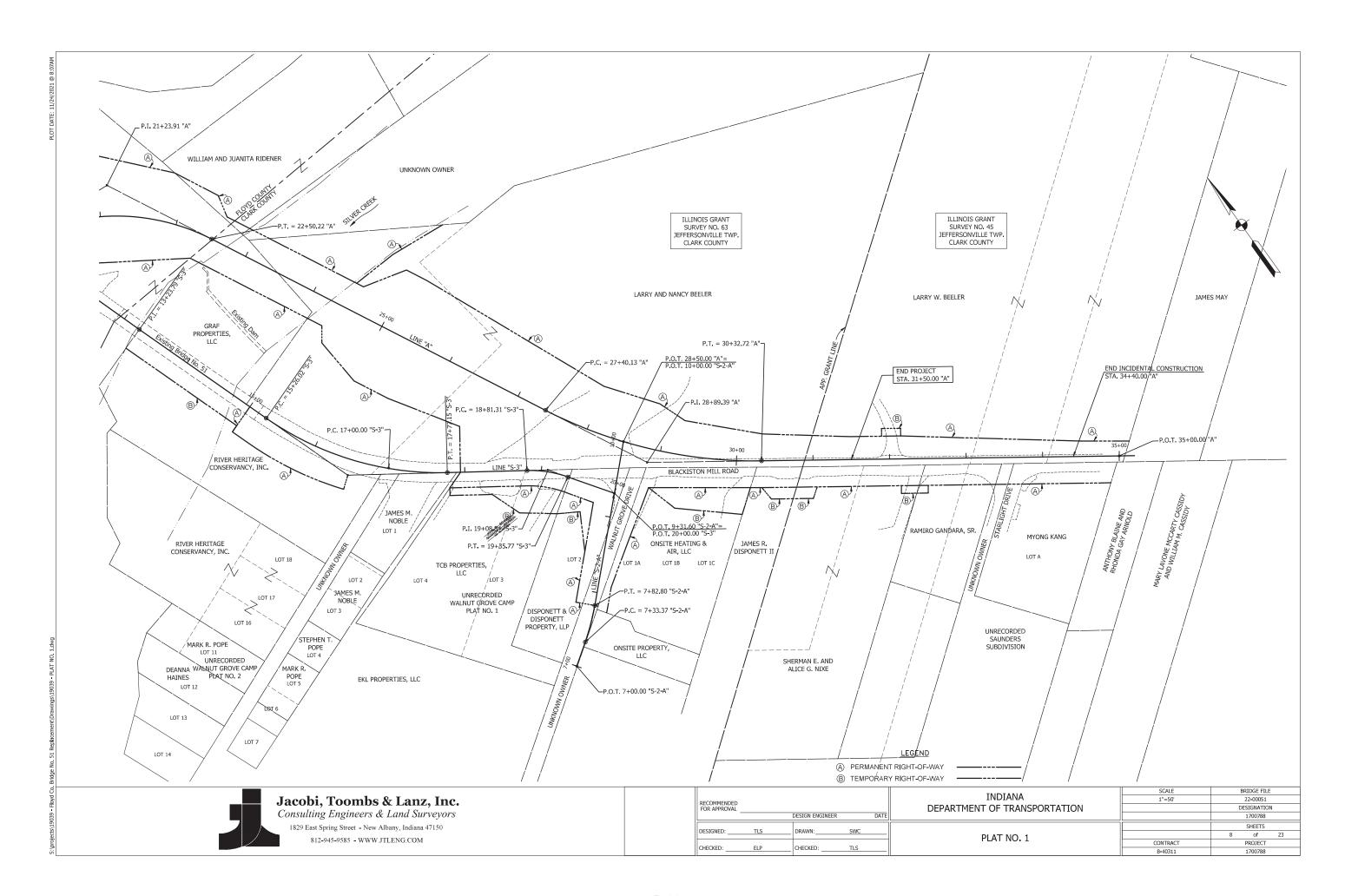
Jacobi, Toombs & Lanz, Inc. *Consulting Engineers & Land Surveyors*

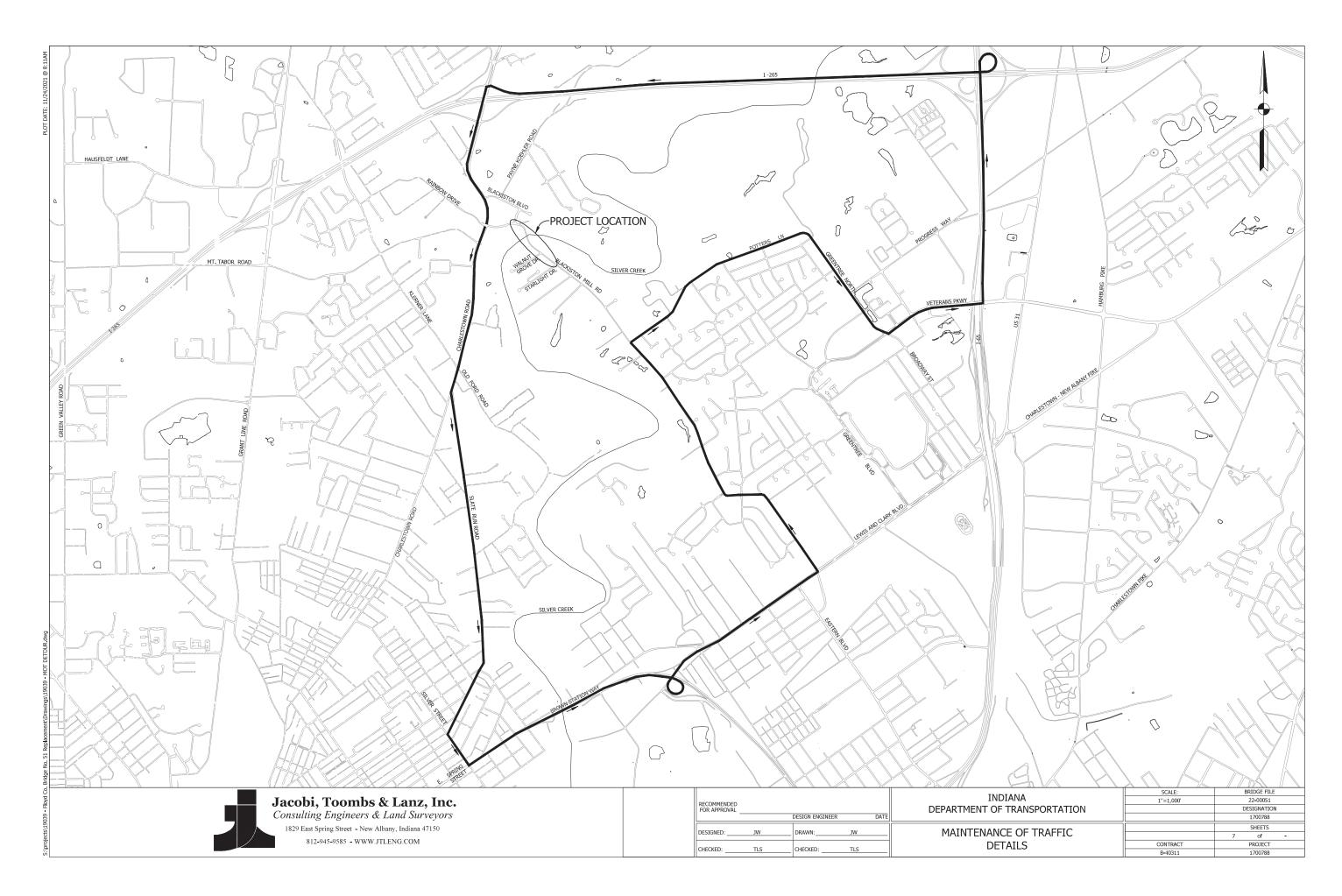
1829 East Spring Street - New Albany, Indiana 47150 812-945-9585 - WWW.JTLENG.COM

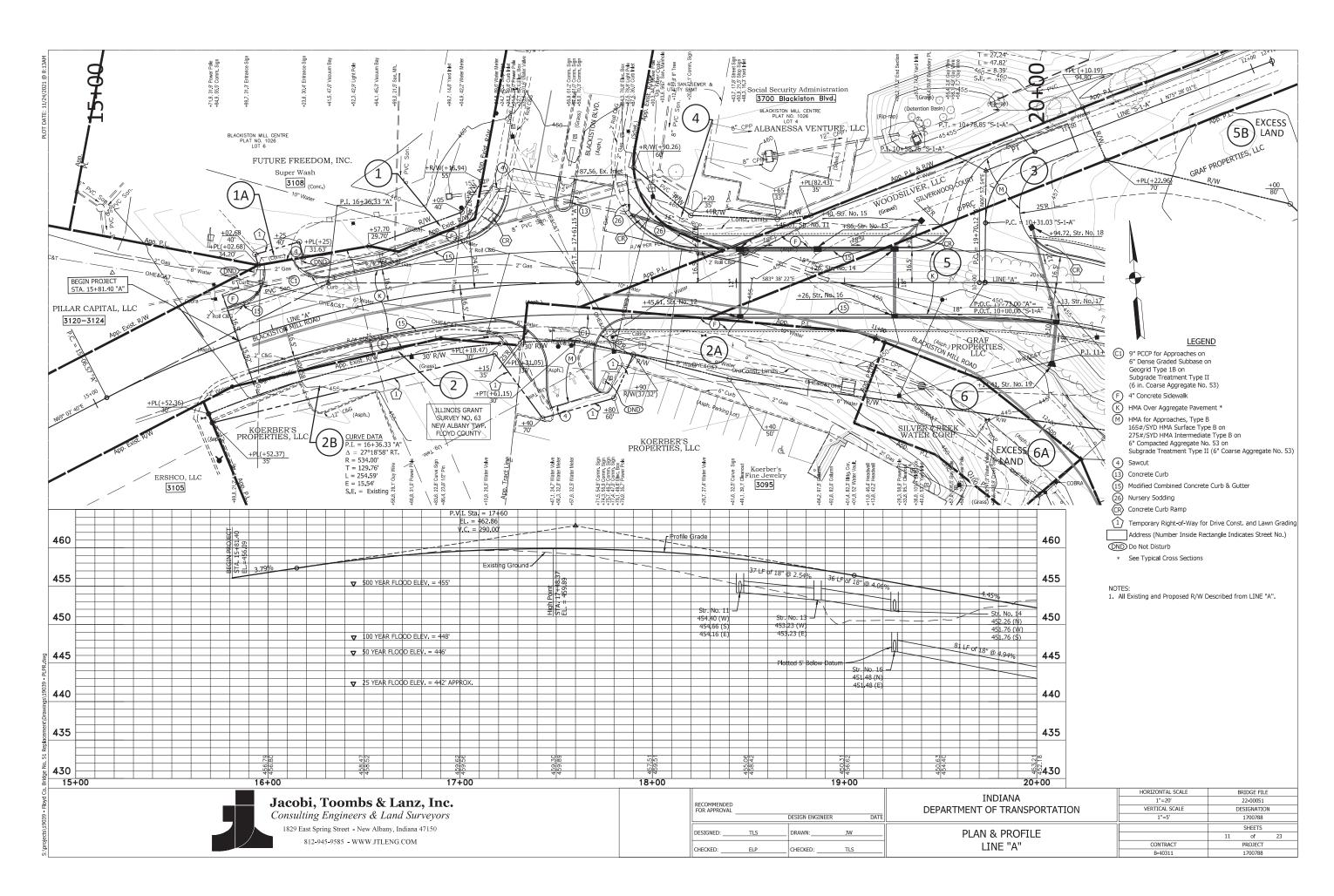
APPROVED FOR LETTING					
	INDIANA	DEPARTMENT	OF	TRANSPORTATION	DATE

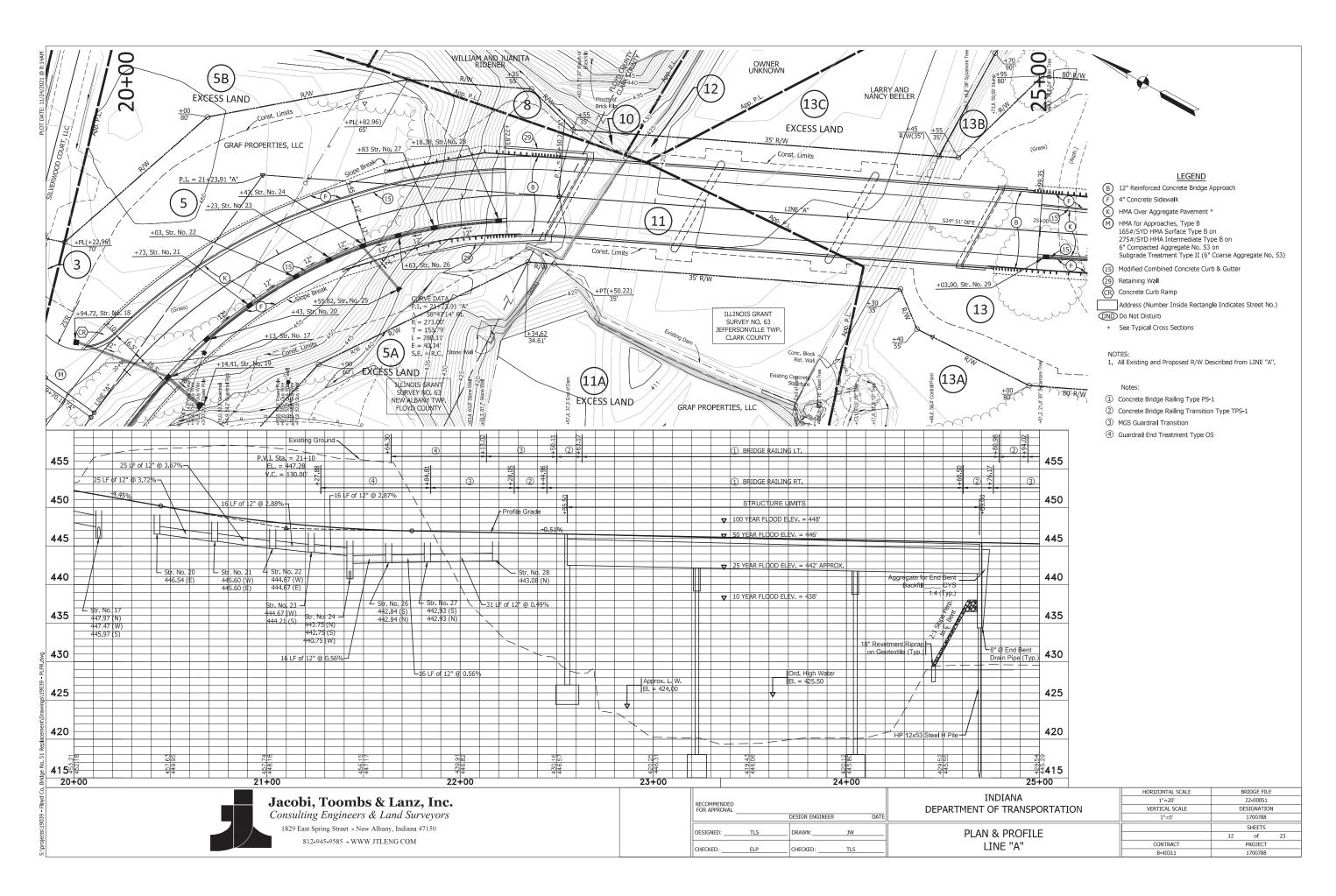
	PLANS PREPARED BY:	JACOBI, TOOMBS AND LANZ, INC. CONSULTING ENGINEERS	812-945-9585
			PHONE NUMBER
	CERTIFIED BY:		
		PRESIDENT	DATE
	CERTIFIED BY:		
TE		TRANSPORTATION MANAGER	DATE

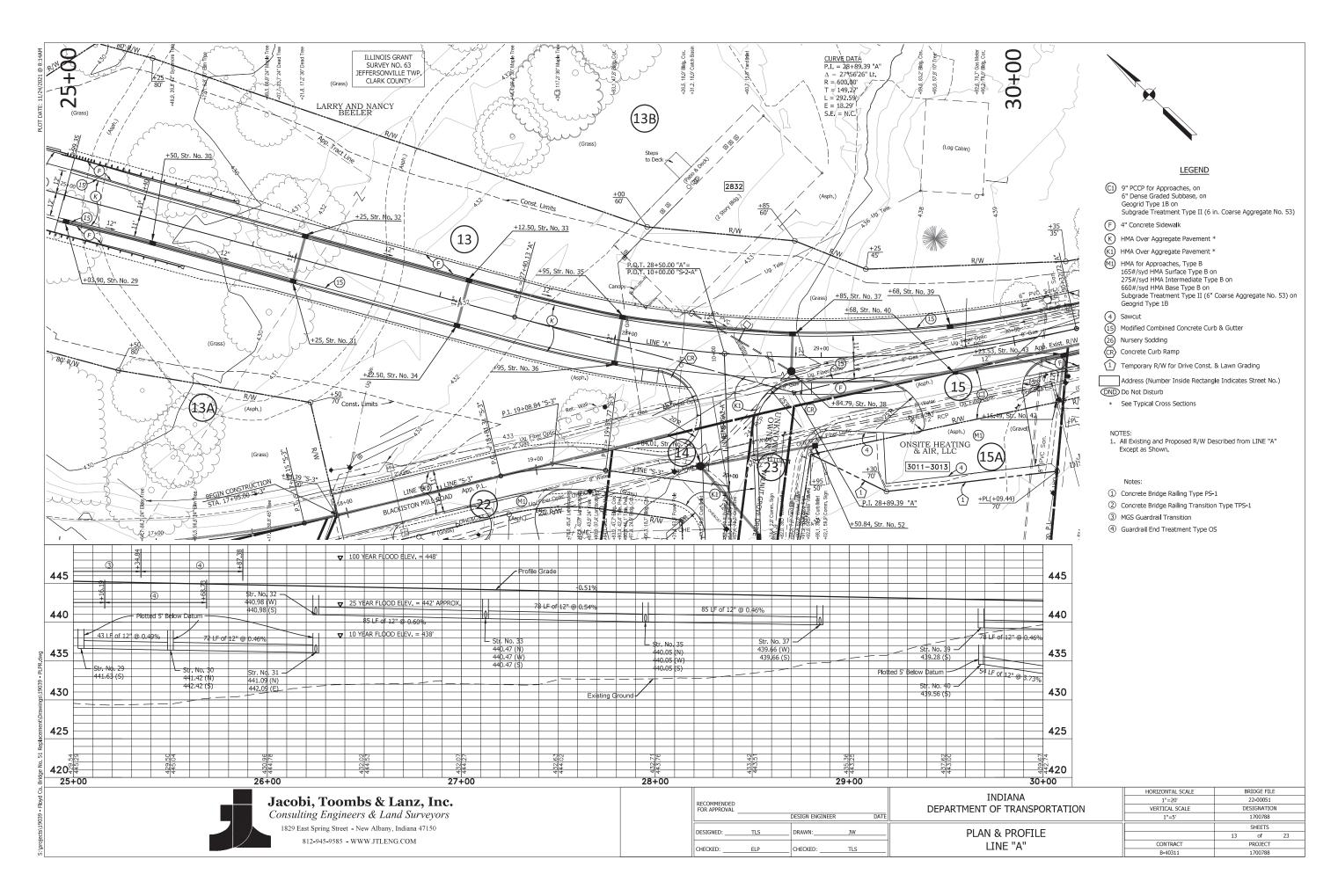


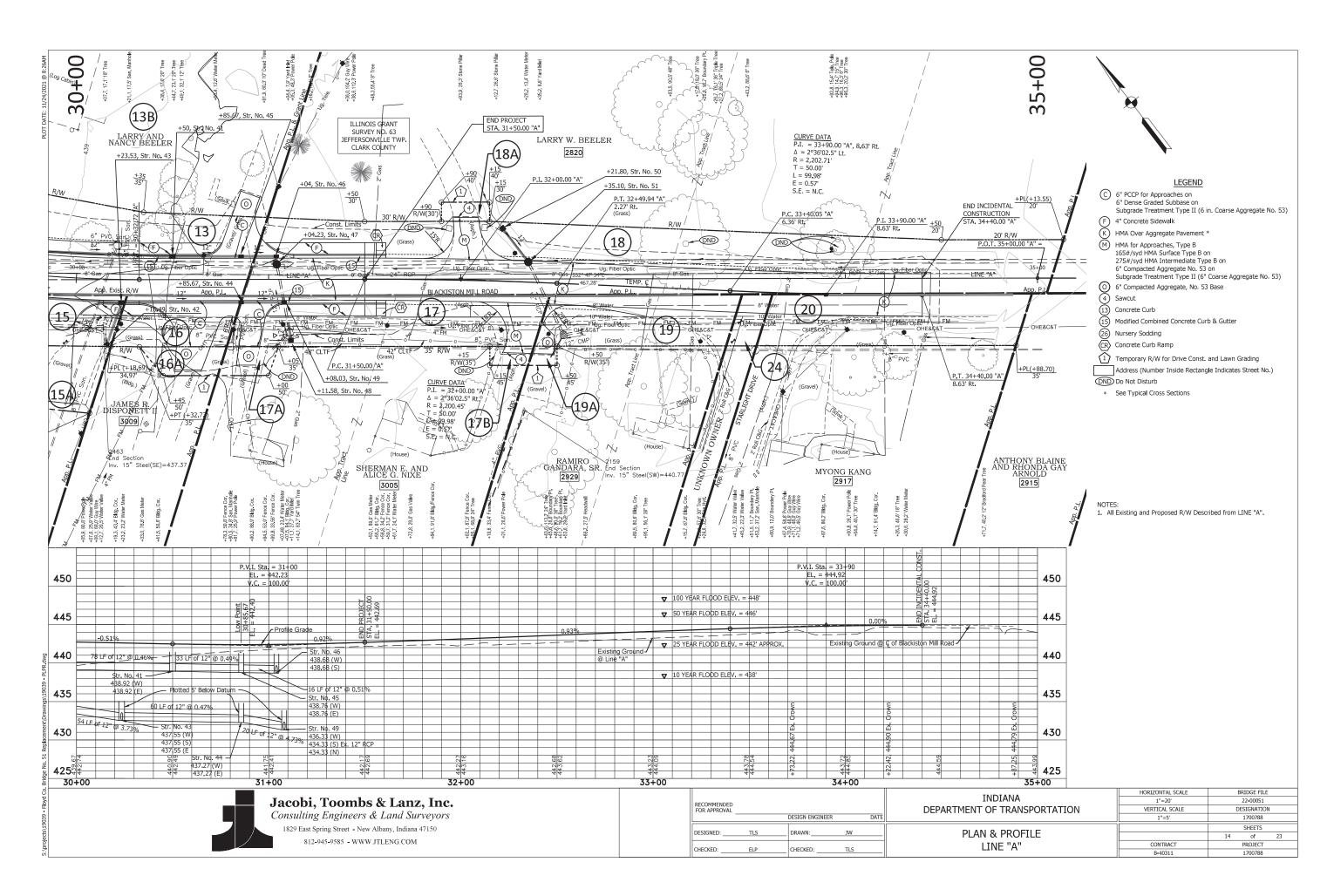


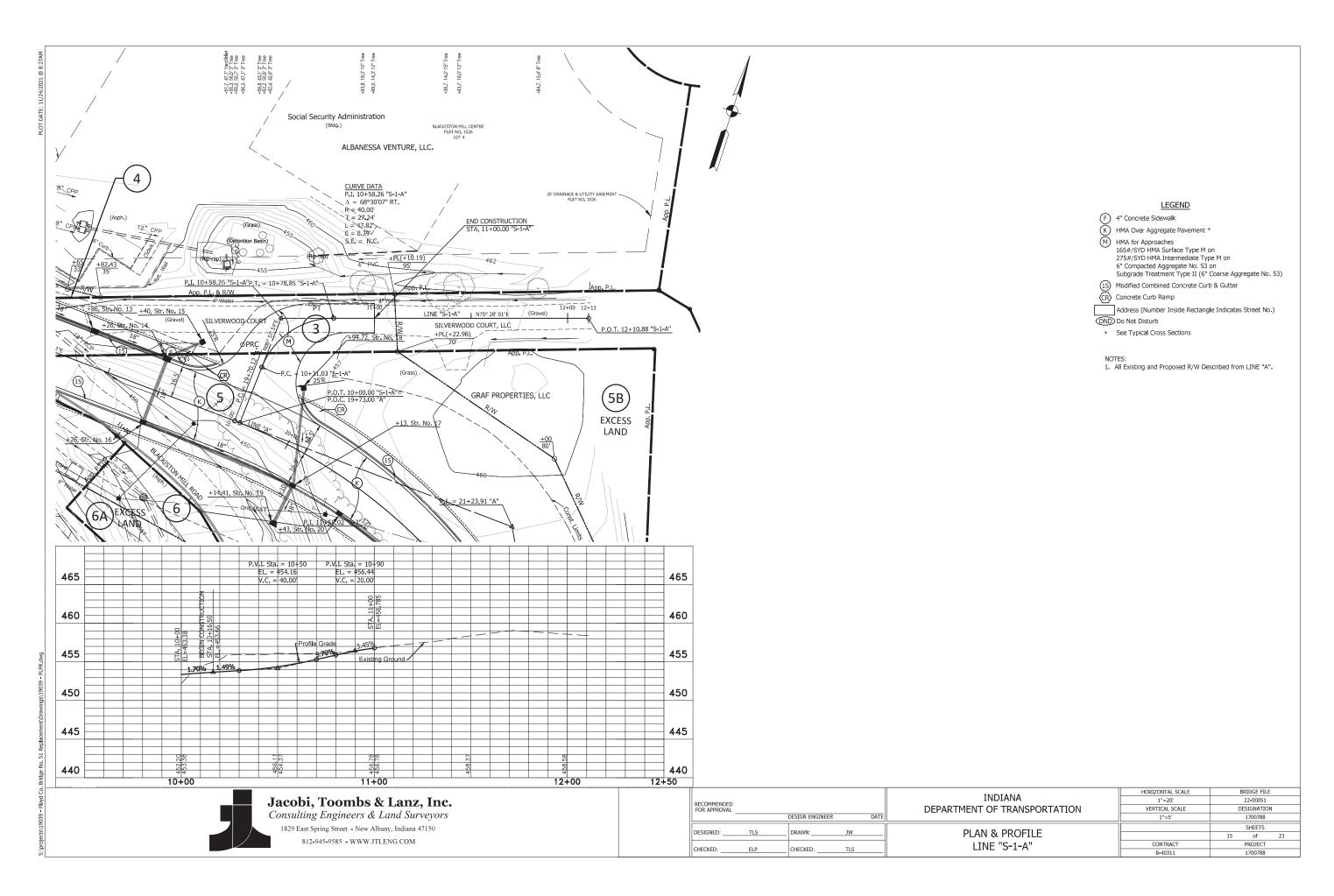


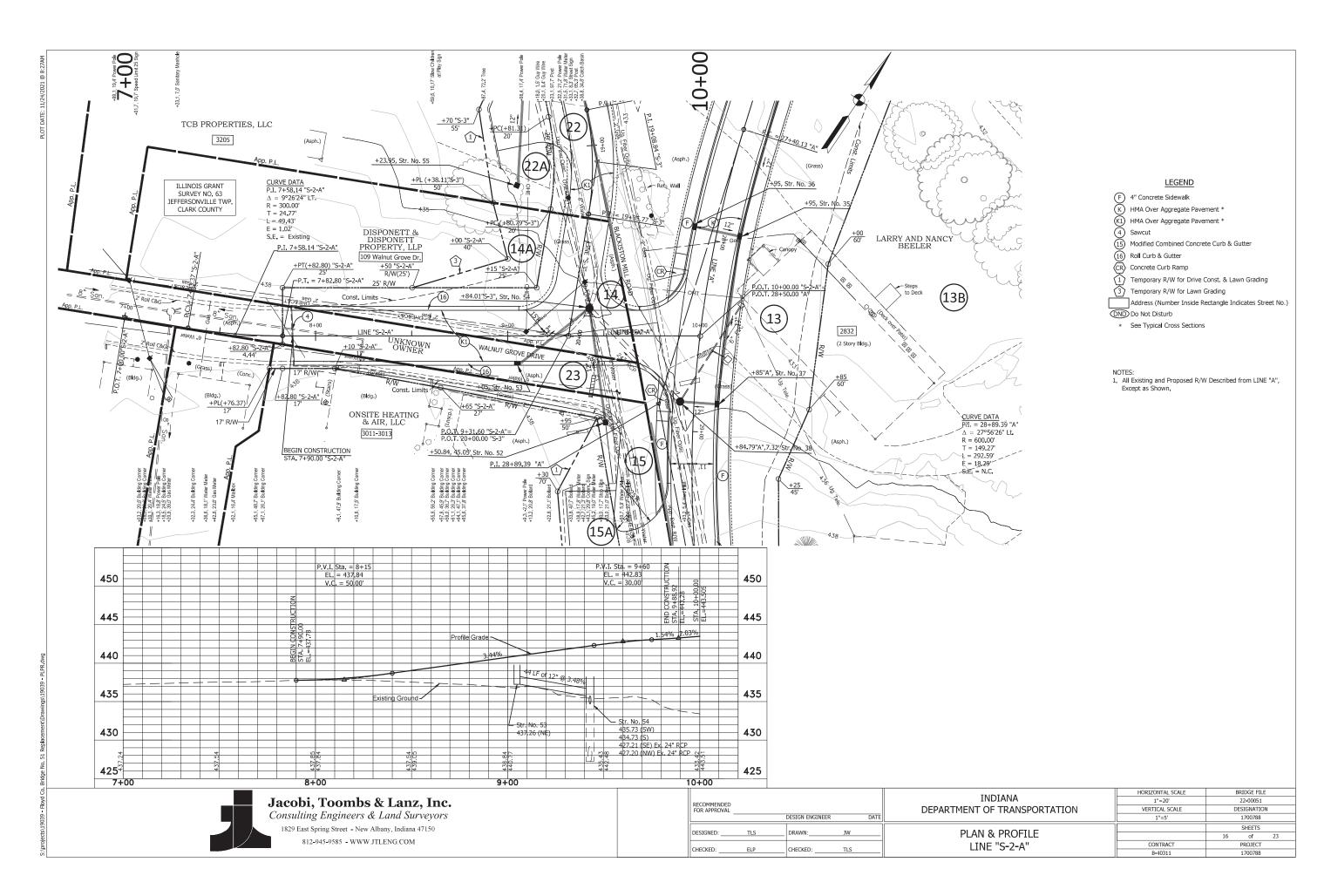


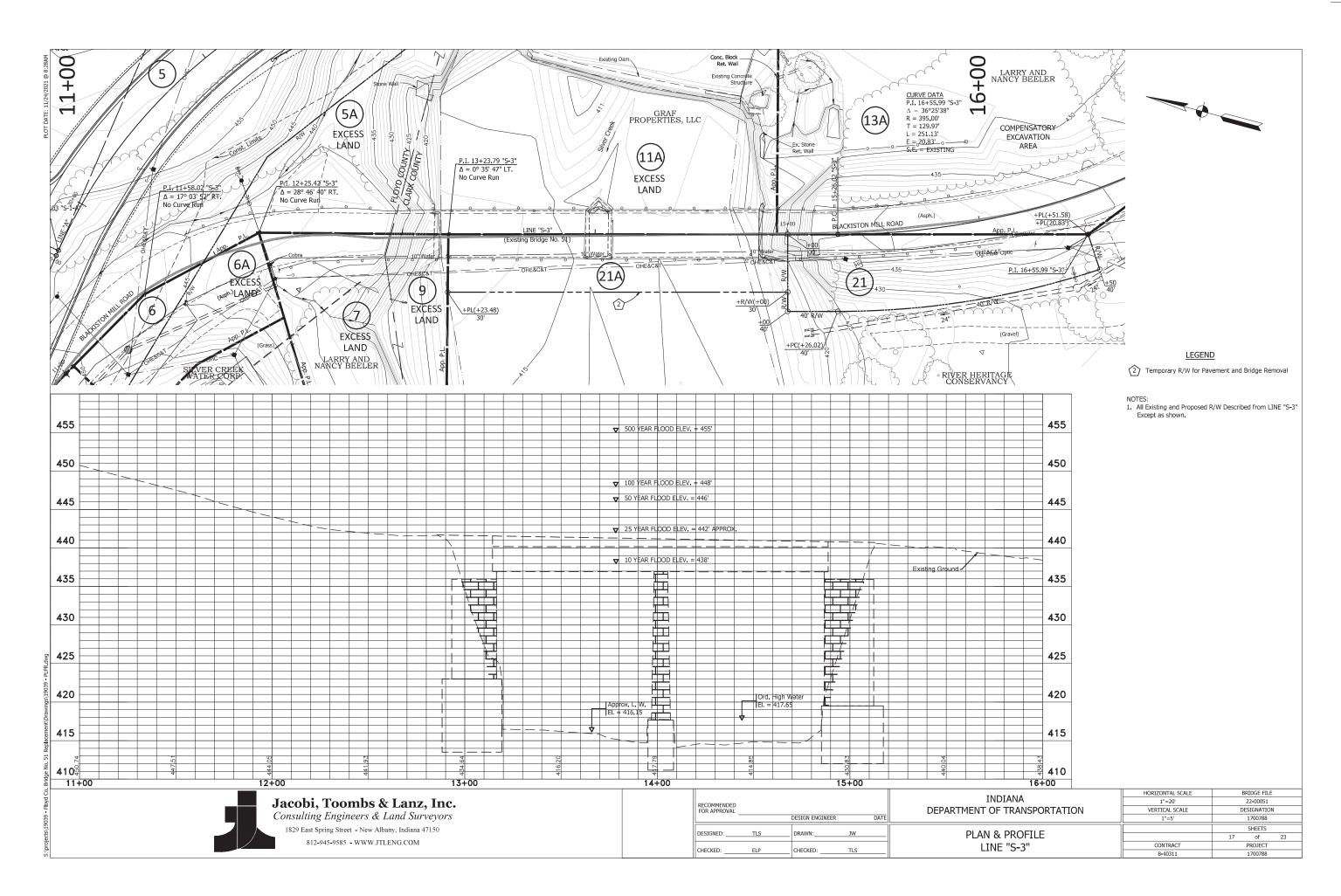


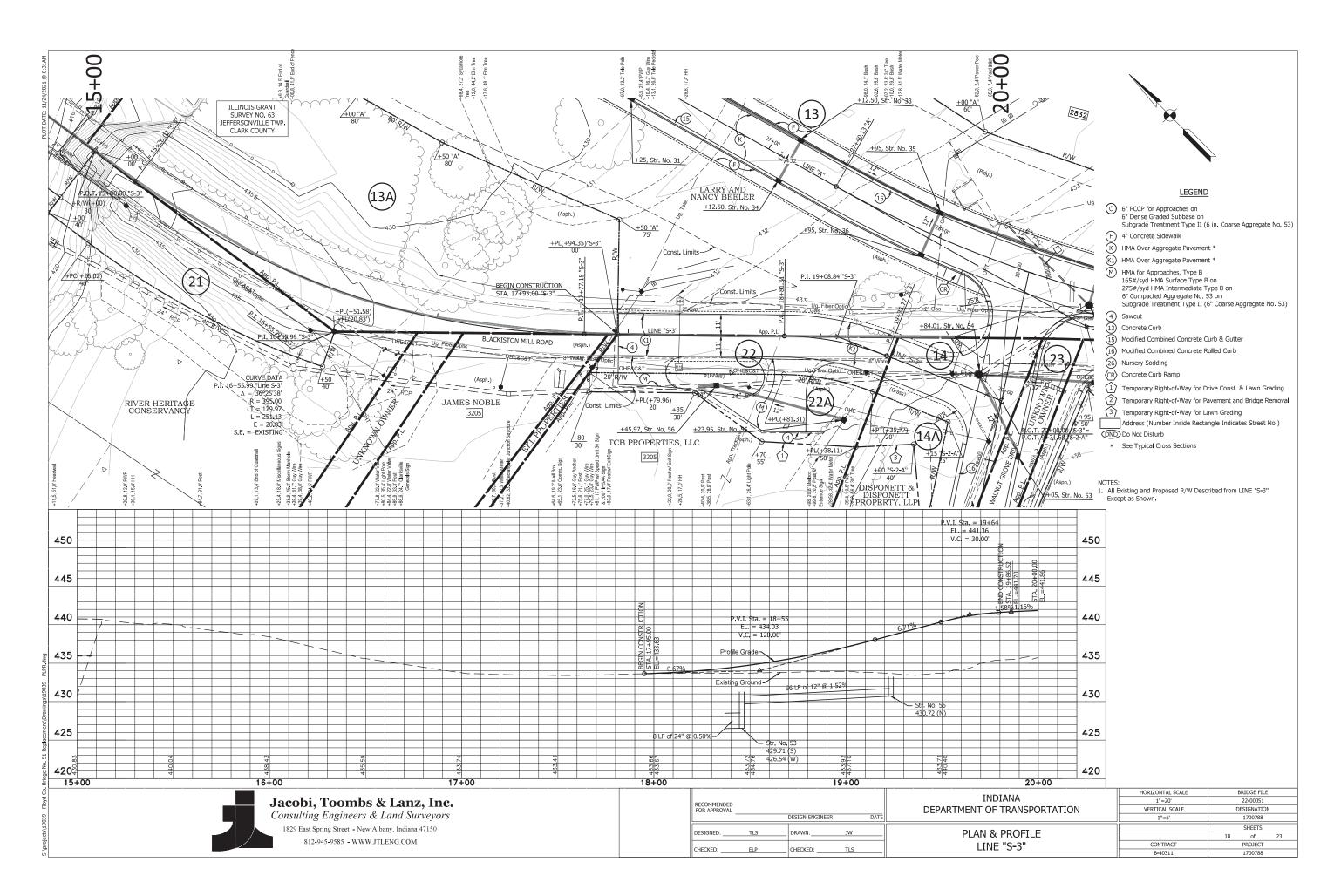












PROJECT	DESIGNATION
1700788	1700788
CONTRACT	
B-40311	

STRUCTURE INFORMATION				
STRUCTURE	TYPE	SPAN AND SKEW	OVER	STATION
22-00051	PRESTRESSED CONCRETE I-BEAM	3 SPANS: 66'-9", 80'-0" & 66'-9" SKEW: 25° Rt.	SILVER CREEK	23+62.25 Line "A"

APPROVED BY:	DATE:
FLOYD COUNTY BOARD	OF COMMISSIONERS

Shawn Carruthers, President

John Schellenberger, Member

Tim Kamer, Member

EMPLOYEE IN RESPONSIBLE CHARGE

Don Lopp

Director of Operations and County Planner

FLOYD COUNTY ATTORNEY

Richard Fox

FLOYD COUNTY ENGINEER

Horacio Urieta, P.E.

INDIANA DEPARTMENT OF TRANSPORTATION

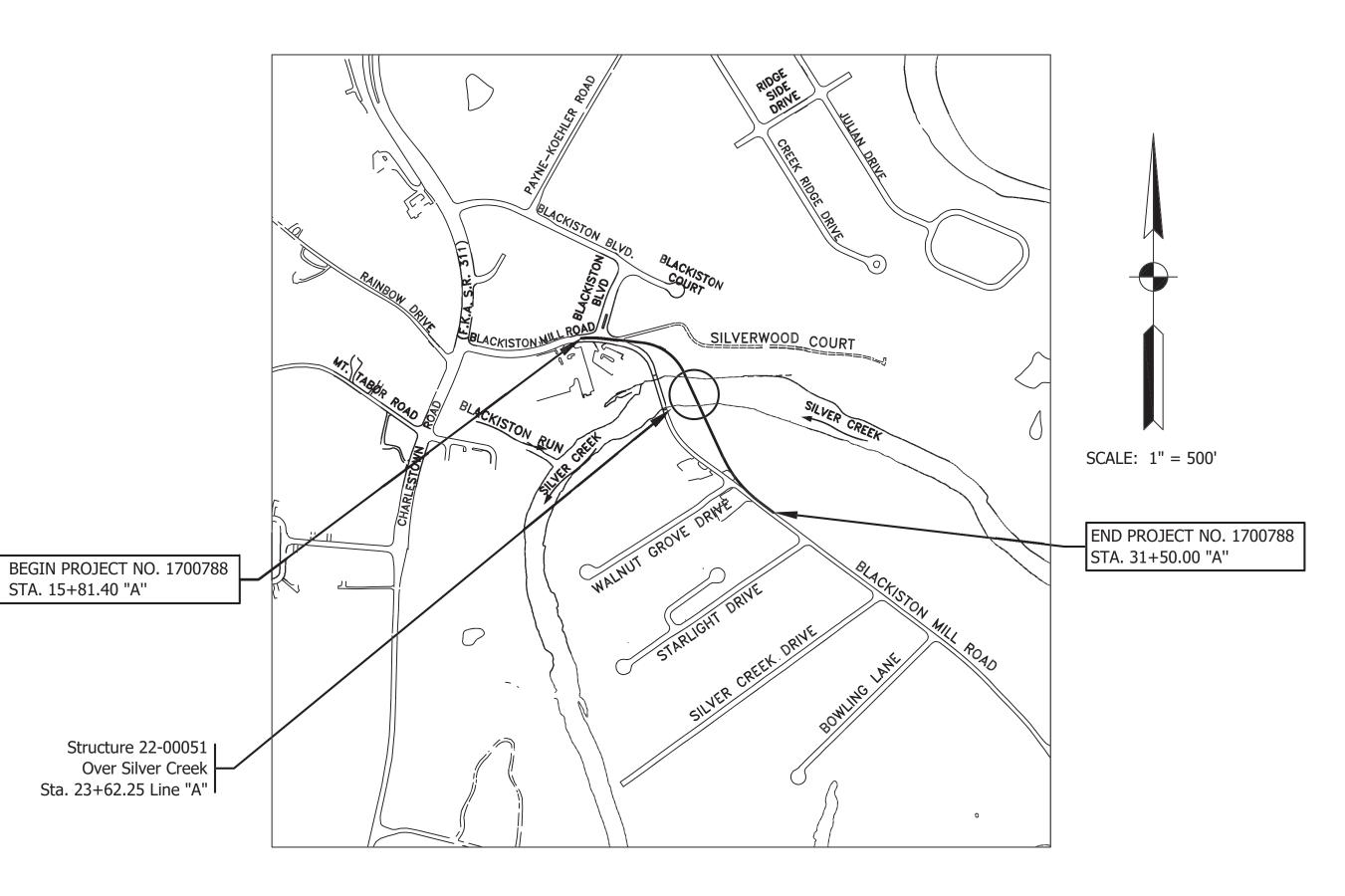


BRIDGE PLANS

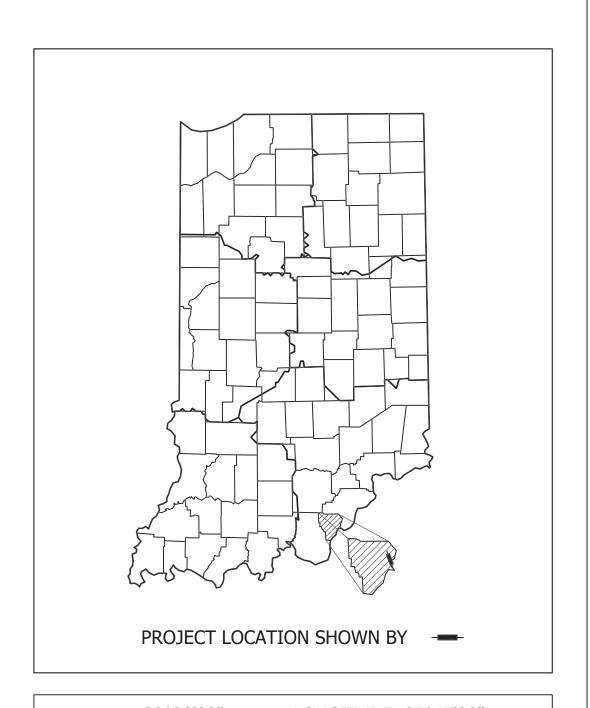
FOR SPANS OVER 20 FEET ROUTE: BLACKISTON MILL ROAD

PROJECT NO. 1700788 PROJECT NO. 1700788 R/W PROJECT NO. 1700788 CONST.

Bridge No. 51 Replacement on Blackiston Mill Road over Silver Creek Located 0.2 Miles East of Charlestown Road in Survey Nos. 63 & 45 of the Clark Military Grant in New Albany Township, Floyd County, and Jeffersonville Township, Clark County, Indiana



TRAFFIC DATA	
A.A.D.T. (2016)	14,132 V.P.D.
A.A.D.T. (2042)	16,335 V.P.D.
D.H.V. (2042)	1,272 V.P.H.
DIRECTIONAL DISTRIBUTION	50 %
TRUCKS	7 % A.A.D.
	8.5 % D.H.V.
DECTONIDATA	
DESIGN DATA DESIGN SPEED	30 M.P.F
DESIGN SPEED	3R (NON-FREEWAY
DESIGN SPEED PROJECT DESIGN CRITERIA	3R (NON-FREEWAY MINOR ARTERIA
DESIGN SPEED PROJECT DESIGN CRITERIA FUNCTIONAL CLASSIFICATION	30 M.P.H 3R (NON-FREEWAY MINOR ARTERIA UBRAN/SUBURBAI ROLLIN



LATITUDE: 38°20'03"	LONGITUDE: 85°47'3	9"
BRIDGE LENGTH:	0.041	MI.
ROADWAY LENGTH:	0.256	MI.
TOTAL LENGTH: _	0.297	MI.
MAX. GRADE:	4.45	_%

UC:	051401010806

[INDIANA DEPARTMENT OF TRANSPORTATION STANDARD SPECIFICATIONS DATED 2021 TO BE USED WITH THESE PLANS]

812-945-9585 - WWW.JTLENG.COM

Jacobi, Toombs & Lanz, Inc. Consulting Engineers & Land Surveyors 1829 East Spring Street - New Albany, Indiana 47150

DATE INDIANA DEPARTMENT OF TRANSPORTATION

- 1	PLANS	JACOBI, TOOMBS AND LANZ, INC.		
	PREPARED BY:	CONSULTING ENGINEERS	812-945-9585	
	_		PHONE NUMBER	
	CERTIFIED BY:			
		PRESIDENT	DATE	
	CERTIFIED BY:			
	_	TRANSPORTATION MANAGER	DATE	

BRIDGE FILE 22-00051 DESIGNATION 1700788 SHEETS of CONTRACT PROJECT B-40311 1700788

