

121. View of upland area south of Silver Creek from western PSL, looking southeast. (Taken 5/11/2021)



123. View of upland area south of Silver Creek from western PSL, looking northwest. (Taken 5/11/2021)



122. View of upland area south of Silver Creek from western PSL, looking southwest. (Taken 5/11/2021)



124. View of upland area, looking northwest. (Taken 5/11/2021)





125. View of upland area, looking northeast. (Taken 5/11/2021)



126. View of upland area, looking southwest. (Taken 5/11/2021)

SITE PHOTOGRAPHS—5/14/2020 and 5/11/2021 Floyd County Bridge No. 51

Bridge Replacement New Albany Township, Floyd County and Jeffersonville Township, Clark County, Indiana Des. No. 1700788 B-29





127. View of upland area, looking southwest. (Taken 5/11/2021)



128. View of upland area, looking northeast. (Taken 5/11/2021)

SITE PHOTOGRAPHS—5/14/2020 and 5/11/2021 Floyd County Bridge No. 51 Bridge Replacement New Albany Township, Floyd County and Jeffersonville Township, Clark Coun



New Albany Township, Floyd County and Jeffersonville Township, Clark County, Indiana Des. No. 1700788 B-30



129. View of upland area, looking south. (Taken 5/11/2021)



130. View of upland area, looking northeast. (Taken 5/11/2021)



131. View of upland area, looking southeast. (Taken 5/11/2021)





132. View of upland area, looking southwest. (Taken 5/11/2021)



134. View of upland area, looking southwest. (Taken 5/11/2021)



133. View of upland area, looking southwest. (Taken 5/11/2021)



135. View of Walnut Grove Rd. ROW from PSL, looking southeast. (Taken 5/11/2021)





136. View of upland area, looking southeast. (Taken 5/11/2021)



138. View of upland area, looking south. (Taken 5/11/2021)



137. View of upland area, looking southeast. (Taken 5/11/2021)



139. View of upland area, looking southwest. (Taken 5/11/2021)





140. View of upland area, looking northwest. (Taken 5/11/2021)



142. View of upland area, looking southwest. (Taken 5/11/2021)



141. View of upland area, looking northeast. (Taken 5/11/2021)



143. View of upland area, looking southwest. (Taken 5/11/2021)





144. View of upland area, looking northeast. (Taken 5/11/2021)



146. View of Blackiston Mill Rd ROW, looking west. (Taken 5/11/2021)



145. View of upland area, looking southeast. (Taken 5/11/2021)



147. View of SP-4, Upland Sampling Point 4, soil profile. (Taken 5/11/2021)





148. View of SP-4, Upland Sampling Point 4, looking southwest. (Taken 5/11/2021)



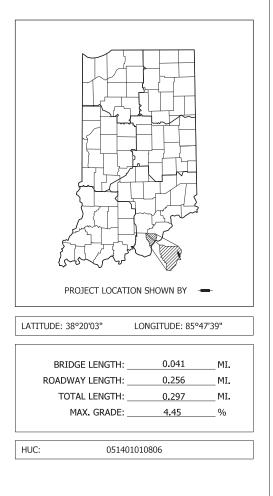
149. View of SP-4, Upland Sampling Point 4, looking northeast. (Taken 5/11/2021)



APPENDIX B: Graphics Part 2: Pages B-37 to B-65

PROJECT DESIGNATION © 1700788 1700788 CONTRACT	INDIANA DEPARTMENT OF TRANSPORTATION
STRUCTURE INFORMATION	
STRUCTURE TYPE SPAN AND SKEW OVER STATION	
PRESTRESSED 3 SPANS: 66'-9", CONCRETE 22+00051 23+62.25 L-BEAM SKEW: 25° Rt. SILVER CREEK Line "A"	
	CF TRANS
	BRIDGE PLANS
	FOR SPANS OVER 20 FEET
	ROUTE: BLACKISTON MILL ROAD
	PROJECT NO. 1700788 P.E.
	PROJECT NO. 1700788 R/W
	PROJECT NO. 1700788 CONST.
APPROVED BY: DATE: FLOYD COUNTY BOARD OF COMMISSIONERS	
TEOTO COUNTI BOARD OF COMMISSIONERS	Bridge No. 51 Replacement on Blackiston Mill Road over Silver Creek Located 0.2 Miles East of Charlestown Road in Survey Nos. 63 & 45
Shawn Carruthers, President	of the Clark Military Grant in New Albany Township, Floyd County,
	and Jeffersonville Township, Clark County, Indiana
John Schellenberger, Member	
	and the second sec
Tim Kamer, Member	
EMPLOYEE IN RESPONSIBLE CHARGE	
EMPLOTEE IN RESPONSIBLE CHARGE	CALCADOR AND
Don Lopp	
Director of Operations and County Planner	
	SILVERWOOD COURT
FLOYD COUNTY ATTORNEY	Star Colo S Buggeres
	SCALE: 1" = 500'
Richard Fox	
FLOYD COUNTY ENGINEER	END PROJECT NO. 1700788
	BEGIN PROJECT NO. 1700788 STA. 15+81.40 "A"
Horacio Urieta, P.E	Charlent Dane Att 80
	received with the second secon
Drawing	Structure 22-00051
- ment ()	Over Silver Creek
1 Repla	
je Vo 5	
Jacobi, Toombs & Lanz, Inc.	PLANS JACOBI, TOOMBS AND LANZ, INC. PREPARED BY: CONSULTING ENGINEERS 812-945-9585 PHONE NUMBER
Consulting Engineers & Land Surveyors 1829 East Spring Street - New Albany, Indiana 47150	CERTIFIED BY:
829 East Spring Street - New Albany, Indiana 4/150 812-945-9585 - WWW.JTLENG.COM	APPROVED CERTIFIED BY:
iii	INDIANA DEPARTMENT OF TRANSPORTATION DATE TRANSPORTATION MANAGER DATE

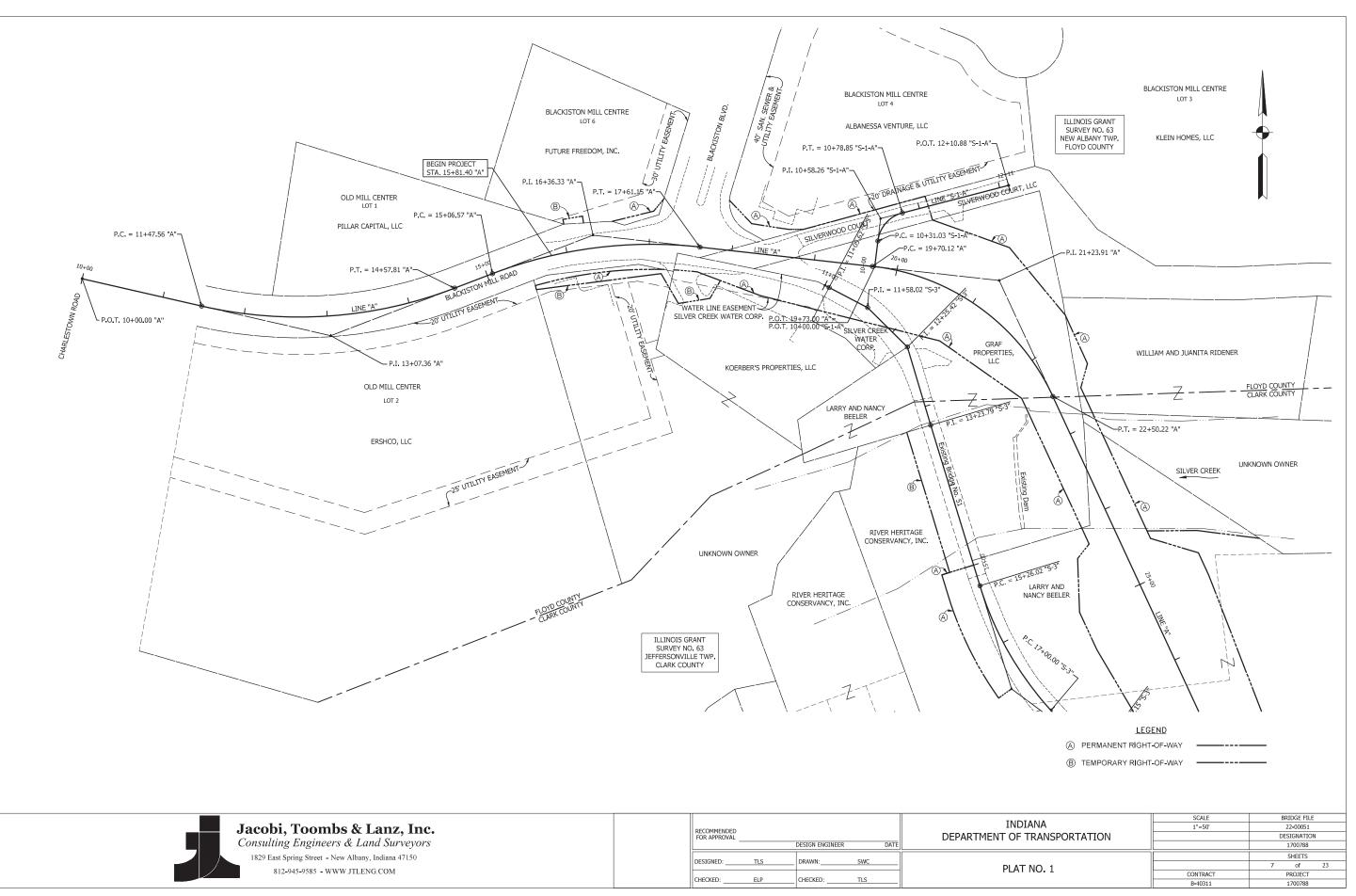
TRAFFIC DATA	
A.A.D.T. (2016)	14,132 V.P.D.
A.A.D.T. (2042)	16,335 V.P.D.
D.H.V. (2042)	1,272 V.P.H.
DIRECTIONAL DISTRIBUTION	50 %
TRUCKS	7 % A.A.D.T.
	8.5 % D.H.V.
DESIGN DATA	
DESIGN SPEED	30 M.P.H.
	30 M.P.H. 3R (NON-FREEWAY)
DESIGN SPEED	
DESIGN SPEED PROJECT DESIGN CRITERIA	3R (NON-FREEWAY)
DESIGN SPEED PROJECT DESIGN CRITERIA FUNCTIONAL CLASSIFICATION	3R (NON-FREEWAY) MINOR ARTERIAL

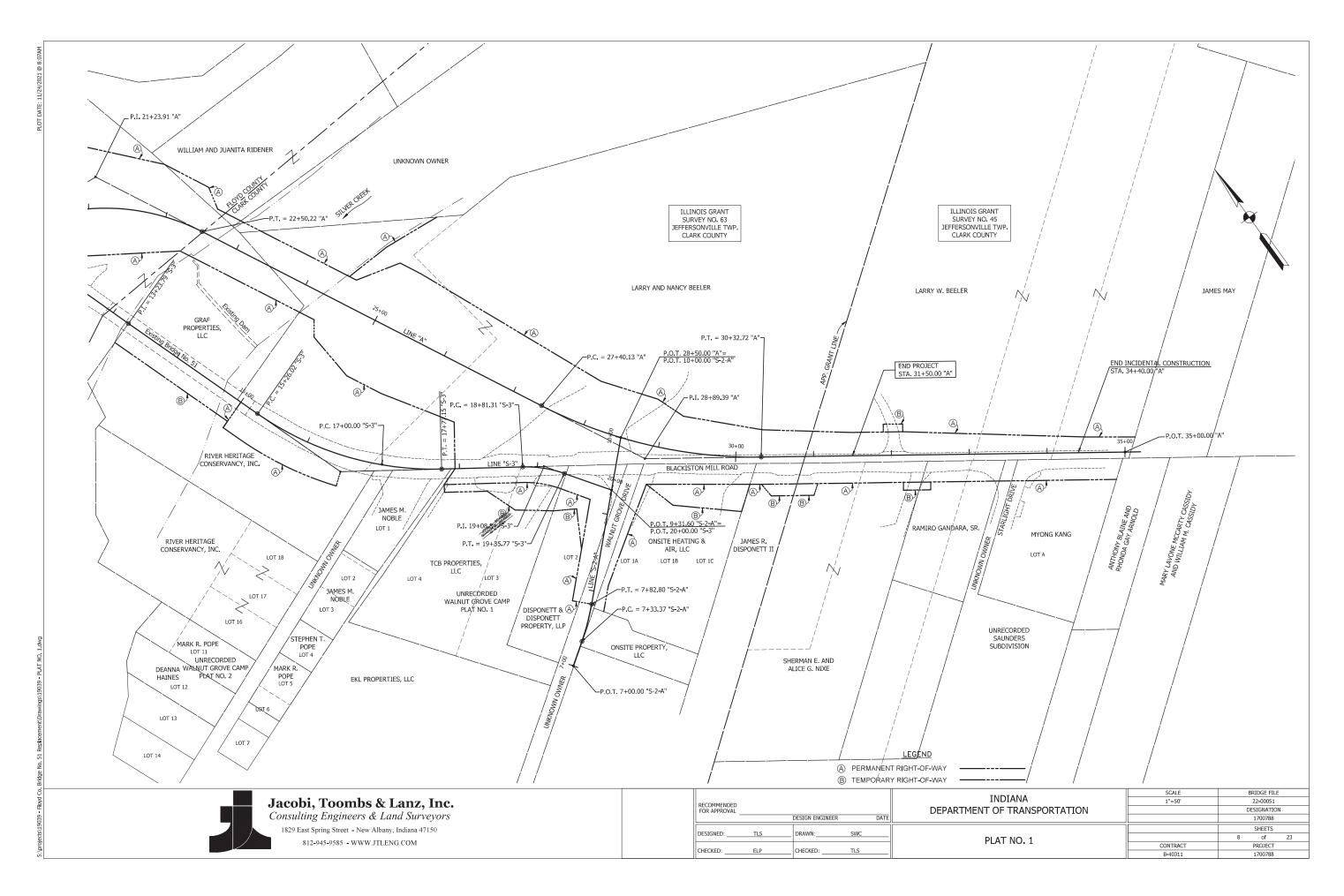


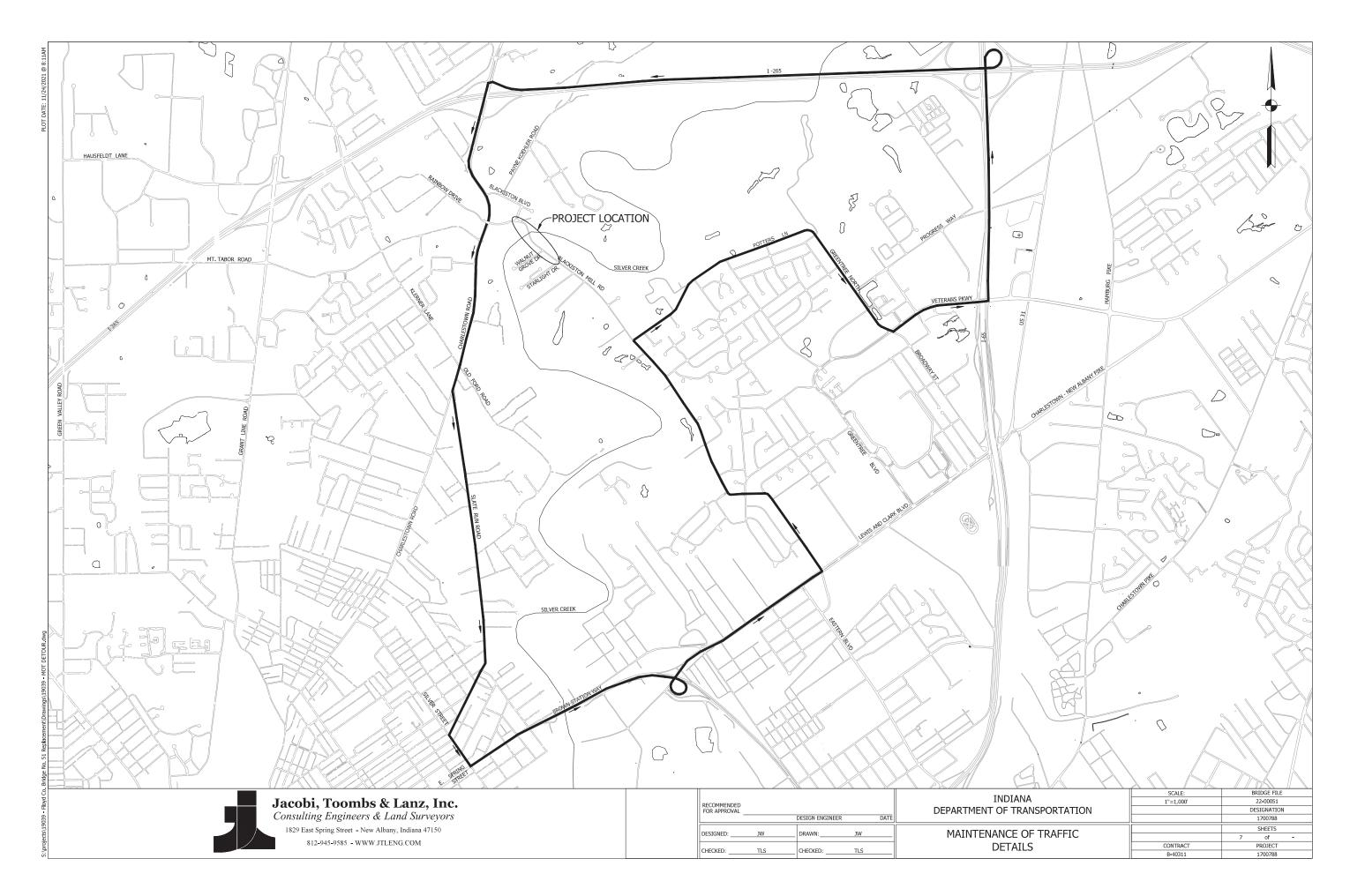
[INDIANA DEPARTMENT OF TRANSPORTATION STANDARD SPECIFICATIONS DATED 2021 TO BE USED WITH THESE PLANS]

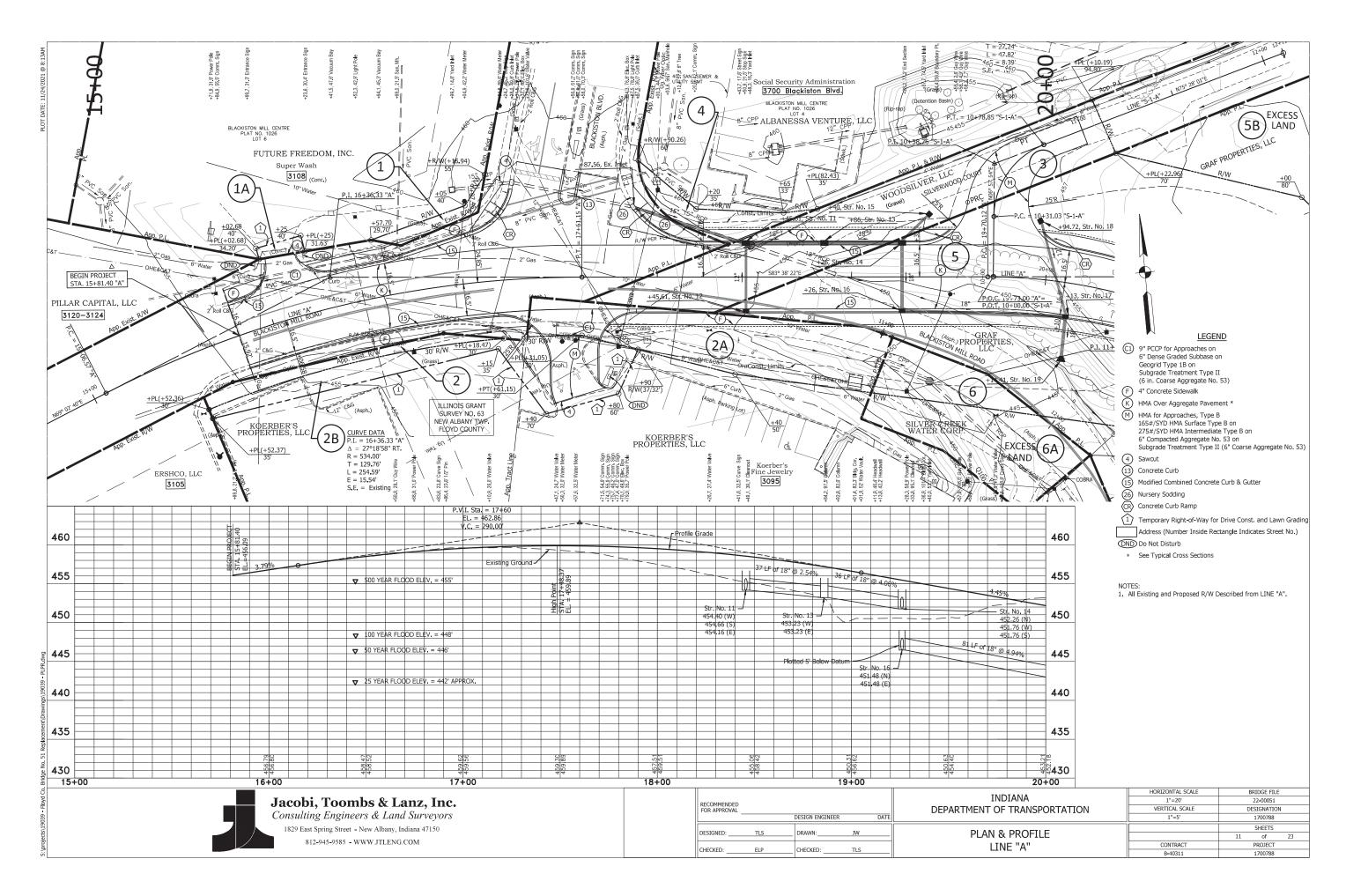
	BRIDGE FILE
	22-00051
	DESIGNATION
	1700788
	SHEETS
	1 of -
CONTRACT	PROJECT
B-40311	1700788

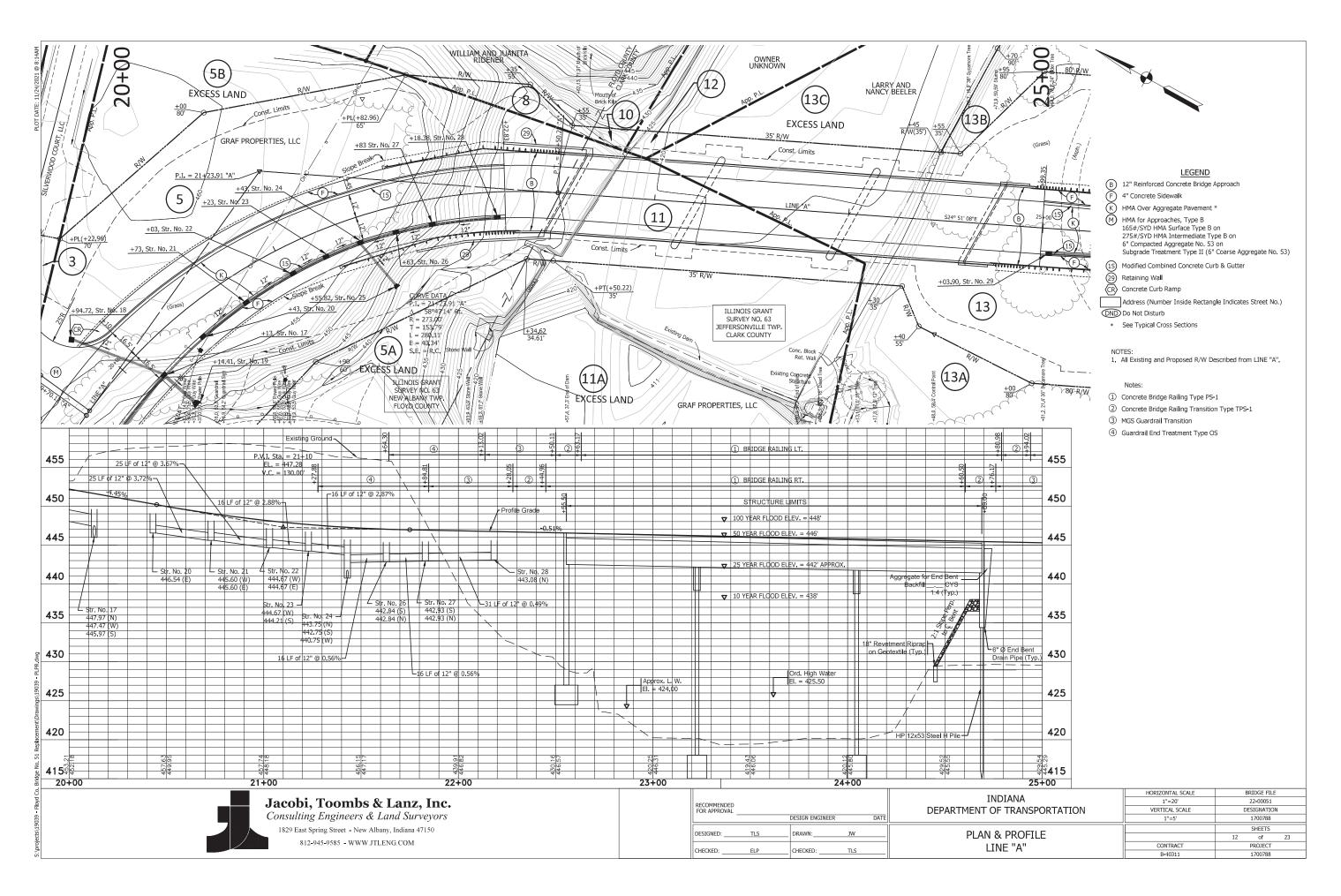
OT DATE: 11/24/2021 @ 8:

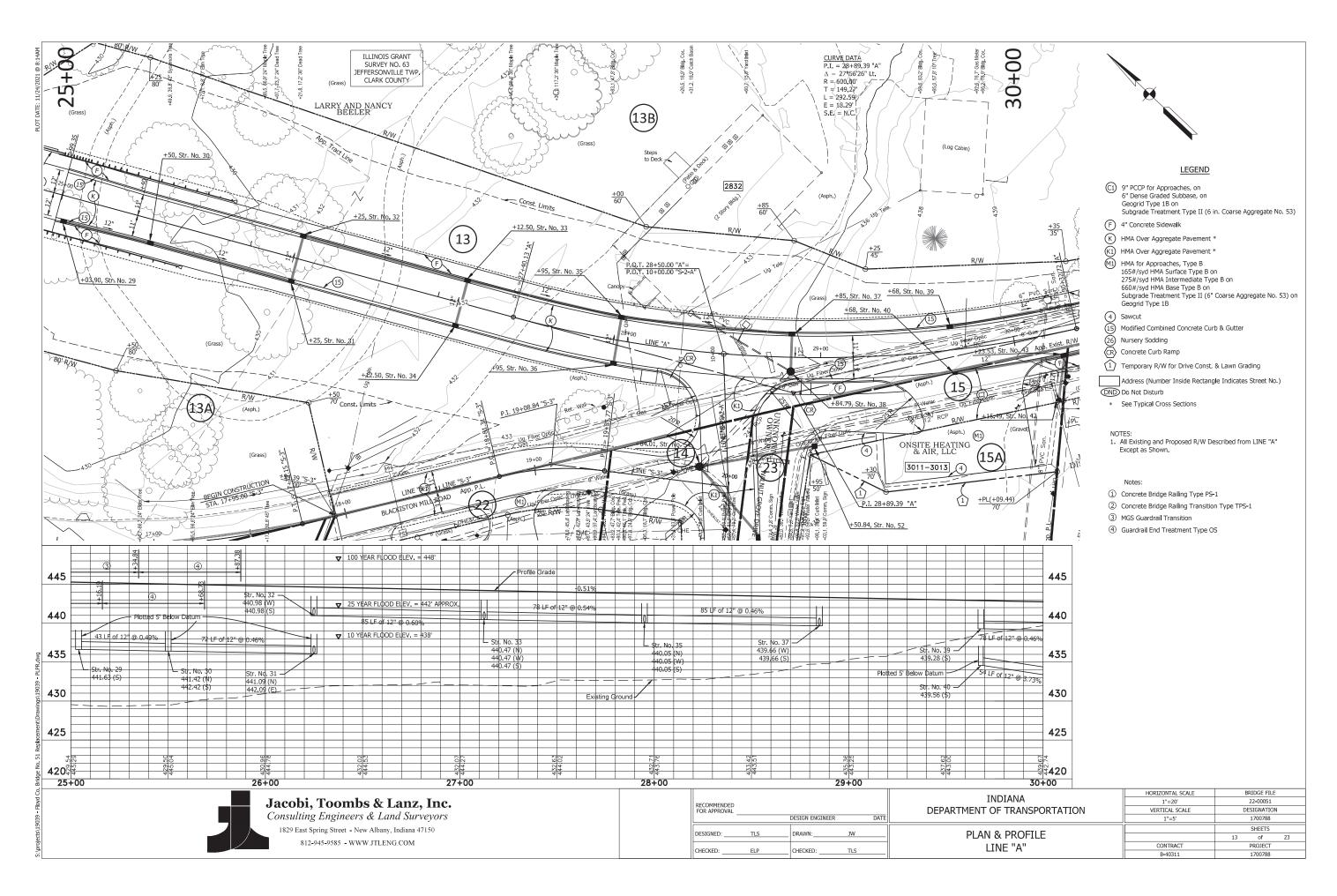


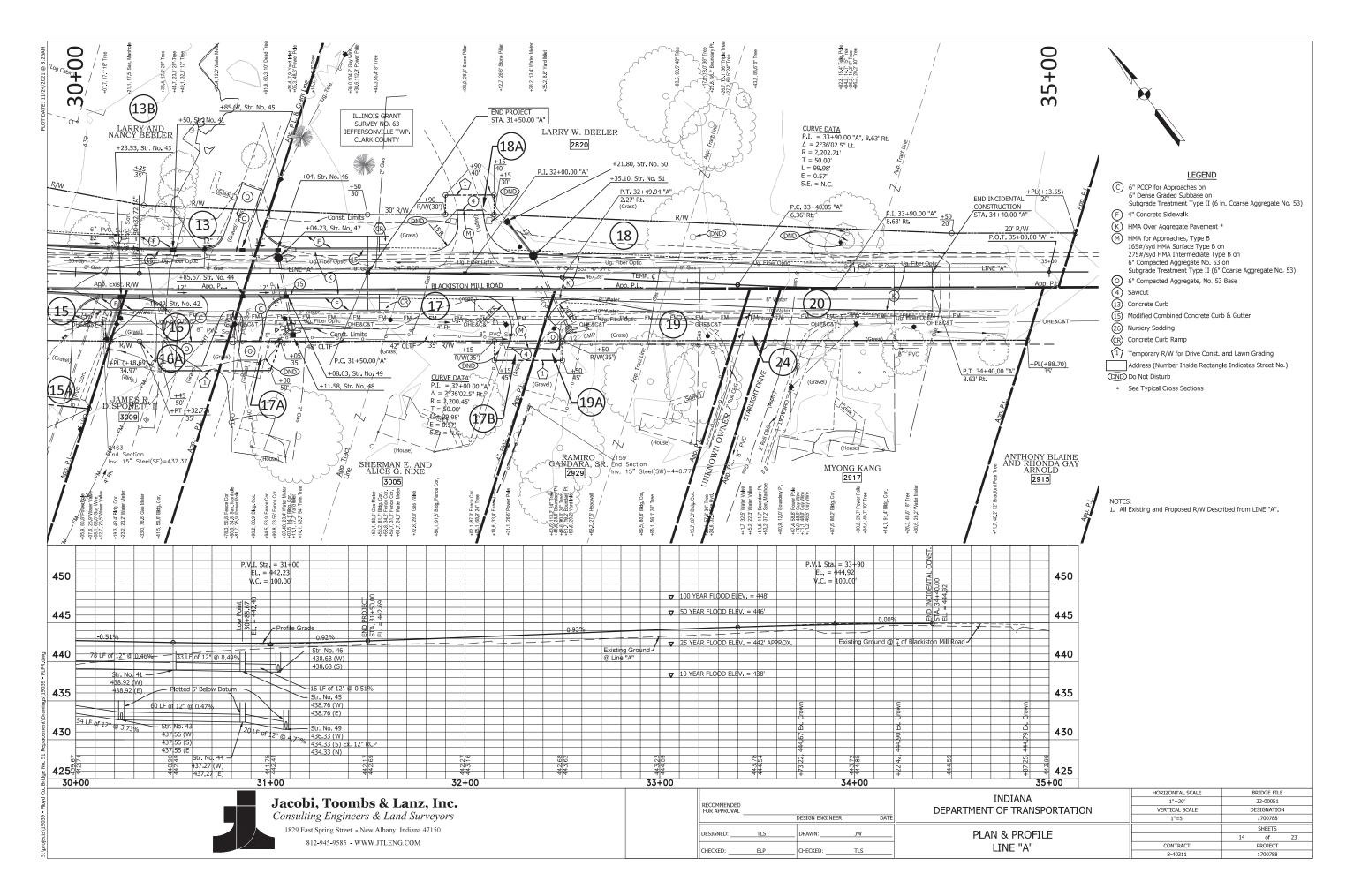


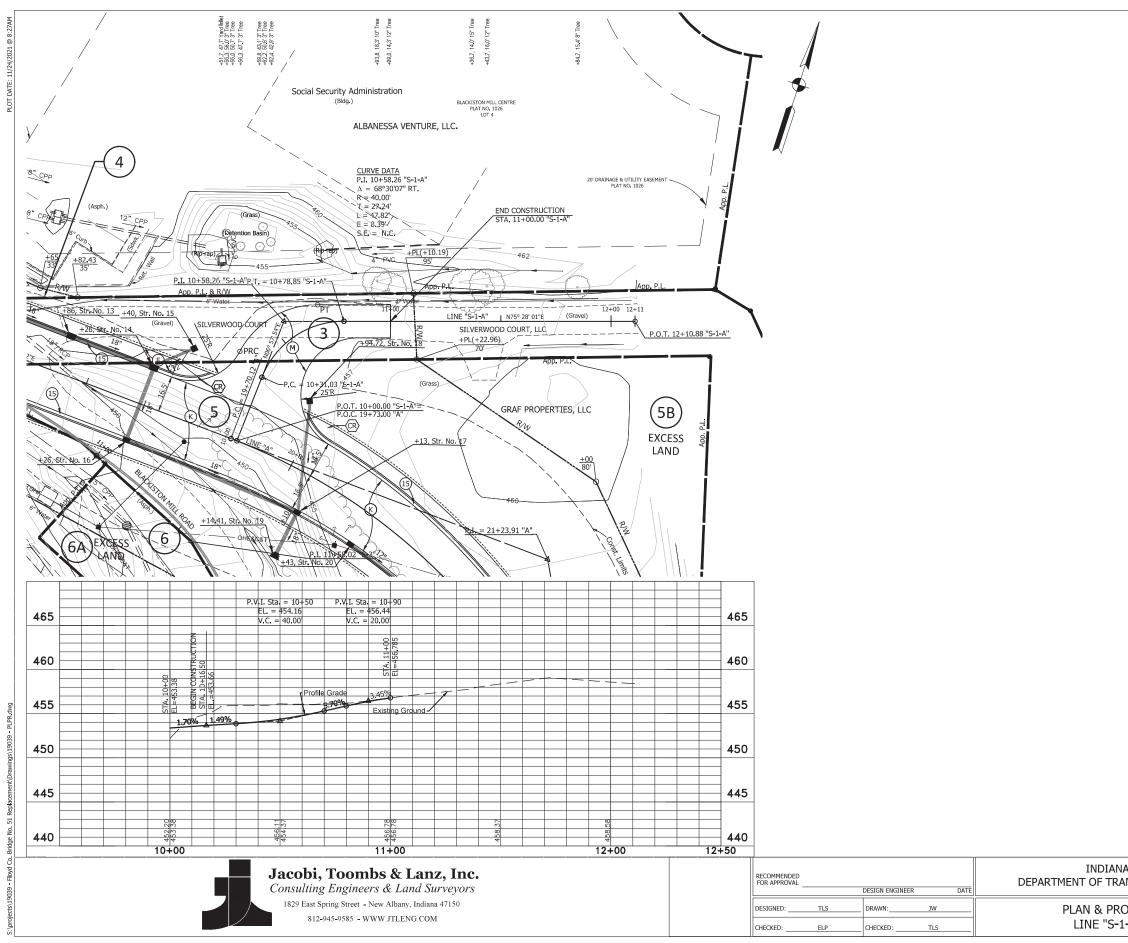












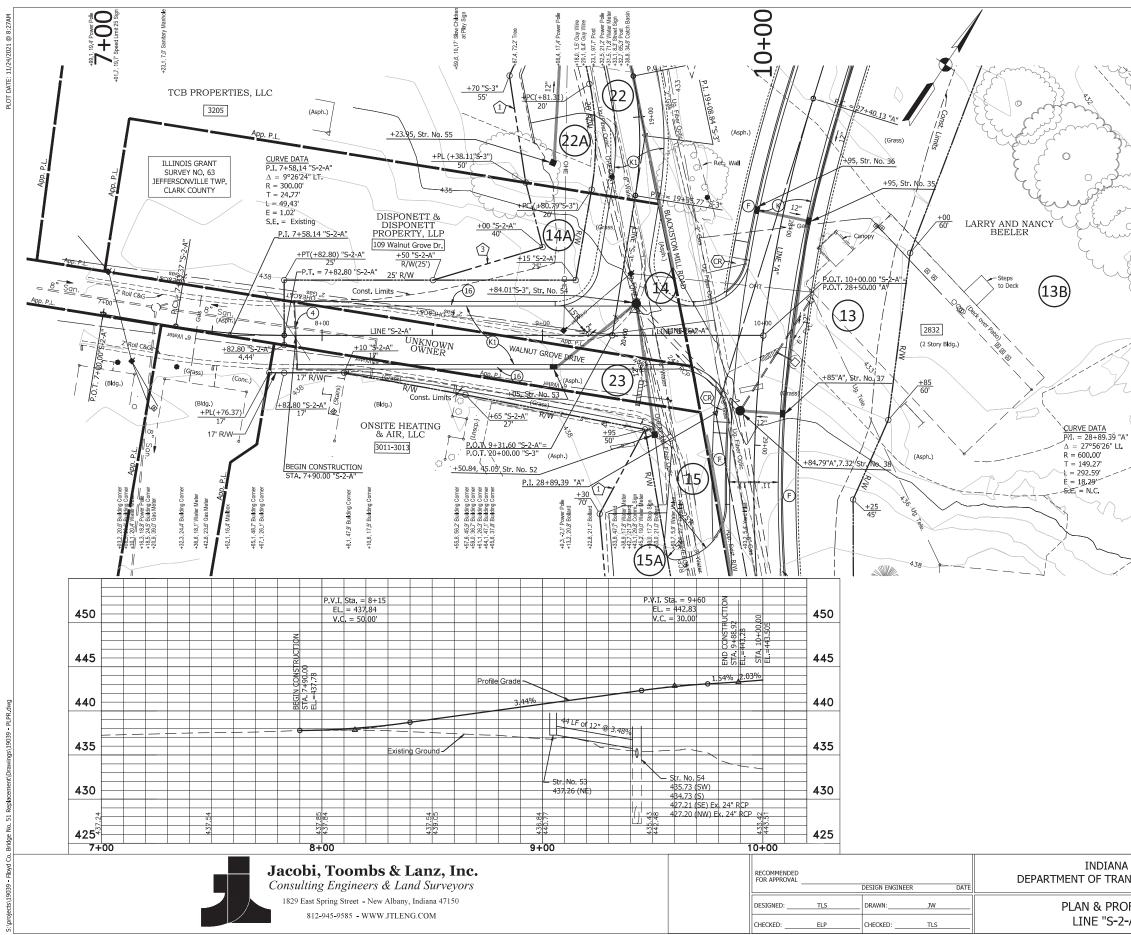
LEGEND

 \sim

Ð	4" Concrete Sidewalk
K	HMA Over Aggregate Pavement *
M	HMA for Approaches 165#/SYD HMA Surface Type M on 275#/SYD HMA Intermediate Type M on 6" Compacted Aggregate No. 53 on Subgrade Treatment Type II (6" Coarse Aggregate No. 53)
(15)	Modified Combined Concrete Curb & Gutter
(CR)	Concrete Curb Ramp
	Address (Number Inside Rectangle Indicates Street No.)
OND	Do Not Disturb
*	See Typical Cross Sections

NOTES: 1. All Existing and Proposed R/W Described from LINE "A".

	HORIZONTAL SCALE	BRIDGE FILE		
A	1"=20'		22-00051	
ANSPORTATION	VERTICAL SCALE	C	DESIGNATION	
	1"=5'	1700788		
			SHEETS	
OFILE		15	of	23
I-A''	CONTRACT		PROJECT	
E / (B-40311		1700788	



LEGEND

F 4" Concrete Sidewalk

 K
 HMA Over Aggregate Pavement *

 K1
 HMA Over Aggregate Pavement *

 A
 Sawcut

 Modified Combined Concrete Curb & Gutter

(16) Roll Curb & Gutter

CR Concrete Curb Ramp

Temporary R/W for Drive Const. & Lawn Grading

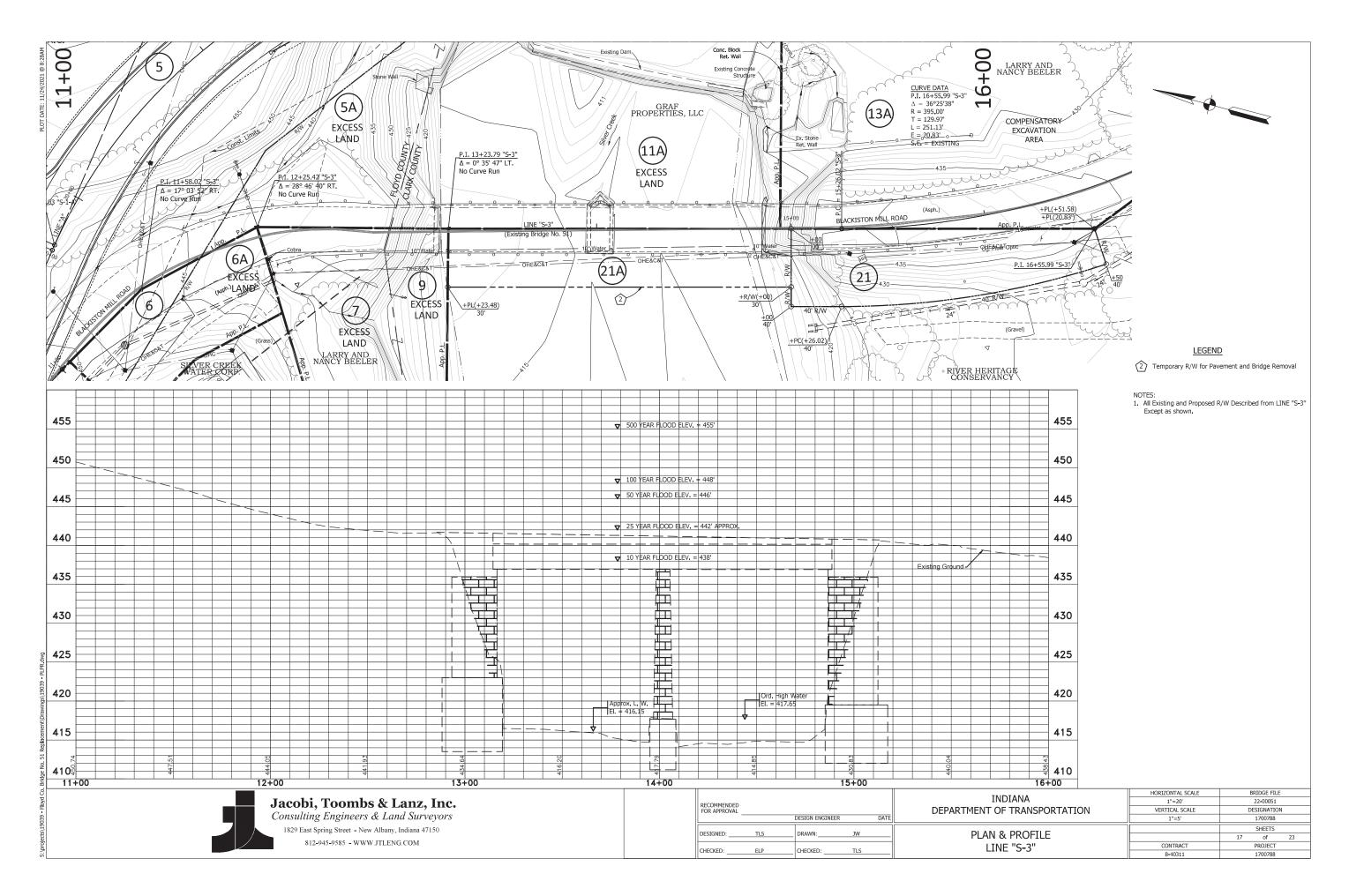
Temporary R/W for Lawn Grading

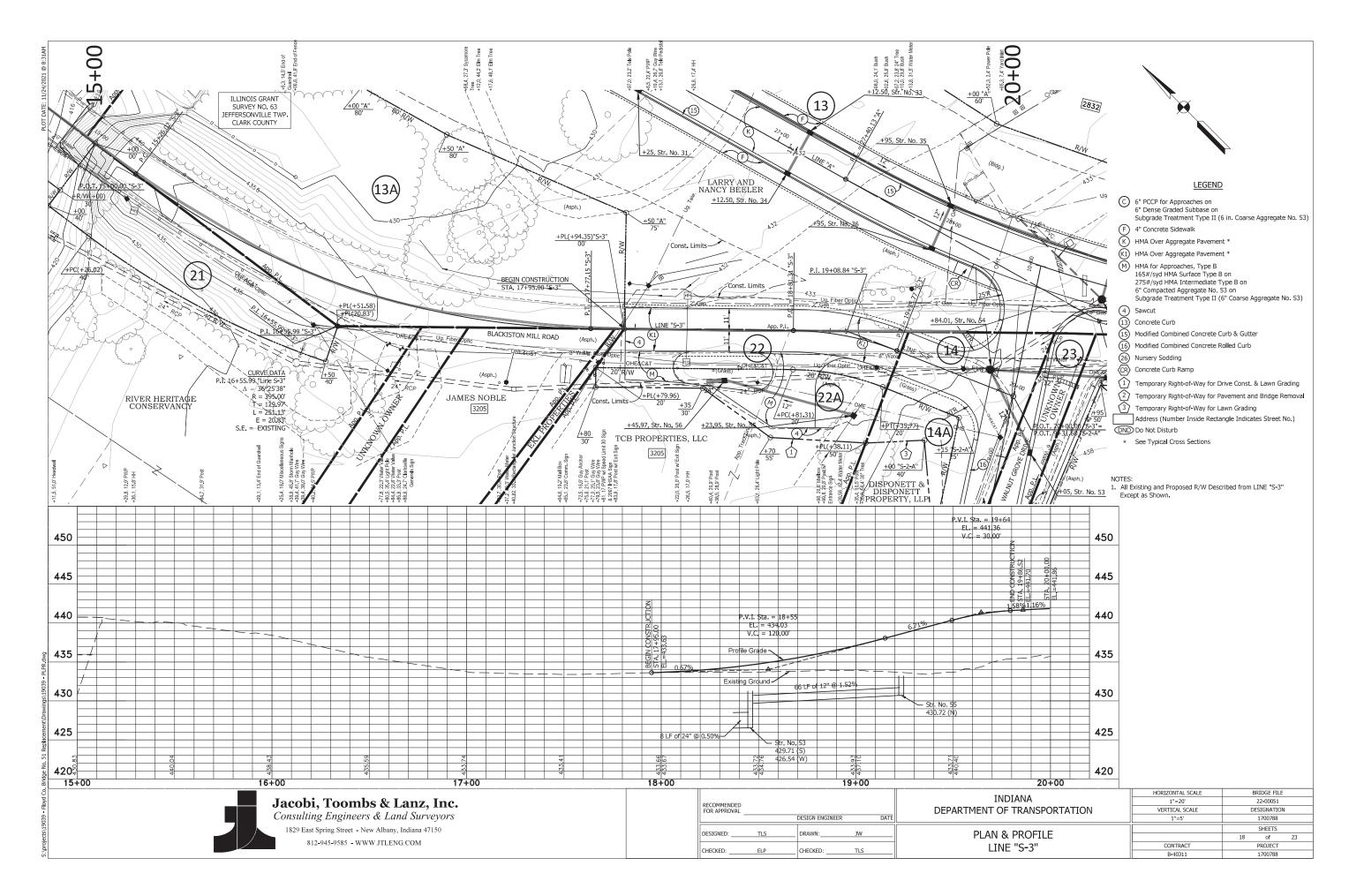
Address (Number Inside Rectangle Indicates Street No.) OND Do Not Disturb

* See Typical Cross Sections

NOTES: 1. All Existing and Proposed R/W Described from LINE "A", Except as Shown.

•	HORIZONTAL SCALE	CALE BRIDGE FILE		E
A	1"=20'		22-00051	
ANSPORTATION	VERTICAL SCALE	D	DESIGNATION	
	1"=5'	1700788		
			SHEETS	
OFILE		16	of	23
2-А"	CONTRACT	PROJECT		
	B-40311		1700788	





PROJECT	DESIGNATION
1700788	1700788
CONTRACT	
B-40311	

STRUCTURE INFORMATION						
STRUCTURE TYPE SPAN AND SKEW OVER STATIO						
22-00051	PRESTRESSED CONCRETE I-BEAM	3 SPANS: 66'-9", 80'-0" & 66'-9" SKEW: 25° Rt.	SILVER CREEK	23+62.25 Line "A"		

DATE: ___ APPROVED BY: FLOYD COUNTY BOARD OF COMMISSIONERS

Shawn Carruthers, President

John Schellenberger, Member

Tim Kamer, Member

EMPLOYEE IN RESPONSIBLE CHARGE

Don Lopp Director of Operations and County Planner

FLOYD COUNTY ATTORNEY

Richard Fox

FLOYD COUNTY ENGINEER

Horacio Urieta, P.E.

STA. 15+81.40 "A"



Jacobi, Toombs & Lanz, Inc. Consulting Engineers & Land Surveyors 1829 East Spring Street - New Albany, Indiana 47150 812-945-9585 - WWW.JTLENG.COM

INDIANA DEPARTMENT OF TRANSPORTATION

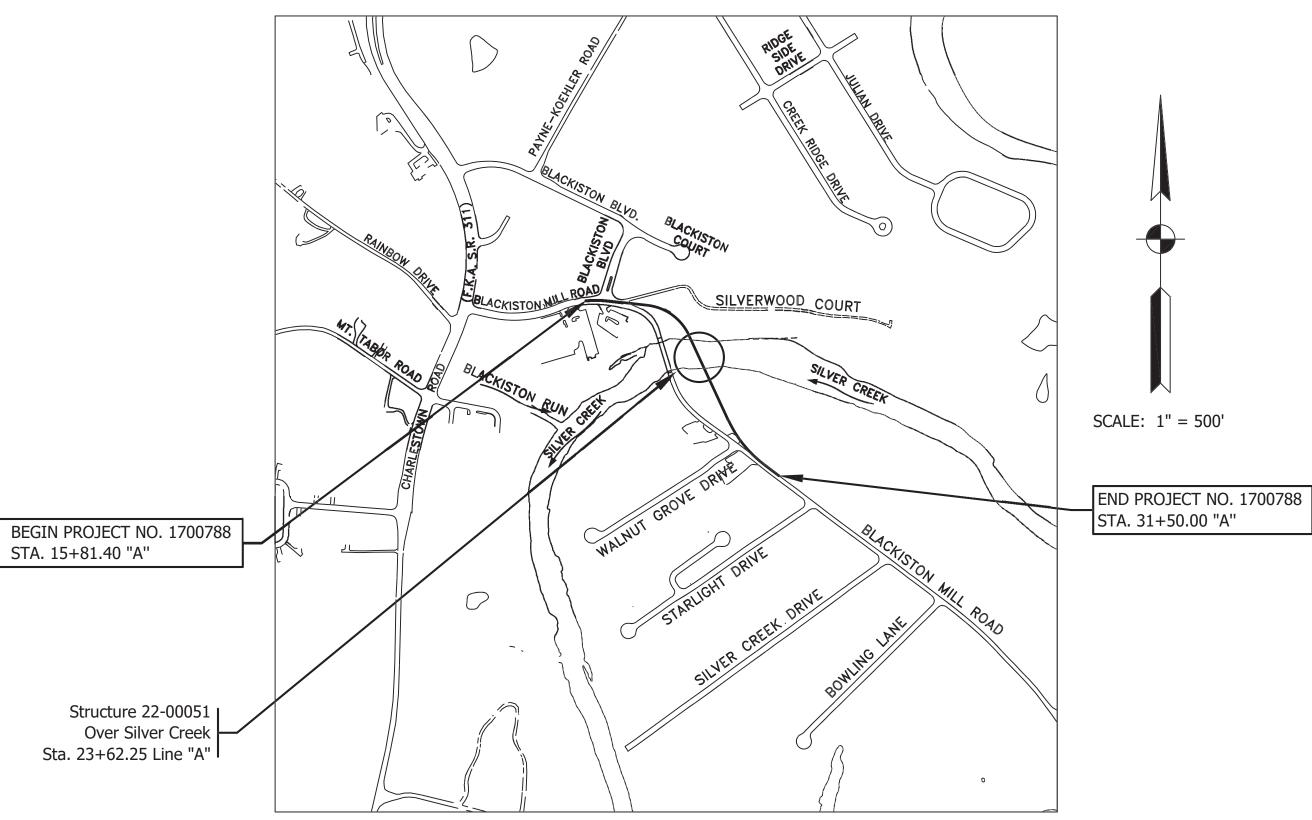


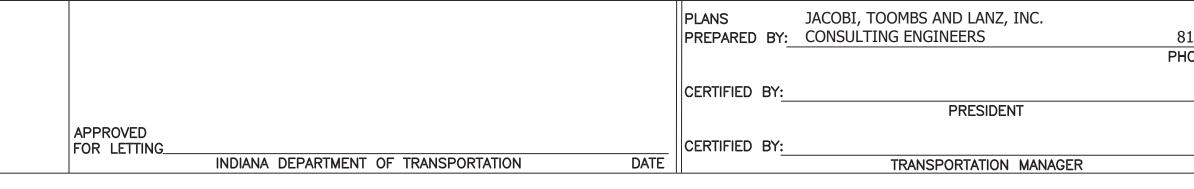
BRIDGE PLANS

FOR SPANS OVER 20 FEET ROUTE: BLACKISTON MILL ROAD

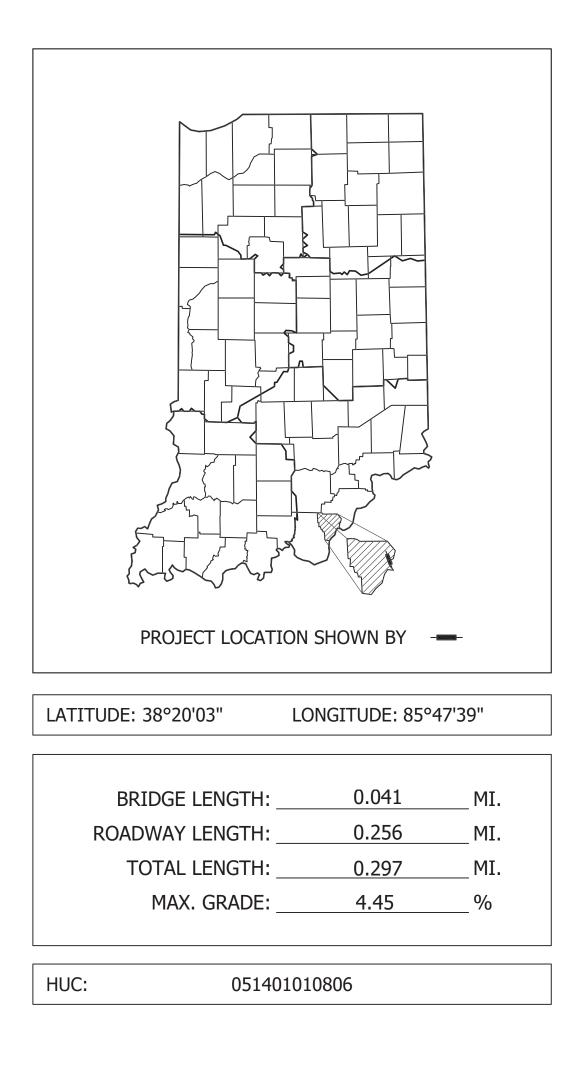
PROJECT NO. 1700788 P.E. PROJECT NO. 1700788 R/W CONST. PROJECT NO. 1700788

Bridge No. 51 Replacement on Blackiston Mill Road over Silver Creek Located 0.2 Miles East of Charlestown Road in Survey Nos. 63 & 45 of the Clark Military Grant in New Albany Township, Floyd County, and Jeffersonville Township, Clark County, Indiana



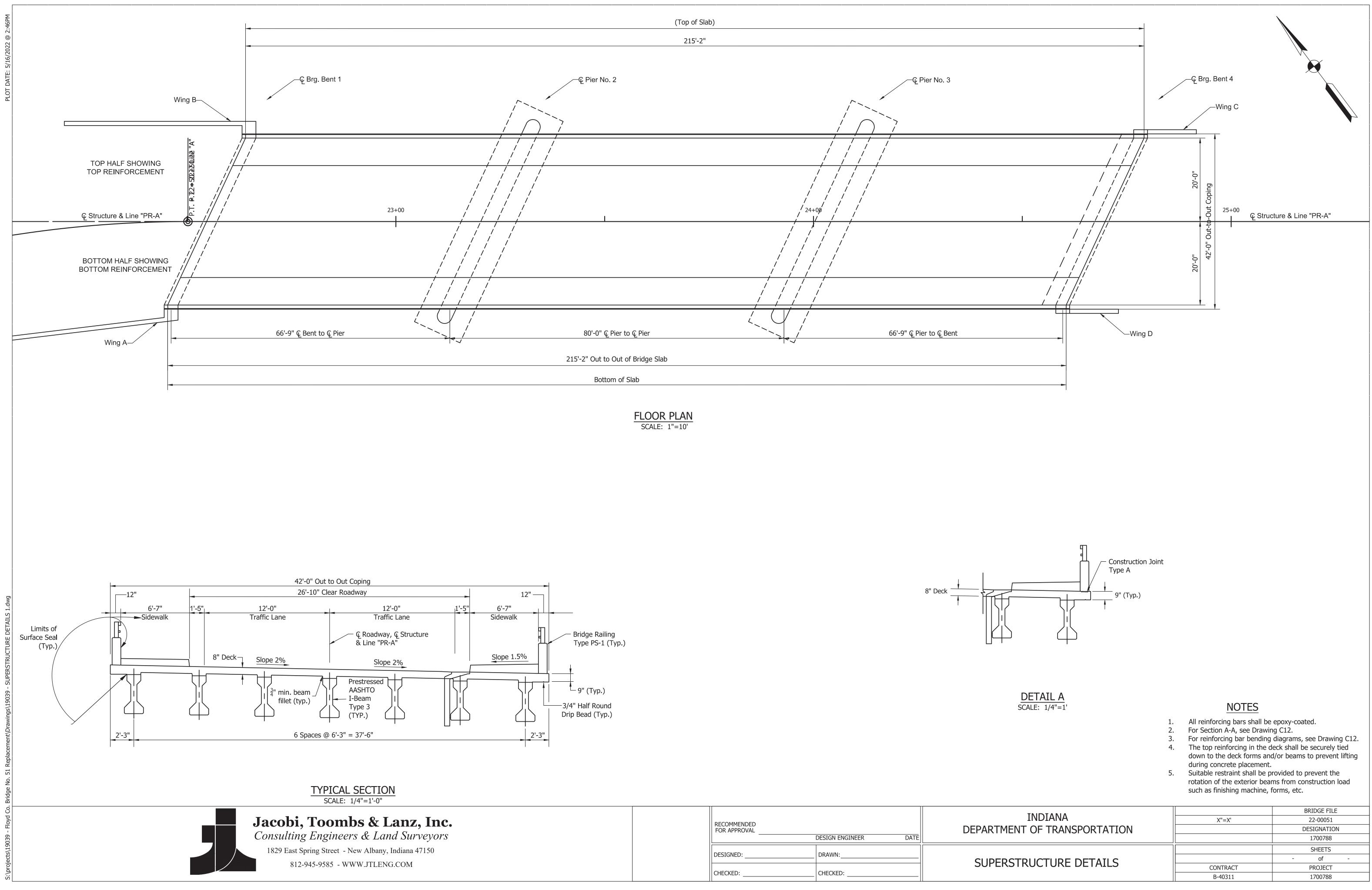


TRAFFIC DATA	
A.A.D.T. (2016)	14,132 V.P.D.
A.A.D.T. (2042)	16,335 V.P.D.
D.H.V. (2042)	1,272 V.P.H.
DIRECTIONAL DISTRIBUTION	50 %
TRUCKS	7 % A.A.D.T.
	8.5 % D.H.V.
DESIGN DATA	
DESIGN SPEED	30 M.P.H.
PROJECT DESIGN CRITERIA	3R (NON-FREEWAY)
FUNCTIONAL CLASSIFICATION	MINOR ARTERIAL
RURAL/URBAN	UBRAN/SUBURBAN
,	
TERRAIN	ROLLING



[INDIANA DEPARTMENT OF TRANSPORTATION STANDARD SPECIFICATIONS DATED 2021 TO BE USED WITH THESE PLANS]

			BRIDGE FILE
12-945-9585			22-00051
ONE NUMBER			DESIGNATION
			1700788
DATE			SHEETS
DATE			1 of -
		CONTRACT	PROJECT
DATE		B-40311	1700788



C. <i>vs</i>	RECOMMENDED FOR APPROVAL	DESIGN ENGINEER DATE	INDIANA DEPARTMENT OF TRANSPORTATION	X''=X'	BRIDGE FILE 22-00051 DESIGNATION 1700788
	DESIGNED:	ESIGNED: DRAWN:			SHEETS
			SUPERSTRUCTURE DETAILS		- of -
			JUPERSTRUCTURE DETAILS	CONTRACT	PROJECT
	CHECKED:	_ CHECKED:		B-40311	1700788

