BOB CUMMINGS LINCOLN TRAIL BRIDGE SR237 OVER THE OHIO RIVER Structure No. 237-62-6512C Des. No. 0710259 Bridge Rehabilitation Des. No. 0710260 Bridge Painting

> **Perry County, Indiana** Thursday, March 31, 2016





Welcome

Introduction of INDOT project officials

- Project Management
- Vincennes District construction, maintenance
- Public Involvement

Recognition of elected and local public officials







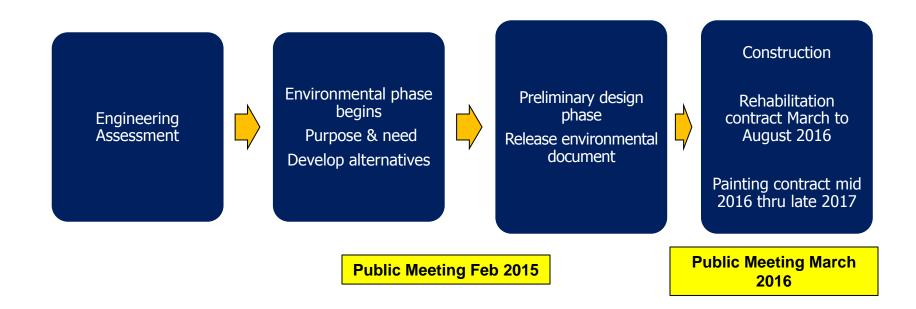
Project Stakeholders

- Indiana Department of Transportation
- Indiana Division Federal Highway Administration
- Perry County Indiana
- Hancock County Kentucky
- Local communities
- Elected public officials
- Community residents and citizens
- Commuters





Bridge Rehab and Painting

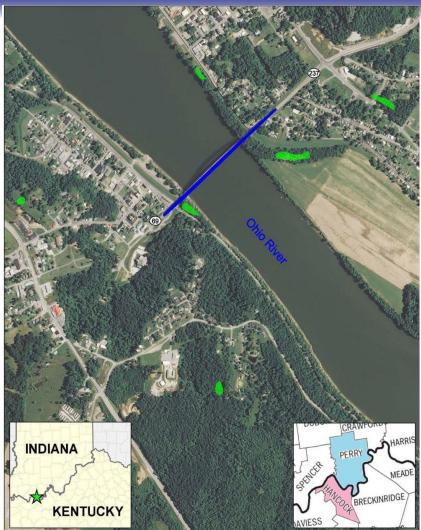






Project location

- SR 237 Bridge over the Ohio River between Cannelton, Indiana, and Hawesville, Kentucky.
- Located 0.38 miles south of SR 66, in Section 16, T-7-S, R-3-W, Troy Township, Perry County, Indiana and Hancock County, Kentucky.
- Referred to as KY-69 in Kentucky.







Project description

Rehabilitation Contract

- Retrofit locations of various structural details
- Address other highpriority repair items

Painting Contract

- A separate contract
- Follows Rehab
- Clean and paint the steel superstructure





Ind



Project Funding

INDOT

 Incorporated into the STIP on October 28, in STIP Amendment #14-31.

КҮТС

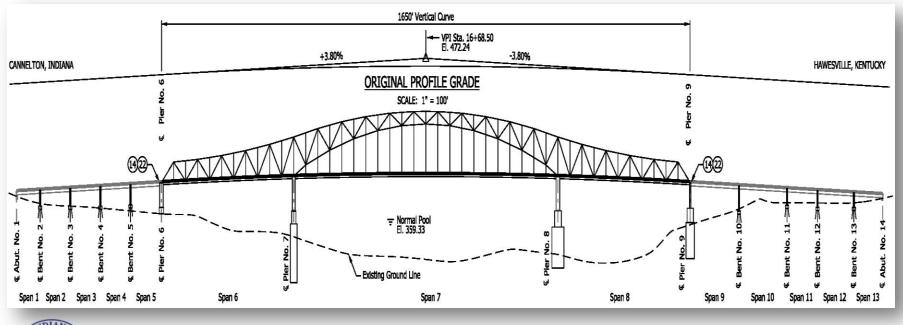
Pending incorporation







 The purpose of this project is to address the retrofits and deteriorated protective coating of the Bob Cummings Lincoln Trail Bridge.





Maintenance of Traffic

- Bridge will remain open to traffic during both projects
- Provide the greatest benefit to the motoring public during construction
- Most cost effective method possible





Cost benefit analysis

- Used cost benefit analysis to compare construction alternatives based on the following:
 - Duration of Construction Season
 - Network Delay
 - Length of Queues
 - Cost of Lost Time to the Motorist
 - Cost of Extra Travel Distance
 - Cost of Maintenance of Traffic
 - Construction Cost





Rehabilitation alternative

Staged 1000 Feet Single Lane Closure with Temporary Traffic Signals

Description:

- Single lane closures for staged 1000' construction zones in three phases per side.
- Duration of Construction:
 - 5 months
 - March to August of the 2016 season
- Location of Temporary Signals:
 - To regulate the two-way traffic, two temporary signals will be installed at the northeast Indiana approach and the existing Hawesville School Drive/Clay Street/KY-69 intersection at the Kentucky approach. (Based on the location of the work zones, the temporary signal at the existing intersection will also be moved to the Kentucky approach during construction.)





Alternative Rehab

Phase 1 Traffic Control SR 237 DES #0710259 (Rehabilitation); 0710260 (Painting) Perry County, Indiana



Existing Traffic Signal Temporary Traffic Signal

> 0.15 0.075 0.15 Miles 0 Non Orthophotography Data - Obtained from the State of Indiana Geographical Information Office Library Orthophotography - Obtained from Indiana Map Framework Data

(www.indianamap.org) Map Projection: UTM Zone 16 N Map Datum: NAD83 This map is intended to serve as an aid in graphic representation only. This information is not warranted for accuracy or other purposes.

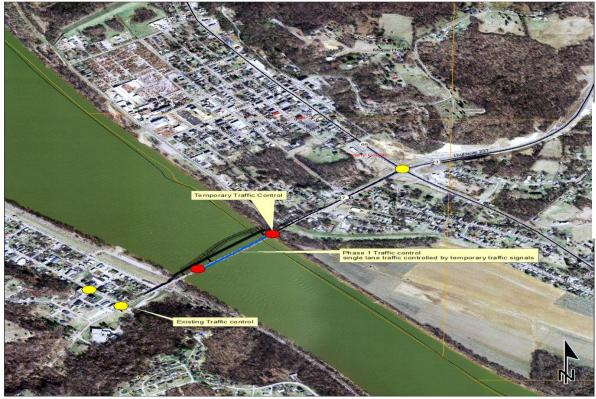
Stag

Indiana



Alternative Rehab

Phase 2 Traffic Control SR 237 Perry County, Indiana



ALTERNATIVE REHAB:

Staged 1000 Feet Single Lane Closure with Temporary Traffic Signals



Existing Traffic Signal

Temporary Traffic Signal

 Sources:
 0.15
 0.075
 0
 0.15

 Non Orthonholography
 Miles
 Miles

 John Office Libray
 Miles
 Miles

 Information office Libray
 Ottained from indiana Geographical
 Mailes

 Momention office Libray
 Ottained from indiana Map Framework Data
 Map Datum: NADB3

 Map Projection:
 UTM Zone 16 N
 Map Datum: NADB3

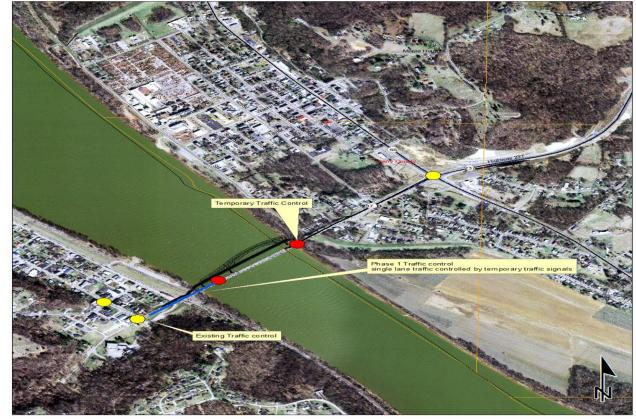
This map is intended to serve as an aid in graphic representation only. This information is not warranted for accuracy or other purposes.





Alternative Rehab

Phase3 Traffic Control SR 237 Perry County, Indiana



Sources: 0.15 0.075 0 0.15 Non Orthophotography Miles Data - Othained from the State of Indiana Geographical

Information Office Library and of Indiana Geographical O<u>rthoophotography</u> - Obtained from Indiana Map Framework Data (www.indianamap.org) Map Projection: UTM Zone 16 N Map Datum: NAD83

This map is intended to serve as an aid in graphic representation only. This information is not warranted for accuracy or other purposes. Staged 1000 Foot Single Lane Closure Existing Traffic Signal Temporary Traffic Signal



ALTERNATIVE REHAB:

Staged 1000 Feet Single Lane Closure with Temporary Traffic Signals

Existing Traffic Signal Temporary Traffic Signal



Alternative Painting

2000 foot single lane closure with temporary traffic signals (2 stages @ 1000 foot max each side)

Description:

 Staged single lane closure for a 2000' construction zone from Bent 6 to Bent 11, Spans 6 thru 10 with 2 stages @ 1000' max each side.

Duration of Construction:

I3 months over the course of two seasons, July to December of the 2016 season and Mid-March to Mid-November of the 2017 season

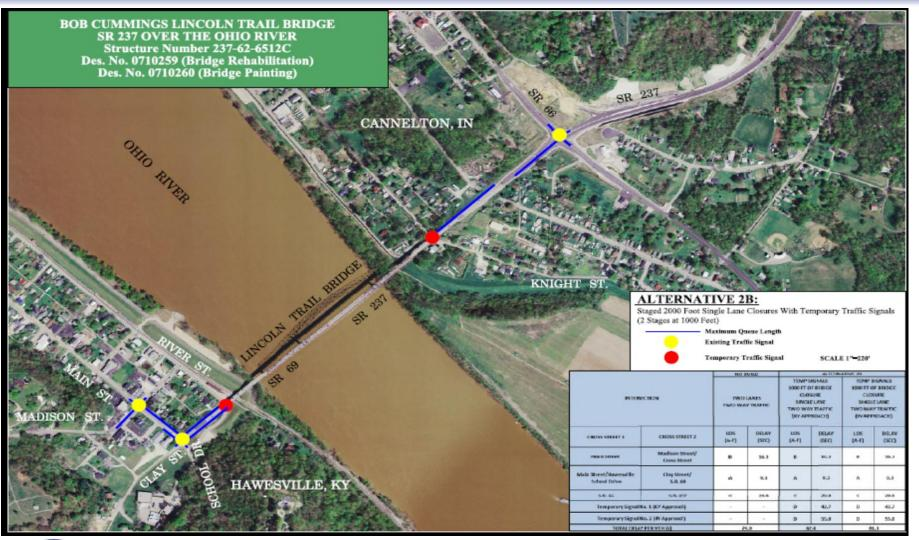
Location of Temporary Signals:

 To regulate the two-way traffic, two temporary signals will be installed at approximately Bent 6 and Bent 11 on the bridge.





Alternative Painting







CONSTRUCTION DURATION SUMMARY

ALTERNATIVE EVALUATION			
Alternative	Description	Estimated Construction Duration	Construction Seasons
		(months)	
REHAB	Staged 1000 Feet Single Lane Closure with Temporary Traffic Signals	5	March 2016 to August 2016
2B	2000 Foot Single Lane Closure with Temporary Traffic Signals (2 stages @ 1000' max each side)	13	July 2016 to December 2016 Mid-March 2017 to Mid-November 2017





Environmental Considerations

Migratory Bird Act Considerations



US Coast Guard Section 9 of the Rivers and Harbors Act of 1899 and the General Bridge Act of 1946







Environmental Considerations Continued

Containment Operations











Environmental Considerations Continued

Historic Resource







Federal Color Standard Options for Consideration

- Purpose to match as closely as possible
- Provide Comment from community
- Final decision to be made based on SHPO recommendation






17865 Misc







16515 Gray








15526 Blue







15450 Light Blue







Community Engagement

Public and project stakeholder input

 Submit comments via options described on page 1 of information packet

INDOT will continue to monitor activities

- Public comments are reviewed and considered
- Continue to assess construction activities to minimize impacts as much as possible

Communication

- INDOT will notify project stakeholders of key activities
- Work through local media outlets

Project Website

http://www.in.gov.indot/3277.htm





Public Involvement Team

INDOT Vincennes District Office Communications and Customer Service Center 3650 South U.S. Highway 41 Vincennes, Indiana 47591 Phone: 1-800-279-5758 E:mail <u>swincommunications@indot.in.gov</u> Contact: Jason Tiller

INDOT Office of Public Involvement Indiana Government Center North, Room N642 100 North Senate Avenue, Indianapolis, IN 46204 (317) 232-6601 E:mail <u>rclark@indot.in.gov</u> Contact: Rickie Clark





Title VI Public Involvement Survey

Title VI Public Involvement Survey

- Voluntary Survey to assist INDOT in ensuring our programs and activities comply with Title VI of Civil Right Acts of 1964
 - Monitor
 - Track
 - Document
- Documentation is submitted to Federal Highway Administration
- INDOT evaluates survey data and modifies its programs and project development activities to ensure our projects benefit everyone equally





Thank You

Please visit with INDOT project officials

Project Open House

- Project maps, displays, INDOT project officials and informal Q & A
- INDOT Vincennes District page <u>http://www.vincennes.indot.in.gov</u>
- Project webpage <u>http://www.in.gov.indot/3277.htm</u>



