	ackson	Route SR	. 135	Des. No. <u>1801032</u>
CA	ATEGORICAL E	XCLUSION / EN	nvironmental Document VIRONMENTAL A DJECT INFORMATION	ASSESSMENT FORM
Road	No./County:	State Route (S	R) 135/Jackson County	
Desig	gnation Number:	1801032		
•	ect Description/Termi		Replacement, 1.05 mi north	
	completing this form, I conc v/approve if Level 4 CE):	lude that this project quali	fies for the following type of C	ategorical Exclusion (FHWA must
X				a for Categorical Exclusion Man rironmental Scoping Manager)
				a for Categorical Exclusion Man (Environmental Services Division
			osed action meets the criteri ired Signatories: ESM, ES,	a for Categorical Exclusion Man FHWA
			uire a separate FONSI. Addivironment. Required Signat	litional research and documentati
Appr	ovalESM Signature	Date	ES Signature	Date
		FHWA Signature	Date	
Relea	se for Public Involveme		Date	
	se for Public Involveme		Date ES Initials	Date
ESM Certi	Initials fication of Public Involv	Date Vement Office of Public	ES Initials ic Involvement Da	te
ESM Certi	Initials fication of Public Involv Do not approve until after S	Date Vement Office of Public	ES Initials ic Involvement Da	
ESM Certi Note:	Initials fication of Public Involv Do not approve until after S 'ES/District Env.	Date Vement Office of Public	ES Initials ic Involvement Da	te
ESM Certi	Initials fication of Public Involv Do not approve until after S ES/District Env.	Date Date Office of Public involven	ES Initials ic Involvement Da nent and all other environments Date:	te al requirements have been satisfied.
ESM Certi Note: INDOT Review	Initials fication of Public Involv Do not approve until after S ES/District Env. er Signature:	Date Date Office of Public involven	ES Initials ic Involvement Da nent and all other environments Date:	te al requirements have been satisfied.

County	Jackson	Route	SR 135	Des. No.	1801032
		Part I - PL	JBLIC INVOL	<u>VEMENT</u>	
				or early and continuous on mensurate with the pro	opportunities throughout the oposed action.
If N	es the project have a h No, then: Opportunity for a Public	istoric bridge processed: Hearing Required?	d under the Historic B	ridges PA*?	No X
	earing is required for al PO, and the ACHP.	l historic bridges proces	ssed under the Histor	ic Bridges Programmatic	Agreement between INDOT,
		activities (legal notices is, newspaper articles, o			sidents (i.e. notice of entry),
Remarks:	2019 notifying them abe seen in the area. The project will meet (INDOT) Public Invosubmit comment and contingent upon the	about the project and the A sample copy of the not the minimum requirent the minimum which do request a public hears.	nat individuals respondice of survey letter is nents described in the requires the project nearing. Therefore, a ent for public involve	ty owners near the project sible for land surveying a sincluded in Appendix G-: e current <i>Indiana Departn</i> sponsor to offer the pullegal notice will appear ment. This document will	nd field activities may 2. nent of Transportation blic an opportunity to in a local publication
	ntroversy on Environ oject involve substantia		ng community and/or r	natural resource impacts?	Yes No X
Remarks:	At this time, there resources.	is no substantial publ	ic controversy concer	rning impacts to the com	munity or to natural
<u>Part</u>	t II - General P	roject Identific	cation, Descr	iption, and Desi	ign Information
	f the Project: se of the Facility:	INDOT SR 135		INDOT Dist	rict: <u>Seymour</u>
Funding So	ource (<i>mark all that ap</i>	oly): Federal X	State X Local	Other*	
*If other is	selected, please inden	tify the funding source:			
This is	page 2 of 22 Project	name: SR 135 Sm	all Structure Replaceme	ent D	ate: <u>April 8, 2021</u>

County	Jackson		Route _	SR 135	Des. N	No. <u>180</u>	1032
PURPOS	E AND NEED	:					
		problem that the pect		ress. The solution to	the traffic problem s	hould NOT	be discussed
The need southern pipes is so few locational 4 (poor (INDOT) C	for this project pipe has a failing coured out and ons of cracking on a scale fro culvert Inspection	is due to the de g joint near the cer there is water flow due to normal wea m 0 (failed condit n Report dated Ap	teriorated connecter. There is a ving beneath the rand tear. The ion) to 9 (exceril 16, 2020 for	displayed and reedy displayed and pitting the structures. The past structural evaluation ellent condition). See more details (Appendition rating of good	hroughout both pipe avement is in overa n rating from the cu e the Indiana Depar dix I-2 to I-8).	es. The ou Il good co Ilvert inspe	tlet end of the ndition, with a ction report is
PROJEC	T DESCRIPTION	ON (PREFERRE	D ALTERNA	TIVE):			
County:	Jackson		Municipa	ity: Freetown			
Limits of P	roposed Work:	300 feet north a	nd 300 feet sou	utheast of the bridge	center.		
Total Work	c Length:	0.12 Mile(s	s)	Total Work Are	ea: <u>0.7</u>	Acre(s)	
If yes, when If an IMS of approval of the remain ordered all	en did the FHWA or IJS is required the IMS/IJS. rks box below, a ternative. Includ	a grant a conditional; a copy of the applescribe existing co	al approval for proved CE/EA of providitions, provided termini.	tion Study (IMS/IJS) this project? document must be su de in detail the scope Discuss any major i	ubmitted to the FHW e of work for the pro	ject, includ	ing the
Existing C The exist 44.4-inch southwes existing ty no paved	cture carries SR Township, Jack x B-4). Please re Condition ing structure (C rise by 41-foot t through the si pical section for shoulders. The	vson County, India efer to Appendix Boundary V 135-036-75.70) length. The existing tructure (Appendia or SR 135 at this lo	is comprised a structure is comprised as tructure is F-2 to F-24) cation is compital drives to the	, 1.05 miles north of 1, Township 6 Noret location of twin corrugated makewed 30 degrees. The structure is increased of two 10-foot whe north of the struct	th, Range 3 East of the tall pipe arches we to the roadway. Una na agricultural and wide travel lanes, on	if the Kurt: ith a 72.2- NT to Kipe d resident e in each	inch span by r Creek flows ial area. The direction, with
This is	page 3 of 22	Project name:	SR 135 Small	Structure Replacement	t	_ Date:	April 8, 2021

	Indiana Dep		•	
Jackson	Route	SR 135	Des. No.	1801032
Alternative Descrip	<u>otion</u>			
oncrete box. The pleast. Ditch lines with on top of the new full depth pavement on each side of the obstruction free at the inlet and or horizontal alignn	proposed structure will be plicill be relocated into the province and structural bat will be performed to tie in the roadway within the full cannot eliminating the need for outlet of the structure, per nent of SR 135. The residential be relocated to the structure, per nent of SR 135.	aced perpendicular in posed inlet. Construction of the construction of the existing pavement and programmer of guardrail. Scour pathe INDOT Standar lential drive to the	to SR 135 moving the inlet action will include the install surfacing the existing pave nt to the project. A 2-foot pd resurfacing limits. The structection (revetment ripraped Drawings. The project wortheast of the structure	of the structure to ation of full depth ment approaching aved shoulder will ucture will extend on geotextiles) will lill not change the will be removed,
The project demo ent project and doe nits required to ren	nstrates independent utility is not depend on other projection hove and replace the existi	because it will improcts. The logical terming structure and pr	ove the function of the small in of the small structure rep	all structure as an lacement extends
xcavation limits to	small structure replaceme			
nce of Traffic (MOT				
for this project will eeks.	require SR 135 to be close	d to traffic during co	nstruction, and a detour rou	te will be used for
ALTERNATIVES	CONSIDERED:			
	tives, including the Do-Noth	ing Alternative and a	n explanation of why each o	liscarded alternative
The no-build altern meet the identified	need of the project because			
ot correct existing of correct existing soft correct the existing of correct existing ex	capacity deficiencies; safety hazards; ng roadway geometric defic deteriorated conditions and r	iencies; maintenance probler	ns; or	X
	Alternative Descriptor and alternative is concrete box. The preast. Ditch lines we ton top of the new all depth pavement on each side of the obstruction free and at the inlet and or horizontal aligning access to the promote that impacts the internative meets the The project and doe into required to render the project and doe into required to render the impacts have acceptable in the existing horizontal impacts have acceptable in the existing horizontal impacts. ALTERNATIVES If discarded alternative of the identified rating of good (7 or international int	Alternative Description erred alternative is to replace the structure with concrete box. The proposed structure will be pleast. Ditch lines will be relocated into the prost on top of the new structure and structural bate on the structure and structural bate on each side of the roadway within the full die obstruction free zone eliminating the need for at the inlet and outlet of the structure, per or horizontal alignment of SR 135. The residence of a structure meets the project's purpose and need. The project demonstrates independent utility ent project and does not depend on other project into required to remove and replace the existing required to remove and replace the existing required to remove and replace the existing the existing horizontal alignments. Ince of Traffic (MOT) If for this project will require SR 135 to be close eachs. ALTERNATIVES CONSIDERED: It discarded alternatives, including the Do-Nothelected. The no-build alternative was considered. The remeet the identified need of the project because rating of good (7 or better). Inchain Alternative is not feasible, prudent of ot correct existing capacity deficiencies; ot correct the existing roadway geometric deficit of correct existing deteriorated conditions and result in serious impacts to the motoring public and assult in serious impacts to the motoring public and the sult in serious impacts to the motoring public and the sult in serious impacts to the motoring public and the sult in serious impacts to the motoring public and the sult in serious impacts to the motoring public and the sult in serious impacts to the motoring public and the sult in serious impacts to the motoring public and the sult in serious impacts to the motoring public and the sult in serious impacts to the motoring public and the sult in serious impacts to the motoring public and the sult in serious impacts to the motoring public and the sult in serious impacts to the motoring public and the sult in serious impacts to the motoring public and the sult in serious impacts	Alternative Description arred alternative is to replace the structure with a 50-foot long, 10 concrete box. The proposed structure will be placed perpendicular teast. Ditch lines will be relocated into the proposed inlet. Construtton ton top of the new structure and structural backfill. Milling and refull depth pavement will be performed to tie in the existing pavement on each side of the roadway within the full depth pavement and the obstruction free zone eliminating the need for guardrail. Scour proposed in the intervention of the structure, per the INDOT Standar of the intervention of the structure, per the INDOT Standar of the intervention of the structure, per the INDOT Standar of the intervention of the structure, per the INDOT Standar of the property. The residential drive to the gracess to the property. The residential drive and culvert to the notification of the project demonstrates independent utility because it will imprent project and does not depend on other projects. The logical termitis required to remove and replace the existing structure and proposed detail regarding the proposed improvements (Appendix B-11). Intervention of the structure replacement and ditch realigning the existing horizontal alignments. Intervention of the structure of the structure and proposed in the project will require SR 135 to be closed to traffic during coecies. ALTERNATIVES CONSIDERED: If discarded alternatives, including the Do-Nothing Alternative and allected. The no-build alternative was considered. The no-build alternative was the identified need of the project because it does not provide rating of good (7 or better). In this project existing capacity deficiencies; of correct existing capacity deficiencies; of correct existing safety hazards; of correct existing deteriorated conditions and maintenance problem estalt in serious impacts to the motoring public and general welfare of the project welfare.	Alternative Description arred alternative is to replace the structure with a 50-foot long, 10-foot span, and 4-foot rise concrete box. The proposed structure will be placed perpendicular to SR 135 moving the inlet east. Ditch lines will be relocated into the proposed inlet. Construction will include the install to not por the new structure and structural backfill. Milling and resurfacing the existing pave ull depth pavement will be performed to tie in the existing pavement to the project. A 2-foot proper to neach side of the roadway within the full depth pavement and resurfacing limits. The strue obstruction free zone eliminating the need for guardrail. Scour protection (revetment riprap of at the inlet and outlet of the structure, per the INDOT Standard Drawings. The project will report access to the property. The residential drive to the northwest of the structure will to react the project demonstrates independent utility because it will improve the function of the small structure will a control to remove and replace the existing structure and provide a smooth riding sufface to remove and replace the existing structure and provide a smooth riding sufface to remove and replace the existing structure and provide a smooth riding sufface to remove and replace the existing structure and provide a smooth riding sufface to the existing horizontal alignments. In the project will require SR 135 to be closed to traffic during design development. The excavation limits to small structure replacement and ditch realignments, minimizing fill slope and the existing horizontal alignments. In discarded alternatives, including the Do-Nothing Alternative and an explanation of why each of the existing to propect the existing capacity deficiencies; of correct existing capacity deficiencies; of correct existing safety hazards; of correct existing deteriorated conditions and maintenance problems; or essult in serious impacts to the motoring public and general welfare of the economy.

Date: April 8, 2021

SR 135 Small Structure Replacement

This is page 4 of 22 Project name:

County	Jackson	Route	SR 135	Des. No1801032
ROADW	AY CHARACTER	R:		
Current All Design Ho	I Classification: DT: our Volume (DHV): Speed (mph):	Minor Arterial 565 VPD (20 65 VPH Truck Percer 45 mph Legal Speed Existing	ntage (%) 10.17% DHV	604 VPD (2043)
Number of Type of La Pavement Shoulder \ Median W Sidewalk \ Setting: Topograph	anes: Width: Width: idth: Width:	2 Vehicular – 1EB, 1WB 20 ft. 0 ft. N/A ft. N/A ft.	2	roadway.
	CRITERIA FOR S	MALL STRUCTURES: CV 135-036-75.70	Sufficiency Rating	: <u>N/A</u>
		Existing	Proposed	(Rating, Source of Information)
Shoulder \ Length of	f Spans: estrictions: strictions: urb Width: Outside Width: Width: Channel Work:	Corrugated metal twin pipes N/A N/A N/A ton ft. N/A 20 ft. ft. ft.	Precast concrete box N/A N/A ton ft. N/A ft. 24 ft. 2 ft. 300 ft.	
	arks: The existin metal pipe The existin foot rise s removed a diameter pi	arches. The project will inclu g culvert will be completely umped 6 inches precast cond nd not replaced. The drive	36-75.70) consists of twin 38 de the complete removal an removed and replaced with oncrete box. The drive pipe in the northwest quadr	tructures. B-foot-long by 6-foot span corrugated d replacement of the existing culvert. a 50-foot long, 10-foot span, and 4-e in the northeast quadrant will be rant will be replaced with an 18-inch
		ated or replaced as part of th tiple bridges or small structu		Yes No N/A X lled out for each structure.
This is	nage 5 of 22 Pro	piect name: SR 135 Sma	ill Structure Replacement	Date: April 8 2021

County	Jackson	Route SR 135	Des. N	lo1801032
MAINTEN	ANCE OF TRAFFIC (MOT) D	URING CONSTRUCTIO	N:	
Is a tempor Will the pro Provision Provision Will the pro	ary bridge proposed? ary roadway proposed? ject involve the use of a detour or ns will be made for access by loc ns will be made for through-traffic ns will be made to accommodate posed MOT substantially change stantial controversy associated v	al traffic and so posted. dependent businesses. any local special events or the environmental consequ	festivals. ences of the action?	Yes No
Remarks:	The MOT for the project will recognize no more than 4 weeks, add approximately 16.3 miles for the closure will pose a temergency services); however project completion. Delays work Access will be maintained for the	The detour route will use Sor traveling motorists. sporary inconvenience to no significant delays are all occur during construction.	SR 45, I65, and SR 58 which traveling motorists (including anticipated, and all inconverning but will cease with project of the state o	h is 34.8 miles and will ing school buses and hiences will cease upon
ESTIMATI	ED PROJECT COST AND SO	HEDULE:		
Anticipated Date project Is the project If yes, Name of N	Start Date of Construction: It incorporated into STIP	Right-of-Way: \$ 140,000. Summer, 2023 2, 2019 No X STIP N/A	00 (2021) Engineering:	\$1,322,900 (2023)
This is p	page 6 of 22 Project name:	SR 135 Small Structure Rep	lacement _	Date: _ April 8, 2021

County	Jackson	Route SR 135		Des. No. <u>1801032</u>
RIGHT-O	F-WAY:			
			Amoi	unt (acres)
	Land Use Impac	ets	Permanent	Temporary
Residential	(Construction Area)		0.38	0
	(Non-Construction)		0.34	0
Commercia			0	0
Agricultura			0.53	0
Forest			0	0
Stream			0.06	0
Other (Gra	ssy Roadside)		0.04	0
		TOTAL	1.35	0
	restricted to the existing s the northeast of the existin of residential area which is If the scope of work or pe	mall structure and roadway wing structure will be acquired on some part of the project constructions or temporary ROW	within the existing right-of due to the removal of acc ruction area. Tamounts change, the In	remainder of construction is -way. The residential parcel to cess. This comprises 0.34 acre
	Division (ESD) and the inv	DOT District Environmental S	ection will be contacted i	
		ion and Evaluation		mmediately.
Ad	art III – Identificati	ion and Evaluatioı		mmediately.
Ad	art III – Identificati	ion and Evaluatioı		the Proposed
SECTION	art III – Identificati etion A – ECOLOGICAL RES	ion and Evaluation	n of Impacts of	the Proposed
SECTION Streams, F	art III – Identificati	ion and Evaluation	n of Impacts of	the Proposed
SECTION Streams, F Federal Wi	art III – Identification A – ECOLOGICAL RES	ion and Evaluation OURCES	n of Impacts of	the Proposed
SECTION Streams, F Federal Wi State Natur	Art III — Identification A – ECOLOGICAL RES	ion and Evaluation OURCES risdictional Ditches	n of Impacts of	the Proposed
SECTION Streams, F Federal Wi State Natur Nationwide	Art III — Identification A – ECOLOGICAL REServices, Watercourses & Jurid and Scenic Rivers ral, Scenic or Recreational R	ion and Evaluation OURCES risdictional Ditches	n of Impacts of	the Proposed
SECTION Streams, F Federal Wi State Natur Nationwide Outstandin	Art III — Identification A — ECOLOGICAL RESolution Rivers, Watercourses & Jurid and Scenic Rivers ral, Scenic or Recreational R Rivers Inventory (NRI) listed g Rivers List for Indiana	ion and Evaluation OURCES risdictional Ditches	n of Impacts of	the Proposed
SECTION Streams, F Federal Wi State Natur Nationwide Outstandin	Art III — Identification A — ECOLOGICAL RESolution Rivers, Watercourses & Jurid and Scenic Rivers ral, Scenic or Recreational R Rivers Inventory (NRI) listed g Rivers List for Indiana Waterways	ion and Evaluation OURCES risdictional Ditches ivers	Presence	the Proposed Impacts Yes No
SECTION Streams, F Federal Wi State Natur Nationwide	Art III — Identification A — ECOLOGICAL RESolution Rivers, Watercourses & Jurid and Scenic Rivers ral, Scenic or Recreational R Rivers Inventory (NRI) listed g Rivers List for Indiana Waterways Based on a desktop review and the water resources in the state of th	ources risdictional Ditches ivers d w, a site visit on October 16, 2 map (Appendix E-8) in the Ri	Presence 2019, the aerial map of the Flag Investigation (RI	the Proposed
SECTION Streams, F Federal Wi State Natur Nationwide Outstandin Navigable	A - ECOLOGICAL RESOLUTION Rivers, Watercourses & Jurild and Scenic Rivers ral, Scenic or Recreational R Rivers Inventory (NRI) listed g Rivers List for Indiana Waterways Based on a desktop review and the water resources in located within the 0.5 miles the project area. A Waters of the U.S. Designation	ources risdictional Ditches ivers d w, a site visit on October 16, 2 map (Appendix E-8) in the Rie search radius of the project attermination was completed for	Presence 2019, the aerial map of the Flag Investigation (Riarea. There are 2 stream or the project on Septem	the Proposed Impacts Yes No Description: The project area (Appendix B-3) The project, there are 7 streams

County _	Jackson		Route _	SR 135	_ Des.	No.	1801032
	the southwest thrount of the southwest thrount of the sunt foot deep. In a Codetermined that UI Water Act and are November 4, 2020 Department of Environment	to Kiper Croncurrence NT to Kiper enot consider INDOT's vironmental andix C-18). letters were Division of not respond DNR-DFW all substrates water work of a substrate water work of the control of the	eek southwest of Letter dated No Creek and UNT dered to be Water Ecology and Water Management (II USACE makes e sent to the U. Fish and Wildliff to the early cooresponded on if possible, mind, and avoidance ason (April 1 to of excavation and riprap gradefish spawning set/S and IDNR-I	and has an OHWM of the project struct ovember 2, 2020, the struct ovember 2, 2020, the sters of the U.S. (A sterway Permitting DEM) Section 401 Notes and Wildliff (IDNR-DFW) and ordination letter. US July 23, 2020 (Apprimization of the exist of all work withing hrough June 30). In low flow areas of a quatic organisms of the exist of a property of the exist of the exi	of 7.0 feet in widture and has an Ohne U.S. Army Corporated Proposed Propos	h and alWM operation of Execution C-20). Section fication is diction is diction of the Execution of the Execution of the Execution of the Execution color of the Execution color of the Execution	annel that drains to 0.50 foot in depth. If 1.5 foot and 0.25 ingineers (USACE) in 404 of the Clean In an email dated in 404 and Indiana in permits would not in. No mitigation is an Department of 0 (Appendix C-2 to 21, 2020 (Appendix WS recommended in of channel work, the stream channel end revegetation of ary runarounds or control at streams, introl in steep slope the Environmental
	Communents sect	ion or this c	ategoricai Exclu	Prese		pacts	
Other Surfa Reservoirs Lakes Farm Ponds Detention B Storm Wate Other:	S	ties			Yes	No	
Remarks:	and the water reso search radius. The report (Appendix F within or adjacent t	ources map e nearest la -) complete to the project	in the RFI repor ke is 0.04 mile d by Corradino t area. Therefor	t (Appendix E-8), the west of the project , LLC on Septembre, no impacts are e	nere are ten lakes la area. A <i>Waters</i> der 15, 2020 found expected.	ocated of the no otl	rea (Appendix B-3) within the 0.5 mile U.S. Determination her surface waters 0 (Appendix C-2 to
	C-4). In a Concurr surface waters (Ap	ence Letter opendix C-1 nded on Jul	dated Novemb 19 to C-20). US y 23, 2020 (App	er 2, 2020, USACE FWS responded or	did not provide c n July 21, 2020 (A	ommer ppend	nts regarding other ix C-5 to C-6) and rided no comments
				<u>Prese</u>	nce <u>I</u>	mpact	<u>s</u>
Wetlands					Yes		No
Total wetla	ind area: 0.0	acre(s) Total w	vetland area impact	ed: 0.0	acre(s)
(If a determine	ination has not been	made for no	on-isolated/isolat	ted wetlands, fill in t	he total wetland are	ea imp	acted above.)
Wetland N	o. Classification	Total Size (Acres)	Impacted Acres	Comments			
N/A	N/A	0.0	0.0	N/A			
This is p	age 8 of 22 Projec	ct name:	SR 135 Small S	Structure Replacemer	ut	Da	te: _ April 8, 2021

Wetlands (Mark all that apply) Wetland Determination Wetland Delineation JSACE Isolated Waters Determination Improvements that will not result in any wetland impacts are not practicable because such avoidance would result in (Mark all that apply and explain): Substantial adverse impacts to adjacent homes, business or other improved properties; Substantially increased project costs; Unique engineering, traffic, maintenance, or safety problems; Substantial adverse social, economic, or environmental impacts, or The project not meeting the identified needs. Measures to avoid, minimize, and mitigate wetland impacts need to be discussed in the remarks box. Remarks: Based on a review of the National Wetlands Inventory (NWI) online mapper (https://www.fws.gov/wetlands/20/data/Mapper.html), the USGS topographic map (Appendix B-4), there are sixteen National Wetland Inventory (NWI) Willines within a 0.5 mile search radius of the project area. No wetlands are present within or adjacent to the project area, therefore, no impacts are expected. Early coordination letters were sent to the USFWS, IDNR-DFW and USACE on June 23, 2020 (Appendix C-2) to C-4). In a Concurrence Letter dated November 2, 2020, USACE did not provide comments regarding other wetlands (Appendix C-19 to C-20). USFWS responded on July 21, 2020 (Appendix C-2 to C-4). In a Concurrence Letter dated November 2, 2020, USACE did not provide comments regarding other wetlands (Appendix C-19 to C-20). USFWS responded on July 21, 2020 (Appendix C-2 to C-4). In a Concurrence Letter dated November 2, 2020, USACE did not provide comments regarding other wetlands. All applicable agency recommendations are included in the Environmental Commitments section of this CE document. Presence Impacts Yes No Terrestrial Habitat Unique or High Quality Habitat			птатапа Вере		ansportatio	••	
Wetland Delineation Wetland Severe wetland wetlands, or The project not meeting the identified needs. Weasures to avoid, minimize, and mitigate wetland impacts need to be discussed in the remarks box. Weasures to avoid, minimize, and mitigate wetland impacts need to be discussed in the remarks box. Weasures to avoid, minimize, and mitigate wetland impacts need to be discussed in the remarks box. Weasures to avoid, minimize, and mitigate wetland impacts need to be discussed in the remarks box. Weasures to avoid, minimize, and mitigate wetland impacts need to be discussed in the remarks box. Weasures to avoid, minimize, and mitigate wetland impacts need to be discussed in the remarks box. Weasures to avoid, minimize, and mitigate wetland impacts need to be discussed in the remarks box. Weasures to avoid, minimize, and mitigate wetland impacts need to be discussed in the remarks box. Weasures to avoid, minimize, and mitigate wetlands inventory (NWI) Wetlands and four NWI lines within a 0.5 mile search radius of the project area. No wetlands are present within or adjacent to the project area, therefore, no impacts are expected. Early coordination letters were sent to the USFWS, IDNR-DFW and USACE on June 23, 2020 (Appendix C-2 to C-4). In a Concurrence Letter dated November 2, 2020, USACE did not provide comments regarding other wetlands (Appandix C-19 to C-20). USFWS responded on July 21, 2020 (Appendix C-10 to -9). Neither agency included recommendations for wetlands. All applicable agency recommendations are included in the Environmental Commitments	County	Jackson	Route	SR 135		Des. No.	1801032
Wetland Delineation Wetland Severe wetland wetlands, or The project not meeting the identified needs. Weasures to avoid, minimize, and mitigate wetland impacts need to be discussed in the remarks box. Weasures to avoid, minimize, and mitigate wetland impacts need to be discussed in the remarks box. Weasures to avoid, minimize, and mitigate wetland impacts need to be discussed in the remarks box. Weasures to avoid, minimize, and mitigate wetland impacts need to be discussed in the remarks box. Weasures to avoid, minimize, and mitigate wetland impacts need to be discussed in the remarks box. Weasures to avoid, minimize, and mitigate wetland impacts need to be discussed in the remarks box. Weasures to avoid, minimize, and mitigate wetland impacts need to be discussed in the remarks box. Weasures to avoid, minimize, and mitigate wetland impacts need to be discussed in the remarks box. Weasures to avoid, minimize, and mitigate wetlands inventory (NWI) Wetlands and four NWI lines within a 0.5 mile search radius of the project area. No wetlands are present within or adjacent to the project area, therefore, no impacts are expected. Early coordination letters were sent to the USFWS, IDNR-DFW and USACE on June 23, 2020 (Appendix C-2 to C-4). In a Concurrence Letter dated November 2, 2020, USACE did not provide comments regarding other wetlands (Appandix C-19 to C-20). USFWS responded on July 21, 2020 (Appendix C-10 to -9). Neither agency included recommendations for wetlands. All applicable agency recommendations are included in the Environmental Commitments			D	Ocumentation		ES App	roval Dates
Metand Delineation JSACE Isolated Waters Determination JSACE Isolated Waters Determination JSACE Isolated Waters Determination JSACE Isolated Waters Determination JSACE Isolated Waters Determination JSACE Isolated Waters Determination JSACE Isolated Waters Determination JSACE Isolated Waters Determination JSACE Isolated JSACE	Wetlands (Mark all that apply)	_				
mprovements that will not result in any wetland impacts are not practicable because such avoidance would result in (Mark all that apply and explain): Substantial adverse impacts to adjacent homes, business or other improved properties; Substantial adverse social, economic, or safety problems; Substantial adverse social, economic, or environmental impacts, or The project not meeting the identified needs. Measures to avoid, minimize, and mittigate wetland impacts need to be discussed in the remarks box. Remarks: Based on a review of the National Wetlands Inventory (NWI) online mapper (https://www.fws.gov/wetlands/20/data/Mapper, html), the USGS topographic map (Appendix B-4), and the water resources map in the RFI report (Appendix B-8), there are stateen National Wetland Inventory (NWI) Wetlands and forum lines within a 0.5 mile search radius of the project area. No wetlands are present within or adjacent to the project area, therefore, no impacts are expected. Early coordination letters were sent to the USFWS, IDNR-DFW and USACE on June 23, 2020 (Appendix C-2 to C-4). In a Concurrence Letter dated November 2, 2020, USACE did not provide comments regarding other wetlands (Appendix C-19 to C-20). USFWS responded on July 21, 2020 (Appendix C-3 to C-6) and IDNR-DFW responded on July 23, 2020 (Appendix C-7 to C-9). Neither agency included recommendations for wetlands, SIA papilicable agency recommendations are included in the Environmental Commitments section of this CE document. Presence Impacts Yes No Terrestrial Habitat Unique or High Quality Habitat See the remarks box to identify each type of habitat and the acres impacted (i.e. forested, grassland, farmland, lawn, etc). Remarks: Based on a desktop review, a site visit on October 16, 2019, site photos (Appendix B-15 to B-17) and the acres impacted for the project area include Japanese bristlegrass (Setaria faber), tall fescue (Schedonorus arundinaecus), and whist of cover (Trifolium repens). Common names in accordance with the United States Departmen	Wetland De	etermination					
mprovements that will not result in any wetland impacts are not practicable because such avoidance would result in (Mark all that apply and explain): Substantial adverse impacts to adjacent homes, business or other improved properties; Substantial increased project costs; Unique engineering, traffic, maintenance, or safety problems; Substantial adverse social, economic, or environmental impacts, or The project not meeting the identified needs. Measures to avoid, minimize, and mitigate wetland impacts need to be discussed in the remarks box. Remarks: Based on a review of the National Wetlands Inventory (NWI) online mapper (https://www.hws.gov/wetlands/20/dataMapper.html), the USGS topographic map (Appendix B-4), and the water resources map in the RFI report (Appendix E-8), there are sixteen National Wetland Inventory (NWI) Wetlands and four NWI lines within a 0.5 mile search radius of the project area. No wetlands are present within or adjacent to the project area, therefore, no impacts are expected. Early coordination letters were sent to the USFWS, IDNR-DFW and USACE on June 23, 2020 (Appendix C-2 to C-4). In a Concurrence Letter dated November 2, 2020, USACE did not provide comments regarding other wetlands (Appendix C-19 to C-20). USFWS responded on July 21, 2020 (Appendix C-5 to C-6) and IDNR-DFW responded on July 23, 2020 (Appendix C-7 to C-9). Neither agency included recommendations for wetlands. All applicable agency recommendations are included in the Environmental Commitments section of this CE document. **Terrestrial Habitat** **Driver of the project area (Appendix B-3), there is vegetation and grassy habitat within the project area include Japanese bristlegrass (Setaria faber), tall fescue (Schedoronus arundinaecus), and white lover (Trifolium repens). Common names are naccordance with the United States Department of Agriculture Natural Resources Conservation Service. Approximately 0.48 acre of impacts have been reduced to the extent possible during design development. These measures inclu	Wetland De	elineation					
mprovements that will not result in any wetland impacts are not practicable because such avoidance would result in (Mark all that apply and explain): Substantial adverse impacts to adjacent homes, business or other improved properties; Substantial adverse social, economic, or environmental impacts, or The project not meeting the identified needs. Weasures to avoid, minimize, and mitigate wetland impacts need to be discussed in the remarks box. Remarks: Based on a review of the National Wetlands Inventory (NWI) online mapper (https://www.fws.gov/wetlands/20/data/Mapper.html), the USGS topographic map (Appendix B-4), and the water resources map in the RFI report (Appendix E-8), there are sixteen National Wetland Inventory (NWI) Wetlands and four NWI lines within a 0.5 mile search radius of the project area. No wetlands are present within or adjacent to the project area, therefore, no impacts are expected. Early coordination letters were sent to the USFWS, IDNR-DFW and USACE on June 23, 2020 (Appendix C-2 to C-4). In a Concurrence Letter dated November 2, 2020, USACE did not provide comments regarding other wetlands (Appendix C-19 to C-20). USFWS responded on July 21, 2020 (Appendix C-19 to C-6) and IDNR-DFW responded on July 23, 2020 (Appendix C-7 to C-9). Neither agency included recommendations for wetlands. All papicable agency recommendations are included in the Environmental Commitments section of this CE document. **Presence** Presence** Impacts							
Substantial adverse impacts to adjacent homes, business or other improved properties; Substantially increased project costs; Unique engineering, traffic, maintenance, or safety problems; Substantial adverse social, economic, or environmental impacts, or The project not meeting the identified needs. Measures to avoid, minimize, and mitigate wetland impacts need to be discussed in the remarks box. Remarks: Based on a review of the National Wetlands Inventory (NWI) online mapper (https://www.fws.gov/wetlands/20/data/Mapper, html), the USGS topographic map (Appendix B-4), and the water resources map in the RFI report (Appendix E-8), there are sixteen National Wetland Inventory (NWI) Wetlands and four NWI lines within a 0.5 mile search radius of the project area. No wetlands are present within or adjacent to the project area, therefore, no impacts are expected. Early coordination letters were sent to the USFWS, IDNR-DFW and USACE on June 23, 2020 (Appendix C-2 to C-4). In a Concurrence Letter dated November 2, 2020, USACE did not provide comments regarding other wetlands (Appendix C-19 to C-20). USFWS responded on July 21, 2020 (Appendix C-5 to C-6) and IDNR-DFW responded on July 23, 2020 (Appendix C-7 c-9). Neither agency include recommendations for wetlands. All applicable agency recommendations are included in the Environmental Commitments section of this CE document. Presence Presence Impacts Yes No	Mitigation F	Plan					
Measures to avoid, minimize, and mitigate wetland impacts need to be discussed in the remarks box. Remarks: Based on a review of the National Wetlands Inventory (NWI) online mapper (https://www.fws.gov/wetlands/20/data/Mapper.html), the USGS topographic map (Appendix B-4), and the water resources map in the RFI report (Appendix E-8), there are sixteen National Wetland Inventory (NWI) Wetlands and four NWI lines within a 0.5 mile search radius of the project area. No wetlands are present within or adjacent to the project area, therefore, no impacts are expected. Early coordination letters were sent to the USFWS, IDNR-DFW and USACE on June 23, 2020 (Appendix C-2 to C-4). In a Concurrence Letter dated November 2, 2020, USACE did not provide comments regarding other wetlands (Appendix C-19 to C-20). USFWS responded on July 21, 2020 (Appendix C-5 to C-6) and IDNR-DFW responded on July 23, 2020 (Appendix C-7 to C-9). Neither agency included recommendations for wetlands. All applicable agency recommendations are included in the Environmental Commitments section of this CE document. Presence Impacts Yes No Terrestrial Habitat Unique or High Quality Habitat Unique or High Quality Habitat Eased on a desktop review, a site visit on October 16, 2019, site photos (Appendix B-15 to B-17) and the aerial map of the project area (Appendix B-3), there is vegetation and grassy habitat within the project area. Dominant species in this habitat within the project area include Japanese bristlegrass (Setaria faberi), tall fescue (Schednorus arundinaceus), and white clover (Trifolium repens). Common annes are in accordance with the United States Department of Agriculture Natural Resources Conservation Service. Approximately 0.48 acre of impacts are expected to this habitat. 0.15 acre of tree clearing is expected. Impacted impacts have been reduced to the extent possible during design advelopment. These measures include minimizing stope impacts by providing minimum slopes outside the required design clear zone, and maintaining the	would resu Substa Substa Unique	alt in (Mark all that apply and intial adverse impacts to adjustially increased project cost e engineering, traffic, maintel	d explain): acent homes, busints; nance, or safety pr	ness or other impr			ance
Remarks: Based on a review of the National Wetlands Inventory (NWI) online mapper (https://www.fws.gov/wetlands/20/data/Mapper.html), the USGS topographic map (Appendix B-4), and the water resources map in the RFI report (Appendix E-3), there are sixteen National Wetland Inventory (NWI) Wetlands and four NWI lines within a 0.5 mile search radius of the project area. No wetlands are present within or adjacent to the project area, therefore, no impacts are expected. Early coordination letters were sent to the USFWS, IDNR-DFW and USACE on June 23, 2020 (Appendix C-2 to C-4). In a Concurrence Letter dated November 2, 2020, USACE did not provide comments regarding other wetlands (Appendix C-19 to C-20). USFWS responded on July 21, 2020 (Appendix C-5 to C-6) and IDNR-DFW responded on July 23, 2020 (Appendix C-7 to C-9). Neither agency included recommendations for wetlands. All applicable agency recommendations are included in the Environmental Commitments section of this CE document. **Terrestrial Habitat** Unique or High Quality Habitat **See the remarks box to identify each type of habitat and the acres impacted (i.e. forested, grassland, farmland, lawn, etc).* Remarks: **Based on a desktop review, a site visit on October 16, 2019, site photos (Appendix B-15 to B-17) and the aerial map of the project area (Appendix B-3), there is vegetation and grassy habitat within the project area. Dominant species in this habitat within the project area include Japanese bristlegrass (Setaria faberi), tall fescue (Schedonorus arundinaceus), and white clover (Trifolium repens). Common names are in accordance with the United States Department of Agriculture Natural Resources Conservation Service. Approximately 0.48 acre of impacts are expected to this habitat. 0.15 acre of tree clearing is expected. Impacted trees may include tulip poplar (Liriodendron tulipifera) and black walnut (Juglans nigra) at the roadside and sugar maple (Acer saccharum) and eastern sycamore (Platanus occidentalis) lining the stream bank. Environmental				tal impacts, or			
Remarks: Based on a review of the National Wetlands Inventory (NWI) online mapper (https://www.fws.gov/wetlands/20/data/Mapper.html), the USGS topographic map (Appendix B-4), and the water resources map in the RFI report (Appendix E-3), there are sixteen National Wetland Inventory (NWI) Wetlands and four NWI lines within a 0.5 mile search radius of the project area. No wetlands are present within or adjacent to the project area, therefore, no impacts are expected. Early coordination letters were sent to the USFWS, IDNR-DFW and USACE on June 23, 2020 (Appendix C-2 to C-4). In a Concurrence Letter dated November 2, 2020, USACE did not provide comments regarding other wetlands (Appendix C-19 to C-20). USFWS responded on July 21, 2020 (Appendix C-5 to C-6) and IDNR-DFW responded on July 23, 2020 (Appendix C-7 to C-9). Neither agency included recommendations for wetlands. All applicable agency recommendations are included in the Environmental Commitments section of this CE document. **Terrestrial Habitat** Unique or High Quality Habitat **See the remarks box to identify each type of habitat and the acres impacted (i.e. forested, grassland, farmland, lawn, etc).* Remarks: **Based on a desktop review, a site visit on October 16, 2019, site photos (Appendix B-15 to B-17) and the aerial map of the project area (Appendix B-3), there is vegetation and grassy habitat within the project area. Dominant species in this habitat within the project area include Japanese bristlegrass (Setaria faberi), tall fescue (Schedonorus arundinaceus), and white clover (Trifolium repens). Common names are in accordance with the United States Department of Agriculture Natural Resources Conservation Service. Approximately 0.48 acre of impacts are expected to this habitat. 0.15 acre of tree clearing is expected. Impacted trees may include tulip poplar (Liriodendron tulipifera) and black walnut (Juglans nigra) at the roadside and sugar maple (Acer saccharum) and eastern sycamore (Platanus occidentalis) lining the stream bank. Environmental							
Remarks: Based on a review of the National Wetlands Inventory (NWI) online mapper (https://www.fws.gov/wetlands/20/data/Mapper.html), the USGS topographic map (Appendix B-4), and the water resources map in the RFI report (Appendix E-3), there are sixteen National Wetland Inventory (NWI) Wetlands and four NWI lines within a 0.5 mile search radius of the project area. No wetlands are present within or adjacent to the project area, therefore, no impacts are expected. Early coordination letters were sent to the USFWS, IDNR-DFW and USACE on June 23, 2020 (Appendix C-2 to C-4). In a Concurrence Letter dated November 2, 2020, USACE did not provide comments regarding other wetlands (Appendix C-19 to C-20). USFWS responded on July 21, 2020 (Appendix C-5 to C-6) and IDNR-DFW responded on July 23, 2020 (Appendix C-7 to C-9). Neither agency included recommendations for wetlands. All applicable agency recommendations are included in the Environmental Commitments section of this CE document. **Terrestrial Habitat** Unique or High Quality Habitat **See the remarks box to identify each type of habitat and the acres impacted (i.e. forested, grassland, farmland, lawn, etc).* Remarks: **Based on a desktop review, a site visit on October 16, 2019, site photos (Appendix B-15 to B-17) and the aerial map of the project area (Appendix B-3), there is vegetation and grassy habitat within the project area. Dominant species in this habitat within the project area include Japanese bristlegrass (Setaria faberi), tall fescue (Schedonorus arundinaceus), and white clover (Trifolium repens). Common names are in accordance with the United States Department of Agriculture Natural Resources Conservation Service. Approximately 0.48 acre of impacts are expected to this habitat. 0.15 acre of tree clearing is expected. Impacted trees may include tulip poplar (Liriodendron tulipifera) and black walnut (Juglans nigra) at the roadside and sugar maple (Acer saccharum) and eastern sycamore (Platanus occidentalis) lining the stream bank. Environmental	Measures t	o avoid minimize and mitig	ate wetland imnac	ts need to he disc	ussed in the rem	arks hox	
to C-4). In a Concurrence Letter dated November 2, 2020, USACE did not provide comments regarding other wetlands (Appendix C-19 to C-20). USFWS responded on July 21, 2020 (Appendix C-5 to C-6) and IDNR-DFW responded on July 23, 2020 (Appendix C-7 to C-9). Neither agency included recommendations for wetlands. All applicable agency recommendations are included in the Environmental Commitments section of this CE document. Presence Impacts Yes No X X X X X X X X X	Remarks:	Based on a review of the /20/data/Mapper.html), the report (Appendix E-8), the a 0.5 mile search radius therefore, no impacts are	e National Wetland e USGS topograph are are sixteen Nat of the project area expected.	ds Inventory (NW nic map (Appendi ional Wetland Invo a. No wetlands are	I) online mappe x B-4), and the ventory (NWI) We e present within	r (<u>https://ww</u> water resour tlands and fo or adjacent	ces map in the RFI our NWI lines within to the project area,
Terrestrial Habitat Unique or High Quality Habitat See the remarks box to identify each type of habitat and the acres impacted (i.e. forested, grassland, farmland, lawn, etc). Remarks: Based on a desktop review, a site visit on October 16, 2019, site photos (Appendix B-15 to B-17) and the aerial map of the project area (Appendix B-3), there is vegetation and grassy habitat within the project area. Dominant species in this habitat within the project area include Japanese bristlegrass (Setaria faberi), tall fescue (Schedonorus arundinaceus), and white clover (Trifolium repens). Common names are in accordance with the United States Department of Agriculture Natural Resources Conservation Service. Approximately 0.48 acre of impacts are expected to this habitat. 0.15 acre of tree clearing is expected. Impacted trees may include tulip poplar (Liriodendron tulipifera) and black walnut (Juglans nigra) at the roadside and sugar maple (Acer saccharum) and eastern sycamore (Platanus occidentalis) lining the stream bank. Environmental impacts have been reduced to the extent possible during design development. These measures include minimizing the full depth shoulder pavement replacement to the minimum width to meet design criteria, minimizing slope impacts by providing minimum slopes outside the required design clear zone, and maintaining the existing horizontal alignment. Early coordination letters were sent to USFWS and IDNR-DFW on June 23, 2020 (Appendix C-2 to C-4). USFWS responded on July 21, 2020 (Appendix C-5 to C-6) and IDNR-DFW responded on July 23, 2020 (Appendix C-7 to C-9).		to C-4). In a Concurrence wetlands (Appendix C-19 DFW responded on July wetlands. All applicable a	Letter dated Nove to C-20). USFWS 23, 2020 (Appen	ember 2, 2020, US responded on J ndix C-7 to C-9).	SACE did not pro uly 21, 2020 (A Neither agency	ovide comme ppendix C-5 included re	ents regarding other to C-6) and IDNR- commendations for
Terrestrial Habitat Unique or High Quality Habitat See the remarks box to identify each type of habitat and the acres impacted (i.e. forested, grassland, farmland, lawn, etc). Remarks: Based on a desktop review, a site visit on October 16, 2019, site photos (Appendix B-15 to B-17) and the aerial map of the project area (Appendix B-3), there is vegetation and grassy habitat within the project area. Dominant species in this habitat within the project area include Japanese bristlegrass (Setaria faberi), tall fescue (Schedonorus arundinaceus), and white clover (Trifolium repens). Common names are in accordance with the United States Department of Agriculture Natural Resources Conservation Service. Approximately 0.48 acre of impacts are expected to this habitat. 0.15 acre of tree clearing is expected. Impacted trees may include tulip poplar (Liriodendron tulipifera) and black walnut (Juglans nigra) at the roadside and sugar maple (Acer saccharum) and eastern sycamore (Platanus occidentalis) lining the stream bank. Environmental impacts have been reduced to the extent possible during design development. These measures include minimizing the full depth shoulder pavement replacement to the minimum width to meet design criteria, minimizing slope impacts by providing minimum slopes outside the required design clear zone, and maintaining the existing horizontal alignment. Early coordination letters were sent to USFWS and IDNR-DFW on June 23, 2020 (Appendix C-2 to C-4). USFWS responded on July 21, 2020 (Appendix C-5 to C-6) and IDNR-DFW responded on July 23, 2020 (Appendix C-7 to C-9).				Prese	nce	Impacts	
See the remarks box to identify each type of habitat and the acres impacted (i.e. forested, grassland, farmland, lawn, etc). Remarks: Based on a desktop review, a site visit on October 16, 2019, site photos (Appendix B-15 to B-17) and the aerial map of the project area (Appendix B-3), there is vegetation and grassy habitat within the project area. Dominant species in this habitat within the project area include Japanese bristlegrass (Setaria faberi), tall fescue (Schedonorus arundinaceus), and white clover (Trifolium repens). Common names are in accordance with the United States Department of Agriculture Natural Resources Conservation Service. Approximately 0.48 acre of impacts are expected to this habitat. 0.15 acre of tree clearing is expected. Impacted trees may include tulip poplar (Liriodendron tulipifera) and black walnut (Juglans nigra) at the roadside and sugar maple (Acer saccharum) and eastern sycamore (Platanus occidentalis) lining the stream bank. Environmental impacts have been reduced to the extent possible during design development. These measures include minimizing the full depth shoulder pavement replacement to the minimum width to meet design criteria, minimizing slope impacts by providing minimum slopes outside the required design clear zone, and maintaining the existing horizontal alignment. Early coordination letters were sent to USFWS and IDNR-DFW on June 23, 2020 (Appendix C-2 to C-4). USFWS responded on July 21, 2020 (Appendix C-5 to C-6) and IDNR-DFW responded on July 23, 2020 (Appendix C-7 to C-9).				11000			<u></u>
Based on a desktop review, a site visit on October 16, 2019, site photos (Appendix B-15 to B-17) and the aerial map of the project area (Appendix B-3), there is vegetation and grassy habitat within the project area. Dominant species in this habitat within the project area include Japanese bristlegrass (<i>Setaria faberi</i>), tall fescue (<i>Schedonorus arundinaceus</i>), and white clover (<i>Trifolium repens</i>). Common names are in accordance with the United States Department of Agriculture Natural Resources Conservation Service. Approximately 0.48 acre of impacts are expected to this habitat. 0.15 acre of tree clearing is expected. Impacted trees may include tulip poplar (<i>Liriodendron tulipifera</i>) and black walnut (<i>Juglans nigra</i>) at the roadside and sugar maple (<i>Acer saccharum</i>) and eastern sycamore (<i>Platanus occidentalis</i>) lining the stream bank. Environmental impacts have been reduced to the extent possible during design development. These measures include minimizing the full depth shoulder pavement replacement to the minimum width to meet design criteria, minimizing slope impacts by providing minimum slopes outside the required design clear zone, and maintaining the existing horizontal alignment. Early coordination letters were sent to USFWS and IDNR-DFW on June 23, 2020 (Appendix C-2 to C-4). USFWS responded on July 21, 2020 (Appendix C-5 to C-6) and IDNR-DFW responded on July 23, 2020 (Appendix C-7 to C-9).				X			
Based on a desktop review, a site visit on October 16, 2019, site photos (Appendix B-15 to B-17) and the aerial map of the project area (Appendix B-3), there is vegetation and grassy habitat within the project area. Dominant species in this habitat within the project area include Japanese bristlegrass (<i>Setaria faberi</i>), tall fescue (<i>Schedonorus arundinaceus</i>), and white clover (<i>Trifolium repens</i>). Common names are in accordance with the United States Department of Agriculture Natural Resources Conservation Service. Approximately 0.48 acre of impacts are expected to this habitat. 0.15 acre of tree clearing is expected. Impacted trees may include tulip poplar (<i>Liriodendron tulipifera</i>) and black walnut (<i>Juglans nigra</i>) at the roadside and sugar maple (<i>Acer saccharum</i>) and eastern sycamore (<i>Platanus occidentalis</i>) lining the stream bank. Environmental impacts have been reduced to the extent possible during design development. These measures include minimizing the full depth shoulder pavement replacement to the minimum width to meet design criteria, minimizing slope impacts by providing minimum slopes outside the required design clear zone, and maintaining the existing horizontal alignment. Early coordination letters were sent to USFWS and IDNR-DFW on June 23, 2020 (Appendix C-2 to C-4). USFWS responded on July 21, 2020 (Appendix C-5 to C-6) and IDNR-DFW responded on July 23, 2020 (Appendix C-7 to C-9).	lse the rem	arks box to identify each typ	e of habitat and the	e acres impacted (i.e. forested, gra	ssland, farm	land, lawn, etc).
USFWS responded on July 21, 2020 (Appendix C-5 to C-6) and IDNR-DFW responded on July 23, 2020 (Appendix C-7 to C-9).	Remarks:	Based on a desktop reviaerial map of the project Dominant species in this fescue (Schedonorus aru with the United States D 0.48 acre of impacts are include tulip poplar (Lirioc (Acer saccharum) and e impacts have been redu minimizing the full depth minimizing slope impact	ew, a site visit on area (Appendix B-habitat within the ndinaceus), and we partment of Agriexpected to this had lendron tulipifera) asstern sycamore ced to the extent shoulder pavemes by providing marea.	October 16, 2019 3), there is vegeta be project area incubite clover (<i>Trifoli</i> culture Natural R abitat. 0.15 acre of and black walnut of (<i>Platanus occide</i> possible during ent replacement of	e, site photos (A ation and grassy lude Japanese lum repens). Corresources Conset tree clearing is (Juglans nigra) a entalis) lining the design development of the minimum	Appendix B-1 Appendix B-1 Appendix with bristlegrass of the properties of the prop	5 to B-17) and the nin the project area. (Setaria faberi), tall are in accordance vice. Approximately impacted trees may de and sugar maple ank. Environmental imeasures include eet design criteria,
IDNR-DFW had recommendations regarding revegetation using native species, erosion control, and the use		USFWS responded on J	were sent to USI uly 21, 2020 (App	FWS and IDNR-E endix C-5 to C-6	DFW on June 20) and IDNR-DF	3, 2020 (App W responde	pendix C-2 to C-4). d on July 23, 2020
		IDNR-DFW had recomme	endations regarding	g revegetation us	ing native specie	es, erosion o	control, and the use
				- · · · · · · · · · · · · · · · · · · ·	-		

Date: April 8, 2021

SR 135 Small Structure Replacement

This is page 9 of 22 Project name:

County	Jackson	Route SR	135	Des. N	lo. <u>180</u>	01032
	of erosion control blankets	s which will not ensnare	small animals (Ap	pendix C-7 to C-9).		
	USFWS recommends av boundaries. This restriction USFWS also recommend control methods within a vegetated following INDO	oidance of clearing trees is not related to the sevaluation of wildlife areas of disturbed soil	ees or understory e "tree clearing" re crossing, implement . All disturbed so	vegetation outside estriction for potent ntation of temporar il areas upon pro	the con tial Indiar y erosion	na Bat habitat. and sediment
	Online coordination with recommends implementin area will be 0.67 acre, wh	g erosion and sedimer	t control measures	(Appendix C-14 to	o C-17). ⁻	Total disturbed
	All applicable USFWS ar section of this CE docume		nendations are incl	uded in the Enviro	onmental	Commitments
there are hig nimal moven	gh incidences of animal movement, consideration of utilizing w	ents observed in the project Idlife crossings should be	et area, or if bridges a taken.	nd other areas appea	r to be the	sole corridor for
	proposed project located with rst features located within or			of Indiana?	Yes	No X X
	If yes, will the project impa	act any of these karst fe	eatures?			
	arks box to identify any kars October 13, 1993)	features within the pro	ject area. (Karst ir	vestigation must c	omply wit	h the Karst
	area (Appendix B-4), and the project area. In the eakarst features exist in the liquefaction potential, 1% moderate potential as a b the project appears not to far enough from any mine 10 feet deep at the small June 23, 2020. No impact	arly coordination responding project area (Appendix annual chance flood edrock resource (Appenave excavation deeperal resources to not hastructure location. Responding project and resources to not hastructure location.	use, the Indiana Ge C-10 to C-11). IGS hazard, low poter ndix C-10 to C-11) enough to impact ve an impact. The	cological Survey (IGS identified the propositial as a sand an The features will I bedrock or liquefactions assimum depth of	ect area d gravel not be affition potent excavati	ot indicate that as having high resource, and ected because ntial, and to be on is limited to
Within th Any critic Federal	d or Endangered Species ne known range of any feder cal habitat identified within p species found in project area eccies found in project area (roject area a (based upon informal		X X	Ye	
Is Section	on 7 formal consultation requ	ired for this action?	Yes	No X		
Remarks:	Based on a desktop revie the IDNR-DFW Jackson and is included in Appen identified ETR species lo letter dated July 23, 2020 and no ETR species or Hi	County Endangered, T dix E-10 to E-12. The cated within the count (Appendix C-7 to C-9),	hreatened and Ra highlighted specie y. According to the the Natural Herita	re (ETR) Species s on the list reflect IDNR-DFW early ge Program's Data	List has t the fed coordinates base has	been checked leral and state ation response been checked

		Indiana De	epa	artment of	Transpor	tation		
County	Jackson	Rout	e	SR 135		Des	. No.	1801032
	portal, and an office federally endanger	was submitted thro ial species list was g ed Indiana bat and th project area other thar	ene e fe	rated (Append derally threate	ix C-21 to C- ned NLEB. N	25). The pro	oject is	s within range of the
	long-eared bat (I Administration (FR on the responses Indiana bat (Myoti C-25 to C-41). IN review of the find period; therefore, it are included as firm This precludes the Species Act, as a	es for the Range-wide ILEB), dated May 2A), and USFWS. An provided, the projes sodalis) and/or the DOT reviewed and vng (Appendix C-25), was concluded they no commitments in the Inneed for further consmended. If new inforchanged, USFWS will	effect verifice non correct of the c	of (revised Feact determination was found to be rethern long-eated the effect fit or response was nour with the fit fironmental Contion on this protestion on endar	bruary 2018; on key was of "may affect red bat (NLE nding on Mas received frinding. Avoid mmitments se oject as requiringered speci-), between ompleted on not likely (B) (Myotis y 21, 2021 om USFWS ance and Mection of this red under Se	FHW/ May 2 to ac septer and r withir itigatio docun	A, Federal Railroad 21, 2021, and based dversely affect" the atrionalis) (Appendix equested USFWS's in the 14-day review in Measures (AMMs) ment.
SECTION	B – OTHER RESC	URCES						
Wellhea Public V Residen Source Sole So If a SSA Is t	he FHWA/EPA SSA lial Groundwater Asse	ne following: oseph Aquifer Systen MOU Applicable?			Yes	No No	Impa es	No No
Remarks:	Aquifer, the only le Source Aquifer Me impacts are expec The IDEM Wellhea	ted in Jackson Count gally designated sole morandum of Unders ed. d Proximity Determina 23, 2020 by Corradin	sou tand	rce aquifer in t ding (MOU) sig website (http:/	he state of Ing Ined April 198 /www.in.gov/i	diana. There 39 is not app dem/cleanw	efore, to control of the control of	the FHWA/EPA Sole to this project. No ages/wellhead/) was
	or Source Water A The Indiana E (https://www.dnr.in located near this p Based on a deskto	rea. No impacts are elepartment of Na gov/dnr/water/3595.h oject. Therefore, no preview of the INDO	expe tura tm) mpa	ected. Resources was accessed acts are expec	water \ on June 24, ted.	Well Reco	ord [rradinc <u>//MS4/</u>	Database Website o, LLC. No wells are
	Boundary location. Based on a deskto	d the RFI report com No impacts are expe p review, a site visit C public water systems	cte	d. ber 16, 2019 b	y Corradino, I	LC, the aer	ial maj	o of the project area

County _	Jackson	Route	SR 135		Des. No.	1801032
Transver Project lo	is inal Encroachment rse Encroachment ocated within a regulated ocated in floodplain withir		_	x X X	Impact Yes X X X	No
Discuss impa Remarks:	Based on a desktop re Portal website (http://direport; this project is lo (Appendix E-8). An ear The floodplain administ The project qualifies as the base floodplain wit 1,000 feet downstream elevations are not experon natural and beneficion substantial increas evacuation routes; ther design study that addresphase. A summary of the	eview of The Indiana Donrmaps.dnr.in.gov/apps ocated in a regulatory fly coordination letter warator did not respond with a Category 4 per the I hin 1,000 feet upstream. The proposed culver cted to substantially incal floodplain values; there in potential for integers various structure	epartment of Nation phy/fdms/) by Complete as sent on June ithin the 30 day to the sent on June ithin the 30 day to the sent on the sent will have an expresse. As a resert will be no substitution or termined that this size alternates it is completed.	atural Resource corradino, LLC termined from a 23, 2020, to the imeframe. It which states are located verificative capacitult, there will be estantial change innation of emis encroachmen will be complete.	es Indiana Floon June 22, approved IDN e local Flood is "Two homes within the basity such that e no substant e in flood risk ergency servit is not subs	oodway Information 2020, and the RFI NR floodplain maps plain Administrator. Is are located within se floodplain within backwater surface ial adverse impacts is; and there will be vice or emergency stantial. A hydraulic
Prime Fa	ral Lands armland (per NRCS) ats (from Section VII of CF		Presence X X 110	Ye 2	X	
	greater, see CE Manual for guidance to determ Based on a desktop reproject area (Appendix by the Farmland Protect and that since that time sent on June 23, 2020, in a score of 110 on the impacts to farmland that the threshold, no signif project. No alternatives evaluating impacts to produce the description of the statement of the second	nine which NRCS form a view, a site visit on Oc B-3), the project will contion Policy Act. Note the anticipated project right to Natural Resources Che NRCS-CPA-106 (Apart result in the consideration of the Natural Resources of the NRCS-CPA-106 (Apart result in the consideration of the Natural Resources Che NRCS-CPA-106 (Apart result in the consideration of the Natural Resources CART (Apart Resources CART) and the NRCS-CPA-106 (Apart Resources CART) and the N	ctober 16, 2019 convert 0.53 acre at at the time of ght-of-way has become conservation Serpendix C-12 to ation of alternatique, statewide,	by Corradino, of farmland wi coordination, 1 peen reduced. vice (NRCS). (C-13). NRCS' ves is 160. Sincor local importa	thin the projection the projection that the condition of	ect limits as defined in pact was assumed rdination letter was with NRCS resulted score for significant et score is less than will result from this

Date: April 8, 2021

This is page 12 of 22 Project name: SR 135 Small Structure Replacement

County _	Jackson	Route	SR 135	Des. No.	1801032
SECTION (C – CULTURAL RESC	URCES			
Minor Projects	s PA Clearance	Eligible and/o	9 September 10		N/A
Results of Re	esearch	Resource P	<u>resent</u>		
Archaeology NRHP Buildin NRHP District NRHP Bridge	t(s)				
Project Effec No Historic Pr	troperties Affected	No Adverse E	Effect Adve	rse Effect	
		Documentation Prepared			
Documentati	on (mark all that apply)	<u> </u>	ES/FHWA Approval Date(s)	SHPO Approval Date	(e)
Historic Prope Archaeologica Archaeologica Archaeologica Archaeologica Archaeologica	al Records Check/ Review al Phase la Survey Report al Phase lc Survey Report al Phase II Investigation Ral Phase III Data Recover y and Effect Determination	t X t Report V	September 9, 2020 September 9, 2020	N/A N/A	
Memorandum	of Agreement (MOA)		MOA Signature Dates	(List all signatories)	
categories ou in local news	efforts to document culto tlined in the remarks box. papers. Please indicate orther Section 106 work w	The completion of the publication date	f the Section 106 proces e, name of paper(s) and	s requires that a Legal d the comment period	Notice be published deadline. Likewise
Remarks:	the guidelines of Catego	ory B, Type 9 under	al Resources Office (CR the Minor Projects Prog pair, lining, or extension o	rammatic Agreement (A	Appendix D-3 to D-
	located, and no addition human remains are und immediate area of the Historic Preservation ar	nal archaeological ir covered during cons find will be stopped nd Archaeology will	e was required (Appendix nvestigation was recomm struction, demolition, or of d, and the INDOT Cultu be notified immediately. he responsibilities of th	nended. If any archaed earthmoving activities, ral Resources Office a No further consultatio	ological artifacts or construction in the and the Division of n is required. This
This is pa	age 13 of 22 Project na	me: <u>SR 135 S</u> ma	ill Structure Replacement	Dat	re: _ April 8, 2021

County _	Jackson	Route	SR 135	Des. No1801032
SECTION	D – SECTION 4(f) RESO	URCES/ SECTION	ON 6(f) RESOUR	CES
Section 4(f)	Involvement (mark all that	apply)		_
Publicly Publicly	her Recreational Land owned park owned recreation area school, state/national forest,	bikeway, etc.)	Presence	Yes No
"De	ogrammatic Section 4(f)* e minimis" Impact* ividual Section 4(f)		Evaluations Prepared	FHWA Approval date
Nationa Nationa State W	Vaterfowl Refuges al Wildlife Refuge al Natural Landmark /ildlife Area ature Preserve		<u>Presence</u>	Yes No
			Evaluations	
"De	grammatic Section 4(f)* minimis" Impact* vidual Section 4(f)		<u>Prepared</u>	FHWA Approval date
Historic Pro	operties igible and/or listed on the NF	RHP	<u>Presence</u>	<u>Use</u> Yes No
			Evaluations Prepared	<u>FHWA</u> <u>Approval Date</u>
"De	grammatic Section 4(f)* minimis" Impact* vidual Section 4(f)			
evaluation(s) Discuss Prog documentation Individual Se	discussed below. grammatic Section 4(f) and f on must be separate Draft (de minimis" Secti and Final docume e refer to the "Pi	on 4(f) impacts in tents. For further dis rocedural Manual f	ny Section 4f Programmatic and/or De minimis the remarks box below. Individual Section 4(f) scussions on Programmatic, "de minimis" and for the Preparation of Environmental Studies".
Remarks: Section 4(f) of the U.S. Department of Transportation Act of 1966 prohibits the use of certain public and historic lands for federally funded transportation facilities unless there is no feasible and prudent alternative. The law applies to significant publicly owned parks, recreation areas, wildlife / waterfowl refuges, and NRHP eligible or listed historic properties regardless of ownership. Lands subject to this law are considered Section 4(f) resources.				s there is no feasible and prudent alternative. areas, wildlife / waterfowl refuges, and NRHP
	Based on a desktop review	v, site visits on Oo	ctober 16, 2019 by	Corradino, LLC, the aerial map of the project

Date: April 8, 2021

This is page 14 of 22 Project name: <u>SR 135 Small Structure Replacement</u>

County _	Jackson	Route	S	R 135	Des. N	o. <u>1</u>	801032
	, , ,	dix B-3), and the RFI report (ne project area. Therefore, no		,	nere are no Section	4(f) res	sources within or
ection 6(f)	Involvement			Presence	<u>Use</u>		
ection 6(f)	Property				Yes No		
scuss propo	osed alternativ	es that satisfy the requiremer	its of S	Section 6(f). Discu	ss any Section 6(f) i	nvolver	ment.
emarks:	(LWCF), whi	nd and Water Conservation Fi ch was created to preserve, of this Act prohibits conversion	devel	lop, and assure ad	cessibility to outdoo	r recre	ation resources.
	revealed a to	6(f) properties on the Land a tal of six properties in Jackso the project area. Therefore,	n Cou	inty (Appendix I-9).	None of these prop	erties a	re located within
ECTION I	E – Air Qual	ty					
<u>Air Q</u>	<u>uality</u>						
Is th If YE	e project in ar ES, then: Is the project i Is the project of If the project is Is the project	is of the Project In air quality non-attainment or In the most current MPO TIP? Exempt from conformity? Is NOT exempt from conformit Exect in the Transportation Plan of analysis required (CO/PM)	y, ther (TP)?	n:	Yes No X		
Leve	el of MSAT Ar	alysis required?					
Leve	el 1a 🗶 I	Level 1b Level 2	Leve	I 3 Level 4	Level 5		
Remarks:	the lead D	Year (FY) 2020-2024 Statew ES number in the contract The FY 2020-2024 STIP inclu-	(Appe	ndix H-2 to H-3).	The lead DES num	ber fo	this contract is
	to IDEM (et is located in Jackson Count https://www.in.gov/idem/airqu s of 40 CFR Part 93 do not ap	ality/fil				
	under the	t is of a type qualifying as a c Clean Air Act conformity rule not required.					
-	age 15 of 22	Project name: SR 135 Sr	11. Cr	ructure Replacement		Date:	April 8, 2021

County	Jackson	Route	SR 135	Des. No	1801032
SECTION	I F - NOISE				
Noise	analysis required in accorda	nce with FHWA red	ulations and INC	OT's traffic noise policy?	Yes No
10 4 110100	analysis required in accorda	No Yes/ Da		er e trame nelse pelley.	
ES Reviev	w of Noise Analysis	NO Tes/ Da	11.6		
Remarks:				R 772 and the current India does not require a formal no	
SECTION	I G - COMMUNITY IMPA	CTS			
Will the pro Will the pro Will constr Does the construction of the	Community & Neighborho oposed action comply with the oposed action result in substances oposed action result in substanction activities impact commonity have an approved are steps being made to advarged to comply with the trans	ne local/regional de antial impacts to co antial impacts to lo nunity events (festi d transition plan? ance the communit	ommunity cohesion cal tax base or powers, fairs, etc.)? y's transition plan	on? roperty values? n?	Yes No
Remarks:	detour and commuters in include SR 46, I65, and 3 such as school transport project sponsor to notif construction activity that The project is expected to existing culvert and their	nay be affected by SR 58 which is 34.8 and emergency set y school corporation would block or limit or result in positive the by alleviating a produced by the pattern of th	temporary impa 3 miles and adds ervices may occu- ons and emerge access. community impa octential drainag	ately 4 weeks. SR 135 will cts such as added travel t approximately 16.3 miles. I are due to this project. It is the ency services at least two cts by improving the deterior and safety issue. The postantial impacts to property	ime. A likely route will Disruptions to services he responsibility of the boweeks prior to any orated condition of the proposed action is not
	nd Cumulative Impacts oposed action result in subst				Yes No X
Remarks:	but are still reasonably related to induced chang affect the environment varieties, and reasonably actions. The nature of the	foreseeable. Indire- es in the pattern of which result from to foreseeable future- his project is to reposite cultural or en	ct effects may in f land use, popul he incremental in the actions regard place an existing	nd are later in time or farthen clude growth inducing effort ation density, or growth rat mpact of the action when ess of what agency or pesmall structure, which is reduced in the surrounding	ects and other effects e. Cumulative impacts added to other past, rson undertakes such not expected to cause
Will the pro	cilities & Services oposed action result in substites, emergency services, refer facilities? Discuss how the	ligious institutions,	airports, public to	ransportation or pedestrian	Yes No X
This is	page 16 of 22 Project nar	ne: SR 135 Sma	ll Structure Replac	ement	Date: April 8, 2021

County _	Jackson	Route	SR 135	Des. No.	1801032		
Remarks:	Based on a desktop review, a site visit on October 16, 2019, the aerial map of the project area (Appendix B-3) and the infrastructure section in the RFI report (Appendix E-3), there are no public facilities within or adjacent to the project area. Access to all properties will be maintained during construction. Therefore, no impacts are expected.						
	It is the responsibility of the project sponsor to notify school corporations and emergency services at least two weeks prior to any construction that would block or limit access.						
Environme	ntal Justice (EJ) (Pre	esidential EO 12898)			Yes No		
During the o	levelopment of the pro	oject were EJ issues iden	tified?		X		
Does the pr	oject require an EJ an	alysis?			X		
If YES, then	:						
Are ar	y EJ populations loca	ted within the project are	a?				
Will the project result in adversely high or disproportionate impacts to EJ populations?							
Remarks:	Under FHWA Order	6640.23A, FHWA and I	INDOT, as a recip	pient of funding from FHW	A, are responsibl	e to	

Under FHWA Order 6640.23A, FHWA and INDOT, as a recipient of funding from FHWA, are responsible to ensure that their programs, policies, and activities do not have a disproportionately high and adverse effect on minority or low-income populations. Per the current INDOT Categorical Exclusion Manual, an Environmental Justice (EJ) Analysis is required for any project that has two or more relocations or 0.5 acre of additional permanent right-of-way. This project will require 1.01 acres of additional permanent right-of-way; therefore, an EJ analysis is required.

Potential EJ impacts are detected by locating minority and low-income populations relative to a reference population to determine if populations of EJ concern exists and whether there could be disproportionately high and adverse impacts to them. The reference population may be a county, city or town and is called the community of comparison (COC). In this project, the COC is Jackson County, Indiana. The community that overlaps the project limits is called the affected community (AC). In this project, the AC is Census Tract 9680 in Jackson County, Indiana. An AC has a population of concern for EJ if the population is more than 50% minority or low-income or if the low-income or minority population is 125% of the COC. Data from the U.S. Census Bureau 2011-2015 American Community Survey was obtained from the US Census Bureau Website https://factfinder.census.gov/ on July 7, 2020 by Corradino, LLC. The data collected for minority and low-income populations within the AC are summarized in the below table.

	COC – Jackson County, Indiana	AC - Census Tract 9680
Percent Minority	11.25%	1.82%
125% of COC	14.07%	AC < 125% COC
EJ Population of Concern		No
Percent Low-Income	14.83%	13.59%
125% of COC	18.29%	AC < 125% COC
EJ Population of Concern		No

The AC Census Tract 9680 has a percent minority of 1.82% which is below 50% and is below the 125% COC threshold. Therefore, the AC does not contain minority populations of EJ concern.

The AC Census Tract 9680 has a percent low-income of 13.59% which is below 50% and is below the 125% COC threshold. Therefore, the AC does not contain low income populations of EJ concern.

The census data sheets, map, and calculations can be found in Appendix I-10 to I-11. No further environmental justice analysis is warranted.

Count	y Jackson	Route SR 135	Des. No1801032
Will the Is a Bu Is a Co	ation of People, Businesses of e proposed action result in the resiness Information Survey (BIS onceptual Stage Relocation Stud lity relocation coordination beer	elocation of people, businesses or farms?) required? dy (CSRS) required?	Yes No
Numbe	er of relocations: Residen	ces: 0 Businesses: 0 Farms: 0	Other: 0
If a BIS	or CSRS is required, discuss th	ne results in the remarks box.	
Remar		, businesses, or farms will take place as a result of this need to be relocated for this project. Utility relocation co	
SECT	ION H – HAZARDOUS MAT	TERIALS & REGULATED SUBSTANCES	oti on
Red Fl Phase Phase	dous Materials & Regulated S ag Investigation I Environmental Site Assessme II Environmental Site Assessme /Specifications for Remediation	ent (Phase II ESA)	ation
FS RA	view of Investigations	No Yes/ Date 8/21/20	
Include Remar	LLC (Appendix E-2 to E-site is located within the project area that will imp	investigation. IS, available public records, an RFI was completed or 12). One State Cleanup Site is located within 0.5 mile project area; however, no hazmat sites were identificant the project. The nearest state cleanup site is 0.0 spected. Further investigation for hazardous material of	of the project area, no hazmat ied in or within 0.5 mile of the 8 mile southeast of the project
SECT	ION I – PERMITS CHECKL	ST	
Permit	s (mark all that apply)	Likely Required	
IDEM	Corps of Engineers (404/Section Individual Permit (IP) Nationwide Permit (NWP) Regional General Permit (RG) Pre-Construction Notification (Other Wetland Mitigation required Stream Mitigation required Section 401 WQC Isolated Wetlands determination Rule 5 Other	P) (PCN)	
Thi	s is page 18 of 22 Project na	me: SR 135 Small Structure Replacement	Date: April 8, 2021

County _	Jackson	Route SR	135	Des. No. 1801032
	etland Mitigation required eam Mitigation required			
Cor Nav Lak Oth Mit US Coast C	nstruction in a Floodway vigable Waterway Permit se Preservation Permit ner igation Required Guard Section 9 Bridge Permit ease discuss in the remarks box be	elow)		
Remarks:	USACE and INDOT determined to General Permit No. 1 from the User from IDEM (Appendix C-18). Total disturbed area will be 0.67 at Runoff Permit, therefore this permit which meets the 50 square mile ruthe responsibility of the designer (EWPO) for an official permit determined to the content of the content of the designer (EWPO) for an official permit determined to the content of	S. Army Corps cre, which is les nit will not be ral bridge exen to submit plai	s. of Engineers or a Section ss than the 1 acre threshold required. The upstream dra nption for IDNR Construction	for an IDEM Rule 5 Storm Water inage area is 0.17 square mile, in a Floodway permits. It will be

Applicable recommendations provided by permitting agencies are included in the Environmental Commitments section of this document. If permits are found to be necessary, then conditions of the permit will be requirements for the project and will supersede these recommendations.

It is the responsibility of the project sponsor to identify and obtain all required permits.

SECTION J- ENVIRONMENTAL COMMITMENTS

The following information should be provided below: List all commitments, name of agency/organization requesting the commitment(s), and indicating which are firm and which are for further consideration. The commitments should be numbered. Remarks:

Firm:

- 1. If the scope of work and/or permanent or temporary right-of-way amounts change, the INDOT Environmental Services Division and the Seymour District Design/Environmental Manager will be contacted immediately. (INDOT ESD and INDOT Seymour District)
- 2. It is the responsibility of the project sponsor to notify school corporations and emergency services at least two (2) weeks prior to any construction activity that would block or limit access. (INDOT ESD).
- USFWS Bridge/Structure Assessment shall take place no earlier than two (2) years prior to the start of construction. If construction will begin after 04/16/2022, an inspection of the structure by a qualified individual, must be performed. Inspection of the structure should check for presence of bats/bat indicators and/or presence of birds. The results of the inspection must indicate no signs of bats or birds. If signs of bats or birds are documented during this inspection, the INDOT District Environmental Manager must be contacted immediately (USFWS).
- 4. General AMM1 Ensure all employees, and contractors working in areas of known or presumed bat habitat are aware of all FHWA/FRA/FTA (Transportation Agencies) environmental commitments, including all applicable AMMs. (USFWS)
- Lighting AMM1 Direct temporary lighting away from suitable habitat during the active season. (USFWS)
- Tree Removal AMM2 Apply time of year restrictions for tree removal when bats are not likely to be present (no tree clearing from April 1 to September 30), or limit tree removal to 10 or fewer trees per

	project at any time of year within 100 feet of existing road/rail surface and outside of documented roosting/foraging habitat or travel corridors; visual emergence survey must be conducted with no bats observed. (USFWS)					
	7.	Tree Removal AMM3	- Ensure tree removal is limited to that specified in	project pla	ns and ensure	
This is page	19 of 2	22 Project name:	SR 135 Small Structure Replacement	Date:	April 8, 2021	
			Form Version: June 2013 Attachment 2			

County Jackson Route SR 135 Des. No. 1801032	
--	--

that contractors understand clearing limits and how they are marked in the field (e.g., install bright colored flagging/fencing prior to any tree clearing to ensure contractors stay within clearing limits). (USFWS)

8. Tree Removal AMM4 - Do not remove documented Indiana bat or NLEB roosts that are still suitable for roosting, or trees within 0.25 miles of roosts, or documented foraging habitat any time of year. (USFWS)

For Further Consideration:

- 1. Restrict below low-water work in streams to placement of culverts, piers, pilings and/or footings, shaping of the spill slopes around the bridge abutments, and placement of riprap (USFWS).
- Culverts should span the active stream channel, should be either embedded or a 3-sided or openarch culvert, and be installed where practicable on an essentially flat slope. When an open-bottomed culvert or arch is used in a stream, which has a good natural bottom substrate, such as gravel, cobbles and boulders, the existing substrate should be left undisturbed beneath the culvert to provide natural habitat for the aquatic community. (USFWS)
- 3. Minimize the extent of hard armor (riprap) in bank stabilization by using bioengineering techniques whenever possible. If rip rap is utilized for bank stabilization, extend it below low-water elevation to provide aquatic habitat. (USFWS).
- 4. Avoid all work within the inundated part of the stream channel (in perennial streams and larger intermittent streams) during the fish spawning season (April 1 through June 30), except for work within sealed structures such as caissons or cofferdams that were installed prior to the spawning season. No equipment shall be operated below the Ordinary High Water Mark during this time unless the machinery is within the caissons or on the cofferdams. (USFWS)
- 5. Evaluate wildlife crossings under bridge/culverts projects in appropriate situations. Suitable crossings include flat areas below bridge abutments with suitable ground cover, high water shelves in culverts, amphibian tunnels and diversion fencing. (USFWS)
- 6. If box or pipe culverts are used, the bottoms should be buried to a minimum of 6" (or 20% of the culvert height/pipe diameter, whichever is greater up to a maximum of 2") below the stream bed elevation to allow a natural streambed to form within or under the crossing structure. Crossings should: span the entire channel width (a minimum of 1.2 times the bankful width); maintain the natural stream substrate within the structure; have a minimum openness ratio (height x width/length) of 0.25; and have stream depth and water velocities during low-flow conditions that are approximate to those in the natural stream channel. The new, replacement, or rehabbed structure should not create conditions that are less favorable for wildlife passage under the structure compared to the current conditions (IDNR-DFW).
- 7. Riprap must not be placed in the active thalweg channel or placed in the streambed in a manner that precludes fish or aquatic organism passage (riprap must not be placed above the existing streambed elevation). Riprap may be used only at the toe of the sideslopes up to the ordinary high water mark (OHWM). The banks above the OHWM must be restored, stabilized, and revegetated using geotextiles and a mixture of grasses, sedges, wildflowers, shrubs, and trees native to [site indicated] and specifically for stream bank/floodway stabilization purposes as soon as possible upon completion. (IDNR-DFW).
- 8. Do not excavate in the low flow area except for the placement of piers, foundations, and riprap, or removal of the old structure (IDNR-DFW).
- Do not construct any temporary runarounds, access bridges, causeways, cofferdams, diversions, or pumparounds. (IDNR-DFW).

This is page 20 of 22 Project name: SR 135 Small Structure Replacement Date: April 8, 2021

County	Jackson	Route	SR 135	Des. No.	1801032

SECTION K-EARLY COORDINATION

Please list the date coordination was sent and all agencies that were contacted as a part of the development of this Environmental Study. Also, include the date of their response or indicate that no response was received. INDOT and FHWA are automatically considered early coordination participants and should only be listed if a response is received.

Remarks

Early Coordination Letters with accompanying graphics were sent in June 2020. A date in the table below means a response was received. All early coordination is contained within Appendix C. No coordinating agencies reported concern with the nature of the project or the preferred alternative.

Agency	Date Contacted	Comment Received
US Fish and Wildlife Service	June 23, 2020	July 21, 2020
US Dept. of Housing and Urban Develop.	June 23, 2020	N/A
Federal Highway Administration	June 23, 2020	N/A
US Army Corps. of Engineers	June 23, 2020	November 4, 2020
National Park Service	June 23, 2020	N/A
IDNR – Department of Fish and Wildlife	June 23, 2020	July 23, 2020
U.S. Forest Service	June 23, 2020	N/A
IDEM – Electronic Submittal	June 23, 2020	June 23, 2020
IDEM – Groundwater – Electronic Submittal	June 23, 2020	June 23, 2020
Indiana Geological Survey	June 23, 2020	June 23, 2020
Natural Resources Conservation Service	June 23, 2020	June 29, 2020
INDOT – Seymour District	June 23, 2020	N/A
INDOT – Public Hearings	June 23, 2020	N/A
Highway Superintendent	June 23, 2020	N/A
INDOT – Environmental Services	June 23, 2020	November 4, 2020
Jackson County Surveyor (Floodplain Administrator)	June 23, 2020	N/A

 County
 Jackson
 Route
 SR 135
 Des. No.
 1801032

Table of Contents for Appendix Items

•	Appen	dix A: INDOT Supporting Documentation	
	0	Threshold Document	(A-2)
•	Appen	dix B: Graphics	
	0	Project Location Map	(B-2)
	0	Aerial Location Map	(B-3)
	0	USGS Topographic Map	(B-4)
	0	Plans	(B-5 to B-11)
	0	Photographs of the project	(B-12 to B-14)
•	Appen	dix C: Early Coordination	
	0	Sample early coordination letter	(C-2 to C-4)
	0	Early coordination responses	(C-5 to C-41)
		 USFWS 	(C-5 to C-6)
		■ IDNR-DFW	(C-7 to C-9)
		■ IGS	(C-10 to C-11)
		■ USDA	(C-12 to C-13)
		■ IDEM	(C-14 to C-17)
		■ INDOT OES	(C-18)
		 USACE 	(C-19 to C-20)
		 USFWS Species List 	(C-21 to C-25)
		 USFWS Concurrence Verification Letter 	-
•	Appen	dix D: Section 106 of the NHPA	
	0	Minor Projects PA Project Assessment Form	(D-2 to D-4)
	0	Archaeological Short Report	
•	Appen	dix E: Red Flag and Hazardous Materials	
	0	Red Flag Investigation	(E-2 to E-12)
•	Appen	dix F: Water Resources	, ,
	0	Waters Report	(F-2 to F-6)
	0	Supporting Maps	•
	0	Photo Log	•
	0	Preliminary Jurisdictional Determination Form	
•	Appen	dix G: Public Involvement	
	0	Notice of Survey Letter	(G-2)
•	Appen	dix H: Air Quality	
	0	Copy of page from STIP with project listed	(H-2 to H-3)
•	Appen	dix I: Additional Studies	. ,
	0	Culvert Inspection Report	(I-2 to I-8)
	0	Section 6(f) List	•
	0	Environmental Justice	• •

APPENDIX A

INDOT Supporting Information

DES 1801032

Categorical Exclusion Level Thresholds

	PCE	Level 1	Level 2	Level 3	Level 4 ¹
Section 106	Falls within guidelines of Minor Projects PA	"No Historic Properties Affected"	"No Adverse Effect"	-	"Adverse Effect" Or Historic Bridge involvement ²
Stream Impacts	No construction in waterways or water bodies	< 300 linear feet of stream impacts	≥ 300 linear feet of stream impacts	-	Individual 404 Permit
Wetland Impacts	No adverse impacts to wetlands	< 0.1 acre	-	< 1 acre	≥ 1 acre
Right-of-way ³	Property acquisition for preservation only or none	< 0.5 acre	≥ 0.5 acre	-	-
Relocations	None	-	-	< 5	≥ 5
Threatened/Endangered Species (Species Specific Programmatic for Indiana bat & northern long eared bat)	"No Effect", "Not likely to Adversely Affect" (Without AMMs ⁴ or with AMMs required for all projects ⁵)	"Not likely to Adversely Affect" (With any other AMMs)	-	"Likely to Adversely Affect"	Project does not fall under Species Specific Programmatic
Threatened/Endangered Species (Any other species)	Falls within guidelines of USFWS 2013 Interim Policy	"No Effect", ""Not likely to Adversely Affect"	-	-	"Likely to Adversely Affect"
Environmental Justice	No disproportionately high and adverse impacts	-	-	-	Potential ⁶
Sole Source Aquifer	Detailed Assessment Not Required	-	-	-	Detailed Assessment
Floodplain	No Substantial Impacts	-	-	-	Substantial Impacts
Coastal Zone Consistency	Consistent	-	-	-	Not Consistent
National Wild and Scenic	Not Present	-	-	_	Present
River New Alignment	None				A
Section 4(f) Impacts	None	<u>-</u>	-	<u>-</u> -	Any Any
Section 4(1) Impacts Section 6(f) Impacts	None	<u>-</u>	-	_	Any
Added Through Lane	None	_	-	_	Any
Permanent Traffic Alteration	None	-	-	-	Any
Coast Guard Permit	None	-	-	-	Any
Noise Analysis Required	No.	-	-	-	Yes
Air Quality Analysis Required	No No	-	-	-	Yes ⁷
Approval Level	Concurrence by INDOT District				
• District Env. Supervisor	Environmental or	Yes	Yes	Yes	Yes
 Env. Services Division 	Environmental			Yes	Yes
FHWA Coordinate with INDOT Environmental Section 1.	Services				Yes

¹Coordinate with INDOT Environmental Services. INDOT will then coordinate with the appropriate FHWA Environmental Specialist.

²Any involvement with a bridge processed under the Historic Bridge Programmatic Agreement.

³Permanent and/or temporary right-of-way.

⁴AMMs = Avoidance and Mitigation Measures.

⁵AMMs determined by the IPAC decision key to be needed that are listed in the USFWS *User's Guide for the Range-wide Programmatic Consultation*

for Indiana bat and Northern long-eared bat as "required for all projects". ⁶Potential for causing a disproportionately high and adverse impact.

⁷Hot Spot Analysis and/or MSAT Quantitative Emission Analysis.

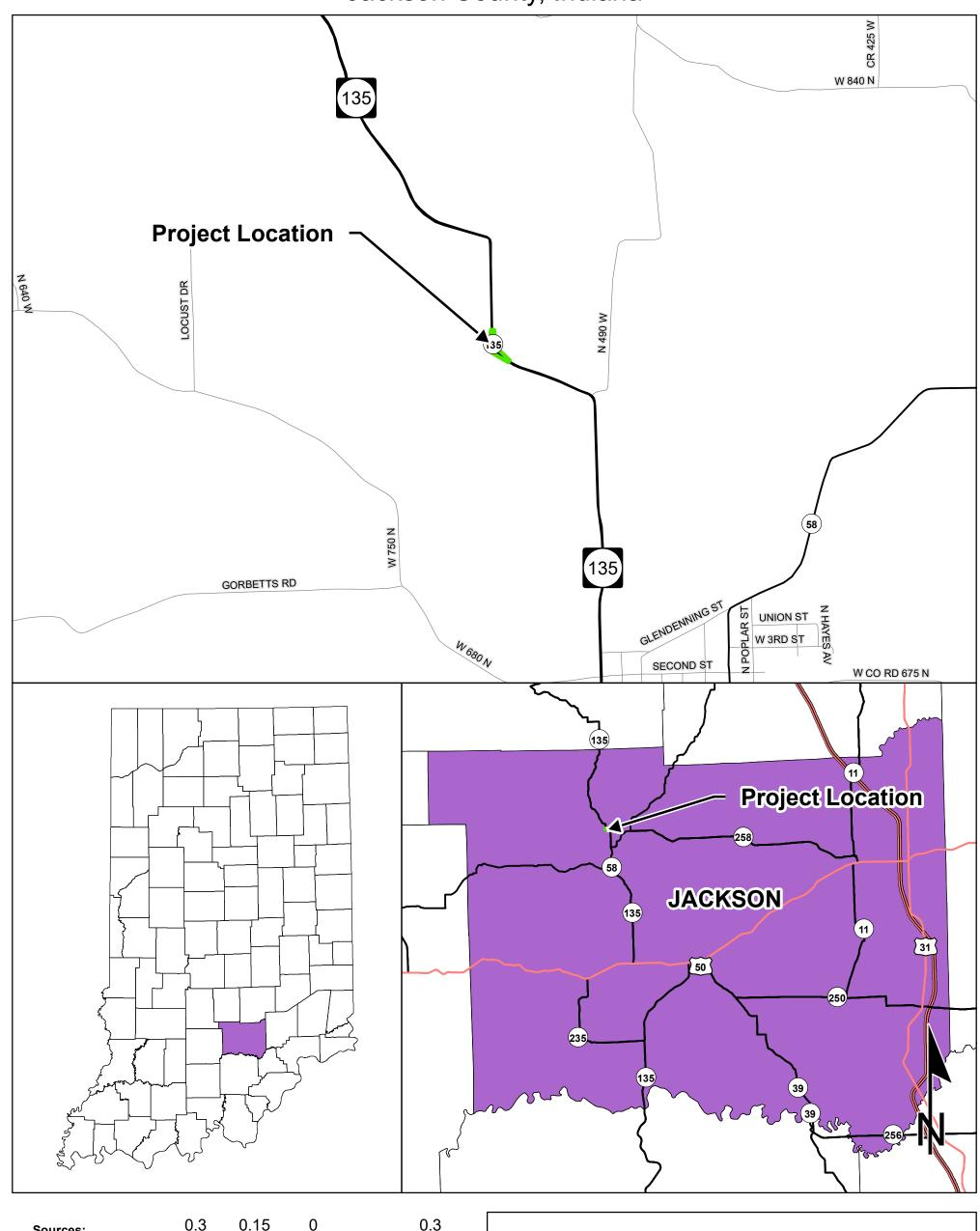
^{*}Substantial public or agency controversy may require a higher-level NEPA document.

APPENDIX B

Graphics

DES 1801032

Project Location Des. No. 1801032, Small Structure Project SR 135, 0.93 Mile North of SR 58 East Junction Jackson County, Indiana



Sources: 0.3 0.15 0 0.3

Non Orthophotography

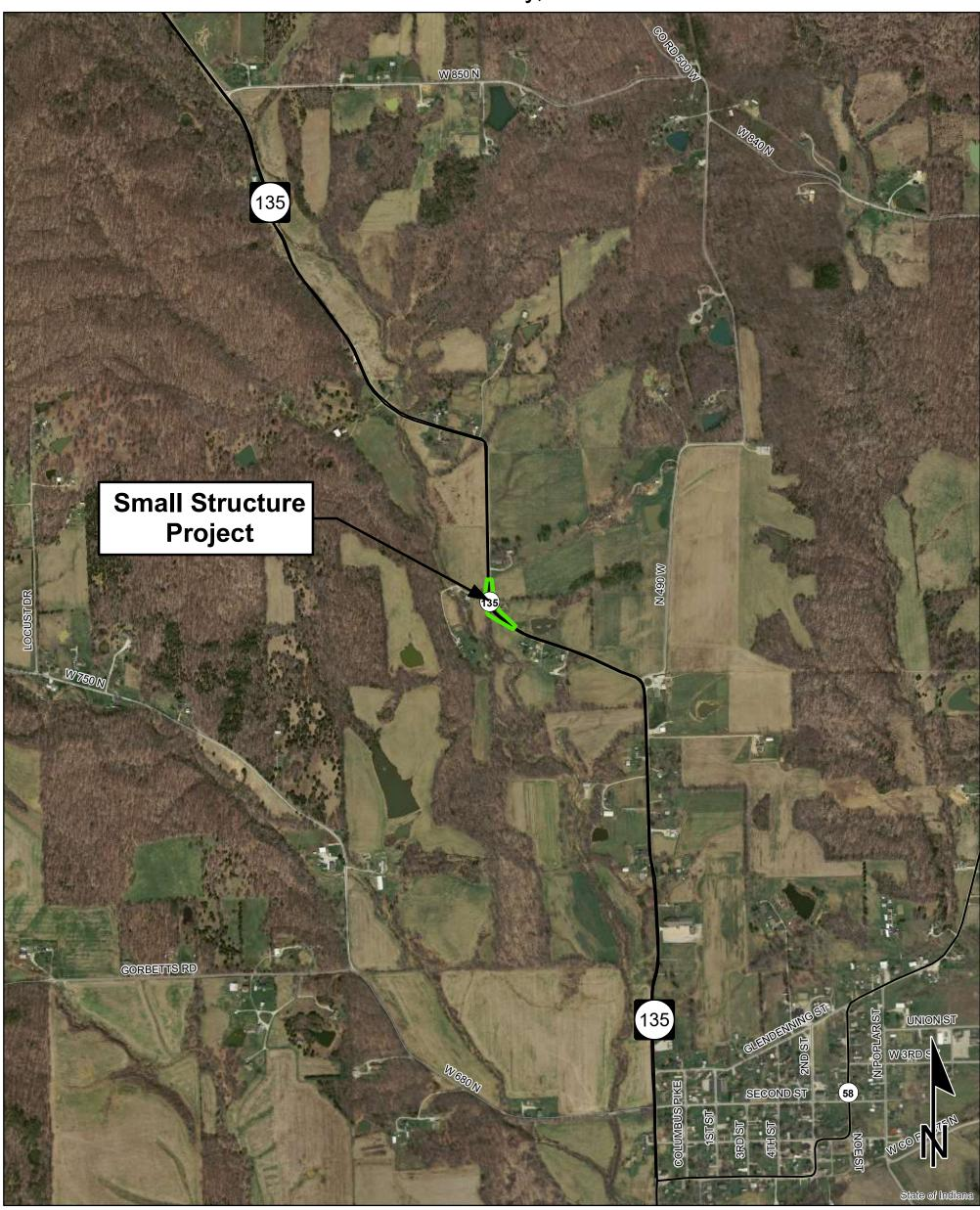
Data - Obtained from the State of Indiana Geographical
Information Office Library
Orthophotography - Obtained from Indiana Map Framework Data
(www.indianamap.org)
Map Projection: UTM Zone 16 N Map Datum: NAD83

This map is intended to serve as an aid in graphic representation only. This information is not warranted for accuracy or other purposes.

INDIANA STATEWIDE GIS DATA

Appendix B-2

Aerial Des. No. 1801032, Small Structure Project SR 135, 0.93 Mile North of SR 58 East Junction Jackson County, Indiana



Sources: 0.2 0.1 0 0.2

Non Orthophotography

Data - Obtained from the State of Indiana Geographical
Information Office Library

Orthophotography - Obtained from Indiana Map Framework Data

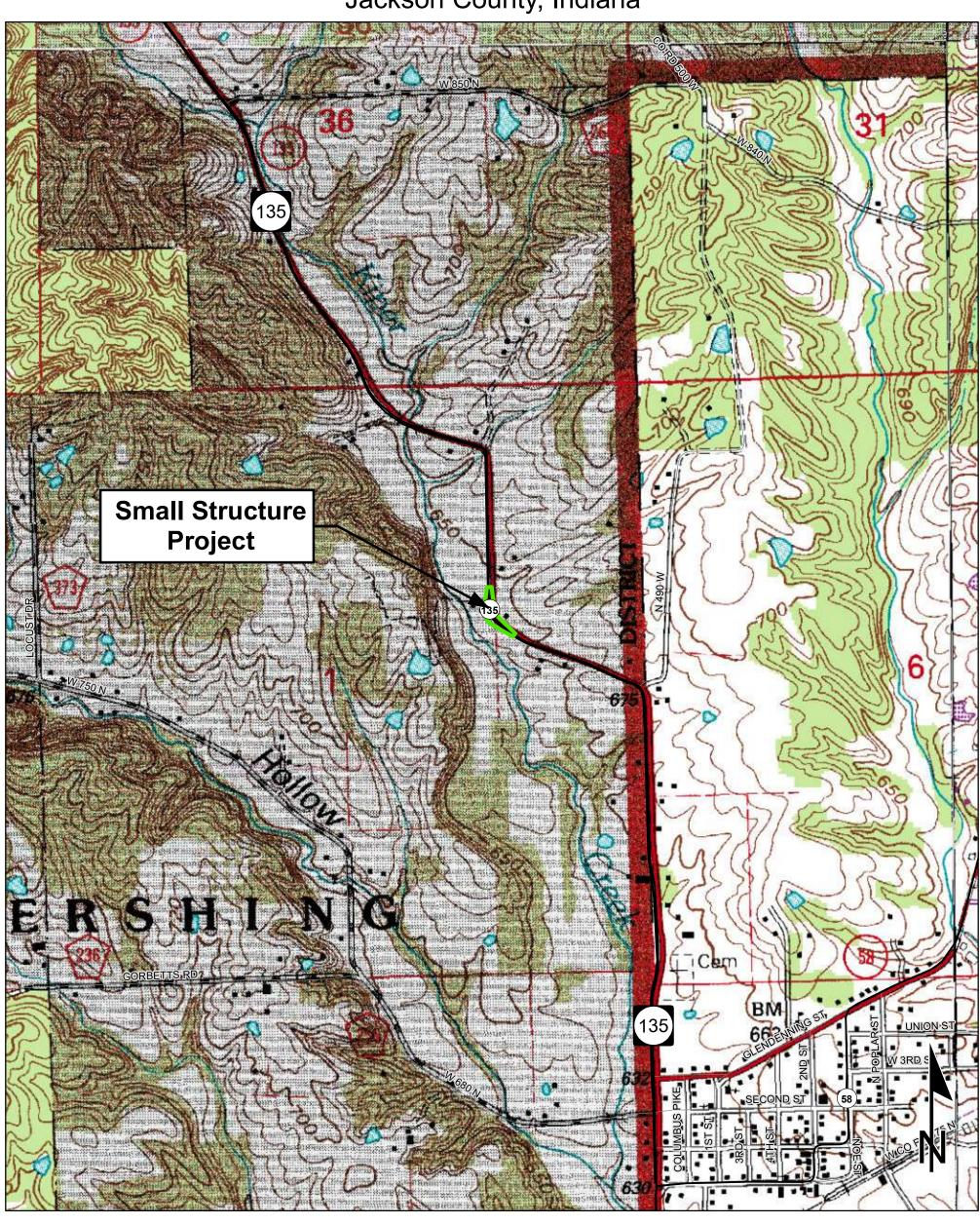
<u>Orthophotography</u> - Obtained from Indiana Map Framework Data (www.indianamap.org)

Map Projection: UTM Zone 16 N Map Datum: NAD83

This map is intended to serve as an aid in graphic representation only. This information is not warranted for accuracy or other purposes.

INDIANA STATEWIDE AERIAL IMAGERY FLOWN 2016

USGS Topo Des. No. 1801032, Small Structure Project SR 135, 0.93 Mile North of SR 58 East Junction Jackson County, Indiana



Sources:
Non Orthophotography

0.2
0.1
0
0.2
Miles

<u>Data</u> - Obtained from the State of Indiana Geographical Information Office Library

<u>Orthophotography</u> - Obtained from Indiana Map Framework Data (www.indianamap.org)

Map Projection: UTM Zone 16 N Map Datum: NAD83

This map is intended to serve as an aid in graphic representation only. This information is not warranted for accuracy or other purposes.

KURTZ, BROWNSTOWN, WAYMANSVILLE, and STORY QUADRANGLES INDIANA 7.5 MINUTE SERIES (TOPOGRAPHIC)

Appendix B-4

PROJECT	DESIGNATION
1801032	1801032
CONTRACT	BRIDGE FILE
B-41458	N/A

CULVERT ASSETS			
DES. NO.	CULVERT ASSET ID		
1801032	CV 135-036-75.70		

KIN PROJECT INFORMATION				
DESIGNATION	PROJECT DESCRIPTION			
1800228	SR 258 OVER BEATTY WALKER DITCH SUPERSTRUCTURE REPLACEMENT, 6.10 MILES EAST OF SR 58			
1800287	SR 135 OVER BRANCH KIPER CREEK SUPERSTRUCTURE REPLACEMENT, 2.68 MILES NORTH OF SR 58.			
1800292	SR 258 OVER LITTLE SALT CREEK SUPERSTRUCTURE REPLACEMENT, 0.99 MILES EAST OF SR 58.			
1801011	SR 258 OVER UNT TO SPRAY CREEK SMALL STRUCTURE REPLACEMENT, 2.25 MILES EAST OF SR 58.			
1801032	SR 135 OVER UNT TO KIPER CREEK SMALL STRUCTURE REPLACEMENT, 1.05 MILES NORTH OF SR 58.			
1801047	SR 58 OVER UNT TO WHITE CREEK SMALL STRUCTURE REPLACEMENT, 9.66 MILES EAST OF SR 258			
1801048	SR 58 OVER UNT TO SALT CREEK SMALL STRUCTURE REPLACEMENT, 4.19 MILES WEST OF SR 135			

INDIANA DEPARTMENT OF TRANSPORTATION



ROAD PLANS

ROUTE: S.R. 135 AT: RP 75+70

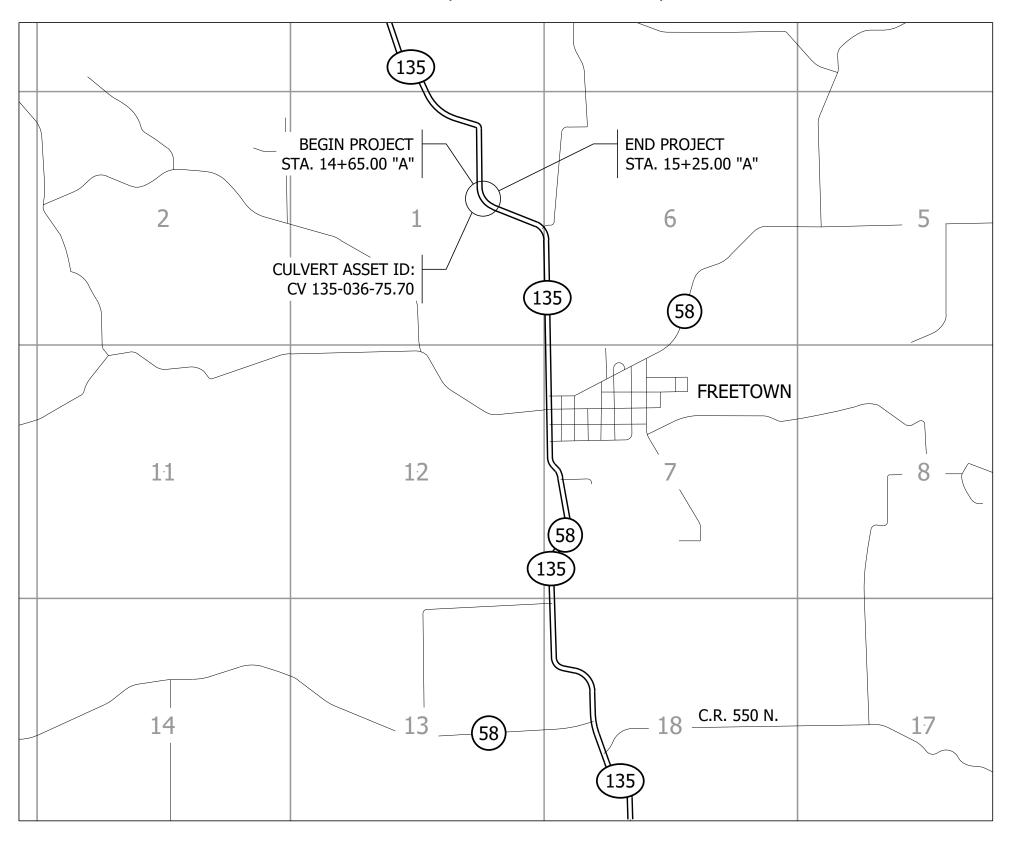
PROJECT NO.

1801032 P.E.

1801032 R/W

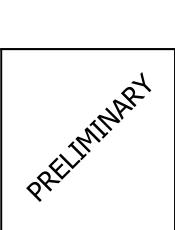
1801032 CONST.

SMALL STRUCTURE REPLACEMENT ON S.R. 135 OVER U.N.T. TO KIPER CREEK APPROXIMATELY 1.05 MILES NORTH OF S.R. 58 IN SECTION 1, T-6-N, R-3-E, PERSHING TOWNSHIP, JACKSON COUNTY, INDIANA



CE PLANS April 5, 2021

> SCALE: 1" = 2000'



0.1.7 .400 0000	
317-488-2363	
PHONE NUMBER	
//	
DATE	
N DATE	
	57.1.2

TRAFFIC DATA	S.R. 135
A.A.D.T. (2023)	565 V.P.D.
A.A.D.T. (2043)	604 V.P.D.
D.H.V. (2043)	65 V.P.H.
DIRECTIONAL DISTRIBUTION	52.61% NORTH
TRUCKS	10.17% D.H.V.
	11.17% A.A.D.T.
DESIGN DATA	
DESIGN SPEED	45 M.P.H.
PROJECT DESIGN CRITERIA	3R (NON-FREEWAY)
FUNCTIONAL CLASSIFICATION	MINOR ARTERIAL
RURAL/URBAN	RURAL

LEVEL



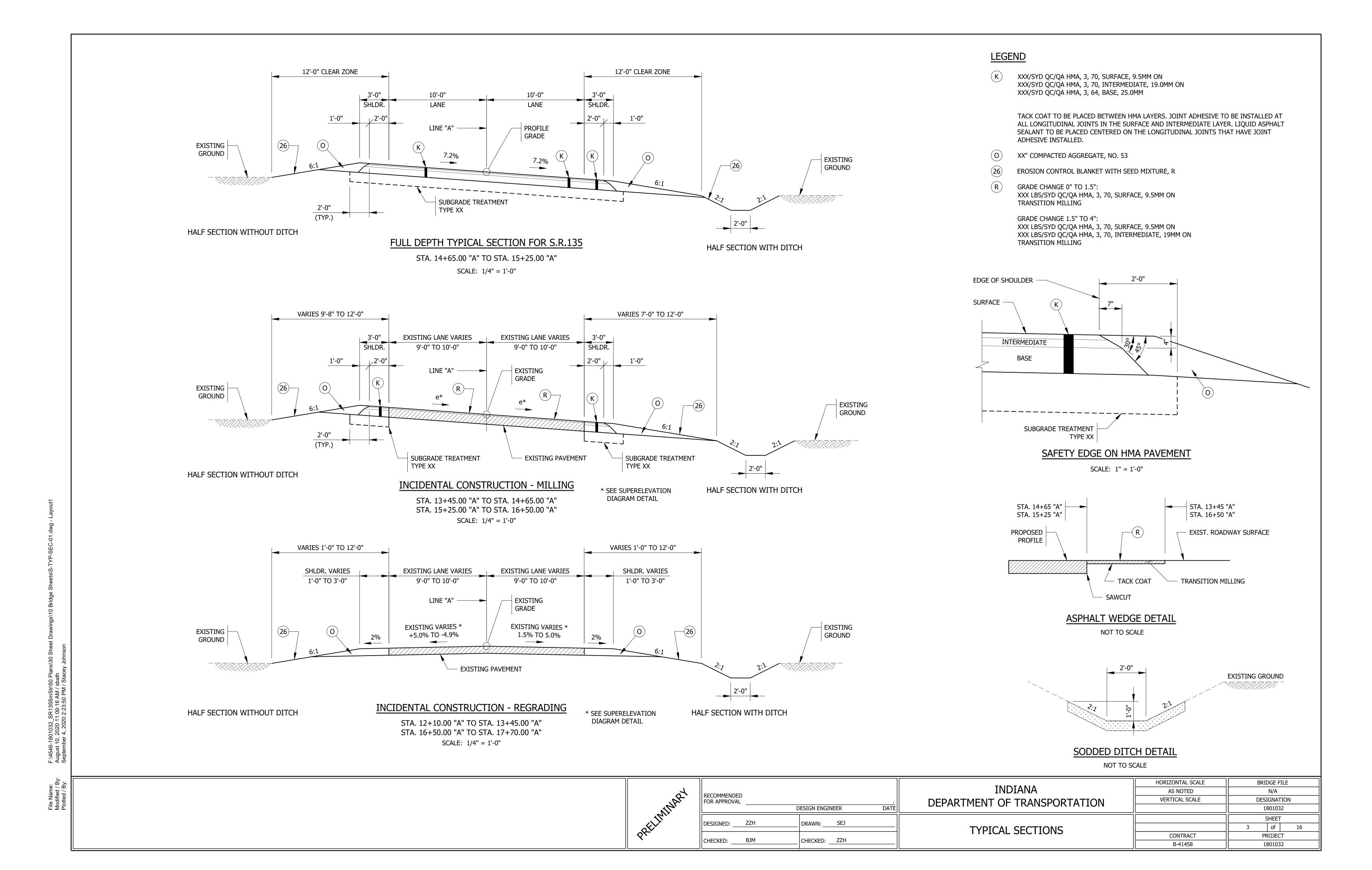
BRIDGE LENGTH:	0.000	MI.
ROADWAY LENGTH:	0.012	MI.
TOTAL LENGTH:	0.012	 MI.
MAX. GRADE:	0.20%	%

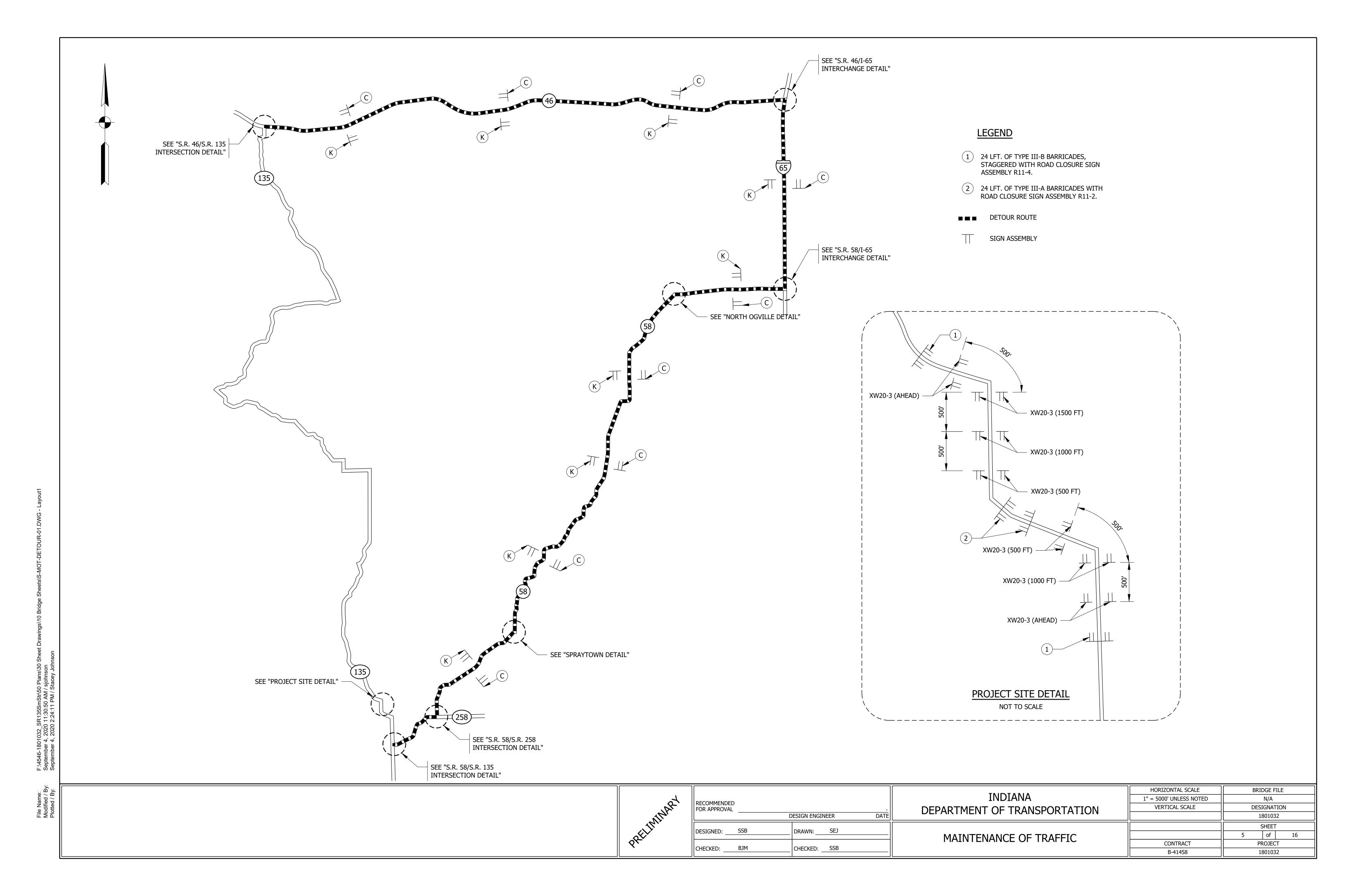
HUC 14: 05120208060010

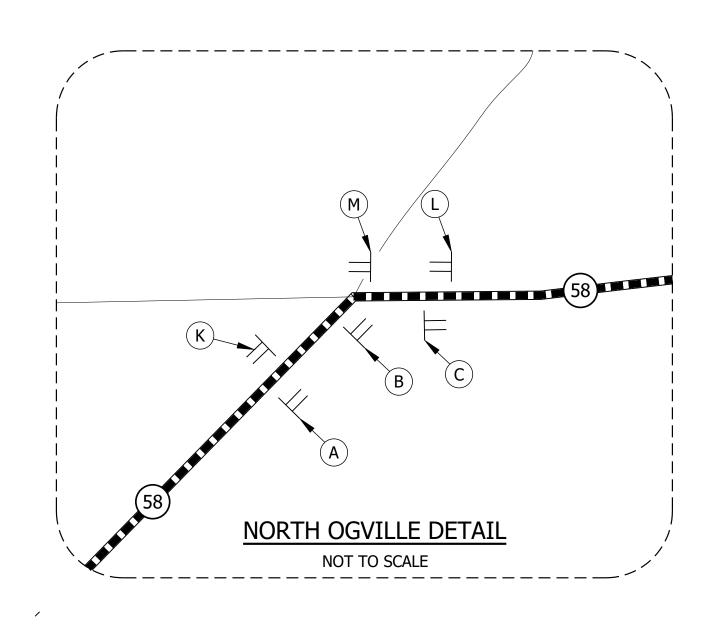


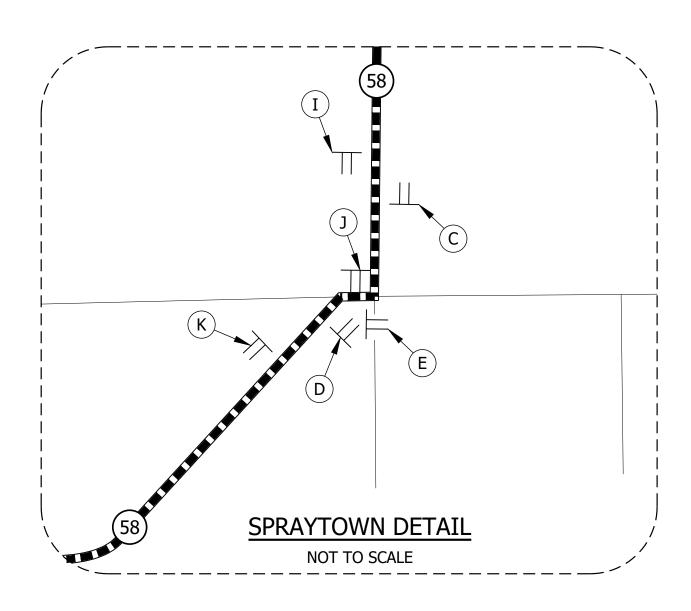
INDIANA DEPARTMENT OF TRANSPORTATION STANDARD SPECIFICATIONS DATED 2020 TO BE USED WITH THESE PLANS.

	BRII	DGE I	FILE	
		N/A		
	DES	IGNA	TION	
	18	80103	32	
	S	HEET	S	_
			10	_
	1	of	16	
CONTRACT	1 PF	OJE(_
CONTRACT B-41458			CT	_







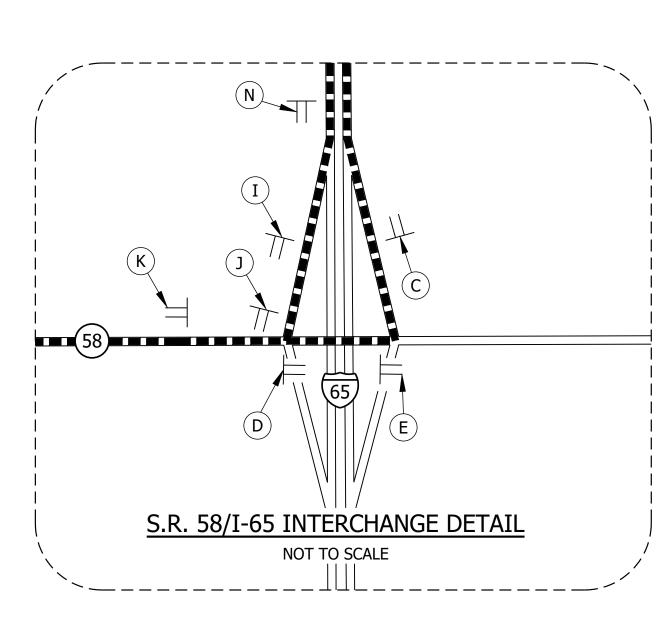


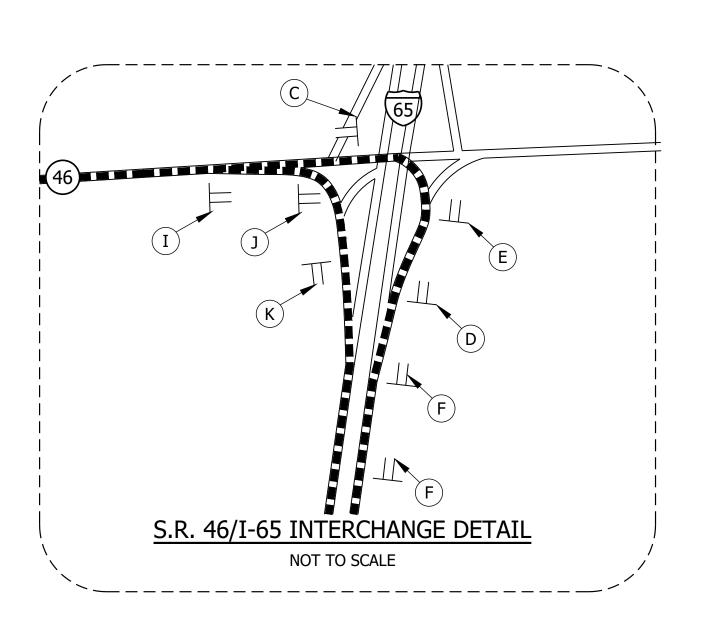
LEGEND

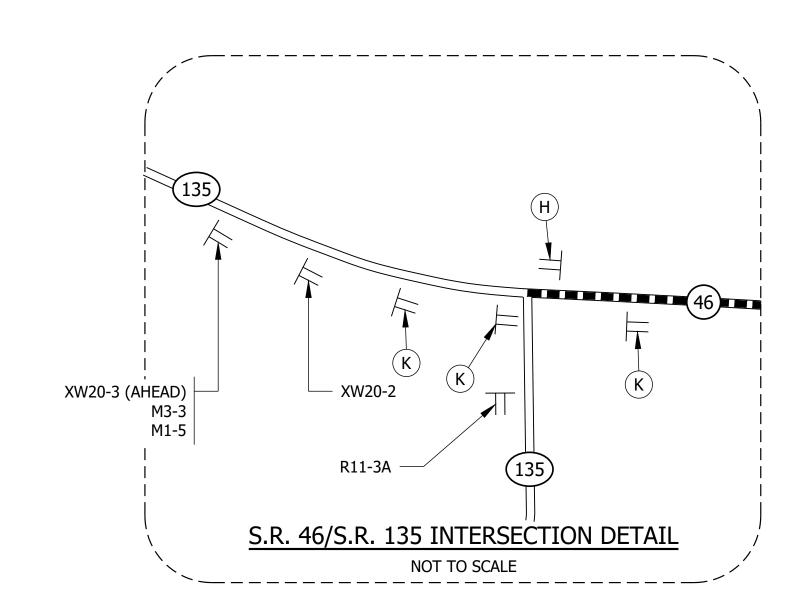
- 24 LFT. OF TYPE III-B BARRICADES, STAGGERED WITH ROAD CLOSURE SIGN ASSEMBLY R11-4.
- 2 24 LFT. OF TYPE III-A BARRICADES WITH ROAD CLOSURE SIGN ASSEMBLY R11-2.

■■■ DETOUR ROUTE

SIGN ASSEMBLY



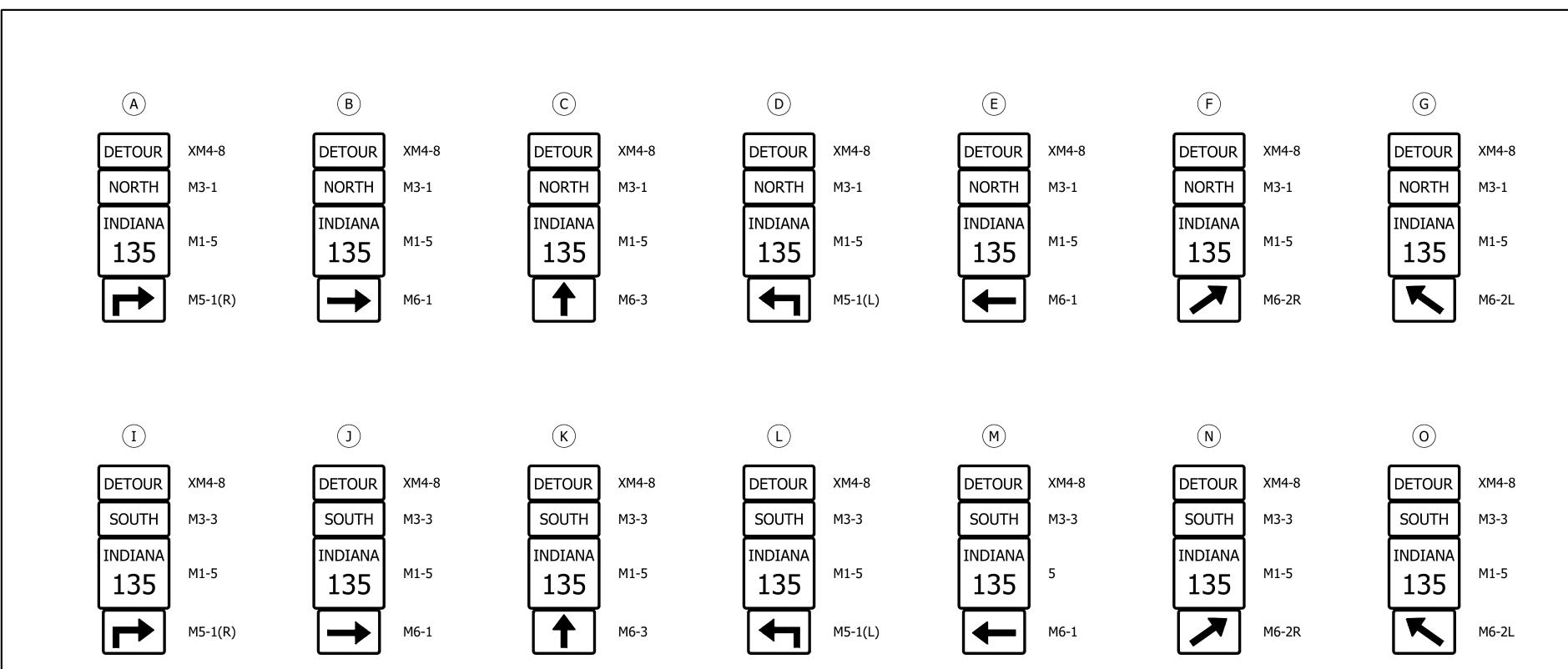




		\mathcal{L}_{α}
	ELIMIT	'VI
	in.	17,
	"IL"	
0	~	
6,	_	

RECOMMENDED FOR APPROVAL		DESIGN ENGINEER	DATE
DESIGNED:	SSB	DRAWN: SEJ	
CHECKED:	ВЈМ	CHECKED: SSB	

	HORIZONTAL SCALE	BRIDGE FILE		
INDIANA	1" = 5000' UNLESS NOTED	N/A		
DEPARTMENT OF TRANSPORTATION	VERTICAL SCALE	DESIGNATION		ION
DEFARTMENT OF TRANSFORTATION			1801032	2
		SHEET		
MAINTENANCE OF TRAFFIC		6	of	
MAINTENANCE OF TRAITIC	CONTRACT	PROJECT		Γ
,	D 414F0	1001022		



	CONSTRUCTION SIGN	SCHEDULE			
SIGN NO.	DESCRIPTION	SIZE (FT.)	TYPE	EST. QTY.	
XG20-5	S.R.135 CLOSED ON OR AFTER XX	5 X 3	А	A 2	
XW20-2	DETOUR AHEAD	4 X 4	А	2	
XW20-3	ROAD CLOSED XXXX	4 X 4	А	14	
M3-1	CARDINAL DIRECTION (NORTH)	2 X 1	В	1	
M3-3	CARDINAL DIRECTION (SOUTH)	2 X 1	В	1	
M1-5	STATE ROUTE SIGN (135)	2.5 X 2	В	2	
R11-2	ROAD CLOSED 4 X 2.5		-	2	
R11-3A	ROAD CLOSED XX MILES	5 X 2.5	-	2	
R11-4	ROAD CLOSED TO THRU TRAFFIC	TO THRU TRAFFIC 5 X 2.5		2	
TOUR ROUTE MARKER ASSEMBLIES: 59 REQ'D			TOTAL TYPE "A" SIGNS	18	

59 REQ'D DETOUR ROUTE MARKER ASSEMBLIES: 48 LFT. TYPE III-A BARRICADES: TYPE III-B BARRICADES: 48 LFT. * DETOUR ROUTE MARKER ASSEMBLIES SHALL BE IN ACCORDANCE WITH STD. DWG. 801-TCDT-04.

TOTAL TYPE "B" SIGNS CLOSURE * TYPE B CONSTRUCTION WARNING LIGHTS SHALL BE USED WITH ALL SIGNS SIGN ASSEMBLIES

WARNING LIGHTS SHALL BE USED ON ALL OTHER CONSTRUCTION SIGNS. (NOT PAY ITEMS.)

LOCATED ON BARRICADES AND AS SHOWN. TYPE A CONSTRUCTION

* TWO XG20-5 SIGNS TO BE PLACED AS DIRECTED BY THE ENGINEER.

LEGEND

 \bigcirc

END

DETOUR

NORTH

INDIANA

P

END

DETOUR

SOUTH

INDIANA

XM4-8a

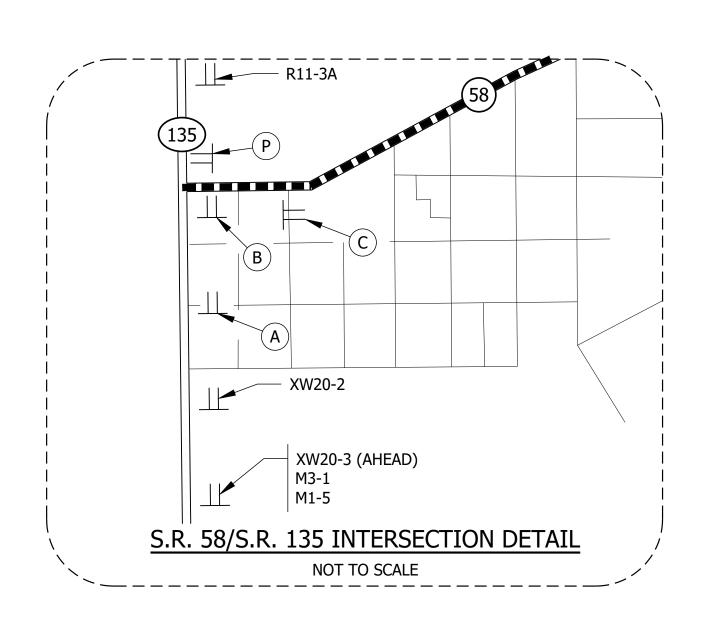
M3-1

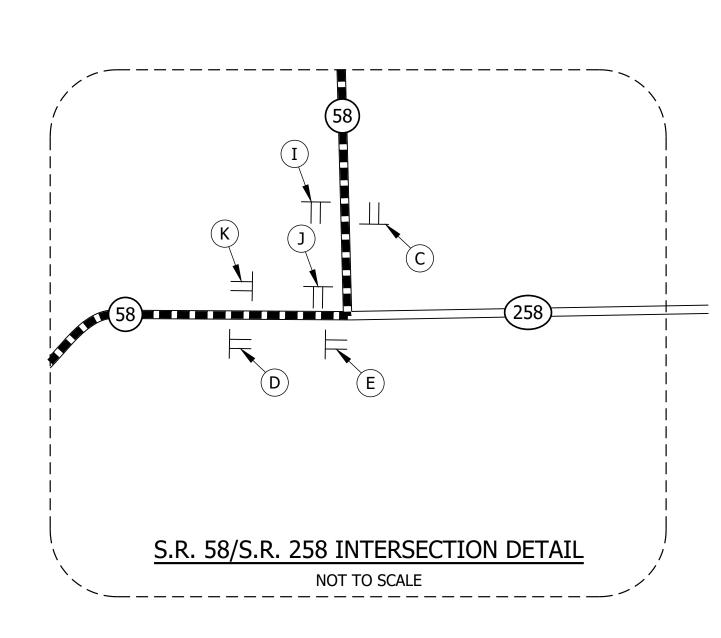
M6-3

M3-3

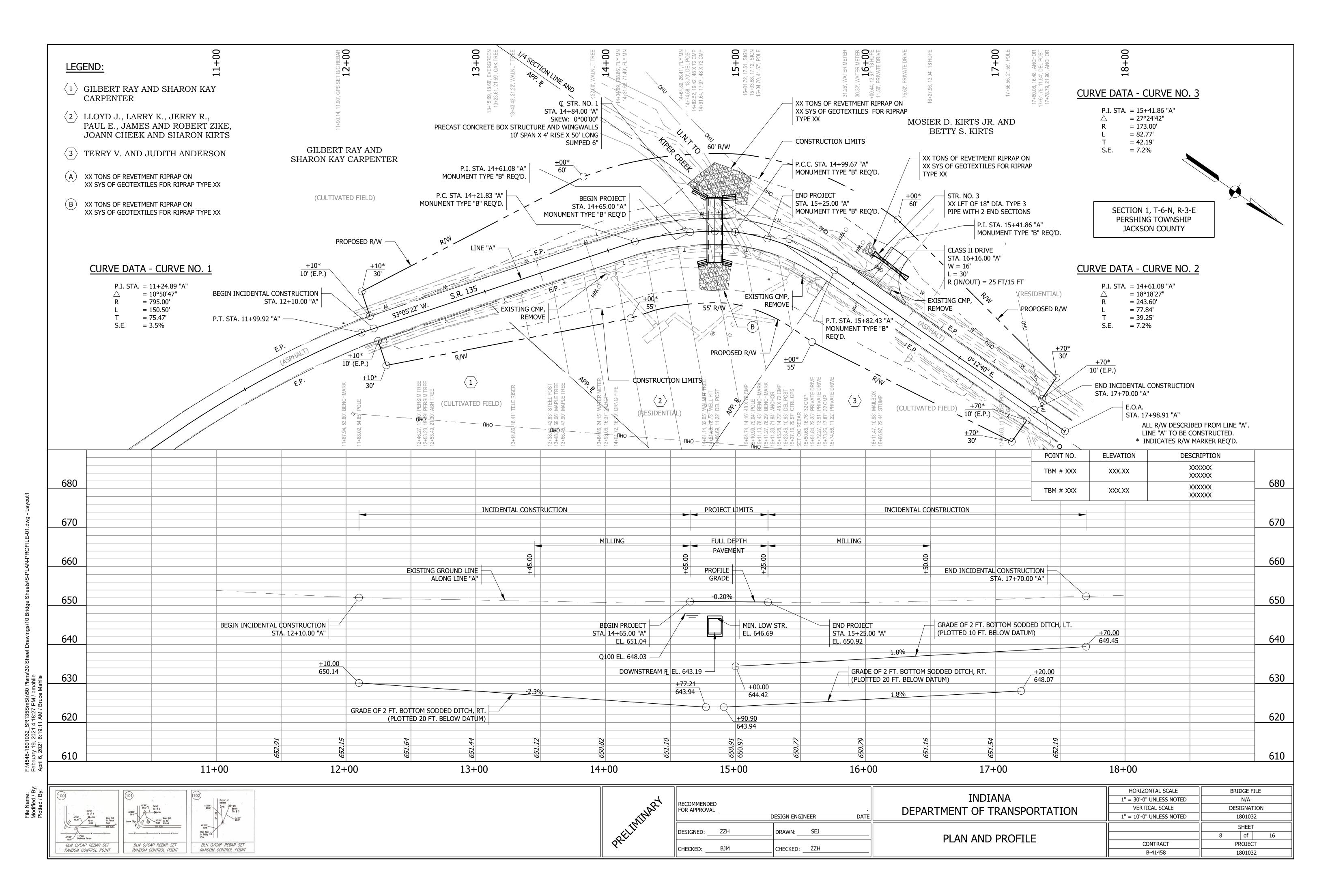
M5-1(L)

- 1) 24 LFT. OF TYPE III-B BARRICADES, STAGGERED WITH ROAD CLOSURE SIGN ASSEMBLY R11-4.
- 2 24 LFT. OF TYPE III-A BARRICADES WITH ROAD CLOSURE SIGN ASSEMBLY R11-2.
- ■■■ DETOUR ROUTE
- SIGN ASSEMBLY





ORELININAR	RECOMMENDED . FOR APPROVAL DESIGN ENGINEER DATE		INDIANA DEPARTMENT OF TRANSPORTATION	HORIZONTAL SCALE 1" = 5000' UNLESS NOTED VERTICAL SCALE	BRIDGE FILE N/A DESIGNATION 1801032	
	DESIGNED: SSB	DRAWN: SEJ	MAINTENANCE OF TRAFFIC		SHEET 7 of	16
	CHECKED: BJM	CHECKED: SSB		CONTRACT B-41458	PROJECT 1801032	



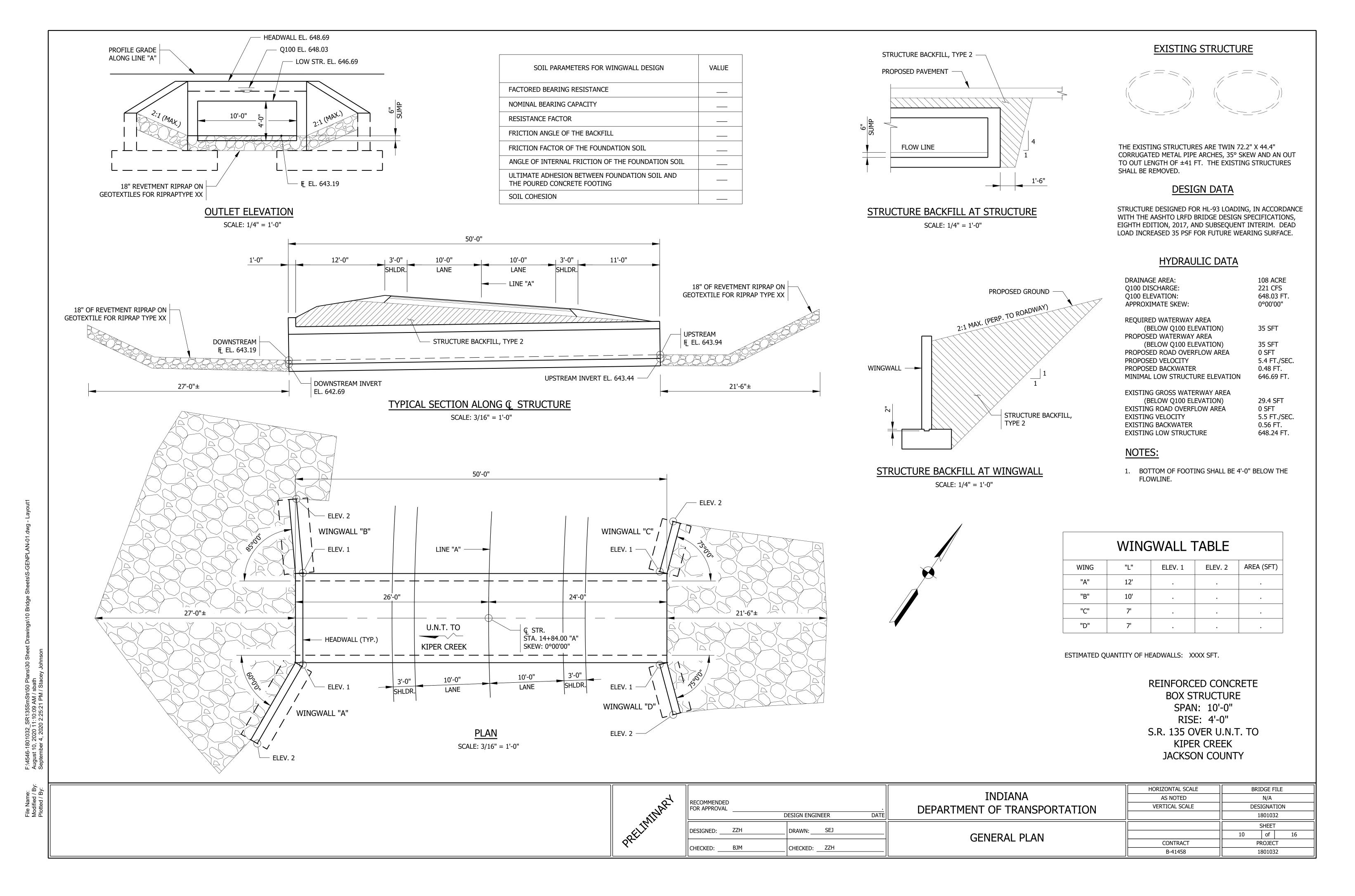




Figure 1 Road alignment looking west.



Figure 2 Road alignment looking east.



Figure 3 North end of existing structure.



Figure 4 South end of existing structure.



Figure 5 Bending in the existing structure.

APPENDIX C

Early Coordination

DES 1801032

Sample Early Coordination Letter

June 23, 2020

Indiana Department of Transportation Seymour District 185 Agrico Lane Seymour, IN 47274

Re: Designation Number: 1801032, SR 135, Small Structure Project 0.93 mile north of SR 58,

Jackson County, Indiana

Environmental Early Coordination

Dear Environmental Coordinator:

The Indiana Department of Transportation (INDOT) intends to proceed with the Small Structure Project in Jackson County, Indiana. This letter is part of the early coordination phase of the environmental review process. We are requesting comments from your area of expertise regarding any possible environmental effects associated with this project. **Please use the above designation number and description in your reply.** We will incorporate your comments into a study of the project's environmental impacts.

This project is being developed by the Indiana Department of Transportation (INDOT) with federal aid. The structure carries SR 135 over unnamed tributary (UNT) to Kiper Creek in Jackson County, Indiana. See Attachment A for project location maps. The posted speed limit is 45 mph. The existing roadway has a width of 20'-0". The INDOT Office of Traffic Statistics Technical Planning Support & Programming Divisions estimates 604 vehicles per day in 2043.

The need for this project is based on the deteriorating condition of the existing structure. This is a twin pipe system. The southern pipe has a failing joint near the center. There is also rust and pitting throughout both pipes. The outlet end of the pipes is scoured out and there is water flowing beneath the structures. The pavement is in overall good condition, with a few locations of cracking due to normal wear and tear. The structural evaluation rating from the 2019 inspection report is 4.

The purpose of this project is to provide a structurally sound and hydraulically sufficient crossing with an overall condition rating of a 8 or better.

The project will not change the vertical or horizontal alignment or the existing lanes and widths. There will be 0.1 acres of temporary right-of-way and 1.15 acres of permanent right-of-way are anticipated to be acquired. The project is currently scheduled for July 2022 letting.

UNT to Kiper Creek runs beneath the small structure and is listed as impaired for PCBs in fish tissue. This project is located within a floodplain. A Waters of the U.S. determination will be conducted by Corradino, LLC to identify ecological resources within the project area. This project qualifies for the application of the USFWS range-wide programmatic informal consultation for the Indiana Bat and Northern Long-eared Bat and project information will be submitted through USFWS's Information for Planning and Consultation (IPaC) separately. The INDOT Cultural Resources Office (CRO) will investigate the areas of additional right-of-way for archaeological and historical resources for Section 106 compliance. The INDOT Cultural Resources Office (CRO) will investigate the areas of additional right-of-way for archaeological and historic resources for Section 106 compliance.

Should we not receive your response <u>within thirty (30) calendar days</u> from the date of this letter, it will be assumed that your agency feels that there will be no adverse effects incurred as a result of the proposed project. However, should you find that an extension to the response time is necessary, a reasonable amount may be granted upon request. If you have any questions regarding this matter, please feel free to contact Bruce Mahlie of Corradino LLC, at 317-488-2363 or bmahlie@corradino.com or Terry Summers of INDOT at tsummers@indot.IN.gov. Thank you in advance for your input.

Sincerely,

Bruce Mahlie Corradino LLC

200 South Meridian Street, Suite 330

Indianapolis, IN 46225

Bruce Moblie

Attachments:

A. Project Location Maps

B. Site Photos

The following agencies received Early Coordination Letters

U.S. Fish and Wildlife Service Bloomington Indiana Field Office 620 South Walker Street Bloomington, IN 47403-2121

Federal Highway Administration Federal Office Building, Room 254 575 North Pennsylvania Street Indianapolis, Indiana 46204

State Conservationist Natural Resource Conservation Service 6013 Lakeside Boulevard Indianapolis, IN 46278

Indiana Geological Survey 611 North Walnut Grove Bloomington, IN 47405

Environmental Coordinator Indiana Department of Natural Resources Division of Fish and Wildlife 402 West Washington Street, Rm. W273 Indianapolis, IN 46204

IDEM
Automatic coordination website

Manager, Public Hearings Indiana Department of Transportation 100 N. Senate Avenue, Rm. 642 Indianapolis, IN 46204

Field Environmental Officer Chicago Regional Office US Department of Housing & Urban Development Metcalf Fed. Bldg. 77 W. Jackson Blvd. Room 2401 Chicago, IL 60604 Regional Environmental Coordinator Midwest Regional Office National Park Service 601 Riverfront Drive Omaha, Nebraska 68102

U.S. Army Corps of Engineers Louisville District ATTN: CELRL-RDN P.O. Box 59 Louisville, KY 40201-0059

Indiana Department of Transportation Seymour District 185 Agrico Lane Seymour, IN 47274

IDEM – Groundwater Section Electronic Submittal

Highway Superintendent 360 S. County Rd. 25 E. Brownstown, IN 47220

Jackson County Surveyor 111 S. Main St. Ste. 211 Brownstown, IN 47220

Environmental Policy Manager IGCN 642 100 N. Senate Ave. Indianapolis, IN 46204

Forest Supervisor Hoosier National Forest U.S. Forest Service 811 Constitution Avenue Bedford, IN 47421 From: McWilliams, Robin

To: <u>Erin King</u>

Subject: Re: [EXTERNAL] Environmental Early Coordination-Des.No. 1801032 SR 135

Date: Tuesday, July 21, 2020 12:33:48 PM

Dear Erin,

This responds to your recent letter requesting our comments on the aforementioned project.

These comments have been prepared under the authority of the Fish and Wildlife Coordination Act (16 U.S.C. 661 et. seq.) and are consistent with the intent of the National Environmental Policy Act of 1969, the Endangered Species Act of 1973, and the U. S. Fish and Wildlife Service's Mitigation Policy.

The project is within the range of the Indiana bat (Myotis sodalis) and northern long-eared bat (Myotis septentrionalis) and should follow the new Indiana bat/northern long-eared bat programmatic consultation process, if applicable (i.e. a federal transportation nexus is established). The Service has 14 days after a "Not Likely to Adversely Affect" determination letter is generated to review the project and provide additional comments or request additional information; if you do not receive a response from us within 14 days, we have no additional comments.

Based on a review of the information you provided, the U.S. Fish and Wildlife Service has no other comments on the project as currently proposed. However, should new information arise pertaining to project plans or a revised species list be published, it will be necessary for the Federal agency to reinitiate consultation. Standard recommendations are provided below.

We appreciate the opportunity to comment at this early stage of project planning. If you have any questions about our recommendations, please call (812) 334-4261 x. 207.

Sincerely,

Robin McWilliams Munson

Standard Recommendations:

- 1. Do not clear trees or understory vegetation outside the construction zone boundaries. (**This** restriction is not related to the "tree clearing" restriction for potential Indiana Bat habitat.)
- 2. Restrict below low-water work in streams to placement of culverts, piers, pilings and/or footings, shaping of the spill slopes around the bridge abutments, and placement of riprap. Culverts should span the active stream channel, should be either embedded or a 3-sided or openarch culvert, and be installed where practicable on an essentially flat slope. When an open-bottom culvert or arch is used in a stream, which has a good natural bottom substrate, such as gravel, cobbles and boulders, the existing substrate should be left undisturbed beneath the culvert to provide natural habitat for the aquatic community.
- 3. Restrict channel work and vegetation clearing to the minimum necessary for installation of the stream crossing structure.
- 4. Minimize the extent of hard armor (riprap) in bank stabilization by using bioengineering

techniques whenever possible. If riprap is utilized for bank stabilization, extend it below low-water elevation to provide aquatic habitat.

- 5. Implement temporary erosion and sediment control methods within areas of disturbed soil. All disturbed soil areas upon project completion will be vegetated following INDOT's standard specifications.
- 6. Avoid all work within the inundated part of the stream channel (in perennial streams and larger intermittent streams) during the fish spawning season (April 1 through June 30), except for work within sealed structures such as caissons or cofferdams that were installed prior to the spawning season. No equipment shall be operated below Ordinary High Water Mark during this time unless the machinery is within the caissons or on the cofferdams.
- 7. Evaluate wildlife crossings under bridge/culverts projects in appropriate situations. Suitable crossings include flat areas below bridge abutments with suitable ground cover, high water shelves in culverts, amphibian tunnels and diversion fencing

Robin McWilliams Munson Fish and Wildlife Biologist U.S. Fish and Wildlife Service 620 South Walker Street Bloomington, IN 46142 812-334-4261

Mon-Tues 8-3:30p Wed-Thurs 8:30-3p Telework

From: Erin King <eking@CORRADINO.com> **Sent:** Tuesday, June 23, 2020 4:05 PM

To: McWilliams, Robin < robin mcwilliams@fws.gov>

Cc: Rachel Pluckebaum crpluckebaum@CORRADINO.com>; Kirk Roth <kroth@CORRADINO.com>;
Bruce Mahlie
cbmahlie@CORRADINO.com>; tsummers@indot.in.gov <tsummers@indot.in.gov>

Subject: [EXTERNAL] Environmental Early Coordination-Des.No. 1801032 SR 135

Hello,

Attached for your review is the early coordination letter for Designation Number 1801032, Small Structure Project along SR 135 in Jackson County, Indiana. If you have comments or commitments for the project, please respond within thirty (30) days. Thanks in advance. Sincerely,

Erin King
Seasonal Technician
The Corradino Group
200 S. Meridian Street, Suite 330
Indianapolis, IN 46225
P. 317.488.2363
F. 317.488.2373

eking@corradino.com

State of Indiana DEPARTMENT OF NATURAL RESOURCES Division of Fish and Wildlife

Early Coordination/Environmental Assessment

DNR #: ER-22746 Request Received: June 23, 2020

Requestor: Corradino LLC Bruce Mahlie

200 South Meridian Street, Suite 330 Indianapolis, IN 46225-1076

Project: SR 135 small structure project over UNT Kiper Creek, 0.93 mile north of SR 58; Des

#1801032

County/Site info: Jackson

The Indiana Department of Natural Resources has reviewed the above referenced project per your request. Our agency offers the following comments for your information and in accordance with the National Environmental Policy Act of 1969.

If our agency has regulatory jurisdiction over the project, the recommendations contained in this letter may become requirements of any permit issued. If we do not

have permitting authority, all recommendations are voluntary.

Regulatory Assessment: This proposal will require the formal approval of our agency for construction in a

floodway pursuant to the Flood Control Act (IC 14-28-1), unless it qualifies for a bridge

exemption (see enclosure). Please include a copy of this letter with the permit

application if the project does not meet the bridge exemption criteria.

Natural Heritage Database: The Natural Heritage Program's data have been checked.

To date, no plant or animal species listed as state or federally threatened, endangered,

or rare have been reported to occur in the project vicinity.

Fish & Wildlife Comments: Avoid and minimize impacts to fish, wildlife, and botanical resources to the greatest

extent possible, and compensate for impacts. The following are recommendations that

address potential impacts identified in the proposed project area:

1) Crossing Structure:

For purposes of maintaining fish passage through a crossing structure, the Environmental Unit recommends bridges rather than culverts and bottomless culverts rather than box or pipe culverts. Wide culverts are better than narrow culverts, and culverts with shorter through lengths are better than culverts with longer through lengths. If box or pipe culverts are used, the bottoms should be buried a minimum of 6" (or 20% of the culvert height/pipe diameter, whichever is greater up to a maximum of 2') below the stream bed elevation to allow a natural streambed to form within or under the crossing structure. Crossings should: span the entire channel width (a minimum of 1.2 times the bankful width); maintain the natural stream substrate within the structure; have a minimum openness ratio (height x width / length) of 0.25; and have stream depth and water velocities during low-flow conditions that are approximate to those in the natural stream channel. The new, replacement, or rehabbed structure, and any bank stabilization under the structure, should not create conditions that are less favorable for wildlife passage under the structure compared to the current conditions.

Sump depth for a pipe or box culvert should be increased/adjusted to match the structure's design life according to the background rate of bed degradation/downcutting so that the culvert does not become perched long before the culvert requires replacement. Culvert width and gradient should be appropriate for the site conditions so that flows do not scour out material from the culvert. Additionally, where the crossing structure does not maintain a natural streambed (i.e. pipe or box culverts), stream

Attachments: A - Bridge Exemption Criteria

State of Indiana DEPARTMENT OF NATURAL RESOURCES Division of Fish and Wildlife

Early Coordination/Environmental Assessment

simulation techniques need to be implemented in the culvert installation that will result in a stable, natural substrate placed within the length of the crossing structure based on the stream gradient, bedforms such as riffles, runs and pools, and a substrate/particle size analysis in a reference reach. Additional information is available in Publication No. FHWA-HIF-11-008, Federal Highway Administration, Culvert Design for Aquatic Organism Passage, October 2010

(http://www.fhwa.dot.gov/engineering/hydraulics/pubs/11008/hif11008.pdf).

Any riprap placed at a culvert's outlet should match the outlet/invert elevation at the upstream edge of the riprap apron. Smaller stone and fines should be mixed in to match the existing stream substrate particle distribution and provide impermeability of the riprap apron/substrate so the flow does not percolate through the voids below the riprap apron's surface. The slope of the riprap should be no steeper than 20:1 from the lip of the culvert pipe to the streambed. Riprap on the inlet side should have a slope no steeper than 5:1. Natural streambed material should be backfilled within the structure where possible as it can provide refuge for species using the culvert. Natural bed materials such as large cobble and boulders should be placed within the structure (anchored if necessary) to provide flow diversity and roughness/energy dissipation.

2) Scour Protection/Bank Stabilization:

Minimize the use of riprap and use alternative erosion protection materials whenever possible. Riprap must not be placed in the active thalweg channel or placed in the streambed in a manner that precludes fish or aquatic organism passage (riprap must not be placed above the existing streambed elevation). Where riprap must be used, we recommend placing only enough riprap to provide stream bank toe protection, such as from the toe of the bank up to the ordinary high water mark (OHWM). The banks above the OHWM should be restored, stabilized, and revegetated using geotextiles and a mixture of grasses, sedges, wildflowers, shrubs, and trees native to the area and specifically for stream bank/floodway stabilization purposes as soon as possible upon completion.

While hard armoring alone (e.g. riprap or glacial stone) may be needed in certain instances, soft armoring and bioengineering techniques should be considered first. In many instances, one or more methods are necessary to increase the likelihood of vegetation establishment. Combining vegetation with most bank stabilization methods can provide additional bank protection and help reduce impacts upon fish and wildlife. If hard armoring is needed, wildlife passage can be facilitated by using a smooth-surfaced armoring material instead of riprap, such as articulated concrete block mats, fabric-formed concrete mats, or other similar smooth-surfaced material.

Information about bioengineering techniques can be found at http://www.in.gov/legislative/iac/20120404-IR-312120154NRA.xml.pdf. Also, the following is a USDA/NRCS document that outlines many different bioengineering techniques for streambank stabilization: http://directives.sc.egov.usda.gov/17553.wba.

3) Riparian Habitat:

We recommend a mitigation plan be developed (and submitted with the permit application, if required) for any unavoidable habitat impacts that will occur. The DNR's Habitat Mitigation guidelines (and plant lists) can be found online at: http://iac.iga.in.gov/iac/20200527-IR-312200284NRA.xml.pdf.

Impacts to non-wetland forest of one (1) acre or more should be mitigated at a minimum 2:1 ratio. If less than one acre of non-wetland forest is removed in a rural setting, replacement should be at a 1:1 ratio based on area. Impacts to non-wetland forest under one (1) acre in an urban setting should be mitigated by planting five trees, at least 2 inches in diameter-at-breast height (dbh), for each tree which is removed that is 10"

Attachments: A - Bridge Exemption Criteria

State of Indiana DEPARTMENT OF NATURAL RESOURCES Division of Fish and Wildlife

Early Coordination/Environmental Assessment

dbh or greater (5:1 mitigation based on the number of large trees) or by using the 1:1 replacement ratio based on area depending on the type of habitat impacted (individual canopy tree removal in an urban streetscape or park-like environment versus removal of habitat supporting a tree canopy, woody understory, and herbaceous layer). Impacts under 0.10 acre in an urban area may still involve the replacement of large diameter trees but typically do not require any additional mitigation or additional plantings beyond seeding and stabilizing disturbed areas. There are exceptions for high quality habitat sites however.

The mitigation site should be located in the floodway, downstream of the one (1) square mile drainage area of that stream (or another stream within the 8-digit HUC, preferably as close to the impact site as possible) and adjacent to existing forested riparian habitat.

The additional measures listed below should be implemented to avoid, minimize, or compensate for impacts to fish, wildlife, and botanical resources:

- 1. Revegetate all bare and disturbed areas with a mixture of native grasses, sedges, wildflowers, and also native hardwood trees and shrubs if any woody plants are disturbed during construction as soon as possible upon completion. Do not use any varieties of Tall Fescue or other non-native plants, including prohibited invasive species (see 312 IAC 18-3-25).
- 2. Minimize and contain within the project limits inchannel disturbance and the clearing of trees and brush.
- 3. Do not work in the waterway from April 1 through June 30 without the prior written approval of the Division of Fish and Wildlife.
- 4. Do not cut any trees suitable for Indiana bat or Northern Long-eared bat roosting (greater than 5 inches dbh, living or dead, with loose hanging bark, or with cracks, crevices, or cavities) from April 1 through September 30.
- 5. Do not excavate in the low flow area except for the placement of piers, foundations, and riprap, or removal of the old structure.
- 6. Do not construct any temporary runarounds, access bridges, causeways, cofferdams, diversions, or pumparounds.
- 7. Use minimum average 6 inch graded riprap stone extended below the normal water level to provide habitat for aquatic organisms in the voids.
- 8. Appropriately designed measures for controlling erosion and sediment must be implemented to prevent sediment from entering the stream or leaving the construction site; maintain these measures until construction is complete and all disturbed areas are stabilized.
- 9. Seed and protect all disturbed streambanks and slopes not protected by other methods that are 3:1 or steeper with erosion control blankets that are heavy-duty, biodegradable, and net free or that use loose-woven / Leno-woven netting to minimize the entrapment and snaring of small-bodied wildlife such as snakes and turtles (follow manufacturer's recommendations for selection and installation); seed and apply mulch on all other disturbed areas.

Date: July 23, 2020

Contact Staff:

Christie L. Stanifer, Environ. Coordinator, Fish & Wildlife Our agency appreciates this opportunity to be of service. Please contact the above staff member at (317) 232-4080 if we can be of further assistance.

Christie L. Stanifer Environ. Coordinator

Division of Fish and Wildlife

Phristie L. Stanifer

Attachments: A - Bridge Exemption Criteria





Organization and Project Information

Project ID: 4546 Des. ID: 1801032

Project Title: SR 135 0.93 mile north of SR 58

Name of Organization: Corradino LLC

Requested by: Erin King

Environmental Assessment Report

1. Geological Hazards:

- High liquefaction potential
- 1% Annual Chance Flood Hazard

2. Mineral Resources:

- Bedrock Resource: Moderate Potential
- Sand and Gravel Resource: Low Potential

3. Active or abandoned mineral resources extraction sites:

None documented in the area

*All map layers from Indiana Map (maps.indiana.edu)

DISCLAIMER:

This document was compiled by Indiana University, Indiana Geological Survey, using data believed to be accurate; however, a degree of error is inherent in all data. This product is distributed "AS-IS" without warranties of any kind, either expressed or implied, including but not limited to warranties of suitability to a particular purpose or use. No attempt has been made in either the design or production of these data and document to define the limits or jurisdiction of any federal, state, or local government. The data used to assemble this document are intended for use only at the published scale of the source data or smaller (see the metadata links below) and are for reference purposes only. They are not to be construed as a legal document or survey instrument. A detailed on-the-ground survey and historical analysis of a single site may differ from these data and this document.

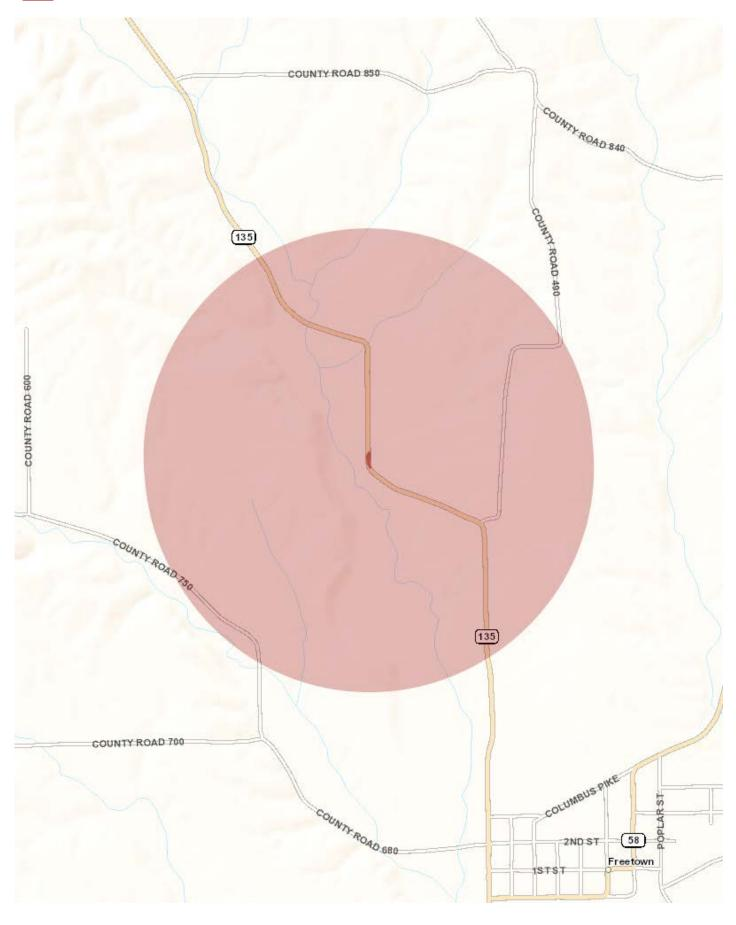
This information was furnished by Indiana Geological Survey

Address: 420 N. Walnut St., Bloomington, IN 47404

Email: IGSEnvir@indiana.edu

Phone: 812 855-7428 Date: June 23, 2020





June 29, 2020

Bruce Mahlie Corradino, LLC 200 South Meridian Street, Suite 330 Indianapolis, Indiana 46225

Dear Mr. Mahlie:

The proposed project to address the deteriorating condition of the existing structure along State Road 135 in Jackson County, Indiana (Des No. 1801032), as referred to in your letter received June 23, 2020, will cause a conversion of prime farmland.

The attached packet of information is for your use completing Parts VI and VII of the AD-1106. After Completion, the federal funding agency needs to forward one copy to NRCS for our records.

If you need additional information, please contact John Allen at 317-295-5859.

Sincerely,

RICHARD Digitally signed by RICHARD NEILSON

NEILSON Date: 2020.06.30
08:58:19-04'00'

RICK NEILSON
State Soil Scientist

Enclosures










U.S. Department of Agriculture FARMLAND CONVERSION IMPACT RATING								
PART I (To be completed by Federal Agency)		Date Of Land Evaluation Request June 23, 2020						
Name of Project Des. #1801032 SR 135, 0.93 mile north c		Federal Agency Involved FHWA						
Proposed Land Use SR 135 over UNT to Kiper Creek		County and State Jackson County, Indiana						
PART II (To be completed by NRCS)		Date Request Received By NRCS 6/23/2020		Ву	Person Completing Form:			
Does the site contain Prime, Unique, Statewide or Local Important Farmland?			YES NO		rigated Average Farm Size			
(If no, the FPPA does not apply - do not complete additional parts of this form)			\checkmark	303 ac				
Major Crop(s)	Farmable Land In Govt. Jurisdiction			Amount of Farmland As Defined in FPPA				
Corn	Acres: 259626% 79	cres: 259626% 79			Acres: 19054% 58			
Name of Land Evaluation System Used LESA	Name of State or Local Site Assessment System			Date Land Evaluation Returned by NRCS 6/29/2020				
PART III (To be completed by Federal Agency)				Alternative Site Rating				
A. Total Acres To Be Converted Directly				Site A 1.15	Site B	Site C	Site D	
B. Total Acres To Be Converted Indirectly				0.1				
C. Total Acres In Site				1.25				
PART IV (To be completed by NRCS) Land Evaluation Information				1.23				
A. Total Acres Prime And Unique Farmland				0.04				
B. Total Acres Statewide Important or Local Important Farmland				0.81				
C. Percentage Of Farmland in County Or Local Govt. Unit To Be Converted				0.00				
D. Percentage Of Farmland in County Of Local Govt. Unit 10 Be Converted D. Percentage Of Farmland in Govt. Jurisdiction With Same Or Higher Relative Value				<0.001				
				31				
PART V (To be completed by NRCS) Land Evaluation Criterion Relative Value of Farmland To Be Converted (Scale of 0 to 100 Points)				81				
PART VI (To be completed by Federal Agency) Site Assessment Criteria (Citeria are explained in 7 CER 658.5 b. For Corridor project use form NRCS CRA.10			Maximum Points	Site A	Site B	Site C	Site D	
(Criteria are explained in 7 CFR 658.5 b. For Corridor project use form NRCS-CPA-1 1. Area In Non-urban Use			(15)	14				
Perimeter In Non-urban Use			(10)	10				
3. Percent Of Site Being Farmed			(20)	0				
Protection Provided By State and Local Government			(20)	0				
Distance From Urban Built-up Area			(15)	5				
6. Distance To Urban Support Services			(15)	0				
7. Size Of Present Farm Unit Compared To Average			(10)	0				
8. Creation Of Non-farmable Farmland			(10)	0				
9. Availability Of Farm Support Services			(5)	0				
10. On-Farm Investments			(20)	0				
11. Effects Of Conversion On Farm Support Services			(10)	0				
12. Compatibility With Existing Agricultural Use			(10)	0				
TOTAL SITE ASSESSMENT POINTS			160	29	0	0	0	
PART VII (To be completed by Federal Agency)								
Relative Value Of Farmland (From Part V)			100	81	0	0	0	
Total Site Assessment (From Part VI above or local site assessment)			160	29	0	0	0	
TOTAL POINTS (Total of above 2 lines)			260	110	0	0	0	
Site Selected: Site A Date	e Of Selection June 23, 2020			Was A Local Site Assessment Used? YES NO				
Reason For Selection: Missing farm land is unavoidable. Name of Federal agency representative completing this form: Date:								



Indiana Department of Environmental Management

We Protect Hoosiers and Our Environment.

100 North Senate Avenue - Indianapolis, IN 46204 (800) 451-6027 - (317) 232-8603 - www.idem.IN.gov

Seymour District

185 Agrico Lane Seymour , IN 47274 Date Corradino LLC Rachel Pluckebaum 200 S Meridian St. Suite 330 Indianapolis , IN 46225

To Engineers and Consultants Proposing Roadway Construction Projects:

RE: The project is located on SR 135, 0.93 mile north of SR 58 east junction in Jackson County, Indiana. The existing corrugated metal pipe twin pipes have an overall rating of 4 out of 9. The southern pipe has a failing joint near the center. There is also rust and pitting throughout both pipes. The outlet end of the pipes is scoured out and there is water flowing beneath the structures. Due to the severity of the deterioration of the pipes, the proposed scope for this project is a small structure replacement.

This letter from the Indiana Department of Environmental Management (IDEM) serves as a standardized response to enquiries inviting IDEM comments on roadway construction, reconstruction, or other improvement projects within existing roadway corridors when the proposed scope of the project is beneath the threshold requiring a formal National Environmental Policy Act-mandated Environmental Assessment or Environmental Impact Statement. As the letter attempts to address all roadway-related environmental topics of potential concern, it is possible that not every topic addressed in the letter will be applicable to your particular roadway project.

For additional information on specific roadway-related topics of interest, please visit the appropriate Web pages cited below, many of which provide contact information for persons within the various program areas who can answer questions not fully addressed in this letter. Also please be mindful that some environmental requirements may be subject to change and so each person intending to include a copy of this letter in their project documentation packet is advised to download the most recently revised version of the letter; found at: http://www.in.gov/idem/5283.htm (http://www.in.gov/idem/5283.htm).

To ensure that all environmentally-related issues are adequately addressed, IDEM recommends that you read this letter in its entirety, and consider each of the following issues as you move forward with the planning of your proposed roadway construction, reconstruction, or improvement project:

WATER AND BIOTIC QUALITY

1. Section 404 of the Clean Water Act requires that you obtain a permit from the U.S. Army Corps of Engineers (USACE) before discharging dredged or fill materials into any wetlands or other waters, such as rivers, lakes, streams, and ditches. Other activities regulated include the relocation, channelization, widening, or other such alteration of a stream, and the mechanical clearing (use of heavy construction equipment) of wetlands. Thus, as a project owner or sponsor, it is your responsibility to ensure that no wetlands are disturbed without the proper permit. Although you may initially refer to the U.S. Fish and Wildlife Service National Wetland Inventory maps as a means of identifying potential areas of concern, please be mindful

For information on these Indiana (statutory) Code and Indiana Administrative Code citations, see the DNR Web site at: http://www.in.gov/dnr/water/9451.htm (http://www.in.gov/dnr/water/9451.htm). Contact the DNR Division of Water at 317-232-4160 for further information.

The physical disturbance of the stream and riparian vegetation, especially large trees overhanging any affected water bodies should be limited to only that which is absolutely necessary to complete the project. The shade provided by the large overhanging trees helps maintain proper stream temperatures and dissolved oxygen for aquatic life.

- 6. For projects involving construction activity (which includes clearing, grading, excavation and other land disturbing activities) that result in the disturbance of one (1), or more, acres of total land area, contact the Office of Water Quality Watershed Planning Branch (317/233-1864) regarding the need for of a Rule 5 Storm Water Runoff Permit. Visit the following Web page
 - http://www.in.gov/idem/4902.htm (http://www.in.gov/idem/4902.htm)

To obtain, and operate under, a Rule 5 permit you will first need to develop a Construction Plan (http://www.in.gov/idem/4917.htm#constreq (http://www.in.gov/idem/4917.htm#constreq)), and as described in 327 IAC 15-5-6.5 (http://www.in.gov/legislative/iac/T03270/A00150 [PDF] (http://www.in.gov/legislative/iac/T03270/A00150.PDF), pages 16 through 19). Before you may apply for a Rule 5 Permit, or begin construction, you must submit your Construction Plan to your county Soil and Water Conservation District (SWCD) (http://www.in.gov/isda/soil/contacts/map.html (http://www.in.gov/isda/soil/contacts/map.html)).

Upon receipt of the construction plan, personnel of the SWCD or the Indiana Department of Environmental Management will review the plan to determine if it meets the requirements of 327 IAC 15-5. Plans that are deemed deficient will require re-submittal. If the plan is sufficient you will be notified and instructed to submit the verification to IDEM as part of the Rule 5 Notice of Intent (NOI) submittal. Once construction begins, staff of the SWCD or Indiana Department of Environmental Management will perform inspections of activities at the site for compliance with the regulation.

Please be mindful that approximately 149 Municipal Separate Storm Sewer System (MS4) areas are now being established by various local governmental entities throughout the state as part of the implementation of Phase II federal storm water requirements. All of these MS4 areas will eventually take responsibility for Construction Plan review, inspection, and enforcement. As these MS4 areas obtain program approval from IDEM, they will be added to a list of MS4 areas posted on the IDEM Website at: http://www.in.gov/idem/4900.htm (http://www.in.gov/idem/4900.htm).

If your project is located in an IDEM-approved MS4 area, please contact the local MS4 program about meeting their storm water requirements. Once the MS4 approves the plan, the NOI can be submitted to IDEM.

Regardless of the size of your project, or which agency you work with to meet storm water requirements, IDEM recommends that appropriate structures and techniques be utilized both during the construction phase, and after completion of the project, to minimize the impacts associated with storm water runoff. The use of appropriate planning and site development and appropriate storm water quality measures are recommended to prevent soil from leaving the construction site during active land disturbance and for post construction water quality concerns. Information and assistance regarding storm water related to construction activities are available from the Soil and Water Conservation District (SWCD) offices in each county or from IDEM.

of radon-reduction measures. (For a list of qualified radon testers and radon mitigation (or reduction) specialists visit: http://www.in.gov/isdh/regsvcs/radhealth/pdfs/radon_testers_mitigators_list.pdf (http://www.in.gov/isdh/regsvcs/radhealth/pdfs/radon_testers_mitigators_list.pdf).) It also is recommended that radon reduction measures be built into all new homes, particularly in areas like Indiana that have moderate to high predicted radon levels.

To learn more about radon, radon risks, and ways to reduce exposure visit: http://www.in.gov/isdh/regsvcs/radhealth/radon.htm (http://www.in.gov/isdh/regsvcs/radhealth/radon.htm), http://www.in.gov/idem/4145.htm (http://www.in.gov/idem/4145.htm), or http://www.epa.gov/radon/index.html (http://www.epa.gov/radon/index.html).

3. With respect to asbestos removal: all facilities slated for renovation or demolition (except residential buildings that have (4) four or fewer dwelling units and which will not be used for commercial purposes) must be inspected by an Indiana-licensed asbestos inspector prior to the commencement of any renovation or demolition activities. If regulated asbestos-containing material (RACM) that may become airborne is found, any subsequent demolition, renovation, or asbestos removal activities must be performed in accordance with the proper notification and emission control requirements.

If no asbestos is found where a renovation activity will occur, or if the renovation involves removal of less than 260 linear feet of RACM off of pipes, less than 160 square feet of RACM off of other facility components, or less than 35 cubic feet of RACM off of all facility components, the owner or operator of the project does not need to notify IDEM before beginning the renovation activity.

For questions on asbestos demolition and renovation activities, you can also call IDEM's Lead/Asbestos section at 1-888-574-8150.

However, in all cases where a demolition activity will occur (even if no asbestos is found), the owner or operator must still notify IDEM 10 working days prior to the demolition, using the form found at http://www.in.gov/icpr/webfile/formsdiv/44593.pdf (http://www.in.gov/icpr/webfile/formsdiv/44593.pdf).

Anyone submitting a renovation/demolition notification form will be billed a notification fee based upon the amount of friable asbestos containing material to be removed or demolished. Projects that involve the removal of more than 2,600 linear feet of friable asbestos containing materials on pipes, or 1,600 square feet or 400 cubic feet of friable asbestos containing material on other facility components, will be billed a fee of \$150 per project; projects below these amounts will be billed a fee of \$50 per project. All notification remitters will be billed on a quarterly basis.

For more information about IDEM policy regarding asbestos removal and disposal, visit: http://www.in.gov/idem/4983.htm (http://www.in.gov/idem/4983.htm).

- 4. With respect to lead-based paint removal: IDEM encourages all efforts to minimize human exposure to lead-based paint chips and dust. IDEM is particularly concerned that young children exposed to lead can suffer from learning disabilities. Although lead-based paint abatement efforts are not mandatory, any abatement that is conducted within housing built before January 1, 1978, or a child-occupied facility is required to comply with all lead-based paint work practice standards, licensing and notification requirements. For more information about lead-based paint removal visit: http://www.in.gov/isdh/19131.htm (http://www.in.gov/isdh/19131.htm).
- 5. Ensure that asphalt paving plants are permitted and operate properly. The use of cutback asphalt, or asphalt emulsion containing more than seven percent (7%) oil distillate, is prohibited during the months April through October. See 326 IAC 8-5-2, Asphalt Paving Rule

Meanwhile, please note that this letter does not constitute a permit, license, endorsement or any other form of approval on the part of the Indiana Department of Environmental Management regarding any project for which a copy of this letter is used. Also note that is it the responsibility of the project engineer or consultant using this letter to ensure that the most current draft of this document, which is located at http://www.in.gov/idem/5284.htm (http://www.in.gov/idem/5284.htm), is used.

Signature(s) of the Applicant

I acknowledge that the following proposed roadway project will be financed in part, or in whole, by public monies.

Project Description

The project is located on SR 135, 0.93 mile north of SR 58 east junction in Jackson County, Indiana. The existing corrugated metal pipe twin pipes have an overall rating of 4 out of 9. The southern pipe has a failing joint near the center. There is also rust and pitting throughout both pipes. The outlet end of the pipes is scoured out and there is water flowing beneath the structures. Due to the severity of the deterioration of the pipes, the proposed scope for this project is a small structure replacement.

With my signature, I do hereby affirm that I have read the letter from the Indiana Department of Environment that appears directly above. In addition, I understand that in order to complete that project in which I am interested, with a minimum of impact to the environment, I must consider all the issues addressed in the aforementioned letter, and further, that I must obtain any required permits.

Date:	
Signature of the INDOT Project Engineer or Other Responsible Agent	
Date: 1/22/2021	
Signature of the For Hire Consultant	

Rachel Pluckebaum

RE: review comments for B-41458, SR 135 DES 1801032, Waters of the US Report

Kang, Li <LKANG@indot.IN.gov>

Wed 11/4/2020 9:22 AM

To: Kirk Roth < kroth@CORRADINO.com>

Cc: Bruce Mahlie

 CORRADINO.com>; Summers, Terry <TSUMMERS@indot.IN.gov>

1 attachments (679 KB)

LRL-2020-868 SR 135 Approved JD;

Hi Kirk,

Attached is the AJD FYI-Corps had excluded both UNTs as waters of US. There will be no 404 and 401 permits for the project. If project disturbs 1 acre or more land you shall apply for the Rule 5. You don't need to modify the waters report. I'll document as no JD Waters on the site. If you have any questions please let me know.

Thanks.

Li Kang

Ecology & Waterway Permitting Office

INDOT N. 642

cell: 317-694-7134

phone: 317-232-6766

From: Kirk Roth kroth@CORRADINO.com
Sent: Thursday, October 1, 2020 3:12 PM
To: Kang, Li kroth@corradiance.com
To: Kang, Li kroth@corradiance.com

Cc: Bruce Mahlie

Corradino.com>; Summers, Terry <TSUMMERS@indot.IN.gov>
 Subject: Re: review comments for B-41458, SR 135 DES 1801032, Waters of the US Report

**** This is an EXTERNAL email. Exercise caution. DO NOT open attachments or click links from unknown senders or unexpected email. ****

Hello Ms. Kang,

The AJD form for DES 1801032 is attached. Please call or email if there are any questions.

-Kirk Roth Corradino, LLC 317-385-5388 kroth@corradino.com

From: Kang, Li < LKANG@indot.IN.gov > Sent: Tuesday, September 29, 2020 1:34 PM To: Kirk Roth < kroth@CORRADINO.com >

Cc: Bruce Mahlie < bmahlie@CORRADINO.com >; Summers, Terry < TSUMMERS@indot.IN.gov >

Subject: review comments for B-41458, SR 135 DES 1801032, Waters of the US Report

Appendix C-18

1 of 2



DEPARTMENT OF THE ARMY

U.S. ARMY CORPS OF ENGINEERS, LOUISVILLE DISTRICT INDIANAPOLIS REGULATORY OFFICE 8902 OTIS AVENUE, SUITE S106B INDIANAPOLIS, IN 46216

November 4, 2020

Regulatory Division North Branch ID No. LRL-2020-868

Ms. Li Kang Indiana Department of Transportation 100 North Senate Avenue, Room N642 Indianapolis, IN 46204

Dear Ms. Kang:

This is in regard to the wetland delineation dated September 15, 2020, requesting a jurisdictional determination on right-of-way property along SR 135, approximately 1.05 mile north of SR 58, in Jackson County, Indiana (Des. No. 1801032). The delineation identified two unnamed tributaries to Kiper Creek as being within the aforementioned property boundaries. The proposed project is located at Latitude 38.986056°N, Longitude 86.139361°W. A location map is enclosed.

The U.S. Army Corps of Engineers exercises regulatory authority under Section 10 of the Rivers and Harbors Act of 1899 (33 USC 403) and Section 404 of the Clean Water Act (33 USC 1344) for certain activities in "waters of the United States (U.S.)." These waters include all waters which are currently used, were used in the past, or may be susceptible to use in interstate or foreign commerce.

Based on our review of the submitted information, we have verified that UNT Kiper Ditch and the roadside ditch identified as UNT 1 Kiper Ditch are excluded from regulation under Section 404 of the Clean Water Act. As such, these waters are not considered to be "waters of the U.S." and are not regulated under Section 404 of the Clean Water Act. However, this determination does not relieve you of the responsibility to comply with applicable State law. We urge you to contact the Indiana Department of Environmental Management (IDEM), Office of Water Quality, Section 401 Water Quality Certification Program; 100 North Senate Avenue, MC 65-40; Indianapolis, Indiana 46204-2251; to determine the applicability of State law to the excluded waters mentioned above.

This letter contains an approved jurisdictional determination (JD) for your site. If you object to this JD, you may request an administrative appeal under Corps regulations at 33 CFR Part 331. Enclosed you will find a Notification of Appeal Process (NAP) fact sheet and Request for Appeal (RFA) form. If you request to appeal this JD you must submit a completed RFA form to the Lakes and Rivers Division Office at the following address:

U.S. Army Engineer Division, ATTN: Regulatory Appeal Review Officer, CELRD-PD-REG 550 Main Street - Room 10-714 Cincinnati, Ohio 45202-3222

In order for an RFA to be accepted by the Corps, the Corps must determine that it is complete, that it meets the criteria for appeal under 33 CFR Part 331.5, and that it has been received by the Division Office within 60 days of the date of the NAP. Should you decide to submit an RFA form, it must be received at the

above address by **January 2**, **2021**. It is not necessary to submit an RFA form to the Division office if you do not object to the JD in this letter.

This jurisdictional determination is valid for a period of five years from the date of this letter unless new information warrants revision of the determination before the expiration date. Our comments on this project are limited to only those effects which may fall within our area of jurisdiction and thus does not obviate the need to obtain other permits from state or local agencies. Lack of comments on other environmental aspects should not be construed as either concurrence or nonconcurrence with stated environmental effects.

The delineation included herein has been conducted to identify the location and extent of the aquatic resource boundaries and/or the jurisdictional status of aquatic resources for purposes of the Clean Water Act for the particular site identified in this request. This delineation and/or jurisdictional determination may not be valid for the Wetland Conservation Provisions of the Food Security Act of 1985, as amended. If you or your tenant are USDA program participants, or anticipate participation in USDA programs, you should discuss the applicability of a certified wetland determination with the local USDA service center prior to starting work.

If we can be of any further assistance, please contact me by writing to the above address, call (317)543-9424. Any correspondence should reference our assigned Identification Number LRL-2020-868.

Sincerely,

Deborah Duda Snyder

Project Manager

Indianapolis Regulatory Office

Enclosure

Copy Furnished: IDEM (Turner)



United States Department of the Interior



FISH AND WILDLIFE SERVICE

Indiana Ecological Services Field Office 620 South Walker Street Bloomington, IN 47403-2121

Phone: (812) 334-4261 Fax: (812) 334-4273

http://www.fws.gov/midwest/Endangered/section7/s7process/step1.html

In Reply Refer To: January 20, 2021

Consultation Code: 03E12000-2020-SLI-2134

Event Code: 03E12000-2021-E-02746

Project Name: 1801032: SR 135, 0.93 miles North of SR 58 East Junction

Subject: Updated list of threatened and endangered species that may occur in your proposed

project location or may be affected by your proposed project

To Whom It May Concern:

The attached species list identifies any federally threatened, endangered, proposed and candidate species that may occur within the boundary of your proposed project or may be affected by your proposed project. The list also includes designated critical habitat if present within your proposed project area or affected by your project. This list is provided to you as the initial step of the consultation process required under section 7(c) of the Endangered Species Act, also referred to as Section 7 Consultation.

Section 7 of the Endangered Species Act of 1973 requires that actions authorized, funded, or carried out by Federal agencies not jeopardize federally threatened or endangered species or adversely modify designated critical habitat. To fulfill this mandate, Federal agencies (or their designated non-federal representative) must consult with the Service if they determine their project "may affect" listed species or critical habitat.

Under 50 CFR 402.12(e) (the regulations that implement Section 7 of the Endangered Species Act) the accuracy of this species list should be verified after 90 days. This verification can be completed formally or informally. You may verify the list by visiting the ECOS-IPaC website http://ecos.fws.gov/ipac/ at regular intervals during project planning and implementation and completing the same process you used to receive the attached list. As an alternative, you may contact this Ecological Services Field Office for updates.

Please use the species list provided and visit the U.S. Fish and Wildlife Service's Region 3 Section 7 Technical Assistance website at - http://www.fws.gov/midwest/endangered/section7/s7process/index.html. This website contains step-by-step instructions which will help you determine if your project will have an adverse effect on listed species and will help lead you through the Section 7 process.

For all wind energy projects and projects that include installing towers that use guy wires or are over 200 feet in height, please contact this field office directly for assistance, even if no federally listed plants, animals or critical habitat are present within your proposed project or may be affected by your proposed project.

Although no longer protected under the Endangered Species Act, be aware that bald eagles are protected under the Bald and Golden Eagle Protection Act (16 U.S.C. 668 *et seq.*) and Migratory Bird Treaty Act (16 U.S.C. 703 *et seq*), as are golden eagles. Projects affecting these species may require measures to avoid harming eagles or may require a permit. If your project is near an eagle nest or winter roost area, see our Eagle Permits website at http://www.fws.gov/midwest/midwestbird/EaglePermits/index.html to help you determine if you can avoid impacting eagles or if a permit may be necessary.

We appreciate your concern for threatened and endangered species. Please include the Consultation Tracking Number in the header of this letter with any request for consultation or correspondence about your project that you submit to our office.

Attachment(s):

Official Species List

Official Species List

This list is provided pursuant to Section 7 of the Endangered Species Act, and fulfills the requirement for Federal agencies to "request of the Secretary of the Interior information whether any species which is listed or proposed to be listed may be present in the area of a proposed action".

This species list is provided by:

Indiana Ecological Services Field Office 620 South Walker Street Bloomington, IN 47403-2121 (812) 334-4261

Project Summary

Consultation Code: 03E12000-2020-SLI-2134 Event Code: 03E12000-2021-E-02746

Project Name: 1801032: SR 135, 0.93 miles North of SR 58 East Junction

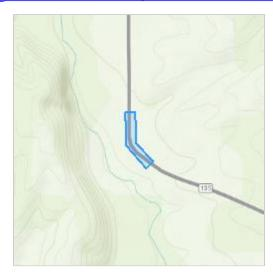
Project Type: BRIDGE CONSTRUCTION / MAINTENANCE

Project Description: This project is located on SR 135, 0.93 miles north of SR 58 east Junction

in Jackson County, Indiana. The existing corrugated metal twin pipes have an overall rating of 4 out of 9. The southern pipe has a failing joint near the center. There is also rust and pitting throughout both pipes. The outlet end of the pipes is scoured out and there is water flowing beneath the structures. Due to the severity of the deterioration of the pipes, the proposed scope for this project is a small structure replacement. Tree clearing is expected to be 0.15 acres. Construction is expected to begin in March 2023 and last 6 months. The USFWS sent an email on July 21, 2020 stating it did not indicate the presence of federally endangered species within 0.5 mile of the project area. The most recent bridge inspection did not find evidence of bat use. No permanent lighting will be installed and it is unknown whether temporary lighting will be needed, thus temporary lighting will be assumed.

Project Location:

Approximate location of the project can be viewed in Google Maps: https://www.google.com/maps/@38.98621752355417,-86.13940425156653,14z



Counties: Jackson County, Indiana

Endangered Species Act Species

There is a total of 2 threatened, endangered, or candidate species on this species list.

Species on this list should be considered in an effects analysis for your project and could include species that exist in another geographic area. For example, certain fish may appear on the species list because a project could affect downstream species. Note that 1 of these species should be considered only under certain conditions.

IPaC does not display listed species or critical habitats under the sole jurisdiction of NOAA Fisheries¹, as USFWS does not have the authority to speak on behalf of NOAA and the Department of Commerce.

See the "Critical habitats" section below for those critical habitats that lie wholly or partially within your project area under this office's jurisdiction. Please contact the designated FWS office if you have questions.

NOAA Fisheries, also known as the National Marine Fisheries Service (NMFS), is an
office of the National Oceanic and Atmospheric Administration within the Department of
Commerce.

Mammals

NAME STATUS

Indiana Bat Myotis sodalis

Endangered

There is **final** critical habitat for this species. The location of the critical habitat is not available. Species profile: https://ecos.fws.gov/ecp/species/5949

Northern Long-eared Bat Myotis septentrionalis

Threatened

No critical habitat has been designated for this species.

This species only needs to be considered under the following conditions:

• Incidental take of the NLEB is not prohibited here. Federal agencies may consult using the 4(d) rule streamlined process. Transportation projects may consult using the programmatic process. See www.fws.gov/midwest/endangered/mammals/nleb/index.html

Species profile: https://ecos.fws.gov/ecp/species/9045

Critical habitats

THERE ARE NO CRITICAL HABITATS WITHIN YOUR PROJECT AREA UNDER THIS OFFICE'S JURISDICTION.



United States Department of the Interior



FISH AND WILDLIFE SERVICE

Indiana Ecological Services Field Office 620 South Walker Street Bloomington, IN 47403-2121

Phone: (812) 334-4261 Fax: (812) 334-4273

http://www.fws.gov/midwest/Endangered/section7/s7process/step1.html

In Reply Refer To: May 21, 2021

Consultation code: 03E12000-2020-I-2134 Event Code: 03E12000-2021-E-06175

Project Name: 1801032: SR 135, 0.93 miles North of SR 58 East Junction

Subject: Concurrence verification letter for the '1801032: SR 135, 0.93 miles North of SR 58

East Junction' project under the revised February 5, 2018, FHWA, FRA, FTA

Programmatic Biological Opinion for Transportation Projects within the Range of the

Indiana Bat and Northern Long-eared Bat.

To whom it may concern:

The U.S. Fish and Wildlife Service (Service) has received your request to verify that the **1801032: SR 135, 0.93 miles North of SR 58 East Junction** (Proposed Action) may rely on the concurrence provided in the February 5, 2018, FHWA, FRA, FTA Programmatic Biological Opinion for Transportation Projects within the Range of the Indiana Bat and Northern Longeared Bat (PBO) to satisfy requirements under Section 7(a)(2) of the Endangered Species Act of 1973 (ESA) (87 Stat. 884, as amended; 16 U.S.C 1531 *et seq.*).

Based on the information you provided (Project Description shown below), you have determined that the Proposed Action is within the scope and adheres to the criteria of the PBO, including the adoption of applicable avoidance and minimization measures, and may affect, but is <u>not likely to adversely affect</u> (NLAA) the endangered Indiana bat (*Myotis sodalis*) and/or the threatened Northern long-eared bat (*Myotis septentrionalis*).

The Service has 14 calendar days to notify the lead Federal action agency or designated non-federal representative if we determine that the Proposed Action does not meet the criteria for a NLAA determination under the PBO. If we do <u>not</u> notify the lead Federal action agency or designated non-federal representative within that timeframe, you may proceed with the Proposed Action under the terms of the NLAA concurrence provided in the PBO. This verification period allows Service Field Offices to apply local knowledge to implementation of the PBO, as we may identify a small subset of actions having impacts that were unanticipated. In such instances, Service Field Offices may request additional information that is necessary to verify inclusion of the proposed action under the PBO.

For Proposed Actions that include bridge/structure removal, replacement, and/or maintenance activities: If your initial bridge/structure assessments failed to detect Indiana bats, but you later detect bats during construction, please submit the Post Assessment Discovery of Bats at Bridge/Structure Form (User Guide Appendix E) to this Service Office. In these instances, potential incidental take of Indiana bats may be exempted provided that the take is reported to the Service.

If the Proposed Action is modified, or new information reveals that it may affect the Indiana bat and/or Northern long-eared bat in a manner or to an extent not considered in the PBO, further review to conclude the requirements of ESA Section 7(a)(2) may be required. If the Proposed Action may affect any other federally-listed or proposed species, and/or any designated critical habitat, additional consultation between the lead Federal action agency and this Service Office is required. If the proposed action has the potential to take bald or golden eagles, additional coordination with the Service under the Bald and Golden Eagle Protection Act may also be required. In either of these circumstances, please contact this Service Office.

Project Description

The following project name and description was collected in IPaC as part of the endangered species review process.

Name

1801032: SR 135, 0.93 miles North of SR 58 East Junction

Description

This project is located on SR 135, 0.93 miles north of SR 58 east Junction in Jackson County, Indiana. The existing corrugated metal twin pipes have an overall rating of 4 out of 9. The southern pipe has a failing joint near the center. There is also rust and pitting throughout both pipes. The outlet end of the pipes is scoured out and there is water flowing beneath the structures. Due to the severity of the deterioration of the pipes, the proposed scope for this project is a small structure replacement. Tree clearing is expected to be 0.15 acres. Construction is expected to begin in March 2023 and last 6 months. The USFWS sent an email on July 21, 2020 stating it did not indicate the presence of federally endangered species within 0.5 mile of the project area. The most recent bridge inspection on April 16, 2020 did not find evidence of bat use. No permanent lighting will be installed and it is unknown whether temporary lighting will be needed, thus temporary lighting will be assumed.

Determination Key Result

Based on your answers provided, this project(s) may affect, but is not likely to adversely affect the endangered Indiana bat and/or the threatened Northern long-eared bat, therefore, consultation with the U.S. Fish and Wildlife Service pursuant to Section 7(a)(2) of the Endangered Species Act of 1973 (ESA) (87 Stat. 884, as amended 16 U.S.C. 1531 *et seq.*) is required. However, also based on your answers provided, this project may rely on the concurrence provided in the revised February 5, 2018, FHWA, FRA, FTA Programmatic Biological Opinion for Transportation Projects within the Range of the Indiana Bat and Northern Long-eared Bat.

Qualification Interview

- 1. Is the project within the range of the Indiana bat^[1]?
 - [1] See Indiana bat species profile

Automatically answered

Yes

- 2. Is the project within the range of the Northern long-eared bat^[1]?
 - [1] See Northern long-eared bat species profile

Automatically answered

Yes

- 3. Which Federal Agency is the lead for the action?
 - A) Federal Highway Administration (FHWA)
- 4. Are *all* project activities limited to non-construction^[1] activities only? (examples of non-construction activities include: bridge/abandoned structure assessments, surveys, planning and technical studies, property inspections, and property sales)
 - [1] Construction refers to activities involving ground disturbance, percussive noise, and/or lighting. No
- 5. Does the project include *any* activities that are **greater than** 300 feet from existing road/rail surfaces^[1]?
 - [1] Road surface is defined as the actively used [e.g. motorized vehicles] driving surface and shoulders [may be pavement, gravel, etc.] and rail surface is defined as the edge of the actively used rail ballast.

No

- 6. Does the project include *any* activities **within** 0.5 miles of a known Indiana bat and/or NLEB hibernaculum^[1]?
 - [1] For the purpose of this consultation, a hibernaculum is a site, most often a cave or mine, where bats hibernate during the winter (see suitable habitat), but could also include bridges and structures if bats are found to be hibernating there during the winter.

No

7. Is the project located **within** a karst area?

- 8. Is there *any* suitable^[1] summer habitat for Indiana Bat or NLEB **within** the project action area^[2]? (includes any trees suitable for maternity, roosting, foraging, or travelling habitat)
 - [1] See the Service's <u>summer survey guidance</u> for our current definitions of suitable habitat.
 - [2] The action area is defined as all areas to be affected directly or indirectly by the Federal action and not merely the immediate area involved in the action (50 CFR Section 402.02). Further clarification is provided by the national consultation FAQs.

Yes

- 9. Will the project remove *any* suitable summer habitat^[1] and/or remove/trim any existing trees **within** suitable summer habitat?
 - [1] See the Service's <u>summer survey guidance</u> for our current definitions of suitable habitat. *Yes*
- 10. Will the project clear more than 20 acres of suitable habitat per 5-mile section of road/rail? *No*
- 11. Have presence/probable absence (P/A) summer surveys^{[1][2]} been conducted^{[3][4]} **within** the suitable habitat located within your project action area?
 - [1] See the Service's <u>summer survey guidance</u> for our current definitions of suitable habitat.
 - [2] Presence/probable absence summer surveys conducted within the fall swarming/spring emergence home range of a documented Indiana bat hibernaculum (contact local Service Field Office for appropriate distance from hibernacula) that result in a negative finding requires additional consultation with the local Service Field Office to determine if clearing of forested habitat is appropriate and/or if seasonal clearing restrictions are needed to avoid and minimize potential adverse effects on fall swarming and spring emerging Indiana bats.
 - [3] For projects within the range of either the Indiana bat or NLEB in which suitable habitat is present, and no bat surveys have been conducted, the transportation agency will assume presence of the appropriate species. This assumption of presence should be based upon the presence of suitable habitat and the capability of bats to occupy it because of their mobility.
 - [4] Negative presence/probable absence survey results obtained using the <u>summer survey guidance</u> are valid for a minimum of two years from the completion of the survey unless new information (e.g., other nearby surveys) suggest otherwise.

- 12. Does the project include activities **within documented Indiana bat habitat**^{[1][2]}?
 - [1] Documented roosting or foraging habitat for the purposes of this consultation, we are considering documented habitat as that where Indiana bats and/or NLEB have actually been captured and tracked using (1) radio telemetry to roosts; (2) radio telemetry biangulation/triangulation to estimate foraging areas; or (3) foraging areas with repeated use documented using acoustics. Documented roosting habitat is also considered as suitable summer habitat within 0.25 miles of documented roosts.)
 - [2] For the purposes of this key, we are considering documented corridors as that where Indiana bats and/or NLEB have actually been captured and tracked to using (1) radio telemetry; or (2) treed corridors located directly between documented roosting and foraging habitat.

No

05/21/2021

13. Will the removal or trimming of habitat or trees occur **within** suitable but **undocumented Indiana bat** roosting/foraging habitat or travel corridors?

Yes

- 14. What time of year will the removal or trimming of habitat or trees **within** suitable but **undocumented Indiana bat** roosting/foraging habitat or travel corridors occur^[1]?
 - [1] Coordinate with the local Service Field Office for appropriate dates.
 - B) During the inactive season
- 15. Does the project include activities within documented NLEB habitat^{[1][2]}?
 - [1] Documented roosting or foraging habitat for the purposes of this consultation, we are considering documented habitat as that where Indiana bats and/or NLEB have actually been captured and tracked using (1) radio telemetry to roosts; (2) radio telemetry biangulation/triangulation to estimate foraging areas; or (3) foraging areas with repeated use documented using acoustics. Documented roosting habitat is also considered as suitable summer habitat within 0.25 miles of documented roosts.)
 - [2] For the purposes of this key, we are considering documented corridors as that where Indiana bats and/or NLEB have actually been captured and tracked to using (1) radio telemetry; or (2) treed corridors located directly between documented roosting and foraging habitat.

No

16. Will the removal or trimming of habitat or trees occur **within** suitable but **undocumented NLEB** roosting/foraging habitat or travel corridors?

Yes

- 17. What time of year will the removal or trimming of habitat or trees **within** suitable but **undocumented NLEB** roosting/foraging habitat or travel corridors occur?
 - B) During the inactive season
- 18. Will *any* tree trimming or removal occur **within** 100 feet of existing road/rail surfaces? *Yes*
- 19. Will *any* tree trimming or removal occur **between** 100-300 feet of existing road/rail surfaces?

20. Are *all* trees that are being removed clearly demarcated?

Yes

21. Will the removal of habitat or the removal/trimming of trees include installing new or replacing existing **permanent** lighting?

No

22. Does the project include wetland or stream protection activities associated with compensatory wetland mitigation?

No

23. Does the project include slash pile burning?

No

- 24. Does the project include *any* bridge removal, replacement, and/or maintenance activities (e.g., any bridge repair, retrofit, maintenance, and/or rehabilitation work)? *Yes*
- 25. Is there *any* suitable habitat^[1] for Indiana bat or NLEB **within** 1,000 feet of the bridge? (includes any trees suitable for maternity, roosting, foraging, or travelling habitat)
 - [1] See the Service's current <u>summer survey guidance</u> for our current definitions of suitable habitat. *Yes*
- 26. Has a bridge assessment^[1] been conducted **within** the last 24 months^[2] to determine if the bridge is being used by bats?
 - [1] See <u>User Guide Appendix D</u> for bridge/structure assessment guidance
 - [2] Assessments must be completed no more than 2 years prior to conducting any work below the deck surface on all bridges that meet the physical characteristics described in the Programmatic Consultation, regardless of whether assessments have been conducted in the past. Due to the transitory nature of bat use, a negative result in one year does not guarantee that bats will not use that bridge/structure in subsequent years.

Yes

SUBMITTED DOCUMENTS

- 1801032.pdf https://ecos.fws.gov/ipac/project/
 CYZZQQQGH5FQNMM34HHYNQDAJI/
 projectDocuments/22924996
- 1801032 Inspection Report 2020-04-16_Excerpt.pdf https://ecos.fws.gov/ipac/project/CYZZQQQGH5FQNMM34HHYNQDAJI/projectDocuments/102034662

05/21/2021

- 27. Did the bridge assessment detect *any* signs of Indiana bats and/or NLEBs roosting in/under the bridge (bats, guano, etc.)^[1]?
 - [1] If bridge assessment detects signs of *any* species of bats, coordination with the local FWS office is needed to identify potential threatened or endangered bat species. Additional studies may be undertaken to try to identify which bat species may be utilizing the bridge prior to allowing *any* work to proceed.

Note: There is a small chance bridge assessments for bat occupancy do not detect bats. Should a small number of bats be observed roosting on a bridge just prior to or during construction, such that take is likely to occur or does occur in the form of harassment, injury or death, the PBO requires the action agency to report the take. Report all unanticipated take within 2 working days of the incident to the USFWS. Construction activities may continue without delay provided the take is reported to the USFWS and is limited to 5 bats per project.

No

28. Will the bridge removal, replacement, and/or maintenance activities include installing new or replacing existing **permanent** lighting?

No

29. Does the project include the removal, replacement, and/or maintenance of *any* structure other than a bridge? (e.g., rest areas, offices, sheds, outbuildings, barns, parking garages, etc.)

No

30. Will the project involve the use of **temporary** lighting *during* the active season?

31. Is there *any* suitable habitat **within** 1,000 feet of the location(s) where **temporary** lighting will be used?

Yes

32. Will the project install new or replace existing **permanent** lighting?

No

33. Does the project include percussives or other activities (**not including tree removal/ trimming or bridge/structure work**) that will increase noise levels above existing traffic/background levels?

No

34. Are *all* project activities that are **not associated with** habitat removal, tree removal/ trimming, bridge and/or structure activities, temporary or permanent lighting, or use of percussives, limited to actions that DO NOT cause any additional stressors to the bat species?

Examples: lining roadways, unlighted signage, rail road crossing signals, signal lighting, and minor road repair such as asphalt fill of potholes, etc.

Yes

35. Will the project raise the road profile **above the tree canopy**?

36. Are the project activities that are not associated with habitat removal, tree removal/ trimming, bridge and/or structure activities, temporary or permanent lighting, or use of percussives consistent with a No Effect determination in this key?

Automatically answered

Yes, other project activities are limited to actions that DO NOT cause any additional stressors to the bat species as described in the BA/BO

37. Is the habitat removal portion of this project consistent with a Not Likely to Adversely Affect determination in this key?

Automatically answered

Yes, because the tree removal/trimming that occurs outside of the Indiana bat's active season occurs greater than 0.5 miles from the nearest hibernaculum, is less than 100 feet from the existing road/rail surface, includes clear demarcation of the trees that are to be removed, and does not alter documented roosts and/or surrounding summer habitat within 0.25 miles of a documented roost.

38. Is the habitat removal portion of this project consistent with a Not Likely to Adversely Affect determination in this key?

Automatically answered

Yes, because the tree removal/trimming that occurs outside of the NLEB's active season occurs greater than 0.5 miles from the nearest hibernaculum, is less than 100 feet from the existing road/rail surface, includes clear demarcation of the trees that are to be removed, and does not alter documented roosts and/or surrounding summer habitat within 0.25 miles of a documented roost.

39. Is the bridge removal, replacement, or maintenance activities portion of this project consistent with a No Effect determination in this key?

Automatically answered

Yes, because the bridge has been assessed using the criteria documented in the BA and no signs of bats were detected

40. General AMM 1

Will the project ensure *all* operators, employees, and contractors working in areas of known or presumed bat habitat are aware of *all* FHWA/FRA/FTA (Transportation Agencies) environmental commitments, including all applicable Avoidance and Minimization Measures?

Yes

41. Tree Removal AMM 1

Can *all* phases/aspects of the project (e.g., temporary work areas, alignments) be modified, to the extent practicable, to avoid tree removal^[1] in excess of what is required to implement the project safely?

Note: Tree Removal AMM 1 is a minimization measure, the full implementation of which may not always be practicable. Projects may still be NLAA as long as Tree Removal AMMs 2, 3, and 4 are implemented and LAA as long as Tree Removal AMMs 3, 5, 6, and 7 are implemented.

[1] The word "trees" as used in the AMMs refers to trees that are suitable habitat for each species within their range. See the USFWS' current summer survey guidance for our latest definitions of suitable habitat.

Yes

42. Tree Removal AMM 3

Can tree removal be limited to that specified in project plans and ensure that contractors understand clearing limits and how they are marked in the field (e.g., install bright colored flagging/fencing prior to any tree clearing to ensure contractors stay within clearing limits)?

Yes

43. Tree Removal AMM 4

Can the project avoid cutting down/removal of *all* (1) **documented**^[1] Indiana bat or NLEB roosts^[2] (that are still suitable for roosting), (2) trees **within** 0.25 miles of roosts, and (3) documented foraging habitat any time of year?

- [1] The word documented means habitat where bats have actually been captured and/or tracked.
- [2] Documented roosting or foraging habitat for the purposes of this consultation, we are considering documented habitat as that where Indiana bats and/or NLEB have actually been captured and tracked using (1) radio telemetry to roosts; (2) radio telemetry biangulation/triangulation to estimate foraging areas; or (3) foraging areas with repeated use documented using acoustics. Documented roosting habitat is also considered as suitable summer habitat within 0.25 miles of documented roosts.)

Yes

44. Lighting AMM 1

Will *all* **temporary** lighting be directed away from suitable habitat during the active season?

Yes

Project Questionnaire

1. Have you made a No Effect determination for *all* other species indicated on the FWS IPaC generated species list?

Yes

2. Have you made a May Affect determination for *any* other species on the FWS IPaC generated species list?

No

3. How many acres^[1] of trees are proposed for removal between 0-100 feet of the existing road/rail surface?

[1] If described as number of trees, multiply by 0.09 to convert to acreage and enter that number. 0.15

4. Please describe the proposed bridge work:

This project is located on SR 135, 0.93 miles north of SR 58 east Junction in Jackson County, Indiana. The existing corrugated metal twin pipes have an overall rating of 4 out of 9. The southern pipe has a failing joint near the center. There is also rust and pitting throughout both pipes. The outlet end of the pipes is scoured out and there is water flowing beneath the structures. Due to the severity of the deterioration of the pipes, the proposed scope for this project is a small structure replacement. Tree clearing is expected to be 0.15 acres. Construction is expected to begin in March 2023 and last 6 months. The USFWS sent an email on July 21, 2020 stating it did not indicate the presence of federally endangered species within 0.5 mile of the project area. The most recent bridge inspection on April 16, 2021 did not find evidence of bat use. No permanent lighting will be installed and it is unknown whether temporary lighting will be needed, thus temporary lighting will be assumed.

5. Please state the timing of all proposed bridge work:

March 2023-September 2023

6. Please enter the date of the bridge assessment:

April 16, 2020

Avoidance And Minimization Measures (AMMs)

This determination key result includes the committment to implement the following Avoidance and Minimization Measures (AMMs):

LIGHTING AMM 1

Direct temporary lighting away from suitable habitat during the active season.

TREE REMOVAL AMM 2

Apply time of year restrictions for tree removal when bats are not likely to be present, or limit tree removal to 10 or fewer trees per project at any time of year within 100 feet of existing road/rail surface and **outside of documented** roosting/foraging habitat or travel corridors; visual emergence survey must be conducted with <u>no bats observed</u>.

TREE REMOVAL AMM 3

Ensure tree removal is limited to that specified in project plans and ensure that contractors understand clearing limits and how they are marked in the field (e.g., install bright colored flagging/fencing prior to any tree clearing to ensure contractors stay within clearing limits).

TREE REMOVAL AMM 4

Do not remove **documented** Indiana bat or NLEB roosts that are still suitable for roosting, or trees within 0.25 miles of roosts, or

documented foraging habitat any time of year.

GENERAL AMM 1

Ensure all operators, employees, and contractors working in areas of known or presumed bat habitat are aware of all FHWA/FRA/FTA (Transportation Agencies) environmental commitments, including all applicable AMMs.

TREE REMOVAL AMM 1

Modify all phases/aspects of the project (e.g., temporary work areas, alignments) to avoid tree removal.

Determination Key Description: FHWA, FRA, FTA Programmatic Consultation For Transportation Projects Affecting NLEB Or Indiana Bat

This key was last updated in IPaC on April 22, 2021. Keys are subject to periodic revision.

This decision key is intended for projects/activities funded or authorized by the Federal Highway Administration (FHWA), Federal Railroad Administration (FRA), and/or Federal Transit Administration (FTA), which may require consultation with the U.S. Fish and Wildlife Service (Service) under Section 7 of the Endangered Species Act (ESA) for the endangered **Indiana bat** (*Myotis sodalis*) and the threatened **Northern long-eared bat** (NLEB) (*Myotis septentrionalis*).

This decision key should <u>only</u> be used to verify project applicability with the Service's <u>February 5, 2018</u>, <u>FHWA</u>, <u>FRA</u>, <u>FTA Programmatic Biological Opinion for Transportation Projects</u>. The programmatic biological opinion covers limited transportation activities that may affect either bat species, and addresses situations that are both likely and not likely to adversely affect either bat species. This decision key will assist in identifying the effect of a specific project/activity and applicability of the programmatic consultation. The programmatic biological opinion is <u>not</u> intended to cover all types of transportation actions. Activities outside the scope of the programmatic biological opinion, or that may affect ESA-listed species other than the Indiana bat or NLEB, or any designated critical habitat, may require additional ESA Section 7 consultation.

APPENDIX D: Bridge/Structure Assessment Form

This form will be completed and submitted to the District Environmental Manager by the Contractor prior to conducting any work below the deck surface either from the underside; from activities above that bore down to the underside; from activities that could impact expansion joints; from deck removal on bridges; or from structure demolition for bridges/structures within 1000 feet of suitable bat habitat.

DOT Project #	Water Body	Date/Time of Inspection	Within 1,000ft of suitable bat habitat (circle
665 180 1032	UNT TO Kipen Creek	10-16-19 10:30pm	one) Yes

Route	County	Federal Structure ID	
5R 135	JACKSON		

If the bridge/structure is 1,000 feet or more from suitable bat habitat (e.g., an urban or agricultural area without suitable foraging habitat or corridors linking the bridge to suitable foraging habitat), check box and STOP HERE. No assessment required.

Please submit to the U.S. Fish and Wildlife Service.

Areas Inspected (Check all that apply)

Bridges	Culverts/Other Structures	Culverts/Other Structures		Summary Info (circle all that apply)		
All vertical crevices sealed at the top and 0.5-1.25" wide & ≥4" deep	Crevices, rough surfaces or imperfections in concrete		Human disturbance or traffic under bridge/in culvert or at the structure	High	Low	None
All crevices >12" deep & not sealed	Spaces between walls, ceiling joists	1	Possible corridors for netting	None/poor	Marginal	Excellent
All guardrails						
All expansion joints						
Spaces between concrete end walls and the bridge deck						

Last Revised May 31, 2017

of one or more indicators is sufficien	t evidence that hats may be using t	
of one or more indicators is sufficien	t evidence that hats may be using t	
	t evidence that bats may be asing t	the structure.
Guano	Staining definitively from bats	
Odor Y/N	Photo documentation Y/N	
Photo documentation Y/N		
£ Signature(s):	1/1/16	
		Odor Y/N Photo documentation Y/N Photo documentation Y/N

DOT Bat Assessment Form Instructions

- 1. Assessments must be completed no more than 2 years prior to conducting any work below the deck surface on all bridges, regardless of whether assessments have been conducted in the past.
- 2. Any bridge/structure suspected of providing habitat for any species of bat will be removed from work schedules until such time that the DOT has coordinated with the USFWS. Additional studies may be undertaken by the DOT to determine what species may be utilizing each structure identified as supporting bats prior to allowing any work to proceed.
- 3. Any questions should be directed to the District Environmental Manager.

APPENDIX D

Section 106 of the NHPA

DES 1801032

1383561Minor Projects PA Project Assessment Form- Category B Projects with Archaeology Work

Date: 9/10/2020

Project Designation Number: 1801032

Route Number: State Road (SR) 135

Project Description: Small Structure Replacement, 0.93 mile north of SR 58

The project is located on SR 135, 0.93 mile north of SR 58 east junction in Jackson County, Indiana. The structure carries SR 135 over an unnamed tributary to (UNT) to Kiper Creek. The southern pipe has a failing joint near the center. Rust and pitting are also present throughout both pipes. The structural evaluation rating from the inspection report is a 4 out of 9.

The proposed project is a small structure replacement. The existing twin corrugated metal pipes will be removed and replaced with a 10-foot span by 4-foot rise reinforced concrete box culvert. The project will not change the horizontal alignment or the roadway cross-section.

Feature crossed (if applicable):		UNT Kiper Creek	
Township:	Pershing Townshi	р	

City/County: Jackson County

Information reviewed (please check all that apply):

General project location map	USGS map	Aerial photograph	✓ Interim Report
☐ Written description of project a	rea 🔽 General pr	oject area photos 🔽 S	Soil survey data
Previously completed historic p	roperty reports	▼ Previously completed	archaeology reports
▼ Bridge Inspection Information			

Other (please specify): SHAARD GIS; SHAARD; online street-view imagery; Indiana Historic Building, Bridges, and Cemeteries Map (IHBBCM); Bridge Inspection Application System (BIAS); Jackson County property records, accessed here: https://jacksonin.wthgis.com/; Project information provided by Corradino, LLC, dated 7/15/2020 and on file at INDOT-CRO;

Moffatt, David

2020 Archaeological Investigation for the Proposed Small Structure Replacement on SR 135 over an Unnamed Tributary to Kiper Creek (Des. No.1801032) 0.93 miles North of SR 58 in Jackson County, Indiana. Prepared for INDOT, Seymour District. INDOT, CRO. Report on file at IDNR, DHPA.

Results of the Records Review for Above-Ground Resources:

With regard to above-ground resources, an INDOT-Cultural Resources Office (CRO) historian who meets the Secretary of the Interior's Professional Qualification Standards as per 36 CFR Part 61, performed a

desktop review of the surrounding area. Based on a review of online street-view imagery and aerial photography, the areas immediately adjacent to the subject structure consist of woods and agricultural fields. Streetview imagery of the proposed project location dates from 2009 and shows an early 20th century house adjacent to the project location. According to Jackson County property records, the house (7000 North Block SR 135) was demolished in 2018 and the land is now vacant. No unusual features were observed that may be impacted by the project.

According to BIAS records, the subject structure (CV 135-036-75.70) is comprised of twin corrugated metal pipes (CMP); the date of construction is not known. Based on an examination of BIAS reports and interior photos, the structure exhibits no wood, stone, or brick structures or parts therein. In addition, there is no evidence to suggest that it possesses historical or engineering significance.

Based on the available information, as summarized above, no above-ground concerns exist as long as the project scope does not change.

Archaeology Report Author/Date:

Moffatt/ September 9, 2002

Summary of Archaeology Investigation Results:

With regard to archaeological resources, an INDOT-CRO archaeologist who meets the Secretary of the Interior's Professional Qualification Standards as per 36 CFR Part 61, completed an investigation of the project area. No previous archaeological investigation or site was recorded within the project area. The archaeological field reconnaissance consisted of shovel test probes at 15 m interval along the undisturbed margins of the area to be impacted. No cultural materials were located and no additional archaeological investigation was recommended.

Does the project appear to fall under the Minor Projects PA?	yes 🖂	no 🗌
TO 1 'C 4 1 1 (1' 11 1'4'	1 1 1 1 1 4 1	

If yes, please specify category and number (applicable conditions are highlighted):

B-9. Installation, replacement, repair, lining, or extension of culverts and other drainage structures under the conditions listed below [BOTH Condition A, which pertains to Archaeological Resources, and Condition B, which pertains to Above-Ground Resources, must be satisfied]:

Condition A (Archaeological Resources)

One of the two conditions listed below must be met (EITHER Condition i or Condition ii must be satisfied):

- i. Work occurs in previously disturbed soils; OR
- ii. Work occurs in undisturbed soils and an archaeological investigation conducted by the applicant and reviewed by INDOT Cultural Resources Office determines that no National Register-listed or potentially National Register-eligible archaeological resources are present within the project area. If the archaeological investigation locates National Register-listed or potentially National Register-eligible archaeological resources, then full Section 106 review will be required. Copies of any archaeological reports prepared for the project will be provided to the DHPA and any archaeological site form information will be entered directly into the SHAARD by the applicant. The archaeological reports will also be available for viewing (by Tribes only) on INSCOPE.

Condition B (Above-Ground Resources)

One of the conditions below must be met (EITHER Condition i or Condition ii must be satisfied):

i. Work does not involve installation of a new culvert and other drainage structure, and there are no impacts to unusual features, including but not limited to historic brick or stone sidewalks,

curbs or curb ramps, stepped or elevated sidewalks and retaining walls, under one of the following conditions (Condition a, Condition b, or Condition c must be satisfied):

- a. The structure exhibits no wood, stone, or brick structures or parts therein; OR
- b. The structure exhibits only modern wood, stone, or brick structures or parts therein; OR
- c. The structure exhibits non-modern wood, stone, or brick structures or parts therein and the following conditions are met (BOTH Condition 1 AND Condition 2 must be met):
 - 1. Work does not occur adjacent to or within a National Register-listed or National Register-eligible district or individual above-ground resource; *AND*
 - 2. The structure lacks sufficient integrity and/or a context that suggests it might have engineering or historical significance. Under this condition, a qualified professional (meeting the Secretary of Interior's Professional Qualification standards [48 Federal Register (FR) 44716]) must prepare an analysis and justification that the structure lacks sufficient integrity and/or a context that suggests it might have engineering or historical significance. This documentation must be reviewed and approved by INDOT Cultural Resources Office.
- ii. Work involves the installation of a new culvert and other drainage structures AND/OR there may be impacts to unusual features, including historic brick or stone sidewalks, curbs or curb ramps, stepped or elevated sidewalks and retaining walls, under the following conditions (BOTH Condition a and Condition b must be satisfied):
 - a. Work does not occur adjacent to or within a National Register-listed or National Registereligible district or individual above-ground resource; *AND*
 - b. The subject structure exhibits one of the characteristics described below (Condition 1, Condition 2 or Condition 3 must be satisfied).
 - 1. The structure exhibits no wood, stone, or brick structures or parts therein; OR
 - 2. The structure exhibits only modern wood, stone, or brick structures or parts therein; OR
 - 3. The structure exhibits non-modern wood, stone, or brick structures or parts therein but lacks sufficient integrity and/or a context that suggests it might have engineering or historical significance. Under this condition, a qualified professional (meeting the Secretary of Interior's Professional Qualification standards [48 Federal Register (FR) 44716]) must prepare an analysis and justification that the structure lacks sufficient integrity and/or a context that suggests it might have engineering or historical significance. This documentation must be reviewed and approved by INDOT Cultural Resources Office.

If no, please explain:

Additional comments: If any archaeological artifacts or human remains are uncovered during construction, demolition, or earthmoving activities, construction in the immediate area of the find will be stopped and the INDOT Cultural Resources Office and the Division of Historic Preservation and Archaeology will be notified immediately.

INDOT Cultural Resources staff reviewer(s): Susan Branigin and David Moffatt

***Be sure to attach this form to the National Environmental Policy Act documentation for this project. Also, the NEPA documentation shall reference and include the description of the specific stipulation in the PA that qualifies the project as exempt from further Section 106 review.



INDIANA DEPARTMENT OF NATURAL RESOURCES DIVISION OF HISTORIC PRESERVATION AND ARCHAEOLOGY

402 West Washington Street, Room W274 Indianapolis, Indiana 46204-2739 Telephone Number: (317) 232-1646 Fax Number: (317) 232-0693 E-mail: dhpa@dnr.IN.gov

Where applicable, the use of this form is recommended but not required by the Division of Historic Preservation and Archaeology.

Author: David Moff	att				
	Date (month, day, ye	<i>ar</i>): September 9, 2020			
Archaeological Investigation for the Proposed Small Structure Replacement on SR 135 over an Unnamed Tributary to Kiper Creek (Des. No.1801032) 0.93 miles North of SR 58 in Jackson County, Indiana.					
	PROJECT	OVERVIEW			
The project is located on SR 135, 0.93 miles north of SR 58 east junction in Jackson County, Indiana. The structure carries SR 135 over UNT to Kiper Creek. The southern pipe has a failing joint near the center. There is also rust and pitting throughout both pipes. The structural evaluation rating from the inspection report is a 4 out of 9. Project Description: The proposed project is a small structure replacement. The existing corrugated metal twin pipes will be removed and replaced with a 10-foot span by 4-foot rise reinforced concrete box culvert. The project will not change the horizontal alignment or the roadway cross-section.					
INDOT Designation	INDOT Designation Number/ Contract Number: 1801032 Project Number:				
DHPA Number: Approved DHPA Plan Number:					
Prepared For: Indiana Department of Transportation, Seymour District					
Contact Person: Ter	rry Summers				
Address: 185 Agric	o Lane				
City: Seymour		State: IN ZIP Code: 47274			
Telephone Number:	(812) 524-3749	Email Address: tsummers@indot.in.gov			
Principal Investigator: David Moffatt					
Signature: Ravid Moffatt					
Company/Institution: Indiana Department of Transportation, Cultural Resources Office					
Address: 100 North	Senate Ave, Room N642				
City: Indianapolis		State: IN ZIP Code: 46204			
Telephone Number:	1-317-233-3703	Email Address: cmoffatt@indot.in.gov			

PROJECT LOCATION

County: Jackson				
USGS 7.5' series Topographic Quadrangle: Kurtz				
Civil Township: Pershing				
Legal Location:				
1/4, SW 1/4, NE 1/4, Section: 1 Township: 6 N Range: 3 E				
1/4, SE 1/4, NE 1/4, Section: 1 Township: 6 N Range: 3 E				
1/4, 1/4, 1/4, Section: Township: Range:				
1/4, 1/4, 1/4, Section: Township: Range:				
Topographic Map Datum: NAD 1983 Grid Alignment: GIS				
Comments:				
Property Owner: INDOT				
PROJECT AREA DETAILS				
Length meters: 175 feet: 574.0 Width meters: 040.0 feet: 131.0 hectares: 00.5 acres: 01.2				
Natural Region: Brown County Hills Section				
Topography: floodplain				
Soil Association: Wellston-Berks-Gilpin (USDA 2002)				
There are three soil series in the project area, though it is almost entirely Steff series (USDA 2020).				
Steff silt loam, 0 to 2 percent slopes, rarely flooded (StAQ) This moderately well drained soil forms in acid fine-silty alluvium on floodplains.				
Soils: Haymond silt loam, 0 to 2 percent slopes, frequently flooded, brief duration (HcgAH) This well drained soil forms in Silty over loamy alluvium on natural levees, floodplains.				
Haubstadt silt loam, 2 to 6 percent slopes, eroded (HccB2) This Moderately well drained soil is formed in silty clay loam on Lake plains.				
Drainage: Lower East Fork White				
Current Land Use: yards and fallow fields				
Comments: The length was measured along the SR 135 centerline. The area above includes the current highway corridor.				
RECORDS REVIEW (check all that apply) Date of Records Check (month, day, year): August 31, 2020				
⊠ SHAARD database				

Site Maps on file at DHPA

Previously Reported Sites within One Mile of the Project (include	There are two sites within one mile of the project area. 12-J-0531 Projectile points and possible hammerstones, collector reported. 12-J-0597 Farmstead					
citations):						
Cultural Resource I institutions	Management reports, other research reports, grant reports on file at DHPA or other					
Studies within One Mile of the Project	ere is one, possibly two archaeological reconnaissances within one mile of the project area. RA examined 2 ac for a small structure replacement on SR 58 over brushy Creek (Dickerson 16). No cultural resources were identified. Site 12J0597 was identified by CRA, but no port was found in SHAARD (IDNR, DHPA 2020).					
List other institutions:						
Cemetery Records						
Results: There are the area.	nree cemeteries within one mile of the project area. None are within 100 feet of the project					
☐ McGregor Industria	al Site records (in applicable counties)					
Results:						
County Interim Rep	port					
Results: There are r 2020).	to above ground resources shown on the IHBBC map near the project area (IDNR, DHPA					
the structu	Atlas of Jackson County shows a house in the vicinity of the project area, most likely one of res west of the highway. Three was an associated orchard that appears to have been in the the highway (Randal, Clellan and Nay 1878).					
The same l	nouse can be seen west of the road in 1900 (American Map and Atlas Company 1900).					
Known Cultural Manifestations and/or Additional Information	Prehistoric cultural manifestations near the project area reflect the general cultural sequence of the state from Paleoindian through Euroamerican contact. In southeastern Indiana Paleoindian sites are more common on the terraces and floodplains of major river valleys, especially in the Ohio River drainage system. The Archaic period is fairly well documented in the region. Important sites range from the Early Archaic McCullough's Run site (12-B-1036) in Bartholomew County (Cochran et al. 1997) to the Riverton component at 12-Ws-225 (Meadows and Bair 2000). The Woodland period is poorly documented in the region. The Prather site (12-Cl-4), in Clark County, is a Mississippian period mound center that shows Cahokian Middle Mississippian influences, possibly via the Angel phase (Munson and McCullough 2004). Specific cultural groups may include Riverton, Adena, Hopewell, Fort Ancient, and Prather complex.					
FIELD INVESTIG	GATION: (check all that apply) Field Investigation Dates (month, day, year): September 1, 2020					
Field Supervisor: Dav	rid Moffatt					
Field Crew: Shaun mi	ller, Patty Jo Korzeniewski					
Surface Visibility: 0-2	0%					
Factors Affecting Visib	pility: grass, weeds, soy beans					

Shovel Test Screened Mesh Size 1/4 in

Visual Walkover Pedestrian Survey

Interval 5 m \square 10 m \square 15 m \boxtimes Other (describe below) Appendix D-7

Number of Shovel Test Units Excavated: 12				
Describe Methods: Two transects of shovel test probes (STP) were excavated, one on either side of the highway. STP were excavated at least 30 in diameter to subsoil. If the STP location was located within a disturbed area, if possible, the interval was altered a few meters to excavate the STP.				
Attach photographs documenting disturbances below				
Describe Disturbances: deep drainages adjacent to the highway, driveways, underground utilities				
Comments: Soil observed in the bank of the deep ditch near the highway had no indication for a buried soil.				
Results				
Archaeological records check has determined that the project area does not have the potential to contain archaeological resources.				
Archaeological records check has determined that the project area has the potential to contain archaeological resources.				
Phase Ia reconnaissance has located no archaeological resources in the project area.				
Phase Ia reconnaissance has identified landforms conducive to buried archaeological deposits.				
Actual Area Surveyed hectares: 00.5 acres: 01.2				
Comments:				
Recommendation				
The archaeological records check has determined that the project area has the potential to contain archaeological resources and a Phase Ia archaeological reconnaissance is recommended.				
The archaeological records check has determined that the project area does not have the potential to contain archaeological resources and no further work is recommended before the project is allowed to proceed.				
The Phase Ia archaeological reconnaissance has located no archaeological sites within the project area and it is recommended that the project be allowed to proceed as planned.				
The Phase Ia archaeological reconnaissance has determined that the project area includes landforms which have the potential to contain buried archaeological deposits. It is recommended that Phase Ic archaeological subsurface reconnaissance be conducted before the project is allowed to proceed.				
The Phase Ia archaeological reconnaissance has determined that the project area is within 100 feet of a cemetery and a Cemetery Development Plan is required per IC-14-21-1-26.5.				
Cemetery Name:				
Other Recommendations/Commitments:				
Pursuant to IC-14-21-1, if any archaeological artifacts or human remains are uncovered during construction, demolition, or earthmoving activities, state law (Indiana Code 14-21-1-27 and 29) requires that the discovery must be reported to the Department of Natural Resources within two (2) business days. In that event, please cal (317) 232-1646.				
Attachments				
Figure showing project location within Indiana.				
☑ USGS topographic map showing the project area (1:24,000 scale).				
Aerial photograph showing the project area, land use and survey methods.				
Photographs of the project area.				
Project plans (if available)				

Other Attachments:		
--------------------	--	--

American Map and Atlas Company

1900 A descriptive atlas of Jackson County. American Map and Atlas Company, Chicago.

Cochran, Donald R., Paige Waldron, Ron Richards, Beth McCord and Debbie Rotman 1997 McCullough's Run: A Bifurcate Tradition Cemetery in Indiana. Archaeological Resources Management Service, Ball State University, Muncie. Report on file at Indiana Department of Natural Resources, Division of Historic Preservation and Archaeology, Indianapolis.

Dickerson, John

2016 Phaser Ia Archaeological Reconnaissance Survey for the Proposed Jackson County Bridge Replacement Project in Freetown Indiana (Des. No. 1400029). Cultural Resource Analysts, In. Submitted to Bram, Longest, and Neff. LLC. Report on file at IDNR, DHPA.

Indiana Department of Natural Resources, Division of historic Preservation and Archaeology (IDNR, DHPA)

2020 Indiana Historic Building, Bridges, and cemeteries Map. https://indnr.maps.arcgis.com/ home/item.html?id=1593429c17c34942a0d1d3fac03c4a80.

Meadows, William C. and Charles E. Bair

2000 An Archaeological Survey of High Probability Water Course Development Areas In the East Fork White River Watershed in South Central Indiana. Report of Investigation 00-07, Glenn A. Black Laboratory of Archaeology, Indiana University, Bloomington.

References Cited:

Munson, Cheryl Ann and Robert G. McCullough

2004 Prather Site (12-Cl-4), Clark County, Indiana: The 2003 Baseline Archaeological Survey. Paper presented at the joint Southeast Archaeological Conference/Midwest Archaeological Conference, October 21, 2004, St. Louis, MO.

Randal, G. A., J. A. Clellan and B. A. Nay

1878 An illustrated historical atlas of Jackson County, Indiana. G.A. Randall, J.A. McClellan & B.A. Nay

Stafford, C. Russell, Ronald L. Richards, and C. Michael Anslinger

2000 The Bluegrass Fauna and Changes in Middle Holocene Hunter-Gatherer Foraging in the Southern Midwest. American Antiquity 65:317-336.

United States Department of Agriculture (USDA)

2002 Indiana State Soil Geographic Database (STATSGO). Electronic document. http://www.in.nrcs.usda.gov/mlra11/indiana statsgo.html. accessed August 31, 2020.

2020 Web Soil Survey. Electronic document accessed 20, 2012. http://websoilsurvey.nrcs. usda.gov/app/WebSoilSurvey.aspx.

Comments:	
-----------	--

Curation

Curation Facility for Project Documentation: INDOT, CRO files

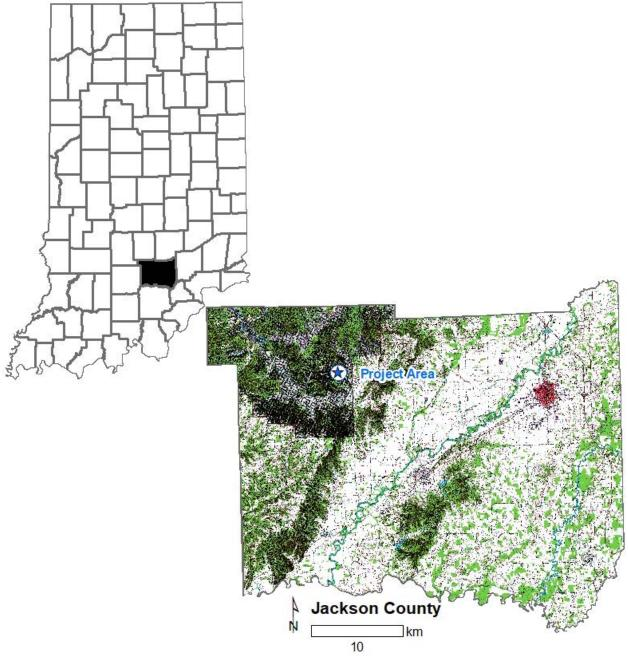


Figure 1. Location of the project area within Indiana and Jackson County.

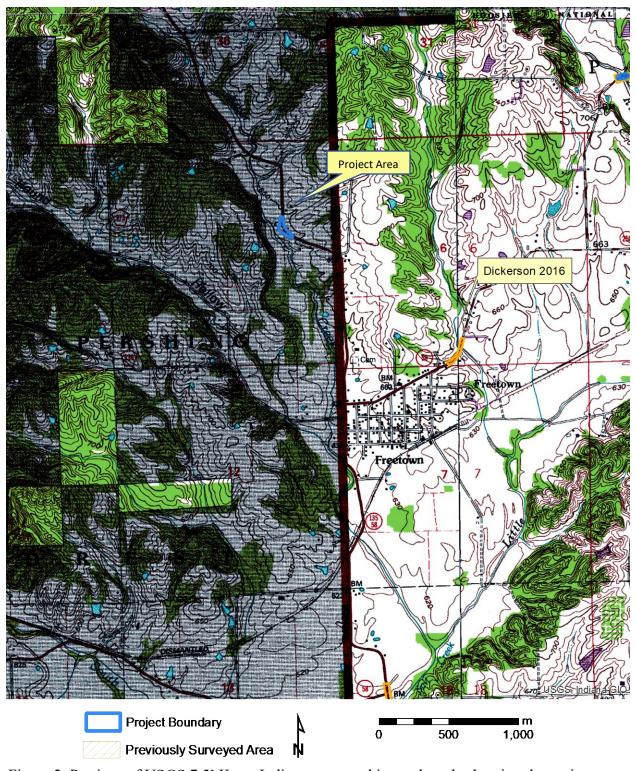


Figure 2. Portions of USGS 7.5' Kurtz Indiana topographic quadrangle showing the project area.




Figure 3. 2011 aerial photograph showing land use in the project area



Figure 4. The southeast quadrant of the project area, standing at the small structure, facing southeast.



Figure 5. The northwest quadrant of the project area, standing at the small structure, facing north.

APPENDIX E

Red Flag and Hazardous Materials

DES 1801032



INDIANA DEPARTMENT OF TRANSPORTATION

100 North Senate Avenue Room N642 Indianapolis, Indiana 46204 PHONE: (317) 232-5113 FAX: (317) 233-4929 Eric Holcomb, Governor Joe McGuinness, Commissioner

Date: August 21, 2020

To: Site Assessment & Management

Environmental Policy Office - Environmental Services Division

Indiana Department of Transportation 100 N Senate Avenue, Room N642

Indianapolis, IN 46204

From: Rachel Pluckebaum

Corradino, LLC

200 South Meridian St. Suite 330

Indianapolis, IN

rpluckebaum@corradino.com

Re: RED FLAG INVESTIGATION

DES # 1801032, State Project Small Structure Replacement

SR 135, 0.93 Mile North of SR 58 East Junction

Jackson County, Indiana

PROJECT DESCRIPTION

Indiana. The existing corrugated metal pipe twin pipes have an overall rating of 4 out of 9. The southern pipe has a failing
joint near the center. There is also rust and pitting throughout both pipes. The outlet end of the pipes is scoured out and
there is water flowing beneath the structures. Due to the severity of the deterioration of the pipes, the proposed scope
for this project is a small structure replacement.
Bridge and/or Culvert Project: Yes ⊠ No □ Structure # CV 135-036-75.70
If this is a bridge project, is the bridge Historical? Yes \square No \square , Select \square Non-Select \square
(Note: If the project involves a <u>historical</u> bridge, please include the bridge information in the Recommendations
Section of the report).
Proposed right of way: Temporary \boxtimes # Acres 0.1 Permanent \boxtimes # Acres 1.15, Not Applicable \square
Type of excavation: Excavation to a depth of approximately 10 feet at the site of the existing structures.
Maintenance of traffic: A full closure with a signed detour will occur and the official route will utilize SR 46, I65, and SR
58.
Work in waterway: Yes $oxtimes$ No $oxtimes$ Below ordinary high water mark: Yes $oxtimes$ No $oxtimes$
State Project: ⊠ LPA: □
Any other factors influencing recommendations: N/A

Brief Description of Project: The project is located on SR 135, 0.93 mile north of SR 58 east junction in Jackson County,

INFRASTRUCTURE TABLE AND SUMMARY

Infrastructure Indicate the number of items of concern found within the 0.5 mile search radius. If there are no items, please indicate N/A:								
Religious Facilities N/A Recreational Facilities N/A								
Airports ¹	N/A	Pipelines	N/A					
Cemeteries N/A Railroads N/A								
Hospitals N/A Trails N/A								
Schools	N/A	Managed Lands	N/A					

¹In order to complete the required airport review, a review of public airports within 3.8 miles (20,000 feet) is required.

Explanation: No infrastructure features are mapped within the 0.5 mile search radius.

WATER RESOURCES TABLE AND SUMMARY

Water Resources Indicate the number of items of concern found within the 0.5 mile search radius. If there are no items, please indicate N/A:								
NWI - Points 1 Canal Routes - Historic N/A								
Karst Springs	N/A	NWI - Wetlands	16					
Canal Structures – Historic N/A Lakes 10								
NPS NRI Listed N/A Floodplain - DFIRM 3								
NWI-Lines	NWI-Lines 4 Cave Entrance Density N/A							
IDEM 303d Listed Streams and Lakes (Impaired) 5 Sinkhole Areas N/A								
Rivers and Streams	7	Sinking-Stream Basins	N/A					

Explanation:

NWI – Points: One (1) NWI – Point is located within the 0.5 mile search radius. The NWI – point is located 0.12 mile southwest of the project area. No impact is expected.

NWI – Lines: Four (4) NWI – lines are located within the 0.5 mile search radius. The nearest NWI – line is located 0.01 mile west of the project area. No impact is expected.

IDEM 303d Listed Streams and Lakes (Impaired): Five (5) IDEM 303 listed streams are located within the 0.5 mile search radius. The nearest impaired stream, Kiper Creek, is located 0.01 mile west of the project area. No impact is expected.

Rivers and Streams: Seven (7) river and stream segments are located within the 0.5 mile search radius. The nearest river, Kiper Creek, is 0.01 mile west of the project area. Due to the proximity of Kiper Creek, it is likely that additional water resources such as unnamed tributaries, regulated drains, wetlands, and roadside ditches are located in the project area. A Waters of the US Report will be prepared and coordination with INDOT Ecology and Waterway Permitting will occur.

NWI – Wetlands: Sixteen (16) NWI – wetlands are located within the 0.5 mile search radius. The nearest wetland is 0.04 mile west of the project area. No impact is expected.

Lakes: Ten (10) lakes are located within the 0.5 mile search radius. The nearest lake is 0.04 mile west of the project area. No impact is expected.

Floodplain – DFIRM: Three (3) floodplain polygons are located within the 0.5 mile search radius. The project area is located partially within one of the floodplain polygons. Coordination with INDOT ESD Ecology and Waterway Permitting will occur.

URBANIZED AREA BOUNDARY SUMMARY

Explanation: The project area is not located within an Urbanized Area Boundary.

MINING AND MINERAL EXPLORATION TABLE AND SUMMARY

Mining/Mineral Exploration								
Indicate the number of items of concern found within the 0.5 mile search radius. If there are no items,								
please indicate N/A:								
Petroleum Wells N/A Mineral Resources N/A								
Mines – Surface	N/A	Mines – Underground	N/A					

Explanation: There are no Mining and Mineral Exploration features located within the 0.5 mile search radius.

HAZARDOUS MATERIAL CONCERNS TABLE AND SUMMARY

Hazardous Material Concerns Indicate the number of items of concern found within the 0.5 mile search radius. If there are no items, please indicate N/A:							
Superfund	N/A	Manufactured Gas Plant Sites	N/A				
RCRA Generator/ TSD	N/A	Open Dump Waste Sites	N/A				
RCRA Corrective Action Sites	N/A	Restricted Waste Sites	N/A				
State Cleanup Sites	1	Waste Transfer Stations	N/A				
Septage Waste Sites	N/A	Tire Waste Sites	N/A				
Underground Storage Tank (UST) Sites	N/A	Confined Feeding Operations (CFO)	N/A				
Voluntary Remediation Program	N/A	Brownfields	N/A				
Construction Demolition Waste	N/A	Institutional Controls	N/A				
Solid Waste Landfill	N/A	NPDES Facilities	N/A				
Infectious/Medical Waste Sites	N/A	NPDES Pipe Locations	N/A				
Leaking Underground Storage (LUST) Sites	N/A	Notice of Contamination Sites	N/A				

Explanation:

State Cleanup Sites: One (1) state cleanup site is located within the 0.5 mile search radius. The state cleanup site is 0.08 mile southeast of the project area. Although the map shows a state cleanup site within the 0.5 mile search radius, it is mapped incorrectly and is outside of the 0.5 mile buffer. No impact is expected.

ECOLOGICAL INFORMATION SUMMARY

The Jackson County listing of the Indiana Natural Heritage Data Center information on endangered, threatened, or rare (ETR) species and high quality natural communities is attached with ETR species highlighted. A preliminary review of the Indiana Natural Heritage Database by INDOT Environmental Services did not indicate the presence of ETR species within the 0.5 mile search radius.

A review of the USFWS database did not indicate the presence of endangered bat species in or within 0.5 mile of the project area. The project area is located in a wooded area with farmland. The April 16, 2020, inspection report for Culvert CV 135-036-75.70 states that no evidence of bats was seen or heard in the culvert. The range-wide programmatic consultation for the Indiana Bat and Northern Long-eared Bat will be completed according to the most recent "Using the USFWS's IPaC System for Listed Bat Consultation for INDOT Projects".

RECOMMENDATIONS SECTION

Include recommendations from each section. If there are no recommendations, please indicate N/A:

INFRASTRUCTURE: N/A

WATER RESOURCES: The presence of the following water resources will require the preparation of a Waters of the US Report and coordination with INDOT ESD Ecology and Waterway Permitting.

Kiper Creek is unmapped and located within the project area.

One (1) floodplain polygon is located partially within the project area. (Coordination only)

URBANIZED AREA BOUNDARY: N/A

MINING/MINERAL EXPLORATION: N/A

HAZARDOUS MATERIAL CONCERNS: N/A

ECOLOGICAL INFORMATION: Coordination with USFWS and IDNR will occur. The range-wide programmatic consultation for the Indiana Bat and Northern Long-eared Bat will be completed according to the most recent "Using the USFWS's

IPaC System for Listed Bat Consultation for INDOT Projects "Digitally signed by Nicole Fohey-Breting Date: 2020.08.21

INDOT Environmental Services concurrence:

Breting

Date: 2020.08.21
11:27:47 -04'00'
(Signature)

Prepared by: Rachel Pluckebaum Environmental Specialist Corradino, LLC

Graphics:

A map for each report section with a 0.5 mile search radius buffer around all project area(s) showing all items identified as possible items of concern is attached. If there is not a section map included, please change the YES to N/A:

SITE LOCATION: YES

INFRASTRUCTURE: N/A

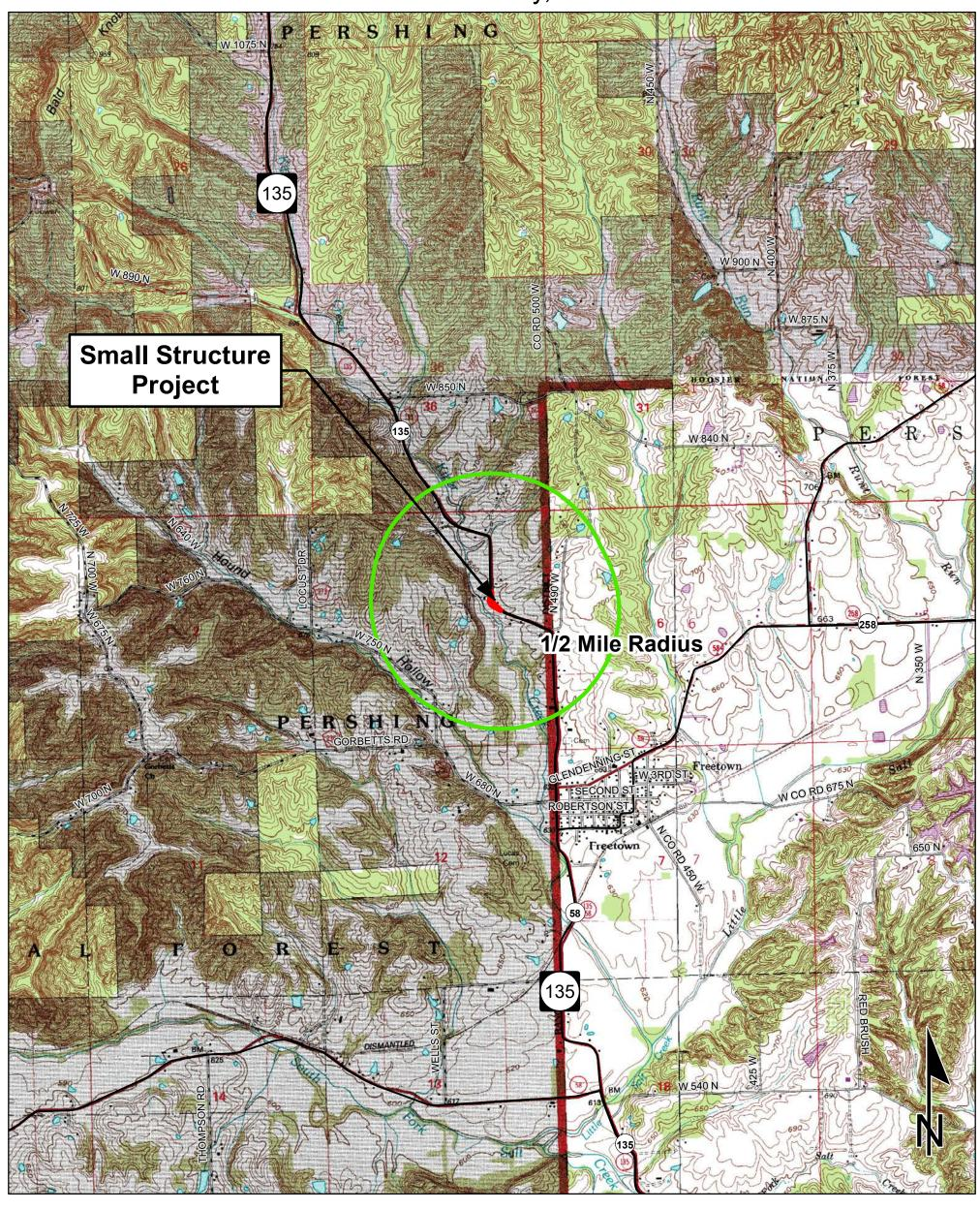
WATER RESOURCES: YES

URBANIZED AREA BOUNDARY: N/A

MINING/MINERAL EXPLORATION: N/A

HAZARDOUS MATERIAL CONCERNS: YES

Red Flag Investigation - Site Location SR 135, 0.93 Miles North of SR 58 East Junction Des. No. 1801032, Small Structure Project Jackson County, Indiana



Sources: 0.5 0.25 0 0.5 Miles

<u>Data</u> - Obtained from the State of Indiana Geographical Information Office Library

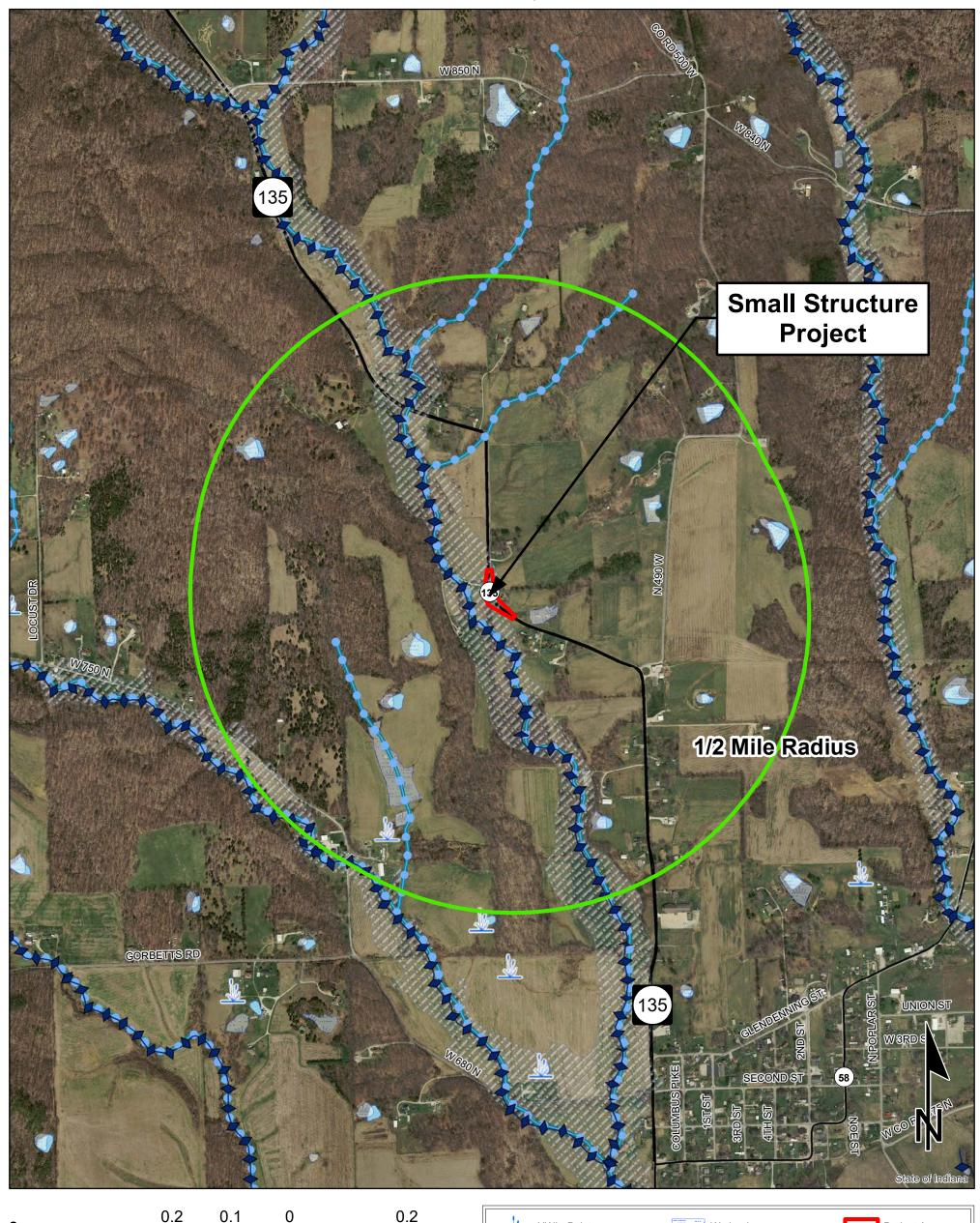
<u>Orthophotography</u> - Obtained from Indiana Map Framework Data (www.indianamap.org)

Map Projection: UTM Zone 16 N Map Datum: NAD83

This map is intended to serve as an aid in graphic representation only. This information is not warranted for accuracy or other purposes.

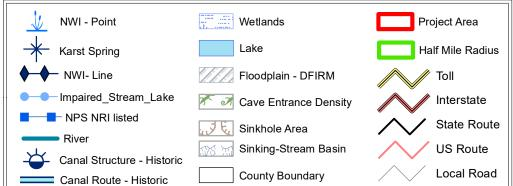
KURTZ QUADRANGLE INDIANA 7.5 MINUTE SERIES (TOPOGRAPHIC)

Red Flag Investigation - Water Resources SR 135, 0.93 Miles North of SR 58 East Junction Des. No. 1801032, Small Structure Project Jackson County, Indiana



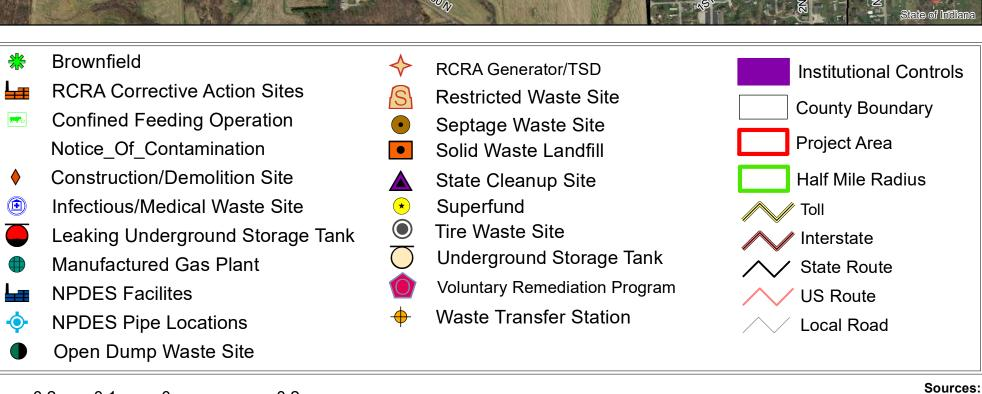
0.1 Sources: ■ Miles Non Orthophotography <u>Data</u> - Obtained from the State of Indiana Geographical Information Office Library Orthophotography - Obtained from Indiana Map Framework Data (www.indianamap.org) Map Projection: UTM Zone 16 N Map Datum: NAD83 This map is intended to serve as an aid in graphic

representation only. This information is not warranted for accuracy or other purposes.



Red Flag Investigation - Hazardous Material Concerns SR 135, 0.93 Miles North of SR 58 East Junction Des. No. 1801032, Small Structure Project Jackson County, Indiana





0.2 0.1 0 0.2 Miles

Non Orthophotography

<u>Data</u> - Obtained from the State of Indiana Geographical
Information Office Library

Page 1 of 3 03/09/2020

Indiana County Endangered, Threatened and Rare Species List County: Jackson



Species Name	ame Common Name			GRANK	SRANK
Mollusk: Bivalvia (Mussels)					
Cyprogenia stegaria	Eastern Fanshell Pearlymussel	LE	SE	G1Q	S1
Epioblasma torulosa	Tubercled Blossom	LE	SX	GX	SX
ampsilis fasciola	Wavyrayed Lampmussel		SSC	G5	S3
Obovaria subrotunda	Round Hickorynut	C	SE	G4	<u>S1</u>
Pleurobema clava	Clubshell	LE	SE	G1G2	S1
leurobema cordatum	Ohio Pigtoe		SSC	G4	S2
Pleurobema plenum	Rough Pigtoe	LE	SE	G1	S1
leurobema rubrum	Pyramid Pigtoe		SX	G2G3	SX
tychobranchus fasciolaris	Kidneyshell		SSC	G4G5	S2
heliderma cylindrica	Rabbitsfoot	LT	SE	G3G4	S1
'illosa lienosa	Little Spectaclecase		SSC	G5	S3
nsect: Lepidoptera (Butterflies & Moths) <u>Pieris virginiensis</u>	West Virginia white		ST	G3?	S 3
nsect: Odonata (Dragonflies & Damselflies)					
Epitheca canis	Beaverpond Baskettail		SE	G5	S1
hionaeschna mutata	Spatterdock Darner		ST	G4	S2S3
S ish Notropis ariommus	Popeye Shiner			G3	SX
Amphibian					
cris blanchardi	Blanchard's Cricket Frog		SSC	G5	S4
Iemidactylium scutatum	Four-toed Salamander		SSC	G5	S2
Reptile					
Clonophis kirtlandii	Kirtland's Snake		SE	G2	S2
Crotalus horridus	Timber Rattlesnake		SE	G4	S2
inosternon subrubrum subrubrum	Eastern Mud Turtle		SE	G5T5	S2
lacrochelys temminckii	Alligator Snapping Turtle	C	SE	G3G4	SH
erodia erythrogaster neglecta	Copperbelly Water Snake	PS:LT	SE	G5T3	S2
Opheodrys aestivus	Rough Green Snake		SSC	G5	S3
errapene carolina carolina	Eastern Box Turtle		SSC	G5T5	S3
ird			~~~	0.5	COD
ccipiter striatus	Sharp-shinned Hawk		SSC	G5	S2B
imophila aestivalis	Bachman's Sparrow			G3	SXB
mmodramus henslowii	Henslow's Sparrow		SE	G4	S3B
rdea alba	Great Egret		SSC	G5	S1B
artramia longicauda	Upland Sandpiper		SE	G5	S3B
uteo platypterus	Broad-winged Hawk		SSC	G5	S3B
Certhia americana	Brown Creeper			G5	S2B
Cistothorus palustris	Marsh Wren		SE	G5	S3B

Indiana Natural Heritage Data Center Division of Nature Preserves

Indiana Department of Natural Resources

This data is not the result of comprehensive county

This data is not the result of comprehensive county surveys.

Fed:

State:

LE = Endangered; LT = Threatened; C = candidate; PDL = proposed for delisting

SE = state endangered; ST = state threatened; SR = state rare; SSC = state species of special concern;

SX = state extirpated; SG = state significant; WL = watch list

GRANK: Global Heritage Rank: G1 = critically imperiled globally; G2 = imperiled globally; G3 = rare or uncommon globally; G4 = widespread and abundant globally but with long-term concerns; G5 = widespread and abundant globally; G? = unranked; GX = extinct; Q = uncertain rank; T = taxonomic subunit rank

SRANK: State Heritage Rank: S1 = critically imperiled in state; S2 = imperiled in state; S3 = rare or uncommon in state; G4 = widespread and abundant in state but with long-term concern; SG = state significant; SH = historical in state; SX = state extirpated; B = breeding status; S? = unranked; SNR = unranked; SNA = nonbreeding status unranked

Appendix E-10

Indiana County Endangered, Threatened and Rare Species List County: Jackson



Species Name		Common Name	FED	STATE	GRANK	SRANK
Cistothorus platensis		Sedge Wren		SE	G5	S3B
Haliaeetus leucocephalus		Bald Eagle		SSC	G5	S2
Helmitheros vermivorus		Worm-eating Warbler		SSC	G5	S3B
Ixobrychus exilis		Least Bittern		SE	G4G5	S3B
Lanius ludovicianus		Loggerhead Shrike		SE	G4	S3B
Mniotilta varia		Black-and-white Warbler		SSC	G5	S1S2B
Nyctanassa violacea		Yellow-crowned Night-heron		SE	G5	S2B
Pandion haliaetus		Osprey		SSC	G5	S1B
Rallus elegans		King Rail		SE	G4	S1B
Setophaga cerulea		Cerulean Warbler		SE	G4	S3B
Setophaga citrina		Hooded Warbler		SSC	G5	S3B
Tyto alba		Barn Owl		SE	G5	S2
Mammal						
Myotis sodalis		Indiana Bat	LE	SE	G2	S1
Nycticeius humeralis		Evening Bat		SE	G5	S1
Sorex hoyi		Pygmy Shrew		SSC	G5	S2
Taxidea taxus		American Badger		SSC	G5	S2
Vascular Plant						
Acalypha deamii		Deam's two-seeded mercury		WL	G4?	S3
arex atlantica ssp. atlantica		Atlantic sedge		SE	G5T5	S1
arex seorsa		weak stellate sedge		ST	G5	S3
arex straminea		straw sedge		ST	G5	S2
Chelone obliqua var. speciosa		rose turtlehead		WL	G4T3	S3
Cyperus acuminatus		short-point flatsedge		WL	G5	S3
Dichanthelium bicknellii		panic-grass		SE	G4?Q	S1
Hydrastis canadensis		golden seal		WL	G3G4	S3
Juglans cinerea		butternut		ST	G3	S2
Magnolia acuminata		cucumber magnolia		SE	G5	S1
Mikania scandens		climbing hempweed		SE	G5	S1
Najas gracillima		thread-like naiad		ST	G5?	S3
Panax quinquefolius		American ginseng		WL	G3G4	S3
Platanthera flava var. flava		southern rein orchid		SE	G4?T4?Q	S1
Poa paludigena		bog bluegrass		ST	G3G4	S3
Rubus odoratus		purple flowering raspberry		ST	G5	S2
Tsuga canadensis		eastern hemlock		WL	G5	S3
High Quality Natural Community Barrens - bedrock siltstone		Siltstone Glade		SG	G2	S2
Forest - floodplain mesic				SG	G2 G3?	S1
Forest - floodplain mesic Forest - floodplain wet		•	Mesic Floodplain Forest		G3?	S3
Forest - floodplain wet-mesic		Wet Floodplain Forest		SG SG	G3?	S3
Indiana Natural Heritage Data Center	Fed:	Wet-mesic Floodplain Forest LE = Endangered; LT = Threatened; C = car		proposed for	delisting	
Division of Nature Preserves Indiana Department of Natural Resources This data is not the result of comprehensive county	State: GRANK:	SE = state endangered; ST = state threatened SX = state extirpated; SG = state significant Global Heritage Rank: G1 = critically imper	WL = watch 1	ist		

This data is not the result of comprehensive county surveys.

 $GRANK: \ \ Global\ Heritage\ Rank:\ G1=critically\ imperiled\ globally;\ G2=imperiled\ globally;\ G3=rare\ or\ uncommon$ globally; G4 = widespread and abundant globally but with long-term concerns; G5 = widespread and abundant globally; G? = unranked; GX = extinct; Q = uncertain rank; T = taxonomic subunit rank

SRANK: State Heritage Rank: S1 = critically imperiled in state; S2 = imperiled in state; S3 = rare or uncommon in state; G4 = widespread and abundant in state but with long-term concern; SG = state significant; SH = historical in state; SX = state extirpated; B = breeding status; S? = unranked; SNR = unranked; SNA = nonbreeding status unranked Appendix E-11

Page 3 of 3 03/09/2020

Indiana County Endangered, Threatened and Rare Species List County: Jackson



Species Name	Common Name	FED STAT		GRANK	SRANK
Forest - upland dry-mesic Highland Rim	Highland Rim Dry-mesic Upland Forest		SG	GNR	S3
Forest - upland mesic Bluegrass	Bluegrass Mesic Upland Forest		SG	GNR	S3
Forest - upland mesic Highland Rim	Highland Rim Mesic Upland Forest		SG	GNR	S3
Wetland - seep acid	Acid Seep		SG	GU	S1
Other Significant Feature Geomorphic - Nonglacial Erosional Feature - Water Fall and Cascade	Water Fall and Cascade			GNR	SNR

Indiana Natural Heritage Data Center Division of Nature Preserves

Indiana Department of Natural Resources

This data is not the result of comprehensive county surveys.

State:

Fed: LE = Endangered; LT = Threatened; C = candidate; PDL = proposed for delisting

SE = state endangered; ST = state threatened; SR = state rare; SSC = state species of special concern;

SX = state extirpated; SG = state significant; WL = watch list

GRANK: Global Heritage Rank: G1 = critically imperiled globally; G2 = imperiled globally; G3 = rare or uncommon globally; G4 = widespread and abundant globally but with long-term concerns; G5 = widespread and abundant

globally; G? = unranked; GX = extinct; Q = uncertain rank; T = taxonomic subunit rank

SRANK: State Heritage Rank: S1 = critically imperiled in state; S2 = imperiled in state; S3 = rare or uncommon in state; G4 = widespread and abundant in state but with long-term concern; SG = state significant; SH = historical in state; SX = state extirpated; B = breeding status; S? = unranked; SNR = unranked; SNA = nonbreeding status unranked

Appendix E-12

APPENDIX F

Water Resources

DES 1801032

LiKang 9/29/2020

Waters of the U.S. Determination

SR 135 in Jackson County, Indiana
Small Structure Replacement, 1.05 miles north of SR 58
Designation Number 1801032
Asset Name: CV 135-36-75.70

Prepared by:

Kirk Roth <u>kroth@corradino.com</u> 317-488-2363 Corradino, LLC

September 15, 2020

1. Project Information

Dates of Field Reconnaissance:

Field work for this report was conducted on October 16, 2019 by Corradino, LLC.

Project Location:

Kurtz Quadrangle Section 1, Township 6 North, Range 3 East Jackson County, Indiana Coordinates: 38.986056 -86.139361

Project Description:

This project is located on SR 135, 1.05 mile north of SR 58, at structure CV 135-036-75.70. SR 135 crosses an unnamed tributary (UNT) to Kiper Creek in the project area, which is surrounded by rural farmland. The project will be a small structure replacement with a four-sided box culvert. To complete this work, the existing structure will need to be removed. To complete the replacement with a concrete box, approximately 65 feet of pavement will be removed and replaced over the proposed structure. The structure will extend outside the obstruction free zone eliminating the need for a guardrail. The roadway shoulders will be 2-feet paved and 3-feet usable within the project limits. Side slopes will match the existing 2:1 maximum slope outside of the obstruction free zone. Approximately 125 feet of UNT to Kiper Creek on the east side of the road will need to be relocated. Scour protection (revetment riprap on geotextiles) will be placed at the inlet and outlet of the structure, per the INDOT Standard Drawings. Guardrail will not be provided as it will be more of a hazard than the protection will provide. In addition, guardrail would limit sight lines on the horizontal curve.

Due to its current deteriorating condition, the small structure will be replaced by a structurally sound and hydraulically sufficient crossing. The water that passes through the structure will be maintained during the construction, with appropriate erosion and sediment control techniques, to ensure that sediment does not enter the waterway and flow into waters outside the project limits.

2. Desktop Reconnaissance

Soils

According to the Soil Survey Geographic (SSURGO) Database for Jackson County, Indiana, the project area does contain soil areas with nationally listed hydric soils. The soils within the project area are Haubstadt Silt Loam (HccB2), Haymond Silt Loam (HcgAH), and Steff Silt Loam (StaAQ). Steff Silt Loam is the predominant soil in the project area and it is 2% hydric. Haubstadt Silt Loam and Haymond Silt Loam are both are 0% hydric. Haubstadt is located in the southeast corner of the investigative area and Haymond is at the west edge.



National Wetland Inventory Information

Wetland/Water Feature Name	Location
UNT to Kiper Creek (Not Wetland)	Project area
PUBGh	0.03 mile east
PUBGh	0.13 mile west

12-digit Hydrologic Unit - 051202080401

Attached Documents:

- Project Location
- Topographic Map
- Aerial Photo
- Water Resources
- FEMA/FIRM Map
- NWI Features
- Soil Map
- Photo Key and Photo Log
- Preliminary Jurisdictional Determination

3. Field Reconnaissance

Site reconnaissance was conducted on October 16, 2019 by Corradino, LLC.

Stream Analysis

The project structure is associated with the ephemeral UNT to Kiper Creek, which eventually encounters the East Fork of the White River. Within the project area, UNT to Kiper Creek drains the surrounding roadside, agricultural and residential area. During the site inspection, no water was present. An Ordinary High Water Mark (OHWM) was measured to be 7.0 feet wide and 0.5 deep at a location 20 feet downstream of the structure. The area upstream of the structure is a concrete ditch, obscuring the OHWM. Stream quality is considered poor due to the highly modified nature of the ditch and lack of cover or other qualities pertaining to aquatic habitat. INDOT acknowledges that the stream would likely not meet the definition of a Waters of the US. However, INDOT is requesting that the USACE take jurisdiction of the stream. UNT to Kiper Creek is not identified as a blue line stream and therefore its drainage area cannot be mapped using the StreamStats website. According to the INDOT Hydraulic Review dated October 19, 2018, the drainage area of UNT to Kiper Ditch at the project area is 0.169 square mile. There are 394 linear feet of UNT to Kiper Ditch in the investigative area.

An ephemeral tributary encounters UNT to Kiper Creek southwest of the structure. For the purposes of this report, this tributary is referred to as UNT1. UNT1 exhibited bed and bank structure and an OHWM



1.5 foot wide and 0.25 foot deep. This condition continued to the north until UNT1 encountered a driveway with a culvert, and north of this culvert the drainage expressed conditions more similar to a roadside ditch (See RSD1 below). UNT1 drains the roadside and an agricultural field. Stream quality is considered poor due to small size, modified nature, and lack of high quality aquatic habitat features INDOT acknowledges that the stream would likely not meet the definition of a Waters of the US. However, INDOT is requesting that the USACE take jurisdiction of the stream. UNT1 is not identified as a blue line stream and therefore its drainage area cannot be mapped using the StreamStats website. The drainage area of UNT1 is included in the 0.169 square mile drainage area of UNT to Kiper Ditch. There are 100 linear feet of UNT1 within the investigative area.

UNT to Kiper Creek encounters Kiper Creek. Kiper Creek then encounters Little Salt Creek. Little Salt creek encounters Salt Creek. Then, Salt Creek encounters Monroe Lake. Salt Creek exits Monroe Lake and eventually encounters the East Fork of the White River.

Table 1 – Stream Summary, SR 135, Jackson County, Indiana, Designation Number 1801032

Stream Name	Photos	Lat/Long	OHW Width (feet)	OHW Depth (feet)	USGS Blue- line?	Riffles? Pools?	Substrate	Quality	Likely Water of U.S.?
UNT to Kiper Creek	1-15	38.986056 -86.139361	7.0	0.50	No (Ephemeral)	No	Silt, Sand, Pebbles, Cobbles	Poor	Yes
UNT1	17-22	38.986107 -86.139508	1.5	0.25	No (Ephemeral)	No	Silt, Sand, Pebbles, Cobbles	Poor	Yes

Wetland Analysis

The area within the site boundaries was investigated for potential wetland characteristics. All areas with wetland hydrology characteristics were confined to the areas within the OHWM of UNT to Kiper Creek and UNT1. No areas of dominant hydrophytic vegetation were found.

No areas within the investigative areas were found to meet wetland criteria.

Roadside Ditch Analysis

A roadside ditch occurs in the northwest quadrant of the project area and is referred to as RSD1 in this document. RSD1 does not exhibit an OHWM. RSD1 encounters UNT1 at a driveway culvert and drains into UNT1. RSD1 is dominated by facultative upland plants such as *Schedonorus arundinacea* and *Setaria faberi*. The vegetation present does not support wetland status.

A roadside ditch encounters UNT to Kiper Creek in the southeast quadrant of the project area just east of the structure. This ditch is referred to as RSD2 in this document. RSD2 does not exhibit an OHWM. RSD2 is mostly lined with rock and broken concrete, but dominant plants growing sporadically are facultative upland plants such as *Schedonorus arundinacea* and *Trifolium alba*. The vegetation present does not support wetland status. RSD2 drains the roadside and nearby residential area.

Due to the lack of an OHWM, RSD1 and RSD2 do not exhibit characteristics of a tributary. Because RSD1 and RSD2 are not wetlands or tributaries, they are not likely Waters of the U.S.



4. Summary and Conclusions

INDOT acknowledges that UNT to Kiper Creek and UNT1 would likely not meet the definition of a Waters of the US. However, INDOT is requesting that the USACE take jurisdiction of both streams.

RSD1 and RSD2 are non-jurisdictional features within the study area.

There were no areas with wetland characteristics within the study area.

No bat or bird use of the bridge was detected during the October 9, 2019 survey.

Every effort should be taken to avoid and minimize impacts to the waterway. If impacts are necessary, then mitigation may be required. The INDOT Environmental Services Division should be contacted immediately if impacts will occur. The final determination of jurisdictional waters is ultimately made by the U.S. Army Corps of Engineers. This report is our best judgment based on the guidelines set forth by the Corps.

Acknowledgement:

This waters determination has been prepared based on the best available information, interpreted in the light of the investigator's training, experience and professional judgement in conformance with the 1987 Corps of Engineers Wetlands Delineation Manual, the appropriate regional supplement, the USACE Jurisdictional Determination Form Instructional Guidebook, and other appropriate agency guidelines.

Kirk Roth

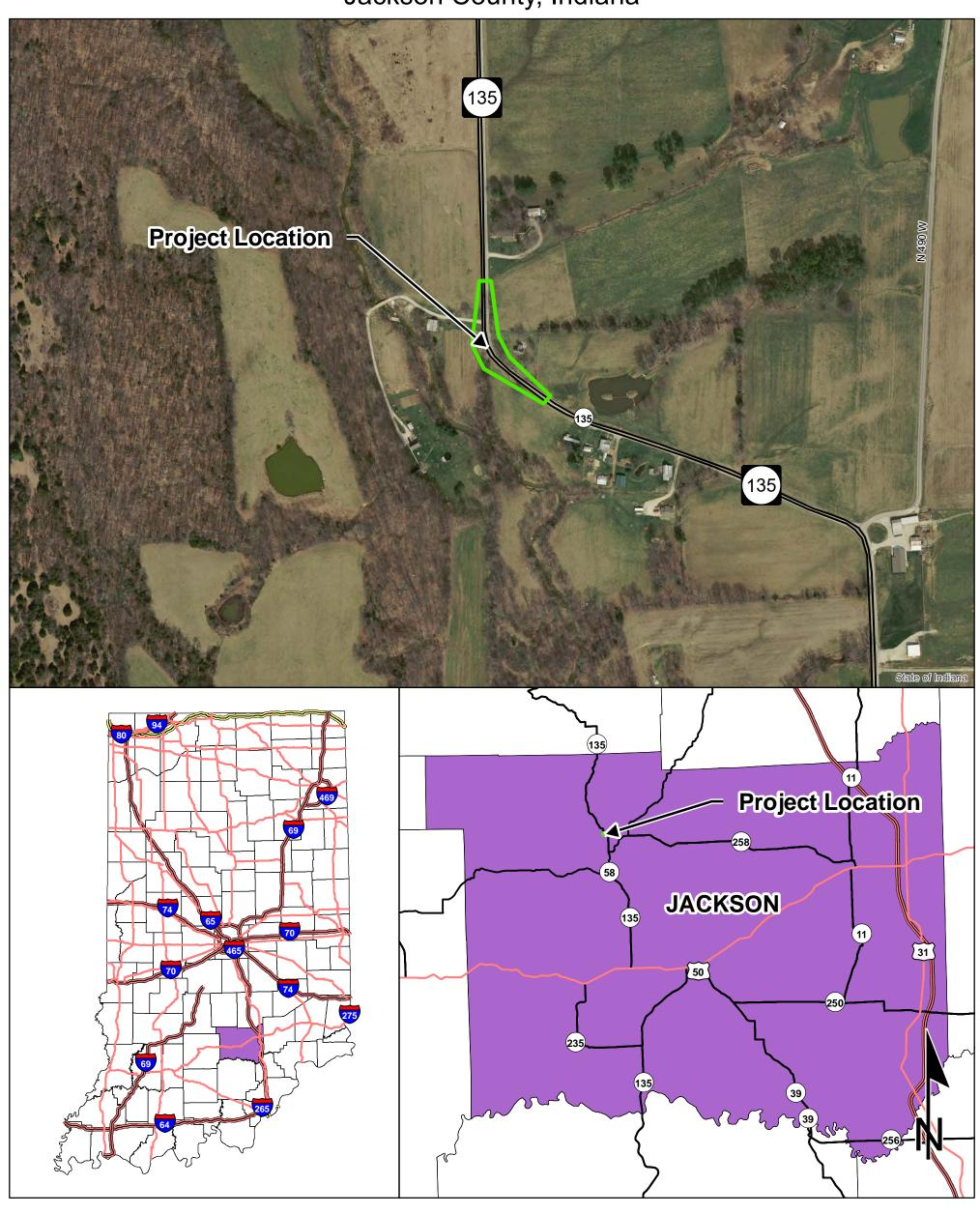
Environmental Scientist

Corradino, LLC

September 15, 2020



Project Location Des. No. 1801032, Small Structure Project SR 135, 1.05 Miles North of SR 58 East Junction Jackson County, Indiana



Sources: 0.08 0.04 0 0.08

Non Orthophotography

Data - Obtained from the State of Indiana Geographical
Information Office Library

Orthophotography - Obtained from Indiana Map Framework Data

(www.indianamap.org)

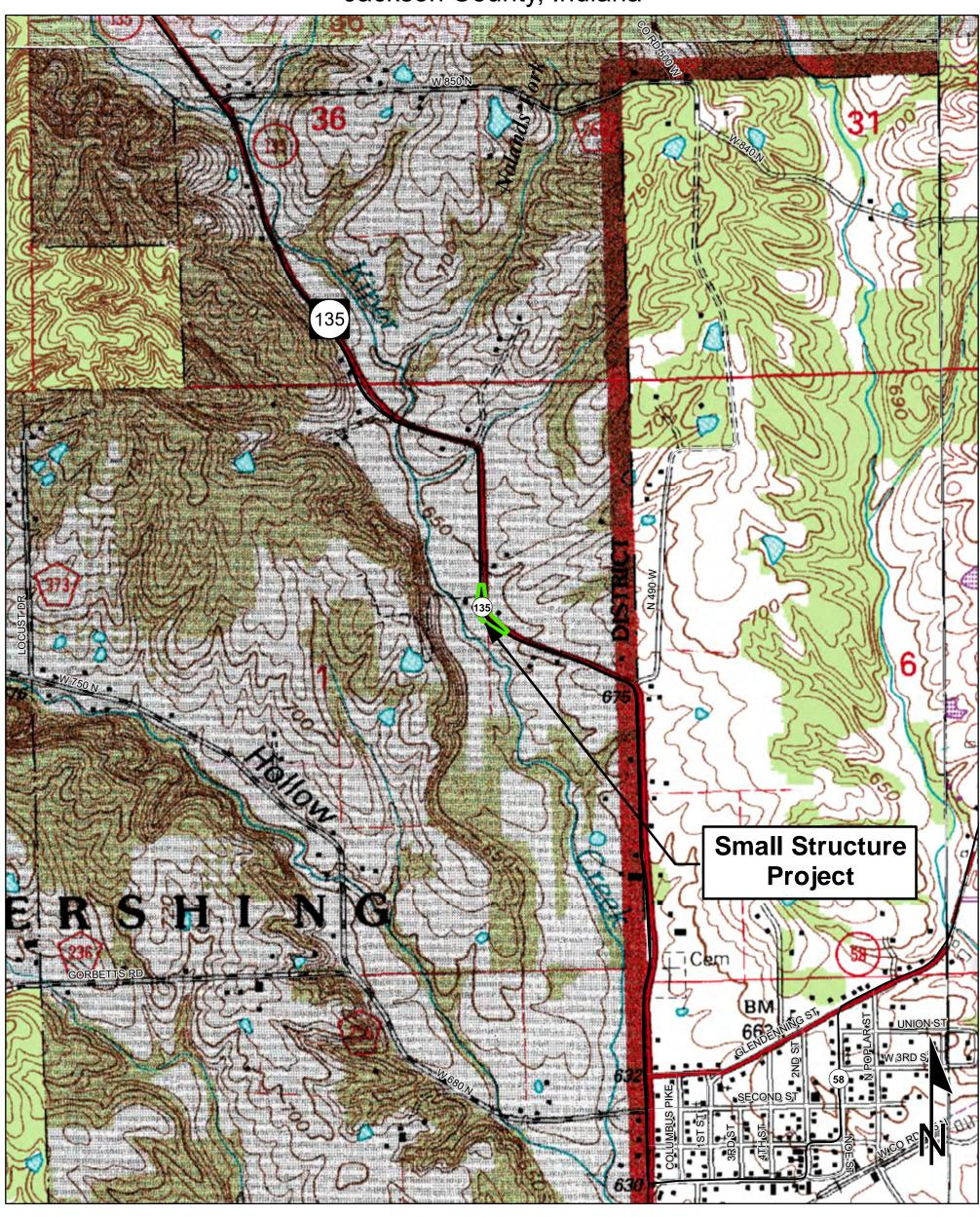
Map Projection: UTM Zone 16 N Map Datum: NAD83

This map is intended to serve as an aid in graphic representation only. This information is not warranted for accuracy or other purposes.

INDIANA STATEWIDE GIS DATA

Appendix F-7

USGS Topographic Map Des. No. 1801032, Small Structure Project SR 135, 1.05 Miles North of SR 58 East Junction Jackson County, Indiana



Sources: 1,200 600 0 1,200 Feet

<u>Data</u> - Obtained from the State of Indiana Geographical Information Office Library

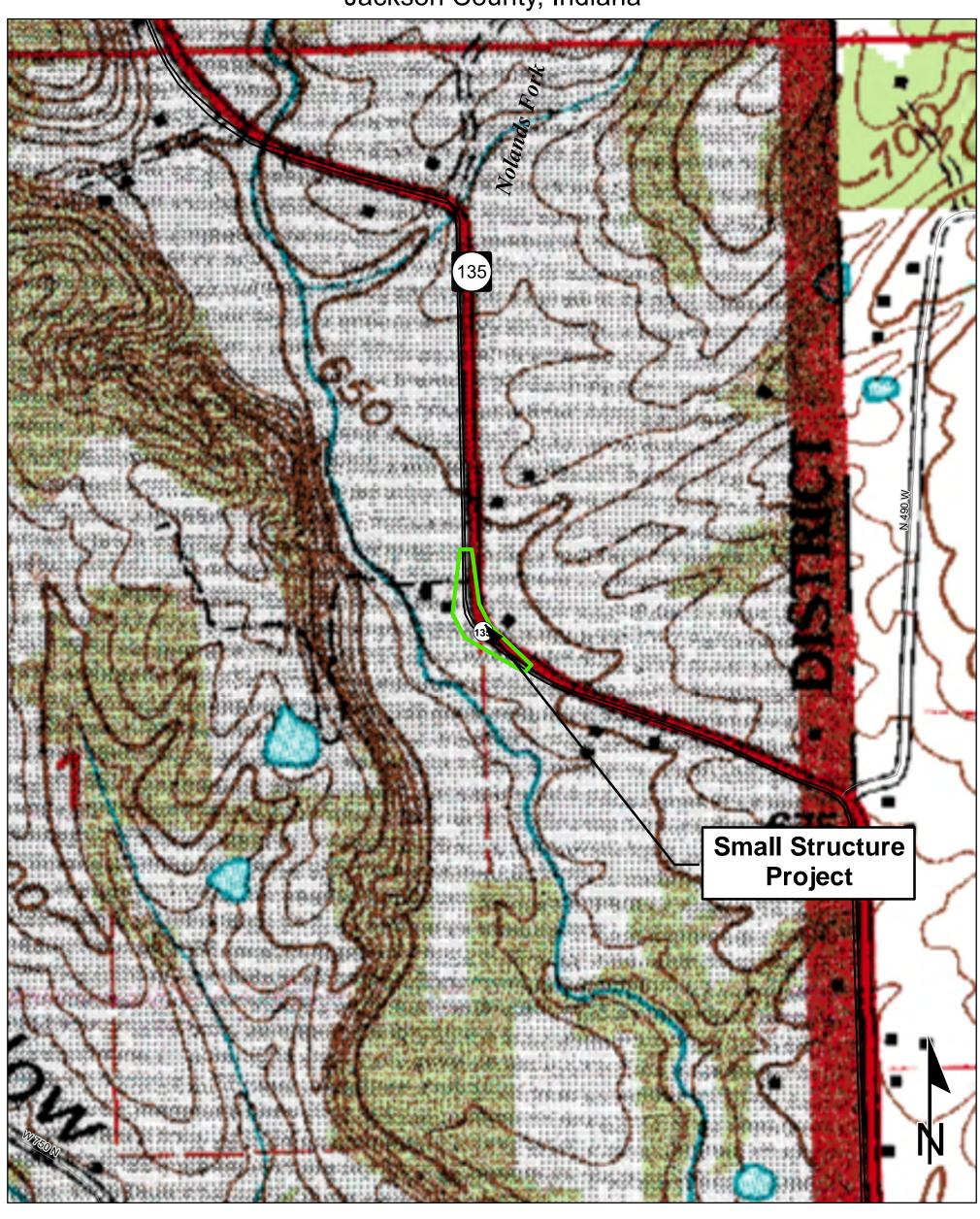
<u>Orthophotography</u> - Obtained from Indiana Map Framework Data (www.indianamap.org)

Map Projection: UTM Zone 16 N Map Datum: NAD83

This map is intended to serve as an aid in graphic representation only. This information is not warranted for accuracy or other purposes.

KURTZ QUADRANGLE INDIANA 7.5 MINUTE SERIES (TOPOGRAPHIC)

USGS Topographic Map Des. No. 1801032, Small Structure Project SR 135, 1.05 Miles North of SR 58 East Junction Jackson County, Indiana



Sources: 500 250 0 500 Feet

<u>Data</u> - Obtained from the State of Indiana Geographical Information Office Library

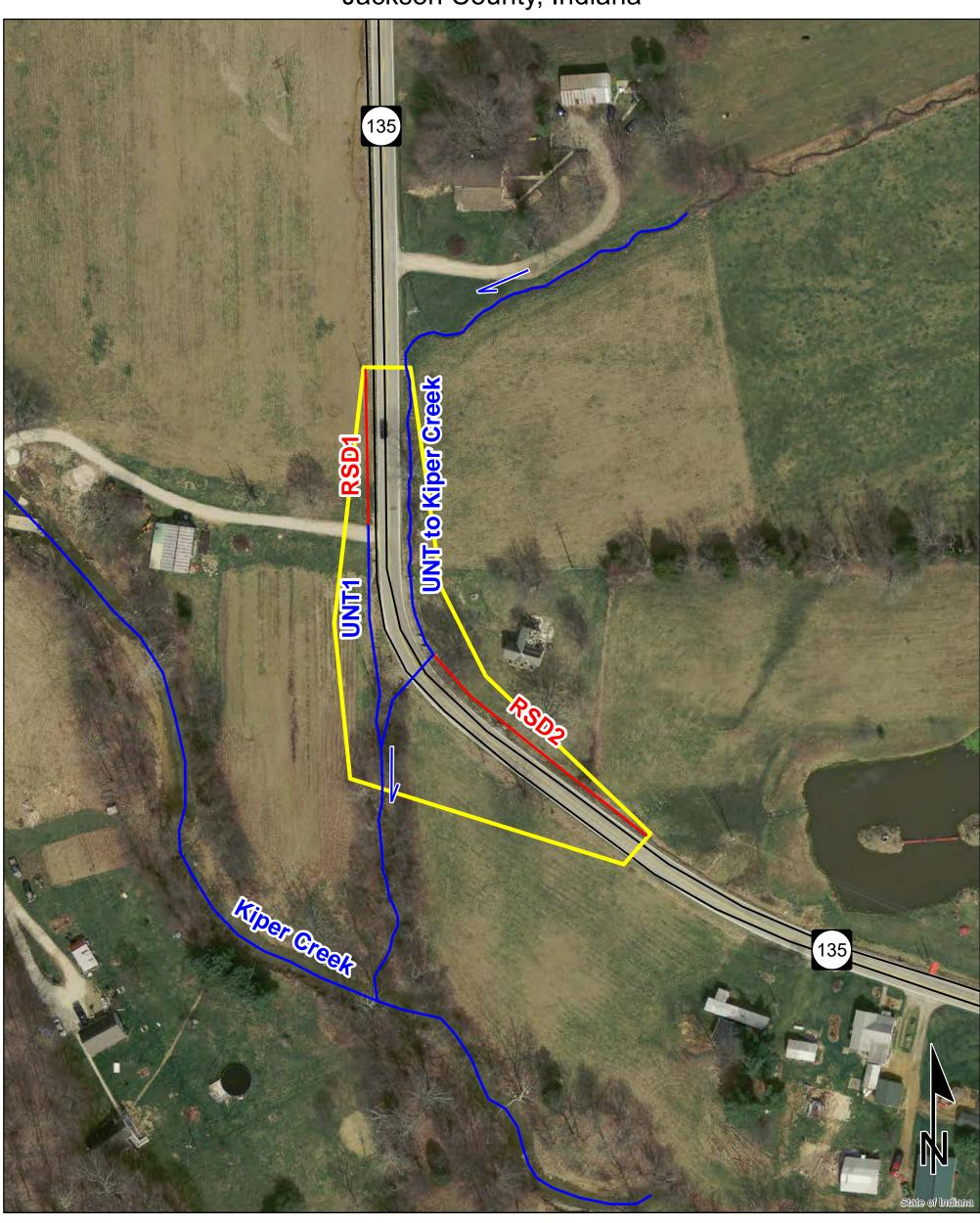
<u>Orthophotography</u> - Obtained from Indiana Map Framework Data (www.indianamap.org)

Map Projection: UTM Zone 16 N Map Datum: NAD83

This map is intended to serve as an aid in graphic representation only. This information is not warranted for accuracy or other purposes.

KURTZ QUADRANGLE INDIANA 7.5 MINUTE SERIES (TOPOGRAPHIC)

Aerial Map Des. No. 1801032, Small Structure Project SR 135, 1.05 Miles North of SR 58 East Junction Jackson County, Indiana



Sources:
Non Orthophotography
Data - Obtained from the State of Indiana Geographical
Information Office Library

<u>Orthophotography</u> - Obtained from Indiana Map Framework Data (www.indianamap.org)

Map Projection: UTM Zone 16 N Map Datum: NAD83

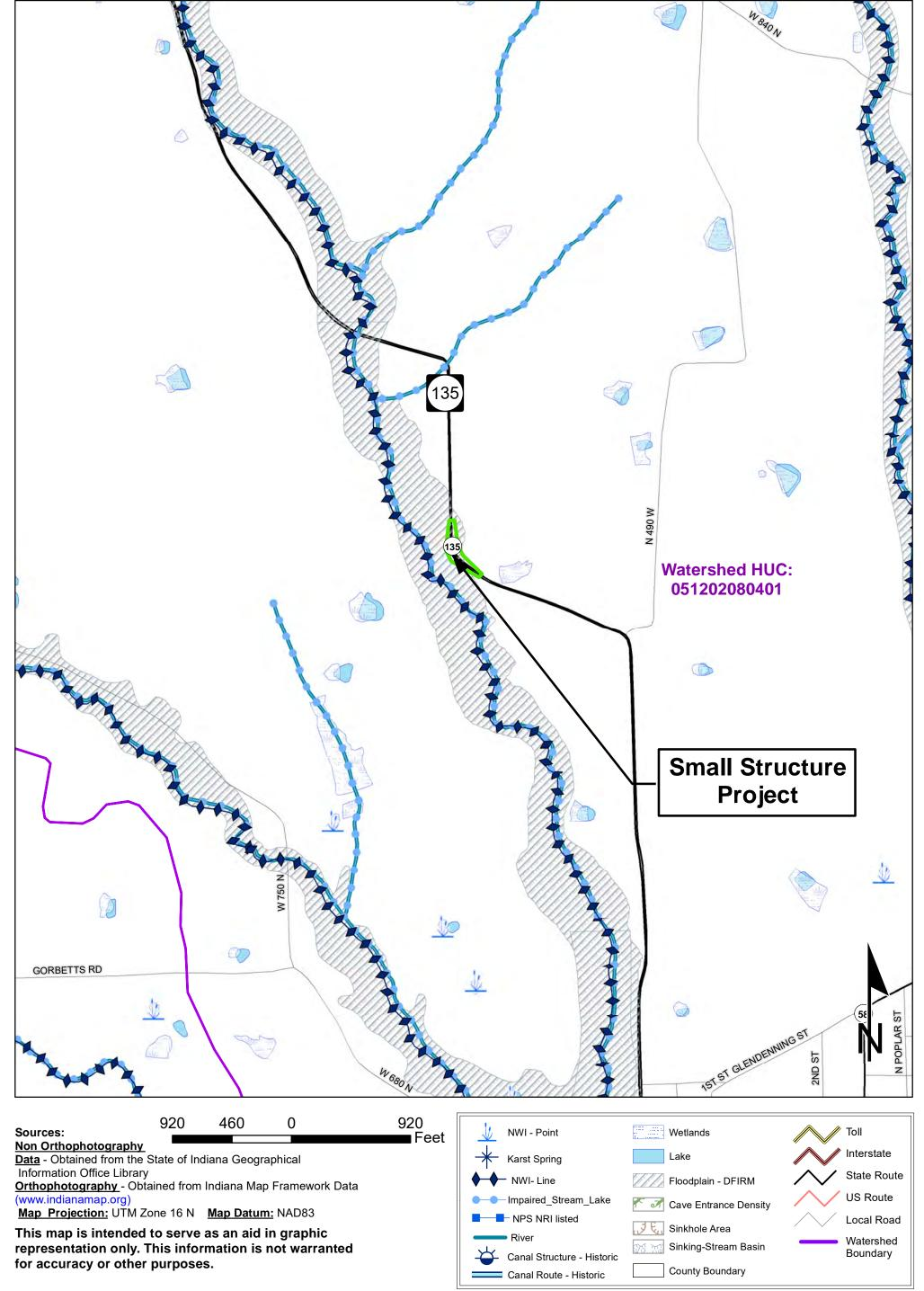
This map is intended to serve as an aid in graphic representation only. This information is not warranted for accuracy or other purposes.

INDIANA STATEWIDE AERIAL IMAGERY FLOWN 2016

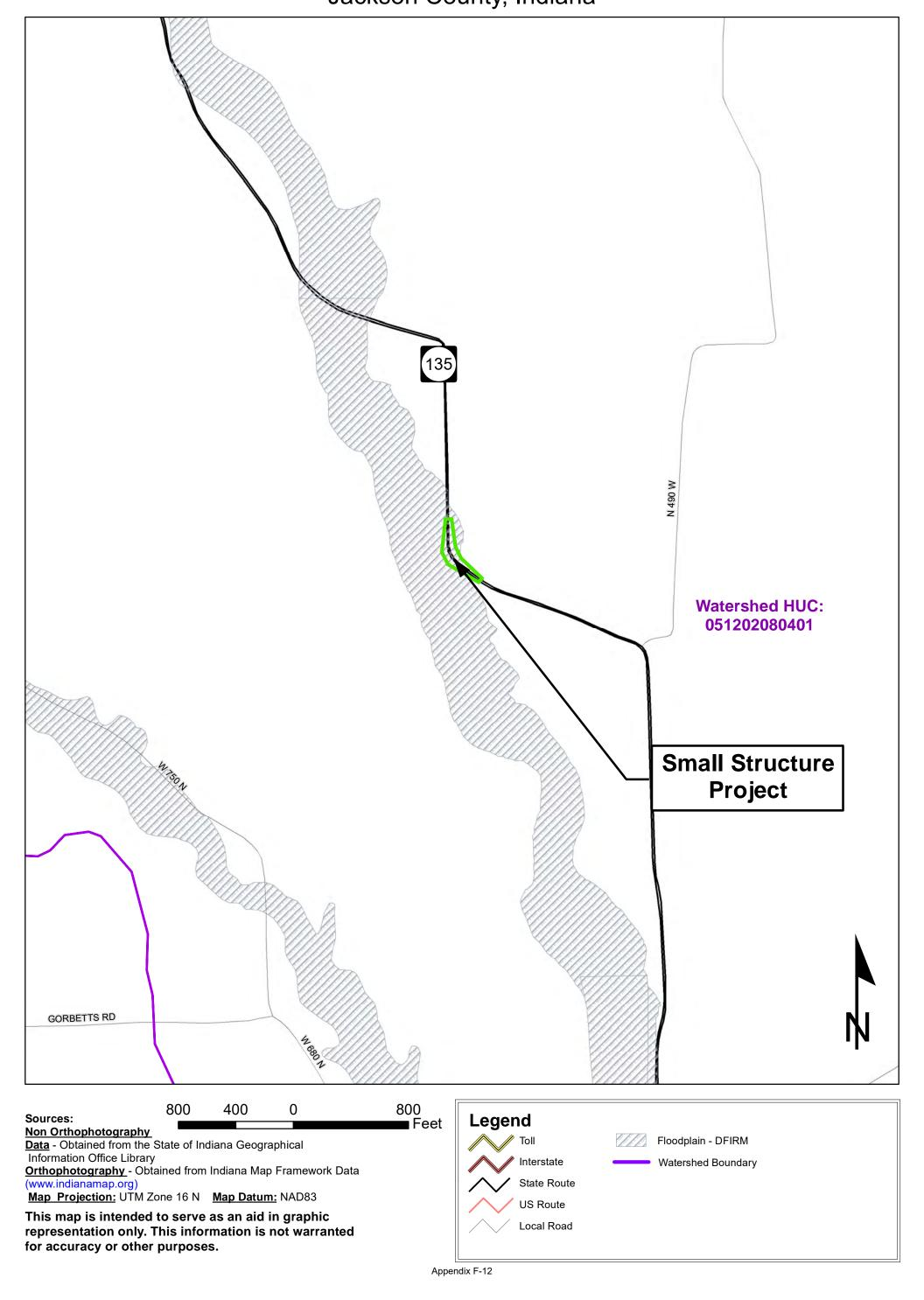
Legend

Flow Direction
Roadside Ditch
Investigative Area

Water Resources Map Des. No. 1801032, Small Structure Project SR 135, 1.05 Miles North of SR 58 East Junction Jackson County, Indiana



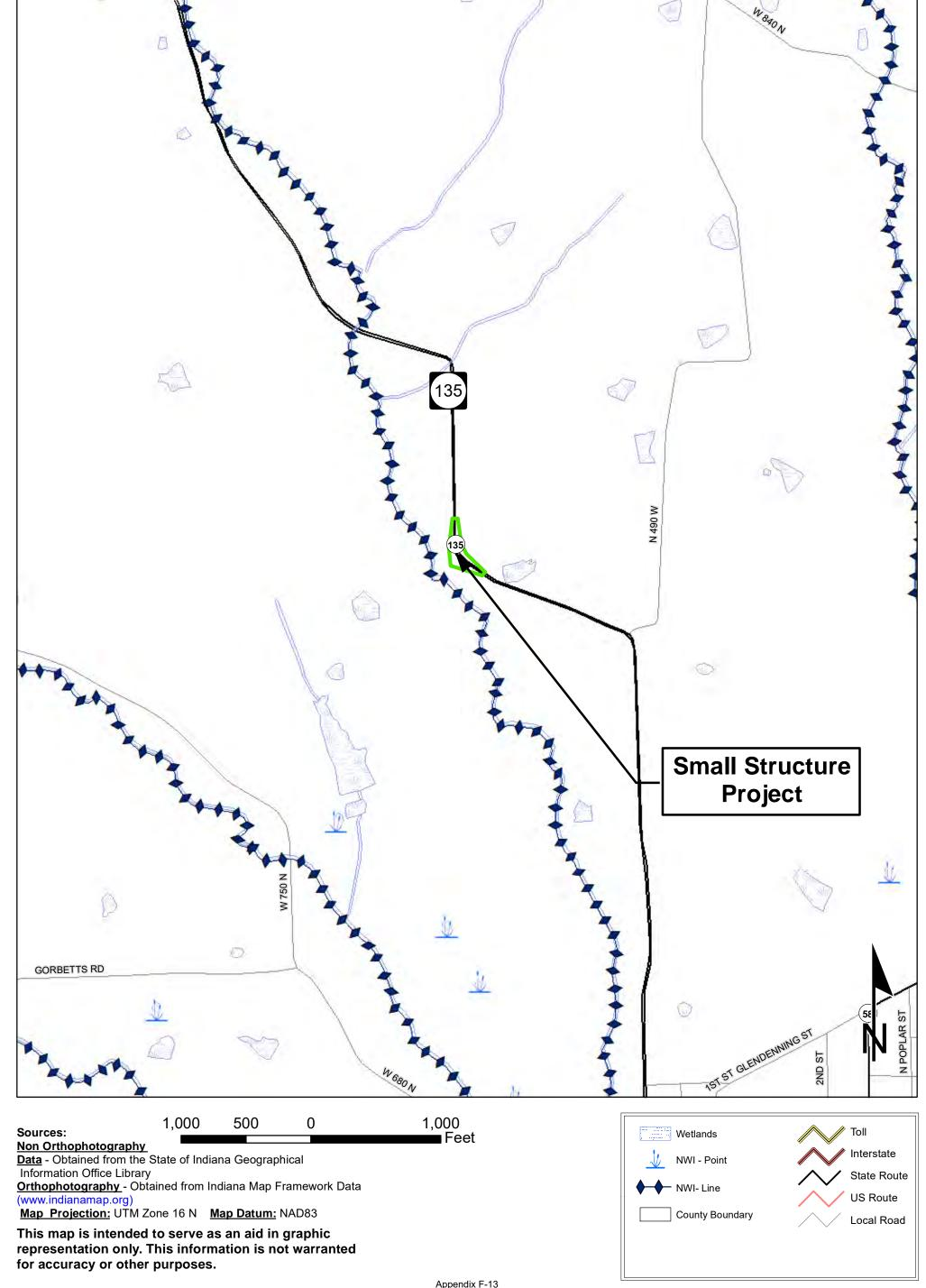
FEMA / FIRM Map Des. No. 1801032, Small Structure Project SR 135, 1.05 Miles North of SR 58 East Junction Jackson County, Indiana



NWI Features

Des. No. 1801032, Small Structure Project SR 135, 1.05 Miles North of SR 58 East Junction

Jackson County, Indiana



Soils Map Des. No. 1801032, Small Structure Project SR 135, 1.05 Miles North of SR 58 East Junction Jackson County, Indiana



Sources:
Non Orthophotography

<u>Data</u> - Obtained from the State of Indiana Geographical Information Office Library

<u>Orthophotography</u> - Obtained from Indiana Map Framework Data (www.indianamap.org)

125

0

Map Projection: UTM Zone 16 N Map Datum: NAD83

This map is intended to serve as an aid in graphic representation only. This information is not warranted for accuracy or other purposes.

NRCS SOILS DATA

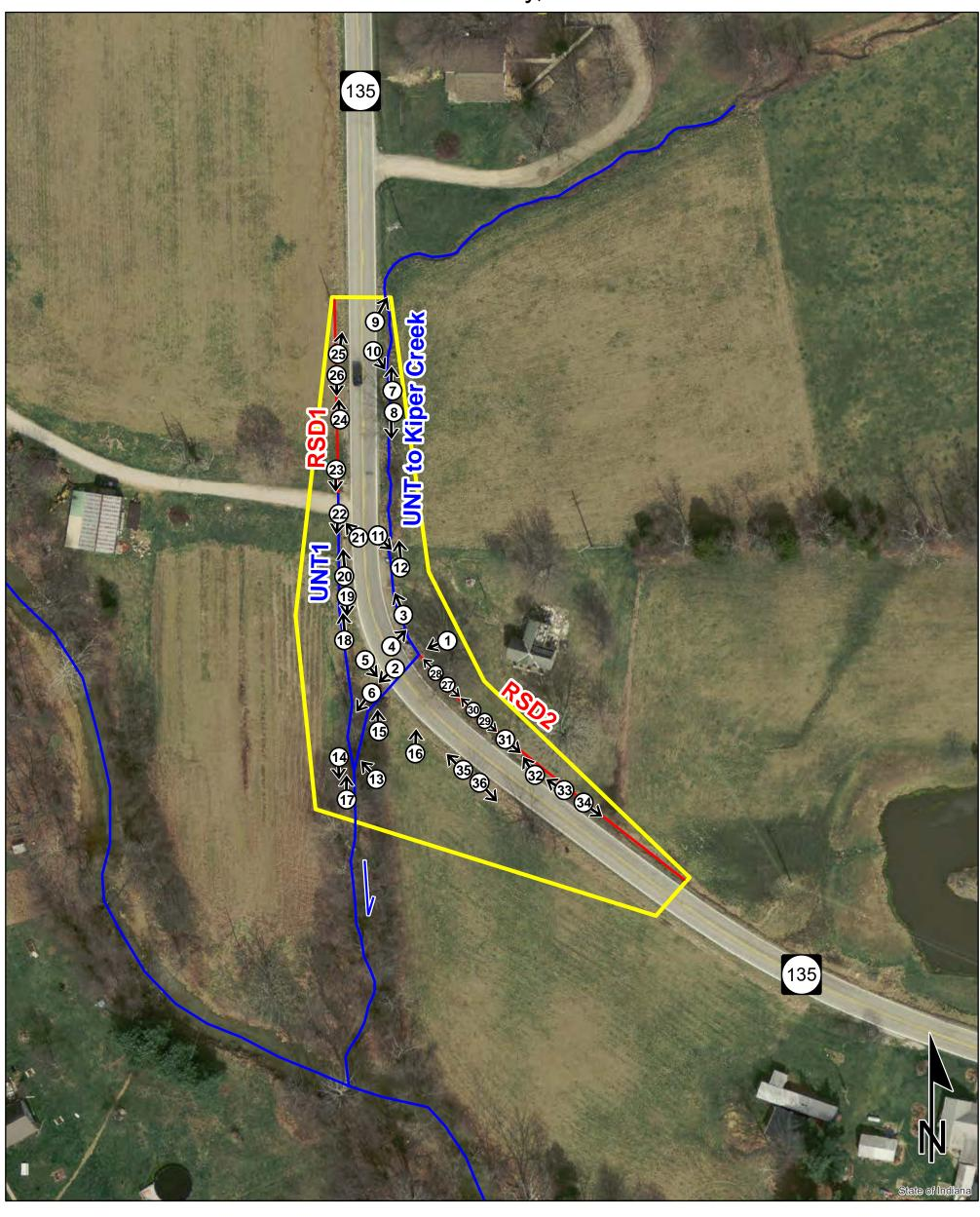
Legend

HccB2 - Haubstadt Silt Loam (0% Hydric) HcgAH - Haymond Silt Loam (0% Hydric) StaAQ - Steff Silt Loam (2% Hydric)

250

Feet

Photo Key Map Des. No. 1801032, Small Structure Project SR 135, 0.93 Miles North of SR 58 East Junction Jackson County, Indiana



Sources:
Non Orthophotography

Data - Obtained from the State of Indiana Geographical
Information Office Library
Orthophotography - Obtained from Indiana Map Framework Data

Map Projection: UTM Zone 16 N Map Datum: NAD83

(www.indianamap.org)

This map is intended to serve as an aid in graphic representation only. This information is not warranted for accuracy or other purposes.

INDIANA STATEWIDE AERIAL IMAGERY FLOWN 2016

FLOVVIN 2016

Legend

Flow Direction Roadside Ditch
Tributary Investigative Area



Picture 1— UNT to Kiper Creek; southwest view; 16 Oct 19.



Picture 2—UNT to Kiper Creek, southwest view; 16 Oct 19.



Picture 3—UNT to Kiper Creek; northwest view; 16 Oct 19.



Picture 4—UNT to Kiper Creek; northeast view; 16 Oct 19.



Picture 5—UNT to Kiper Creek; southeast view; 16 Oct 19.



Picture 6—UNT to Kiper Creek; southwest view; 16 Oct 19.



Picture 7—UNT to Kiper Creek; north view; 16 Oct 19.



Picture 8—UNT to Kiper Creek; south view; 16 Oct 19.



Picture 9—UNT to Kiper Creek; northeast view; 16 Oct 19.



Picture 10—UNT to Kiper Creek; southeast view; 16 Oct 19.



Picture 11—UNT to Kiper Creek; southeast view; 16 Oct 19.



Picture 12—UNT to Kiper Creek; north view; 16 Oct 19.



Picture 13—UNT to Kiper Creek; northwest view; 16 Oct 19.



Picture 14—UNT to Kiper Creek; south view; 16 Oct 19.

OHWM: 38.985991 -86.139479



Picture 15—UNT to Kiper Creek; north view; 16 Oct 19.



Picture 16—Southwest quadrant; north view; 16 Oct 19.









-86.139528





Picture 22—UNT1; south view; 16 Oct 19.



Picture 23—RSD1 pipe; south view; 16 Oct 19.



Picture 24— RSD1; north view; 16 Oct 19.



Picture 25—RSD1; north view; 16 Oct 19.



Picture 26—RSD1, south view; 16 Oct 19.



Picture 27—RSD2, southeast view; 16 Oct 19.



Picture 28— RSD2; northwest view; 16 Oct 19.





Picture 30—RSD2; northwest view; 16 Oct 19.





Picture 32—RSD2, northwest view; 16 Oct 19.



Picture 33—Southeast quadrant, northwest view; 21 APR 2020.



Picture 34—Southeast quadrant, southeast view; 21 APR 2020.



Picture 35—Southwest quadrant, northwest view; 16 Oct 19.



Picture 36—Southwest quadrant, southeast view; 16 Oct 19.

Appendix 2 - PRELIMINARY JURISDICTIONAL DETERMINATION (PJD) FORM

BACKGROUND INFORMATION

A. REPORT COMPLETION DATE FOR PJD: 9/15/20

B. NAME AND ADDRESS OF PERSON REQUESTING PJD: Kirk Roth

C. DISTRICT OFFICE, FILE NAME, AND NUMBER:

D. PROJECT LOCATION(S) AND BACKGROUND INFORMATION:

The project (DES 1801032) is on SR 135, 0.93 mile north of SR 58 at structure CV 135-036-75.70 and is a culvert replacement. The existing structure will be removed and replaced with a new four-sided box culvert. Approximately 125 feet of UNT to Kiper Creek on the east side of the road will need to be relocated. Construction is expected to begin in 2023 and last approximately 3 months. Water that passes through the structure will be maintained during construction with appropriate erosion and sediment control techniques.

(USE THE TABLE BELOW TO DOCUMENT MULTIPLE AQUATIC RESOURCES AND/OR AQUATIC RESOURCES AT DIFFERENT SITES)

State: Indiana County/parish/borough: Jackson City: Freetown

Center coordinates of site (lat/long in degree decimal format):

Lat.: 38,986056

Long.: -86.139361

Universal Transverse Mercator: 16S 574539.46 m E 4315581.42 m N

Name of nearest waterbody: UNT to Kiper Creek

E. REVIEW PERFORMED FOR SITE EVALUATION (CHECK ALL THAT APPLY):

Office (Desk) Determination. Date:Field Determination. Date(s):

TABLE OF AQUATIC RESOURCES IN REVIEW AREA WHICH "MAY BE" SUBJECT TO REGULATORY JURISDICTION.

Site number	Latitude (decimal degrees)	Longitude (decimal degrees)	Estimated amount of aquatic resource in review area (acreage and linear feet, if applicable)	Type of aquatic resource (i.e., wetland vs. non-wetland waters)	Geographic authority to which the aquatic resource "may be" subject (i.e., Section 404 or Section 10/404)
UNT to Kiper Creek	38.986056	-86.139361	394 l.f.	non-wetland waters	Section 404, non-wetland
UNT1	38.986107	-86.139508	100 l.f.	non-wetland waters	Section 404, non-wetland

- 1) The Corps of Engineers believes that there may be jurisdictional aquatic resources in the review area, and the requestor of this PJD is hereby advised of his or her option to request and obtain an approved JD (AJD) for that review area based on an informed decision after having discussed the various types of JDs and their characteristics and circumstances when they may be appropriate.
- 2) In any circumstance where a permit applicant obtains an individual permit, or a Nationwide General Permit (NWP) or other general permit verification requiring "preconstruction notification" (PCN), or requests verification for a non-reporting NWP or other general permit, and the permit applicant has not requested an AJD for the activity, the permit applicant is hereby made aware that: (1) the permit applicant has elected to seek a permit authorization based on a PJD, which does not make an official determination of jurisdictional aquatic resources; (2) the applicant has the option to request an AJD before accepting the terms and conditions of the permit authorization, and that basing a permit authorization on an AJD could possibly result in less compensatory mitigation being required or different special conditions; (3) the applicant has the right to request an individual permit rather than accepting the terms and conditions of the NWP or other general permit authorization; (4) the applicant can accept a permit authorization and thereby agree to comply with all the terms and conditions of that permit, including whatever mitigation requirements the Corps has determined to be necessary; (5) undertaking any activity in reliance upon the subject permit authorization without requesting an AJD constitutes the applicant's acceptance of the use of the PJD; (6) accepting a permit authorization (e.g., signing a proffered individual permit) or undertaking any activity in reliance on any form of Corps permit authorization based on a PJD constitutes agreement that all aquatic resources in the review area affected in any way by that activity will be treated as jurisdictional, and waives any challenge to such jurisdiction in any administrative or judicial compliance or enforcement action, or in any administrative appeal or in any Federal court; and (7) whether the applicant elects to use either an AJD or a PJD, the JD will be processed as soon as practicable. Further, an AJD, a proffered individual permit (and all terms and conditions contained therein), or individual permit denial can be administratively appealed pursuant to 33 C.F.R. Part 331. If, during an administrative appeal, it becomes appropriate to make an official determination whether geographic jurisdiction exists over aquatic resources in the review area, or to provide an official delineation of jurisdictional aquatic resources in the review area, the Corps will provide an AJD to accomplish that result, as soon as is practicable. This PJD finds that there "may be" waters of the U.S. and/or that there "may be" navigable waters of the U.S. on the subject review area, and identifies all aquatic features in the review area that could be affected by the proposed activity, based on the following information:

SUPPORTING DATA. Data reviewed for PJD (check all that apply)

Checked items should be included in subject file. Appropriately reference sources below where indicated for all checked items: Maps, plans, plots or plat submitted by or on behalf of the PJD requestor: Map: Corradino, LLC ■ Data sheets prepared/submitted by or on behalf of the PJD requestor. Office concurs with data sheets/delineation report. Office does not concur with data sheets/delineation report. Rationale: Data sheets prepared by the Corps: ______ □ Corps navigable waters' study: U.S. Geological Survey Hydrologic Atlas: USGS NHD data. USGS 8 and 12 digit HUC maps. ■ U.S. Geological Survey map(s). Cite scale & quad name: 1:20,000 Kurtz Natural Resources Conservation Service Soil Survey. Citation: NRCS Soil Survey - Jackson County National wetlands inventory map(s). Cite name: USFWS-NWI V2 Wetland Mapping for SR 135, 0.93 mile north of SR 58 ☐ State/local wetland inventory map(s): FEMA/FIRM maps: Jackson County, Indiana .(National Geodetic Vertical Datum of 1929) 100-year Floodplain Elevation is: _____ Photographs: Aerial (Name & Date): Indiana Statewide Aerial Imagery, 2016 Other (Name & Date): Corradino, LLC - Oct 16, 2019 Previous determination(s). File no. and date of response letter: ☐ Other information (please specify): IMPORTANT NOTE: The information recorded on this form has not necessarily been verified by the Corps and should not be relied upon for later jurisdictional determinations. Digitally signed by Kirk Roth Date: 2020.09.15 12:49:04 -04'00' Kirk Roth Signature and date of Signature and date of Regulatory staff member person requesting PJD completing PJD (REQUIRED, unless obtaining

the signature is impracticable)1

¹ Districts may establish timeframes for requestor to return signed PJD forms. If the requestor does not respond within the established time frame, the district may presume concurrence and no additional follow up is necessary prior to finalizing an action.

APPENDIX G

Public Involvement

DES 1801032



NOTICE OF SURVEY October 18, 2019



Re: Jackson County, Indiana SR 135 Small Structure Replacement Project Des. No. 1801032

Dear Property Owner:

Our information indicates that you own or occupy property near this proposed small structure replacement project. Our employees will be doing a survey of the project area in the near future. It may be necessary for them to come onto your property to complete this work. This is permitted by law per Indiana Code IC 8-23-7-26. They will show you their identification, if you are available, before coming onto your property. If you have sold this property, or it is occupied by someone else, please let us know the name and address of the new owner or current occupant so we can contact them about the survey.

At this stage, we generally do not know what effect, if any, our project may eventually have on your property. If it is determined that your property is involved, you will be contacted with additional information.

The survey work will include mapping the location of features such as trees, buildings, fences and drives, and obtaining ground elevations. The survey is needed for the proper planning and design of this small structure replacement project. Please be assured of our sincere desire to cause you as little inconvenience as possible during this survey. If any problems do occur, please speak to our field crew or contact me at the telephone number or address shown above.

Sincerely.

BEAM, LONGEST AND NEFF, LLO

Edward J. Sweetland, P.L.S. Survey Department Manager

xc: 190103

APPENDIX H

Air Quality

DES 1801032

Indiana Department of Transportation (INDOT)

Note: Project included under Contract B-41458 and the lead project DES 1800287

State Preservation and Local Initiated Projects FY 2020 - 2024 LOCATION SPONSOR CONTR STIP ROUTE **WORK TYPE** DISTRICT MILES **FEDERAL** Estimated **PROGRAM** PHASE **FEDERAL** MATCH 2020 2021 2022 2023 2024 ACT#/ NAME CATEGORY Cost left to LEAD Complete DES Project* Indiana Department 40998 / Bridge Deck Overlay over Kiper Creek, 02.49 N SR Seymour 0 STBG \$1,298,547.00 Bridge \$934,837.60 \$233,709.40 \$1,168,547.00 of Transportation 2000302 Construction \$96,000,00 \$24,000.00 Bridge Consulting PΕ \$120,000.00 \$10,000.00 Comments: No MPO. Add PE phase of \$120,000 in 2021 and add RW phase of \$10,000 in 2021. CN of \$1,168,547 illustrative of FY 2024. AQC exempt 6/3/2020 40998 / SR 135 Bridge Deck Overlay 0 STBG \$1,298,547.00 Bridge Consulting \$96,000.00 \$24,000.00 A 25 over Kiper Creek, 02.49 N SR PE Indiana Department \$120,000.00 2000302 of Transportation Bridge ROW \$8,000.00 \$2,000.00 \$10,000.00 Comments: No MPO. Add PE phase of \$120,000 in 2021. Add RW phase of \$10,000 in 2021. Air Quality exempt on 6/30/2020. (includes baby des 1800352). .994 STPBG \$1,694,090.40 \$423,522.60 SR 258 Indiana Department 41258 / Sight Distance From Base Road to County Rd Safety \$2,117,613.00 1298633 of Transportation 100 E Construction Seymour 41282 / TS Traffic CCTV/DMS from 2.6 miles Indiana Department Statewide \$3,575,434.00 1800642 south of SR 56 to US 31 (Exit of Transportation Management Systems Construction Statewide \$292,500.00 \$32,500.00 \$325,000.00 Consulting \$1,112,400.00 \$0.00 9 STPBG Group III Program Seymour 41382 / Road Reconstruction Reconstruction of Airport Road Seymour \$1,112,400.00 1801601 (3R/4R Standards) from G Ave to US50 Local Funds \$278,100.00 CN \$0.00 \$278,100.00 Seymour 41382 / ST 1025 Road Reconstruction Reconstruction of Airport Road Seymour \$2,012,156.00 Local Funds CN \$148,618.55 \$148,618.55 1801601 (3R/4R Standards) from G Ave to US50 \$594,474.20 Group III Program \$0.00 \$594,474.20 Comments: Adding CN Phase for \$743,092.75 FY 2020. No MPO Indiana Department 41445 / SR 250 Bridge Replacement, 1.5 mi W of SR 11, at Horse Seymour 0 STPBG Bridge \$3,290,758.40 \$822,689.6 \$4,113,448.00 of Transportation 1800276 Concrete Lick Creek Construction Bridge Consulting PΕ \$837,760.00 \$209,440.00 \$1,028,000.00 \$19,200.00 Bridge ROW \$24,000.00 \$96,000.00 \$120,000.00 \$2,985,464.00 \$746,366.00 Indiana Department 41458 / Replace 2.68 mi N of SR 58, at Branch STPBG Bridge \$3,731,830.00 of Transportation 1800287 Superstructure Kiper Creek Construction

Page 222 of 611

Report Created:1/14/2021 10:36:04AM

*Estimated Costs left to Complete Project column is for costs that may extend beyond the four years of a STIP. This column is not fiscally constrained and is for information purposes.

State Preservation and Local Initiated Projects FY 2020 - 2024

State Preservation	n and Loc	al Initia	ted Proje	cts FY 2020 - 2024														
SPONSOR	CONTR ACT#/ LEAD DES	STIP NAME	ROUTE	WORK TYPE	LOCATION	DISTRICT	MILES	FEDERAL CATEGORY	Estimated Cost left to Complete Project*	PROGRAM	PHASE	FEDERAL	MATCH	2020	2021	2022	2023	2024
Indiana Department of Transportation	41458 / 1800287	Init.	SR 135	Replace Superstructure	2.68 mi N of SR 58, at Branch Kiper Creek	Seymour	(STPBG		Bridge Consulting	PE	\$1,058,320.00	\$264,580.00	\$1,310,000.00			\$12,900.00	
				•	1			•		Bridge ROW	RW	\$112,000.00	\$28,000.00		\$140,000.00			
Indiana Department of Transportation	41582 / 1700162	Init.	US 50	Truck/Auxillary Lane Construction	At the intersection of CR 1225 E	Seymour	(NHPP		Mobility Construction	CN	\$605,256.80	\$151,314.20				\$756,571.00	
	1		ı	<u> </u>			<u> </u>			Mobility ROW	RW	\$44,000.00	\$11,000.00		\$55,000.00			
Seymour	41927 / 1802875	A 07	ST 2663	Signs, Lighting, Signals And Markings	Signals at West 2nd Street and Walnut Street and West 2nd Street and Chestnut Street	Seymour	.02	STBG	\$11,900,000.00	Group III Program	PE	\$1,800,000.00	\$0.00	\$1,800,000.00				
	•		•				•			Group III Program	RW	\$122,480.00	\$0.00		\$122,480.00			
										Group III Program	CN	\$7,608,720.00	\$0.00		\$195,920.00			\$7,412,800.00
										Local Funds	PE	\$0.00	\$450,000.00	\$450,000.00				
										Local Funds	RW	\$0.00	\$30,620.00		\$30,620.00			
										Local Funds	CN	\$0.00	\$1,899,380.00		\$46,180.00			\$1,853,200.00
Comments:Amending	g all phases.	PE Phas	e \$2,250,0	00 FY 2020. RW Phase \$	153,100 FY 2021. CN Phase \$9,508,	100 FY 2024. No MPO.	Air Quality	Requirements Comple	ted.									
Indiana Department of Transportation	42080 / 1900713			Bridge Deck Overlay	00.05 mile E of SR 135 over Wayman Ditch.	Seymour) NHPP		Bridge Consulting	PE	\$96,000.00	\$24,000.00	\$120,000.00				
	1	<u> </u>	1	1			<u> </u>	1		Bridge Construction	CN	\$659,023.20	\$164,755.80			\$823,779.00		
Comments:Amend P	E in FY 2020	and CN	in FY 2022	to the current STIP. No M	MPO. AQ completed. Project determine	ned AQ exempt. Project	t included in	ICG consultation reque	est dated 8-13-19	Ind closing 8-21-19			ļ			Į		
Indiana Department of Transportation	42111 / 1900715	A 04	US 31	Bridge Thin Deck Overlay	00.75 mile N of I-65 over Drainage Ditch	Seymour	(STBG	\$1,493,838.00	Bridge Construction	CN	\$875,070.40	\$218,767.60			\$1,093,838.00		
	1	ı	1	1	1				<u> </u>	Bridge Consulting	PE	\$320,000.00	\$80,000.00	\$400,000.00				
Comments:Amend P				completed. Project determ	nined AQ exempt. Project included in	ICG consultation reque	est dated 8-	13-19 and closing 8-21-	.19	l	<u> </u>	<u> </u>						
Indiana Department of Transportation	42216 / 1900056	A 04	I 65	Replace Superstructure	01.78 miles S of US 50 @ Sandy Branch SBL	Seymour	(NHPP	\$5,581,601.00	Bridge Construction	CN	\$4,152,240.90	\$461,360.10					\$4,613,601.00
	1	1	1	I	1		1	<u> </u>	1	Bridge Consulting	PE	\$802,800.00	\$89,200.00	\$720,000.00				\$172,000.00
										Bridge ROW	RW	\$68,400.00	\$7,600.00			\$76,000.00		

APPENDIX I

Additional Information

DES 1801032

Culvert Inspection Report

CV 135-036-75.70 SR 135 over



Inspection Date: 04/16/2020

Inspected By: Chris Everman

Inspection Type(s): Culvert

Culvert Inspection Report

Executive Summary

The culvert is to be replaced under Contract B-41458, des # 1801032, due to let on 7/13/2022.

Structure Number: CV 135-036-75.70 Inspector: Everman, Chris **Large Culvert Inspection Report** (8) Asset Code: 93006145 (27) Year Built: 0000 Asset Name: CV 135-036-75.70 (90) Inspection Date: 04/16/2020 OLD Culvert ID: 135-36-75.70 12 (91) Inspection Frequency: Team Assignment: 05 Additional Treatment Exists Identification (3) County Code: (2) Highway Agency District: 05 036 Sub District: 5300 Ramp ID: (42B) Type of Service (Under): 5 Adjacent to Roadway (7) Facility Carried: (6) Features Intersected: (9) Location: 1.05 N JCT SR135/SR58 (9.01) Location Additional Description: 38.98545 (11) Milepoint: 20.01 (16) Latitude: (17) Longitude: -86.13834 Classification: (104) Highway System of the Inventory Route: 0 (26) Functional Classification of Inventory Route: 02 **Geometric Data** Culvert: Kind of Material: Culvert: Type of Structure: Min Est Fill Cover (ft): 2.00 Culvert: Max. Horizontal Opening (ft.): Culvert: Max. Vertical Opening (ft.): (34) Skew: Original Culvert Shape: Elliptical Barrel Length (ft.): Measurement Remarks: Structure Additional Corrugated Metal Pipe Twin Pipes Description: Openings: Opening Opening Opening Opening Direction Direction Latitude Longitude Latitude Longitude 1. 3. 2. 4. **Openings Comments:** ☐ Follow Up Required: **If checked, please describe for follow up: **Endangered Species** Bats: seen or heard under structure? * N - No evidence of Birds/swallows/nests seen? Empty nests present? N - No Birds and/or Nests Visi * If yes, add one photo to the dropdown field

General Condition Ratings

(36A) Bridge Railings:	N	(36C) Approach Guardrail:	N
(36B) Transitions:	N	(36D) Approach Guardrail Ends:	N
Culvert:			
(62) Culvert - Rating:	4		
(62) Culvert Rating Comments:		ng at the joint about 20' in heavy corrosion and pito oles in the invert on the east end of the south pipe tlet for the pipes.	
Deck:			
(58) Deck:	N		
(58a) Deck Comments: Superstructure:			
(59) Superstructure:	N		
(59.01) Superstructure Comments:			
Substructure:			
(60) Substructure:	N		
(60.01) Substructure Comments:			
CV-Headwall/Anchor Rating	4		
CV-Wingwalls Rating	N		
<u>Channel:</u>			
(61) Channel and Channel Protection:	5		
(61.01) Channel and Channel Protection Comments:		of the channel at the outlet for the pipes. protected by grouted rip rap.	
Bank Erosion Rating:	5		
Drift/Sediment Rating	7		
Channel Alignment Rating	5		
	☐ Check th	is box if culvert has OBSTRUCTED flow	
Describe Obstruction:			
Overtopping Frequency:	3		
Overtopping Frequency Comments:			

Culvert Inspection Report

Pictures



PHOTO 1 Elevation, Condition

Description Side facing East



PHOTO 2 Condition

Description Holes in Invert South Pipe East End

Culvert Inspection Report

Pictures



PHOTO 3 Condition

Description Inside North Pipe facing West



PHOTO 4 Elevation, Condition

Description Side facing West

Culvert Inspection Report

Pictures



PHOTO 5 Condition

Description Roadway facing South



PHOTO 6 Condition

Description Inside South Pipe facing West

Land and Water Conservation Fund (LWCF) County Property List for Indiana (Last Updated July 2020)

ProjectNumber	SubProjectCode	County	Property
180017	1 1800171BB	Jackson	Starve Hollow
180023	0 1800230	Jackson	Jackson-Washington State Forest and Starve Hollow
180030	5 1800305C	Jackson	Starve Hollow State Recreation Area
180032	7 1800327J	Jackson	Starve Hollow State Recreation Area
180036	3 1800363EE	Jackson	Starve Hollow State Recreation Area
180044	7 1800447	Jackson	Starve Hollow State Recreation Area

^{*}Park names may have changed. If acquisition of publically owned land or impacts to publically owned land is anticipated, coordination with IDNR, Division of Outdoor Recreation, should occur.

Source: https://www.in.gov/indot/2523.htm

Community of Comparison (COC) and Affected Community (AC) Data for DES 1801032

	Jackson County,	Census Tract 9680, Jackson
	Indiana (COC)	County, Indiana (AC)
Label	Estimate	Estimate
Total Race Population Sample:	43,938	5,153
Non-Hispanic White alone	38,994	5,059
Not Non-Hispanic White alone	4944	94
% Minority	11.25	1.82
125%COC	14.07	< 125% COC
Total Poverty Population Sample:	42,849	4,967
Income Below Poverty Status	6,268	675
% Below Poverty Status	14.63	13.59
125%COC	18.29	<125% COC

Source

https://data.census.gov/cedsci/

Environmental Justice Map Des. No. 1801032, Small Structure Project SR 135, 0.93 Miles North of SR 58 East Junction Jackson County, Indiana

