Approval

This is page 1 of 8 Project name:

SR 159 Bridge Replacement

Route	SR 159	Des. No.

FHWA-Indiana Environmental Document CATEGORICAL EXCLUSION / ENVIRONMENTAL ASSESSMENT FORM **GENERAL PROJECT INFORMATION**

Road No./County:	State Road (SR) 159 / Knox County
Designation Number:	1700149
Project Description/Termini:	This is a Bridge Replacement project (National Bridge Inventory Number 028050; for existing INDOT Bridge Number 159-42- 06350B; new bridge number will be 159-42-10339) for the crossing of SR 159 over Wells Ditch. Work extends 335 feet south and 505 feet north of the bridge center on SR 159 over Wells Ditch, 2.49 miles north of SR 67.
After completing this form I conclude t	bat this project qualifies for the following type of Categorical Exclusion (FHWA must

npletii I conclude that this project qualifies for the following type of Categorical Exclusion (FHWA must review/approve if Level 4 CE):

	Categorical Exclusion, Level 2 – The proposed action meets the criteria for Categorical Exclusion Manual Level 2 - table 1, CE Level Thresholds. Required Signatories: ESM (Environmental Scoping Manager)
	Categorical Exclusion, Level 3 – The proposed action meets the criteria for Categorical Exclusion Manual Level 3 - table 1, CE Level Thresholds. Required Signatories: ESM, ES (Environmental Services Division)
	Categorical Exclusion, Level 4 – The proposed action meets the criteria for Categorical Exclusion Manual Level 4 - table 1, CE Level Thresholds. Required Signatories: ESM, ES, FHWA
	Environmental Assessment (EA) – EAs require a separate FONSI. Additional research and documentation is necessary to determine the effects on the environment. Required Signatories: ES, FHWA
X	Additional Information (AI) to CE-2 (Des. No 0015070), 6/18/2007 AI #1 (Des. No. 0015070), 8/18/2008, AI #2 (Des 1700149), 03/30/2020. Unless specifically discussed and addressed in this AI document, all information provided in AI #2, approved 03/30/2020 remains valid.

Note: For documents prepared by or for Environmental Services Division, it is not necessary for the ESM of the district in which the project is located to release for public involvement or sign for approval.

ESM Signatur	re Date	ES Signature	Da	ite
	FHWA Signature	Date		
Release for Public Involve	ement			
RF	10/29/2020			
ESM Initials	Date	ES Initials	Date	_
Certification of Public In				
	Office of Publ	ic Involvement I	Date	
Note: Do not approve until aft	er Section 106 public involver	ment and all other environment	ntal requirements have be	een satisfied.
nis is page 1 of 8 Project na	ame: SR 159 Bridge R	eplacement	Date:	October 22, 2020

Knox

County

1700149

County Knox	Route SR 159	_	Des. No.	1700149
INDOT ES/District Env. Reviewer Signature:		Date:		
Name and Organization of CE/EA Preparer:	Richard Connolly, HNTB Corporation			

Introduction

The initial NEPA document prepared for this project was a Categorical Exclusion Level 2 (CE-2) approved on June 18, 2007 (Appendix A, page 2). On August 18, 2008 the first Additional Information (AI#1) document for this project was approved which documented a change in the Maintenance of Traffic (MOT) scheme (Appendix A, page 3). On March 30, 2020 a second AI document (AI#2) was approved for this project which documented a reduction in the right-of-way required for the project (Appendix A, page 4).

This third AI document is being prepared to document design revisions that resulted in an increase in right-of-way required for the project from what was documented in AI#2 for the SR 159 bridge replacement project in Knox County, Indiana. This document contains a history of the environmental document, an outline of the proposed modifications, and discussions of impacts occurring as a result of the proposed modifications.

Purpose and Need

The original purpose and need remain valid. The purpose of the INDOT project is to maintain the crossing of SR 159 over Wells Ditch (also known as Tilley Ditch) for continued safe travel, and to maintain hydraulic function at the crossing (Appendix A, page 4).

Proposed Project

INDOT and the Federal Highway Administration (FHWA) intend to proceed with the following project. The preferred alternative includes removing the existing structure and replacing it with a single-span precast reinforced concrete 3-sided box that is 50-foot long and 40-foot wide. Revetment riprap will be installed along both banks of the stream for the length of the bridge as scour protection. The replacement structure will raise the road profile, requiring the reconstruction of the roadside ditches and adjacent drives. Guardrail and approach pavement will be replaced (Appendix B, page 1 to 24). Replacing the existing structure will address the current structure deficiencies, therefore maintaining the ability for traffic to cross over Wells Ditch and maintaining the hydraulic function.

The total estimated project cost documented in AI#2 was \$5,255,233. This is the cost reflected in the State Transportation Improvement Program (STIP) for the lead Des. No. for the contract bundle and has not changed since the approval of AI#2.

Agency Re-coordination

The early coordination letter sent during the preparation of AI #2 estimated that 0.7 acre of right-of-way would be required for the project (Appendix A, page 84-85).

Re-coordination was initiated on September 14, 2020 with select federal and state agencies. This recoordination indicated approximately 1.7 acres of right-of-way would now be needed for the project. The Indiana Division of Natural Resources Division of Fish and Wildlife (IDNR-DFW) responded on

 County
 Knox
 Route
 SR 159
 Des. No.
 1700149

September 15, 2020 (Appendix C, page 1). The Natural Resources Conservation Service (NRCS) responded on October 5, 2020 (Appendix C, pages 3-4). Their responses are summarized in the appropriate sections below. A summary of agency re-coordination is included in Table 1 below.

Table 1. Agency Re-coordination

Agency	Date of Response	Appendix C Reference
IDNR, Division of Fish and Wildlife (IDNR-DFW)	September 15, 2020	Pages 1-2
Natural Resources Conservation Service (NRCS)	October 5, 2020	Pages 3-4

Public Involvement

Notice of Entry letters were mailed to potentially affected property owners near the project area on June 14, 2019 notifying them about the project and that individuals responsible for land surveying and field activities may be seen in the area. A sample copy of the Notice of Entry letter is included in Appendix A, page 108.

The project design and right-of-way, as approved in AI#2, did not meet any of the conditions set by the current INDOT Public Involvement Manual that require formal public involvement. Therefore, the project sponsor was not required to offer the public an opportunity to request a public hearing. The additional right-of-way currently required for the project, and described in detail in this document, necessitated the implementation of formal public involvement.

The project will now meet the minimum requirements described in the current INDOT Public Involvement Manual which requires the project sponsor to offer the public an opportunity to submit comment and/or request a public hearing. Therefore, a legal notice will appear in a local publication contingent upon the release of this document for public involvement. This document will be revised after the public involvement requirements are fulfilled.

Environmental Effect of Proposed Revisions

Table 2 includes a summary of the project impacts documented in AI#2 and the project's total impacts that resulted from the revised design and right-of-way requirements. A discussion of impacts to resources that have not changed since the approval of AI#2 are included in Appendix A, pages 4 to 15.

Resource	Original Impacts/Determination Documented in the most recent AI (March 30, 2020)	Revised Total Impacts
Permanent ROW Required	0.47 acre	1.66 acre
Temporary ROW Required	None	0.18 acre
Disruption to public facilities/ services	No Impacts Expected	No Change

Table 2: Summary of Project Impacts

This is page 3 of 8 Project name:

SR 159 Bridge Replacement

Resource	Original Impacts/Determination Documented in the most recent AI (March 30, 2020)	Revised Total Impacts
Streams, Rivers, Watercourses & Jurisdictional Ditches	Approximately 91 Linear Feet	Approximately 116 Linear Feet
Other Surface Waters	No Impacts Expected	No Change
Wetlands	No Impacts Expected	No Change
Terrestrial Habitat	Approximately 0.47 acre of total habitat disturbance, four trees cleared	Approximately 1.84 acre of total habitat disturbance, four trees cleared
Karst	No Impacts Expected	No Change
Threatened or Endangered Species	"may affect, but is not likely to adversely affect" the Indiana bat and/or NLEB	No Change
Drinking Water Resources	No Impacts Expected	No Change
Flood Plains	Encroachment is not substantial	No Change
Farmland	No Significant Loss from the Project, Score 155	No Significant Loss from the Project, Score 153
Cultural Resources	No Impacts Expected	No Change
Section 4(f) Involvement	No Impacts Expected	No Change
Section 6(f) Involvement	No Impacts Expected	No Change
Air Quality	No Impacts Expected	No Change
Noise	No Impacts Expected	No Change
Regional, Community & Neighborhood Factors	No Impacts Expected	No Change
Indirect and Cumulative Impacts	No Impacts Expected	No Change
Public Facilities & Services	No Impacts Expected	No Change
Environmental Justice (EJ)	No analysis completed	No EJ populations identified
Relocation of People, Businesses or Farms	No Impacts Expected	No Change
Hazardous Materials & Regulated Substances	No Impacts Expected	No Change
Permits	USACE 404/IDEM 401	No Change

County	Knox	Route	SR 159	Des. No.	1700149
<u> </u>					

The following sections further detail the changes in impacts evaluated under this AI.

Right-of-Way

AI#2 documented that there would be 0.47 acres of permanent right-of-way and no temporary right-ofway required (Appendix A, page 6). Since the approval of the AI#2, revisions to the project's design were required, resulting in the need for additional right-of-way acquisition. The project's revised right-of-way impacts are summarized in Table 3.

Indiana Department of Transportation

Table 3: Right of Way Impacts

	Amount (acres)	
Land Use Impacts	Permanent	Temporary
Residential	0.22	0.08
Agricultural	0.36	0.10
Other: Maintained Roadside (re-acquisition)	1.08	-
TOTAL	1.66	0.18

Existing plans and the project survey were reviewed to determine the presence of existing right-of-way. Approximately 1.08 acre of right-of-way will be re-acquired because it was not properly recorded and is not within legal chain of title. The re-acquired right-of-way includes 1.08 acre of maintained roadside. The existing right-of-way extends, on average, approximately 30 feet east and averages 30 feet west from the edge of the existing pavement. The land use of re-acquired right-of-way will be maintained roadside following construction.

The revised project design requires approximately 0.58 acre of new permanent right-of-way. Based on a review of aerial imagery, the land use of new right-of-way includes 0.36 acre of agricultural property and 0.22 acre of residential property. Proposed right-of-way limits will extend, on average, approximately 55 feet east and 55 feet west from the edge of existing pavement. Existing maintained roadside will continue to be maintained following construction. The agricultural and residential land will become maintained roadside property following construction.

The project will require the acquisition of approximately 0.18 acre of temporary right-of-way. This temporary right-of-way will be required for construction of a field entrance north of the structure on the west side of SR 159 and for residential drive construction north of the structure on the east side of the road. Based on a review of aerial imagery, the land use of temporary right-of-way includes 0.18 acre of agricultural and residential property. Temporary right-of-way limits will extend, on average, approximately 115 feet west and 50 feet east from the edge of existing pavement. Existing agricultural and residential land will continue to be agricultural and residential following construction.

If the scope of work or permanent or temporary right-of-way amounts change, the INDOT Environmental Services Division (ESD) and the INDOT Vincennes District Environmental Section will be contacted immediately.

This is page 5 of 8 Project name: SR 159 Bridge

Streams, Rivers Watercourses & Jurisdictional Ditches

AI #2 documented that there would be 91 linear feet of permanent stream impact and 125 linear feet of temporary stream impact due to replacement of the bridge, placement of riprap, construction access and installation of temporary dewatering measures.

The changes in the project design increased the anticipated permanent stream impacts from approximately 91 linear feet to approximately 116 linear feet and the anticipated temporary stream impacts from approximately 125 linear feet to approximately 166 linear feet.

The initial IDNR-DFW early coordination response on December 9, 2019 included recommendations to minimize impacts to fish, wildlife, and botanical resources to the greatest extent possible and compensate for the impacts (Appendix A, pages 98 to 101). A re-coordination e-mail was sent on September 14, 2020 to the IDNR-DFW. In a September 15, 2020 response, IDNR-DFW stated that the increase in right-of-way does not change any of the recommendations from the initial letter and that all recommendation in the initial letter still apply (Appendix C, page 1).

The applicable recommendations included in the Environmental Commitments section of AI approved March 30, 2020 remain valid.

Terrestrial Habitat

AI# 2 documented that there would be 0.47 acres of habitat disturbance and that the removal of four trees would be necessary for the project.

The changes in the project design and revised right-of-way acreages increased potential habitat disturbance 1.37 acres to 1.84 acres. The removal of four trees documented in AI#2 will remain unchanged. This tree removal will occur outside the active season for bats. Avoidance alternatives would not be practical as project limits have been constrained to the smallest area possible to complete the project. Mitigation is not anticipated for tree removal.

The initial IDNR-DFW early coordination response on December 9, 2019 included recommendations to minimize impacts to fish, wildlife, and botanical resources (Appendix A, pages 98 to 101). A re-coordination e-mail was sent on September 14, 2020 to the IDNR-DFW. In a September 15, 2020 response, IDNR-DFW stated that the increase in right-of-way does not change any of the recommendations from the initial letter and that all recommendation in the initial letter still apply (Appendix C, page 1).

The applicable recommendations included in the Environmental Commitments section of AI#2 remain valid.

Farmland

AI#2 indicated that the project would convert prime farmland, and a score of 155 was obtained through the NRCS AD 1006 Form (Appendix A, pages 106 to 107).

Based on a desktop review, a review of photos taken during the site visit on September 12, 2019 by KEG, the aerial map of the project area and a review of the revised project plans the project will convert 0.78 acre of farmland as defined by the Farmland Protection Policy Act (FPPA). A re-coordination e-mail was

This is page 6 of 8 Project name: SR

SR 159 Bridge Replacement

County	Knox	Route	SR 159	
County	ILIIOA	riouic	51(15)	

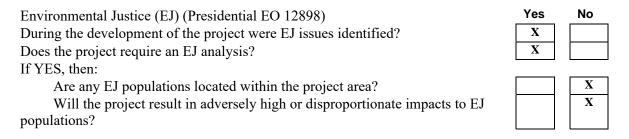
Des. No. 1700149

sent on September 18, 2020 to the NRCS. Coordination with NRCS resulted in a score of 153 on the NRCS-AD-1006 form (Appendix C, page 4).

NRCS's threshold score for significant impacts to farmland that result in the consideration of alternatives is 160. Since this project score is less than the threshold, no significant loss of prime, unique, statewide, or local important farmland will result from this project.

No alternatives other than those previously discussed in this document will be investigated without reevaluating impacts to prime farmland.

Environmental Justice



Under FHWA Order 6640.23A, FHWA and INDOT, as a recipient of funding from FHWA, are responsible to ensure that their programs, policies, and activities do not have a disproportionately high and adverse effect on minority or low-income populations. Per the current INDOT Categorical Exclusion Manual, an Environmental Justice (EJ) Analysis is required for any project that has two or more relocations or 0.5 acre of additional permanent right-of-way. The project will require 1.66 acre of new permanent right-of-way. Therefore, an EJ Analysis is required.

Potential EJ impacts are detected by locating minority and low-income populations relative to a reference population to determine if populations of EJ concern exists and whether there could be disproportionately high and adverse impacts to them. The reference population may be a county, city, or town and is called the community of comparison (COC). In this project, the COC is Knox County. The community that overlaps the project limits is called the affected community (AC). In this project, the AC includes Census Tract 9551. An AC has a population of concern for EJ if the population is more than 50% minority or low-income or if the low-income or minority population is 125% of the COC. Data from the 2014-2018 American Community Survey was obtained from the US Census Bureau Website https://data.census.gov/cedsci on September 14, 2020 by HNTB (Appendix E, pages 4 to 10). The data collected for minority and low-income populations within the AC are summarized in the below table.

	COC: Knox County	AC: Census Tract 9551, Knox County, Indiana
Percent Minority	7.2%	1.4%
125 percent of COC	9.0%	
EJ Population of Concern		No
Percent Low-Income	17.2%	6.8%
125 percent of COC	21.5%	
EJ Population of Concern		No

Table 4: Minority	y and Low-Income	Data (US Censu	s Bureau - 2018)
-------------------	------------------	----------------	------------------

This is page 7 of 8 Project name:

SR 159 Bridge Replacement

County	Knox	Route	SR 159	Des. No.	1700149

Census Tract 9551 has a percent minority of 1.4% which is below 50% and is below the 125% COC threshold. Therefore, the AC does not contain minority populations of EJ concern.

Census Tract 9551 has a percent low-income of 6.8% which is below 50% and is below the 125% COC threshold. Therefore, the AC does not contain low-income populations of EJ concern.

The census data sheets, map, and calculations can be found in Appendix E, pages 4-10. No further environmental justice analysis is warranted.

Hazardous Materials

Based on a review of GIS and available public records, a Red Flag Investigation (RFI) was completed on December 20, 2019 by KEG (Appendix A, pages 139 to 150). One National Pollutant Discharge Elimination System (NPDES) Facility and two NPDES pipes are located within 0.5 mile of the project area, and none are located within the project area; however, no hazmat sites were identified in or within 0.5 mile of the project area that will impact the project. The NPDES facility is located approximately 0.12 mile from the project area. The nearest NPDES Pipe Location is located 0.13 mile from the project area. In an e-mail dated September 15, 2020 INDOT SAM stated an addendum is not warranted. No impacts are expected. Further investigation for hazardous material concerns is not required at this time.

Commitments

The applicable recommendations included in the Environmental Commitments section of AI#2 remain valid (Appendix A, pages 13 to 15).

Conclusion

This AI was prepared to address revisions in design and the corresponding increase in the right-of-way acquisition for the project. There are no additional impacts to environmental features, other than those outlined in this document. Unless specifically discussed and addressed in this AI, all information provided, and statements made in AI #2 remain valid.

APPENDIX TABLE OF CONTENTS

Appendix A: INDOT Supporting Documentation

Categorical Exclusion Level Thresholds Table	
June 18, 2007 CE-2 Signature Page	2
August 18, 2008 AI Signature Page	
March 30, 2020 AI Complete Document	
Appendix B: Graphics	
Project Plans	1
Appendix C: Re-Coordination	
Indiana Department of Natural Resources	1
Natural Resources Conservation Service	
Appendix D: Public Involvement	
Legal Notice of Planned Improvement Publishers Affidavit	x
Appendix E: Additional Information	
INDOT EWPO e-mail confirming validity of Waters Report	1
INDOT SAM e-mail confirming validity of RFI Investigation	2
Supporting Data for Environmental Justice Evaluation	4

Appendix A: INDOT Supporting Documentation

Categorical Exclusion Level Thresholds

	РСЕ	Level 1	Level 2	Level 3	Level 4 ¹
Section 106	Falls within guidelines of Minor Projects PA	"No Historic Properties Affected"	"No Adverse Effect"	-	"Adverse Effect" Or Historic Bridge involvement ²
Stream Impacts	No construction in waterways or water bodies	< 300 linear feet of stream impacts	\geq 300 linear feet of stream impacts	-	Individual 404 Permit
Wetland Impacts	No adverse impacts to wetlands	< 0.1 acre	-	< 1 acre	≥ 1 acre
Right-of-way ³	Property acquisition for preservation only or none	< 0.5 acre	<u>≥ 0.5 acre</u>	-	-
Relocations	None	-	-	< 5	\geq 5
Threatened/Endangered Species (Species Specific Programmatic for Indiana bat & northern long eared bat)	"No Effect", "Not likely to Adversely Affect" (Without AMMs ⁴ or with AMMs required for all projects ⁵)	"Not likely to Adversely Affect" (With any other AMMs)	-	"Likely to Adversely Affect"	Project does not fall under Species Specific Programmatic
Threatened/Endangered Species (Any other species)	Falls within guidelines of USFWS 2013 Interim Policy	"No Effect", ""Not likely to Adversely Affect"	-	-	"Likely to Adversely Affect"
Environmental Justice	No disproportionately high and adverse impacts	-	-	-	Potential ⁶
Sole Source Aquifer	Detailed Assessment Not Required	-	-	-	Detailed Assessment
Floodplain	No Substantial Impacts	-	-	-	Substantial Impacts
Coastal Zone Consistency	Consistent	-	-	-	Not Consistent
National Wild and Scenic River	Not Present	-	-	-	Present
New Alignment	None	-	-	-	Any
Section 4(f) Impacts	None	-	-	-	Any
Section 6(f) Impacts	None	-	-	-	Any
Added Through Lane	None		-	-	Any
Permanent Traffic Alteration	None	-	-	-	Any
Coast Guard Permit	None	-	-	-	Any
Noise Analysis Required	No	-	-	-	Yes
Air Quality Analysis Required	No	-	-	-	Yes ⁷
Approval Level	Concurrence by INDOT District				
 District Env. Supervisor Env. Services Division FHWA 	Environmental or Environmental Services	Yes	Yes	Yes Yes	Yes Yes Yes

¹Coordinate with INDOT Environmental Services. INDOT will then coordinate with the appropriate FHWA Environmental Specialist.

²Any involvement with a bridge processed under the Historic Bridge Programmatic Agreement.

³Permanent and/or temporary right-of-way.

⁴AMMs = Avoidance and Mitigation Measures.

⁵AMMs determined by the IPAC decision key to be needed that are listed in the USFWS User's Guide for the Range-wide Programmatic Consultation

for Indiana bat and Northern long-eared bat as "required for all projects". ⁶Potential for causing a disproportionately high and adverse impact.

⁷Hot Spot Analysis and/or MSAT Quantitative Emission Analysis.

*Substantial public or agency controversy may require a higher-level NEPA document.

Indiana Department of Transportation							
County Knox Route SR 159 Des. No. 0015070 Project No. STP-4942							
FHWA-Indiana Environmental Document CATEGORICAL EXCLUSION DOCUMENT FORM							

GENERAL PROJECT INFORMATION

Road No./County:

SR 159 / Knox County

0015070

Designation Number:

Project Description/Termini:

Bridge Over Wells Ditch, 2.49 miles North of SR 67

Document Approval

After completing this form, I conclude that this project qualifies for the following type of Categorical Exclusion (FHWA must review/approve if Level 4 CE):

х	Categorical Exclusion, Level 2 – The proposed action meets the criteria for Categorical Exclusion Manual Level 2 - table 1, CE Level Thresholds. Additional research and documentation is necessary to determine the effects on the environment. Categorical Exclusion Form to be prepared. Projects that do not meet the criteria for CE Level 2 shall be processed at the appropriate higher level. Required Signatories: ESM, District Planning Director (DPD).
	Categorical Exclusion, Level 3 – The proposed action meets the criteria for Categorical Exclusion Manual Level 3 - table 1, CE Level Thresholds. Additional research and documentation is necessary to determine the effects on the environment. Categorical Exclusion Form to be prepared. Projects that do not meet the criteria for CE Level 31 shall be processed at the appropriate higher level. Required Signatories: ESM, DPD, OES.
	Categorical Exclusion, Level 4 – The proposed action meets the criteria for Categorical Exclusion Manual Level 4 - table 1, CE Level Thresholds. Additional research and documentation is necessary to determine the effects on the environment. Categorical Exclusion Form to be prepared. Projects that do not meet the criteria for CE Level 4 shall be processed at the appropriate higher level. Required Signatories: ESM, DPD, OES, FHWA.
-	Environmental Assessment (EA) – EAs require a separate FONSI. Additional research and documentation is necessary to determine the effects on the environment.
Approval () I	Ueune Dittelberge 6/18/07 Date De Date 6/18/07 ESM Signature Date DPD Signature Date

OES Signature	Date	FHWA Signature	Date
Note: Do not approve until after Section 106 pub	lic involvement	and all other environmental requiremen	ts have been satisfied.
Name and organization of CE Preparer: BUHA	ey Sm	ith, INDOT	

This is page 1 of 18, which is part of:

SR 159 Bridge over Wells Ditch, Des # 0015070

Date: 6/13/07

Additional Information (AI) to CE Level 2 Dated 6/18/07 SR 159 Bridge Replacement over Wells Ditch Des # 0015070

The original Environmental Document is a CE Level 2. It was completed 6/18/07. This AI is being written due to the change in the Maintenance of Traffic (MOT) scheme. The original MOT consisted of closing the road. The MOT was changed to a temporary runaround. The temporary runaround will be built to the west of the existing structure.

A lesser amount of permanent right-of-way is required for the project as compared to what was stated in the Environmental Document, while an increased amount of temporary right-of-way is required. Total permanent right-of-way required will be 0.53 acres compared to 1.2 acres assumed in the Environmental Document. Total temporary right-of-way required will be 3.0 acres, where the Environmental document estimated 0.07 acres.

Coordination was done with the INDOT Office of Environmental Services to ensure that the additional right-of-way due to the runaround would not add additional environmental affects. Joshua Mott from the ecology section confirmed the will be no additional biological effects (wetlands, stream impacts, etc.) due to the additional right-of-way. An updated biological assessment was prepared to reflect the new right-of-way amounts. See Attachment 1 for the updated biological assessment.

Further archaeology was required on the west side of SR 159 because of the addition of the temporary right-of-way. David Moffat with the Office of Environmental Services archaeology section conducted the additional fieldwork. No additional affects were found.

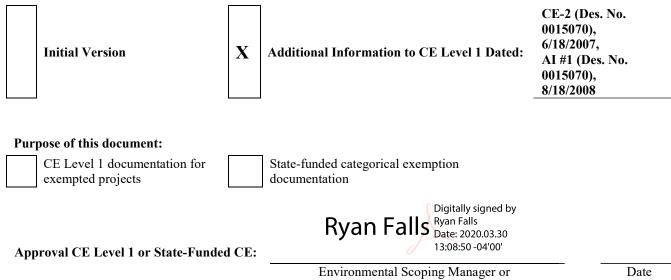
Section 106 coordination was completed with the State Historic Preservation Office (SHPO). After a 30-day review period, they agreed with the "no historic properties affected" finding of the INDOT Office of Environmental Services. See Attachment 2 for the letter from SHPO.

All permit conditions will have to be followed to minimize environmental impacts as stated in the Environmental Document.

AI Prepared by: Environmental/Scoping Engineer, Brittney Smith, E.I. Signature: <u>Bittnuy</u> Smith Date: <u>B/14/08</u>

Al Reviewed by: Environmental/Scoping Manager, Wayne Dittelberger, P.E. Signature: Wayne Dittelberger, Date: 8/18/09

CATEGORICAL EXCLUSION LEVEL 1 FORM



Environmental Policy Manager

PROJECT INFORM	ATION					
County, Route	Knox County, SR 159	Des Number	1700149			
Purpose and Need:	Need: The need for this project is due to the hydraulic inadequacy, and deterioration of the existing single-span prestressed 06350B; NBI 028050), as documented in the Indiana Dep Bridge Inspection Report, dated June 20, 2019. According length, longitudinal cracks are visible on the topside of the along underside joints between beams in a few local areas surface delamination is present along the full width at superstructure has longitudinal cracking, with efflorescen amounts of spalling are present on beams. The substructur timber planks for the wingwalls. The timber planks and wid channel at the bridge site has heavy aggregation/deposition a is not well aligned with the bridge opening. Continued dete lower facility performance and potential closure of the roady of the structure is required. Purpose: The purpose of the INDOT project is to maintain the crossi known as Tilley Ditch) for continued safe travel, and to crossing.	concrete box bea partment of Trans g to the inspection deck. Minor effi s. Approximately ends of the wea ice present in source vert lened caps are in p ilong the north abu prioration of the sta way, thus mainten	am bridge (159-42- sportation (INDOT) a report, several full lorescence is visible v 250 square feet of aring surface. The me cracks. Varying tical abutments with poor condition. The attment. The channel ructure will result in ance or replacement			
Project Description:		d on SR 159, 2.49 miles north of SR 67 (Appendix B, page 1). The total oximately 750 feet. The project is located in Section 5, Township 4 North, shington Township, Knox County, Indiana.				

	Evicting Conditions
	Existing Conditions: This section of SR 159 is classified as a Major Collector and consists of two 12-foot lanes with 2-foot shoulders. The road crosses over Wells Ditch via a prestressed concrete box beam bridge that is approximately 54 feet long and 28 feet wide (curb-to-curb) (Appendix B, pages 2 to 9). The roadway is surrounded by agricultural fields, tree lines, and a residential structure. The existing bridge has various deficiencies in regards to hydraulics, clear structure roadway, and general deterioration. Continued deterioration of the bridge will result in lower facility performance and present a potential travel hazard.
	Preferred Alternative: INDOT and the Federal Highway Administration (FHWA) intend to proceed with the following project. The preferred alternative includes removing the existing structure and replacing it with a single-span pre-cast reinforced concrete 3-sided box that is 50-foot long and 40-foot wide. Revetment riprap will be installed along both banks of the stream for the length of the bridge as scour protection. Guardrail will be replaced. Approach pavement will be replaced. Preliminary project plans are included in Appendix B (pages 10 to 22). The project limits have been constrained to the smallest area possible to minimize impacts to the environment. If required, stream impacts may be mitigated through the IDNR In-Lieu Fee Program. Replacing the existing structure will address the current structure deficiencies, therefore maintaining the ability for traffic to cross over Wells Ditch and maintaining the hydraulic function. This meets the purpose and need.
	The proposed maintenance of traffic (MOT) for the project is a full road closure of SR 159 with an official state detour route. Preliminary project plans are included in Appendix B, page 10. The closure will pose a temporary inconvenience to traveling motorists (including school buses and emergency services); however, no significant delays are anticipated, and all inconveniences will cease upon project completion. Utility coordination is being conducted by a consultant, HNTB.
	The new roadway surface will begin approximately 350 feet south and end approximately 350 feet north of the new bridge, which are logical termini for the project. This project demonstrates independent utility because it will improve the function of the structure as an independent project and does not depend on any other planned projects.
Other Alternatives Considered:	<u>Rehabilitating the Existing Structure:</u> Rehabilitating the existing bridge would address the deteriorating condition and hydraulic deficiencies, therefore ensuring future safe travel and hydraulic function, meeting the purpose and need. However, the bridge has deteriorated beyond the point of cost-effective rehabilitation, and would result in environmental impacts similar to replacement of the structure. Therefore, this alternative is not recommended.
	<u>Replacement with a 3-Sided Arch Top Structure:</u> Replacing the existing structure would address the deteriorating condition and hydraulic deficiencies, therefore ensuring future safe travel and hydraulic function, meeting the purpose and need. However, this specific replacement has similar environmental impacts but is not as cost-effective. Therefore, this alternative is not recommended.
	Replacement with a Single-span Prestressed Concrete HN 54x49 Bulb-Tee beam bridge with spill through integral abutments supported on piles: Replacing the existing structure would address the deteriorating condition and hydraulic deficiencies, therefore ensuring future safe travel and hydraulic function, meeting the purpose and need. However, this specific replacement would require channel clearing and would have higher long-term maintenance requirements, resulting in greater environmental impacts and higher costs. Therefore, this alternative is not recommended.

Junk

03/30/2020

Date:

	No Build: The no build alternative does not address the deteriorating condition and hydraulic deficiencies of the current structure. If no action is taken, the structure would continue to deteriorate and eventually become unsafe for travel and removed from service. This alternative does not meet the purpose and the need. Therefore, this alternative is not recommended.					
Project Termini:	The project is located on SR 159, approximately 2.49 miles north of SR 67.					
Funding Source(s):	X Federal X State Local Other Estimated Cost \$ 5,255,233					
Project Sponsor:	Indiana Department of TransportationProject Length750 feet					

Name and organization of CE Level 1 Preparer;

Virginia Flynn, Kaskaskia Engineering Group, LLC.

INDOT ES/District Env. Reviewer Signature:

	SCOPE OF THE PROPOSED ACTION						
Public Invol	Public Involvement*No: XYes:Possible:						
Comments:Notice of Entry letters were mailed to potentially affected property owners near the project area on June 14, 2019 notifying them about the project and that individuals responsible for land surveying and field activities may be seen in the area. A sample copy of the Notice of Entry letter is included in Appendix C, page 26.Comments:The project does not meet any of the conditions set by the current <i>Indiana Department of Transportation (INDOT) Public Involvement Manual</i> that require formal public involvement. Therefore, the project is not anticipated to cause any public controversy. This does not preclude the need for public involvement or public information meeting in the future.							
Right-of-wa	y (permanent and temporary, in acres)	No:		Yes:	X	Possible:	
Comments:The existing right-of-way (ROW) extends from edge of pavement to a maximum of 50 feet from roadway centerline west of SR 159 and is at the edge of pavement on the east side of SR 159. The project requires 0.47 acre of permanent ROW, primarily on the east side of the roadway (0.4 acre), for installation of riprap for scour protection, and expansion of grading limits. This land is currently agricultural land and maintained grass. No temporary right-of-way is required.If the scope of work or permanent or temporary right-of-way amounts change, the INDOT Environmental Services Division (ESD) and the INDOT District Environmental Section will be contacted immediately.							
Disruption t service)	o public facilities/services (such as schools, emergency	No:		Yes:	X	Possible:	
Comments: Based on a desktop review, a site visit on September 12, 2019 by Kaskaskia Engineering Group (KEG), the aerial map of the project area (Appendix B, page 1), Google Earth, and the Red Flag Investigation (RFI) report (Appendix E, pages 1 to 12), there are no public facilities within the 0.5 mile search radius. There are no public facilities within or adjacent to the project area. There is one school (North Knox Junior/Senior High School) located 1.35 miles north of the project. The main access from the south to the school is via SR 159.							

SCOPE OF THE PROPOSED ACTION						
	The MOT for the project will require a full closure of SR 159 with an official state detour route consisting of SR 67 and SR 58. Maintenance of traffic plans can be found in Appendix B (pages 13-14) for a total length of 17 miles. The official state detour route will take approximately 22 minutes.The road closure will take place when school is out of session to accommodate North Knox Junior/Senior High School and access to all properties will be maintained during construction. Therefore, no impacts are expected.					
	It is the responsibility of the project sponsor to notify school corporations and emergency services at least two weeks prior to any construction that would block or limit access.					
Involvement	Involvement with existing bridge(s) (Include structure number(s) No: Yes: X Possible:					
Comments: This project involves the bridge over Wells Ditch (159-42-06350B; NBI 028050), located on SR 159, 2.49 miles north of SR 67. The existing bridge is a prestressed concrete box beam bridge, 54 feet long and 28 feet wide. The bridge will be replaced with a single-span pre-cast reinforced concrete 3-sided box that is 50-foot long and 40-foot wide.						

* Limited public involvement, CE-1 level projects will typically have no public hearing opportunity offered.

INVOLVEMENT WITH RESOURCES							
Streams, Rivers, and Watercourses Impacted (linear feet) No: Yes: X Possible:							
Comments:	Based on a desktop review, a site visit on September 12, 20 (Appendix B, page 1), and the water resources map in the F rivers and streams located within the 0.5 mile search radius. to the project area. A <i>Waters of the U.S. Determination/Wet</i> and Waterway Permitting Office approved on December 6, the <i>Waters of the U.S. Determination/Wetland Delineatio</i> jurisdictional stream (Wells Ditch) is located within the Engineers (USACE) makes all final determinations regardin Wells Ditch is a perennial stream. Wells Ditch flows northwest of the project area. During a site visit conducte ordinary high water mark (OHWM) was observed that we deep. Wells Ditch has an upstream drainage area of two selength within the project area. Impacts are expected to this set Temporary and permanent impacts are expected to Water replacement of the bridge and the placement of riprap. The (0.04 acre) of permanent impacts are located of riprap. The (0.04 acre) of permanent impacts are located to Water and Management (IDEM) Section 401 Water Quality Certificati stream impacts, will be through the IDNR In-Lieu Fee Progr Early coordination letters were sent to USACE, U.S. Fish Indiana Department of Natural Resources, Division of Fish 2019. USACE did not respond to the early coordination le on November 6, 2019 included standard recommendations f 23). The IDEM auto-generated letter was signed on	RFI report (Apper There is one state (and Delineation 2019. Please r in Report. It we investigated are g jurisdiction. into Maria Created as approximatel square miles and tream and are di rs of the U.S se ere will be appro- of temporary im d an Indiana I on will be requi- tam. and Wildlife Se in and Wildlife (tter. The USFW for natural resources	endix E, page ream present on Report was refer to Apper vas determine ea. The U.S eek approxin r 12, 2019 by ly 15 feet wi d is approxin iscussed below streams (Wel roximately 91 pacts. Due t Department of ired. Mitigati Service (USF (IDNR-DFW) WS early cool arces (Append	 7), there are four within or adjacent within or adjacent is INDOT Ecology dix F, page 2 for ed that one likely. Army Corps of a the edge and 18 inches with the edge and 18 inches hately 130 feet in w. 1s Ditch), due to linear feet (LFT) the impacts to a of Environmental on, if required for WS), IDEM, and on November 6, dination response lix C, pages 22 to 			

Form Version: June 2013 Attachment 1 Page **4**

INVOLVEMENT WITH RESOURCES								
	recommendations (Appendix C, pages 7 to 14). In a December 6, 2019 early coordination response, the IDNR-DFW provided a list of recommendations for consideration to minimize impacts to fish, wildlife, and botanical resources to the greatest extent possible and compensate for the impacts (Appendix C, pages 17 to 19). The applicable recommendations are included in the Environmental Commitments section of this CE document.							
Wetlands (ac	cres)	No: X	Yes:	Possible:				
	Based on a review of the National Wetlands Inventory (NWI) online mapper (<u>https://www.fws.gov/wetlands/data/Mapper.html</u>), a site visit on September 12, 2019 by KEG, the USGS topographic map (Appendix B, pages 1), and the RFI report (Appendix E, pages 1 to 12), there are eight wetlands mapped within the 0.5 mile search radius. No wetlands are present within or adjacent to the project area, therefore, no impacts are expected.							
Comments:	A Waters of the U.S. Determination/Wetland Delineation Permitting Office approved on December 6, 2019. Please re U.S. Determination/Wetland Delineation Report. It was of within the project area. The USACE makes all final determined	efer to Appendix determined that	F, page 2 for t there are no v	the <i>Waters of the</i> wetlands located				
	Early coordination letters were sent to USACE, USFWS, IDEM, and IDNR-DFW on November 6, 20 The USACE did not respond to the early coordination letter. The USFWS early coordination response November 6, 2019 included standard recommendations for natural resources (Appendix C, pages 2 23). An auto-generated letter from IDEM was signed on February 21, 2020 and contained var recommendations (Appendix C, pages 7 to 14). The IDNR-DFW early coordination response December 6, 2019 include recommendations to minimize impacts to fish, wildlife, and botanical resou (Appendix C, pages 17 to 19). All applicable recommendations are included in the Environme Commitments section of this CE document.							
Disturbance	of Terrestrial Habitat (acres)	No:	Yes: X	Possible:				
Comments:	e of Terrestrial Habitat (acres)No:Yes: XPossible:Based on a desktop review, a site visit on September 12, 2019 by KEG, and the aerial map of the project area (Appendix B, page 1), open agricultural fields and maintained turf grass areas surround the project area, with forested acreage to the east along Wells Ditch. The roadside slopes contain mowed grass. Dominant vegetation within the project area included silver maple (<i>Acer saccharinum</i>), giant ragweed (<i>Ambrosia trifida</i>), Johnson grass (<i>Sorghum halepense</i>), reed canary grass (<i>Phalaris arundinacea</i>), green foxtail (<i>Setaria viridis</i>), Virginia wild rye (<i>Elymus virginicus</i>), common milkweed (<i>Asclepias syriaca</i>), and barnyard grass (<i>Echinochloa crus-gallii</i>). Soil and associated vegetation will be disturbed due to grading of side slopes, the installation of the structure, and work around the structure (approximately 0.47 acres). Additionally, four (4) trees will be removed, outside the active season for bats. Avoidance alternatives would not be practical as project limits have been constrained to the smallest area possible to complete the project. Mitigation is not anticipated for tree removal.Early coordination letters were sent to USFWS, IDEM, and IDNR-DFW on November 6, 2019. The USFWS early coordination response on November 6, 2019 included standard recommendations for natural resources (Appendix C, pages 22 to 23). The IDEM auto-generated letter was signed on February 21, 2020 and contained standard recommendations (Appendix C, pages 7 to 14). The IDNR-DFW early coordination response on December 6, 2019 include recommendations to minimize impacts to fish, wildlife, and botanical resources (Appendix C, pages 17 to 19). All applicable recommendations are included in the Environmental Commitments section of this CE document.							

INVOLVEMENT WITH RESOURCES								
Karst FeaturesNo:XYes:Possible:								
Comments:	nents: Based on a desktop review, the project is located outside the designated karst region of Indiana as outlined in the October 13, 1993 Memorandum of Understanding (MOU). According to the topo map of the project area (Appendix B, page 1), and the RFI report (Appendix E, pages 1 to 12), there are no karst features identified within or adjacent to the project area. In the early coordination response, the Indiana Geological Survey (IGS) did not indicate that karst features exist in the project area (Appendix C, pages 4 to 6). The report also indicated: potential mine subsidence, high liquefaction potential, high potential bedrock resource, and low potential sand and gravel resource. The following active or abandoned mineral resources extraction sites are present within 0.5 mile of the project area: petroleum exploration wells, underground coal mines, and surface coal mines. Response from IGS has been communicated with the designer on February 26, 2020. No impacts are expected.							
Threatened	and Endangered Species	No:		Yes:	Possible: X			
Comments:	Based on a desktop review and the RFI report (Append December 20, 2019, the IDNR Knox County Endangered, been checked and is included in Appendix E, pages 10 to 12 federal and state identified ETR species located within the coordination response letter dated December 6, 2019 (App Program's Database has been checked and no plant or anim- endangered, or rare have been reported to occur in the vicini Indiana Bat and Northern Long-Eared Bat: Project information was submitted through the USFWS' (IPaC) portal, and an official species list was generated (within range of the federally endangered Indiana bat (<i>Myoti</i> long-eared bat (NLEB) (<i>Myotis septentronalis</i>). No addition project area other than the Indiana bat and northern long-ear The project qualifies for the <i>Range-wide Programmatic I</i> <i>northern long-eared bat (NLEB)</i> , dated May 2016 (revis Railroad Administration (FRA), Federal Transit Adm determination key was completed on November 8, 2019, ar was found to "may affect, but not likely to adversely affec reviewed and verified the effect finding on November 8, finding (Appendix C, pages 35 to 49). No response was re period; therefore, it was concluded they concur with the (AMMs) are included as firm commitments in the Environm Migratory Birds: Structure 159-42-06350B, located 2.49 miles north of SR (bird species protected under the Migratory Bird Treaty Act Avoidance and minimization measures must be implement season. Nests without eggs or young should be removed season (September 8 - April 30) and during the nesting seas eggs or young cannot be removed or disturbed during the with eggs or young should be screened or buffered from procedures are outlined in the "Potential Migratory Bird G firm commitment is included in the <i>Environmental Committr</i> This precludes the need for further consultation on this	Threate Threate Threate Threate The hi county. endix C, al species ity of this s Inform Appendix s sodalis hal species to ad species al species al species to ad species to ad species al species to ad species to add to add to add to add to add to add to add to add to add to add to add to	ned and ghlight Acco pages s listed s project nation fa x C, pa) and the s were <i>Consul</i> ary 20 n (FTA on the ndiana had require to m US Avoid mmitm hown e) during to the p constru- gegs or season of constru- ure Un this doc	d Rare (ETR) ed species on tr rding to the II 17 to 19), the as state or fede t. For Planning a ges 27 to 32) he federally thr found within of <i>tation for the</i> 18), between A), and USF responses provo bat and/or the ested USFWS FWS within the ance and Miti- ents section of vidence of use g the June 20, start of and du- ruction during young are pre- (May 1 - Septi- ction. Details ique Special Four-	Species List has he list reflect the DNR-DFW early Natural Heritage erally threatened, and Consultation The project is eatened northern or adjacent to the <i>Indiana bat and</i> FHWA, Federal WS. An effect rided, the project NLEB. INDOT 's review of the ie 14-day review gation Measures this document. (i.e. nests) by a 2019 inspection. ring the nesting the non-nesting sent. Nests with ember 7). Nests of the required provision." This			

Form Version: June 2013 Attachment 1 Page 6

INVOLVEMENT WITH RESOURCES									
	Endangered Species Act, as amended. If new information on endangered species at the site becomes available, or if project plans are changed, USFWS will be contacted for consultation.								
Drinking Wa	ater Resources	No: Y	X	Yes:	Possible:				
Comments:	 Sole Source Aquifer: The project is located in Knox County, which is not located within the area of the St. Joseph Sole Source Aquifer, the only legally designated sole source aquifer in the state of Indiana. Therefore, the FHWA/EPA Sole Source Aquifer Memorandum of Understanding (MOU) is not applicable to this project. Therefore, a detailed groundwater assessment is not needed and no impacts are expected. Wellhead Protection Area and Source Water: The Indiana Department of Environmental Management's Wellhead Proximity Determinator website (http://www.in.gov/idem/cleanwater/pages/wellhead/) was accessed on November 4, 2019 by KEG. This project is located within a Wellhead Protection Area. In an early coordination response letter dated November 27, 2019, IDEM stated the project is located within a Wellhead Protection Area (Appendix C, page 15). An early coordination letter was sent to the Freelandville Water Association on December 2, 2019. No response was received. This project will not adversely impact the wellhead protection area as all fuel storage and/or hazardous materials are properly stored and used. Fuel and other chemical storage at the site would be equipped with secondary containment and spill prevention protocols followed. If a spill of petroleum or hazardous material occurs at the site, the contractor should report this to the authorities (911) immediately so that the water department can be involved to assure appropriate cleanup response. Water Wells: The Indiana Department of Natural Resources Water Well Record Database website (https://www.in.gov/Mfr/water/3595.htm) was accessed on November 4, 2019 by KEG. No wells are located near this project. Therefore, no impacts are expected. Urban Area Boundary: Based on a desktop review of the INDOT MS4 website (https://entapps.indot.in.gov/MS4/) by KEG on November 4, 2019, and the RFI report; this project is not located in an Urban Area Boundary location. No impacts are expected. Pu								
Flood Plains	(note transverse or longitudinal impact)	No:		Yes: X	Possible:				
Comments: This project qualifies as a Category 3 per the INDOT CE Manual, which states the modifications to drainage structures included in this project will result in an insubstantial change in their capacity to carry flood water. This change could cause a minimal increase in flood heights and flood limits. These minimal increases will not result in any substantial adverse impacts on the natural and beneficial floodplain values; they will not result in substantial change in flood risks or damage; and they do not have substantial potential for interruption or termination of emergency service or emergency routes; therefore, it has been determined that this encroachment is not substantial.									

INVOLVEMENT WITH RESOURCES						
Farmland (a	Farmland (acres)No:XYes:Possible:					
Comments: Based on a desktop review, a site visit on September 12, 2019 by KEG, and the aerial map of the project area (Appendix B, page 1), the project will convert 0.47 acre of farmland as defined by the Farmland Protection Policy Act. An early coordination letter was sent on November 6, 2019 to Natural Resources Conservation Service (NRCS). Coordination with NRCS resulted in a score of 155 on the NRCS-AD- 1006 Form (Appendix C, page 25). NRCS's threshold score for significant impacts to farmland that result in the consideration of alternatives is 160. Since this project score is less than the threshold, no significant loss of prime, unique, statewide, or local important farmland will result from this project. No alternatives other than those previously discussed in this document will be investigated without reevaluating impacts to prime farmland.						
Cultural Res	sources	No:	X	Yes:	Possible:	
Comments: On January 17, 2020 the INDOT Cultural Resources Office (CRO) determined that this project falls within the guidelines of Category B, Type 12 under the Minor Projects Programmatic Agreement (Appendix D, pages 1 to 5). Category B, Type 12 covers replacement, widening, or raising the elevation of the superstructure on existing bridges, and bridge replacement projects. The project area was studied for archaeological resources in 2007 and 2008. A records check found no new archaeological sites or reconnaissance surveys conducted within or adjacent to the current project; therefore, no new archaeological investigation was required for the project. No further coordination is required. This completes the Section 106 process and the responsibilities of the FHWA under Section 106 have been fulfilled.						
Section 4(f)	and Section 6(f) Resources	No:	X	Yes:	Possible:	
Comments:Its.Its.Its.Section 4(f) and C(f) the U.S. Department of Transportation Act of 1966 prohibits the use of certain public and historic lands for federally funded transportation facilities unless there is no feasible and prudent alternative. The law applies to significant publicly owned parks, recreation areas, wildlife/waterfowl refuges, and NRHP eligible or listed historic properties regardless of ownership. Lands subject to this law are considered Section 4(f) resources.Based on a desktop review, a site visit on September 12, 2019 by KEG, the aerial map of the project area (Appendix B, page 1), and the RFI report (Appendix E, pages 1 to 12), there are no Section 4(f) resources located within 0.5 mile search radius. There are no Section 4(f) resources within or adjacent to the project area. Therefore, no use is expected.Section 6(f): The U.S. Land and Water Conservation Fund Act of 1965 established the Land and Water Conservation Fund (LWCF), which was created to preserve, develop, and assure accessibility to outdoor recreation resources. Section 6(f) of this Act prohibits conversion of lands purchased with LWCF monies to a non- recreation use.A review of 6(f) properties on the Land and Water Conservation Fund (LWCF) website at https://www.lwcfcoalition.com/tools revealed a total of four properties in Knox County (Appendix H, page 1). None of these properties are located within or adjacent to the project area. Therefore, there will be no impacts to 6(f) resources as a result of this project.						

INVOLVEMENT WITH RESOURCES							
Air Quality	y Impacts No: X Yes: Possible:						
Comments:	 STIP/TIP: This project is included in the Fiscal Year (FY) 2020-2024 Statewide Transportation Improvement Program (STIP) (Appendix G, page 1). Knox County is not located within a Metropolitan Planning Organization. Attainment Status: This project is located in Knox County, which is currently in attainment for all criteria pollutants according to IDEM. Therefore, the conformity procedures of 40 CFR Part 93 do not apply. MSAT: This project is of a type qualifying as a categorical exclusion (Group 1) under 23 CFR 771.117(c), or exempt under the Clean Air Act conformity rule under 40 CFR 93.126, and as such, a Mobile Source Air Toxics analysis is not required. 						
Community/	Economic Impacts	No: Y	K	Yes:	Possible:		
Comments:	Indirect and Cumulative Impacts: Indirect impacts are effects which are caused by the action and are later in time or farther removed in distance, but are still reasonably foreseeable. Indirect effects may include growth inducing effects and other effects related to induced changes in the pattern of land use, population density, or growth rate. Cumulative impacts affect the environment which result from the incremental impact of the action when added to other past, present, and reasonably foreseeable future actions regardless of what agency or person undertakes such actions. s: No indirect impacts orcumulative impacts are expected as the project result will not differ substantially from the pre-project existing conditions. The overall use of the surrounding land and bridge will remain the same upon completion of the project. Environmental Justice (EJ): Under FHWA Order 6640.23A, FHWA and the project sponsor, as a recipient of funding from FHWA, are responsible to ensure that their programs, policies, and activities do not have a disproportionately high and adverse effect on minority or low-income populations. This project will have no relocations and will require less than 0.5 acre of additional permanent right-of-way; therefore, an EJ analysis is not required per the current INDOT Categorical Exclusion Manual.						
Hazardous N	Aaterials	No:	X	Yes:	Possible:		
Comments:	Based on a review of GIS and available public records, a RFI was completed on December 20, 2019 by KEG (Appendix E, pages 1 to 12). One NPDES Facility and two NPDES pipes are located within 0.5 mile of the project area, and none are located within the project area; however, no hazmat sites were identified in or within 0.5 mile of the project area that will impact the project. The NPDES facility is located approximately 0.12 mile from the project area. The nearest NPDES Pipe Location is located 0.13 mile from the project area. No impacts are expected. Further investigation for hazardous material concerns is not required at this time.						

INVOLVEMENT WITH RESOURCES

Permits		No:	Yes:	X	Possible:
Comments:	An IDEM 401 and USACE 404 Nationwide Permit wi Waterway Permitting has determined this project would qua project will not require completion of an IDNR Construction Applicable recommendations provided by IDEM, USAC Environmental Commitments section of this document. conditions of the permit will be requirements of the project a It is the responsibility of the project sponsor to identify and o	lify for a rural b i in a Floodway E, USFWS, an If permits ar and will superse	oridge e: (CIF) p nd IDN e found de these	xemptio ermit. R are l to be recom	included in the necessary, the

ENVIRONMENTAL COMMITMENTS:

Firm:

- 1. If the scope of work or permanent or temporary right-of-way amounts change, the INDOT Environmental Services Division (ESD) and the INDOT District Environmental Section will be contacted immediately. (INDOT ESD and INDOT District)
- 2. It is the responsibility of the project sponsor to notify school corporations and emergency services at least two weeks prior to any construction that would block or limit access. (INDOT ESD)
- 3. The road closure will take place when school is out of session to accommodate North Knox Junior/Senior High School. (INDOT ESD)
- 4. Any work in a wetland area within right-of-way or in borrow/waste areas is prohibited unless specifically allowed in the U.S. Army Corps of Engineers permit. (INDOT ESD)
- 5. General AMM 1. Ensure all operators, employees, and contractors working in areas of known or presumed bat habitat are aware of all FHWA/FRA/FTA (Transportation Agencies) environmental commitments, including all applicable AMMs. (USFWS)
- 6. Lighting AMM 1. Direct temporary lighting away from suitable habitat during the active season. (USFWS)
- 7. Tree Removal AMM 1. Modify all phases/aspects of the project (e.g., temporary work areas, alignments) to avoid tree removal. (USFWS)
- 8. Tree Removal AMM 2. Apply time of year restrictions for tree removal when bats are not likely to be present, or limit tree removal to 10 or fewer trees per project at any time of year within 100 feet of existing road/rail surface and **outside of documented** roosting/foraging habitat or travel corridors; visual emergence survey must be conducted with <u>no bats observed</u>. (USFWS)
- 9. Tree Removal AMM 3. Ensure tree removal is limited to that specified in project plans and ensure that contractors understand clearing limit and how they are marked in the field (e.g., install bright colored flagging/fencing prior to any tree clearing to ensure contractors stay within clearing limits). (USFWS)
- 10. Tree Removal AMM 4. Do not remove **documented** Indiana bat or NLEB roosts that are still suitable for roosting, or trees within 0.25 miles of roosts, or **documented** foraging habitat any time of year. (USFWS)
- 11. A USFWS Bridge/Structure Assessment shall take place no earlier than two (2) years prior to the start of construction. If construction will begin after September 12, 2021, an inspection of the structure by a qualified individual, must be performed. Inspection of the structure should check for presence of bats/bat indicators and/or presence of birds. The results of the inspection must indicate no signs of bats or birds. If signs of bats or birds are documented during this inspection, the INDOT District Environmental Manager must be contacted immediately. (INDOT ES)
- 12. Structure 159-42-06350B, located 2.49 miles north of SR 67, has shown evidence of use (i.e. nests) by a bird species protected under the Migratory Bird Treaty Act (MBTA) during the June 20, 2019 inspection. Avoidance and minimization measures must be implemented prior to the start of and during the nesting season. Nests without eggs or young should be removed prior to construction during the non-nesting season (September 8 April 30) and during the nesting season if no eggs or young are present. Nests with eggs or young cannot be removed or disturbed during the nesting season (May 1 September 7). Nests with eggs or young should be

ENVIRONMENTAL COMMITMENTS:

screened or buffered from active construction. Details of the required procedures are outlined in the "Potential Migratory Bird on Structure Unique Special Provision." This firm commitment is included in the *Environmental Commitments* of this document.

For Further Consideration:

- 1. If box or pipe culverts are used, the bottoms should be buried a minimum of 6 inches (or 20 percent of the culvert height/pipe diameter, whichever is greater up to a maximum of 2 feet) below the stream bed elevation to allow a natural streambed to form within or under the crossing structure. Crossing should: span the entire channel width (a minimum of 1.2 times the OHWM width); maintain the natural stream substrate within the structure; have a minimum openness ratio (height x width / length) of 0.25; and have stream depth, channel width, and water velocities during low-flow conditions that are approximately to those in the natural stream channel. Banklines should be restored within box and pipe structures to allow for wildlife passage above the ordinary high water mark. (IDNR-DFW)
- 2. The new, replacement, or rehabbed structure, and any bank stabilization under the structure, should not create conditions that area less favorable for wildlife passage under the structure compared to current conditions. A level area of natural ground under the structure is ideal for wildlife passage. If channel clearing will result in a flat bench area above the normal water level under the structure, this area should allow wildlife passage and should remain free of riprap and other similar materials that can impair wildlife passage. (IDNR-DFW)
- 3. Minimize the use of riprap and use alternative erosion protection materials whenever possible. Riprap must not be placed in the active thalweg channel or placed in the streambed in a manner that precludes fish or aquatic organism passage (riprap must not be placed above the existing streambed elevation). When riprap must be used, IDNR-DFW recommend placing only enough riprap to provide stream bank toe protection, such as from the toe of the bank up to the OHWM. The banks above the OHWM must be restored, stabilized, and revegetated using geotextiles and a mixture of grasses, sedges, wildflowers, shrubs, and trees native to the area and specifically for stream bank/floodway stabilization purposed as soon as possible upon completion. (IDNR-DFW)
- 4. While hard armoring alone (e.g. riprap or glacial stone) may be needed in certain instances, soft armoring and bioengineering techniques should be considered first. In many instances, one or more methods are necessary to increase the likelihood of vegetation establishment. Combining vegetation with most bank stabilization methods can provide additional bank protection and help reduce impacts upon fish and wildlife. If hard armoring is needed, wildlife passage can be facilitated by using a smooth-surfaced armoring material instead of riprap, such as articulated concrete block mats, fabric-formed concrete mats, or other similar smooth-surfaced material. (IDNR-DFW)
- 5. Impacts to non-wetland forest of one (1) acre or more should be mitigated at a minimum 2:1 ratio. If less than one acre of non-wetland forest is removed in a rural setting, replacement should be at a 1:1 ratio based on area. Impacts to non-wetland forest under one (1) acre in an urban setting should be mitigated by planting five trees, at least 2 inches in diameter-at-breast height (dbh), for each tree which is removed that is 10 inches deb or greater (5:1 mitigation based on the number of large trees). (IDNR-DFW)
- Do not cut any trees suitable for Indiana bat or Northern Long-eared bat roosting (greater than 5 inches dbh, living or dead, with loose hanging bark, or with cracks, crevices, or cavities) from April 1 through September 30. (IDNR-DFW)
- 7. Do not excavate in the low flow area except for the placement of piers, foundations, and riprap, or removal of the old structure (IDNR-DFW)
- 8. Do not construct any temporary runarounds, access bridges, causeways, cofferdams, diversions, or pumparounds. (IDNR-DFW)
- 9. Use minimum average 6 inch graded riprap stone extended below the normal water level to provide habitat for aquatic organisms in the voids. (IDNR-DFW)
- 10. Plant native hardwood trees along the top of the bank and right-of-way to replace vegetation destroyed during construction. (IDNR-DFW)
- 11. Restrict below low-water work in streams to placement of culverts, piers, pilings and/or footings, shaping of the spill slopes around the bridge abutments, and placement of riprap. (USFWS)
- 12. Culverts should span the active stream channel, should be either embedded or a 3-sided or open-arch culvert, and be installed where practicable on an essentially flat slope. When an open-bottomed culvert or arch is used in a stream, which has a good natural bottom substrate, such as gravel, cobbles and boulders, the existing substrate should be left undisturbed beneath the culvert to provide natural habitat for the aquatic community. (USFWS)

ENVIRONMENTAL COMMITMENTS:

- 13. Minimize the extent of hard armor (riprap) in bank stabilization by using bioengineering techniques whenever possible. If riprap is utilized for bank stabilization, extend it below low-water elevation to provide aquatic habitat. (USFWS)
- 14. Avoid all work within the inundated part of the stream channel (in perennial streams and larger intermittent streams) during the fish spawning season (April 1 through June 30), except for work within sealed structures such as caissons or cofferdams that were installed prior to the spawning season. No equipment shall be operated below OHWM during this time unless the machinery is within the caissons or on the cofferdams. (USWFS)
- 15. Evaluate wildlife crossings under the bridge/culverts projects in appropriate situations. Suitable crossings include flat areas below bridge abutments with suitable ground cover, high water shelves in culverts, amphibian tunnels and diversion fencing. (USFWS)

THE CATEGORICAL EXCLUSION CANNOT BE PROCESSED AS A LEVEL ONE IF YES IS SELECTED FOR ANY OF THE FOLLOWING ITEMS*:

Formal noise analysis required?	No: X	Yes:
Environmental Justice analysis required?	No: X	Yes:
Right-of-Way acquisition greater than 0.5 acre?	No: X	Yes:
Relocation of residences/businesses/etc.?	No: X	Yes:
Added through-traffic lanes?	No: X	Yes:
Facility on new location or realignment?	No: X	Yes:
Permanent alteration of local traffic pattern?	No: X	Yes:
Section 4(f) and Section 6(f) resource impacts?	No: X	Yes:
Sole Source Aquifer Groundwater Assessment required?	No: X	Yes:
Is the project "Likely to Adversely Affect" Threatened and Endangered Species?	No: X	Yes:
Stream impacts greater than 300 linear feet, or work beyond 75 feet from pavement?	No: X	Yes:
Wetland impacts greater than 0.1 acre?	No: X	Yes:
Does the project have historic bridge involvement, or a Section 106 finding of No Adverse Effect / Adverse Effect?	No: X	Yes:
* Plags note this table is not applicable for state funded CF's		

* Please note, this table is not applicable for state funded CE's.

Appendix A of the AI approved March 30, 2020

Categorical Exclusion Level Thresholds

	РСЕ	Level 1	Level 2	Level 3	Level 4 ¹
Section 106	Falls within guidelines of Minor Projects PA	"No Historic Properties Affected"	"No Adverse Effect"	-	"Adverse Effect" Or Historic Bridge involvement ²
Stream Impacts	No construction in waterways or water bodies	< 300 linear feet of stream impacts	\geq 300 linear feet of stream impacts	-	Individual 404 Permit
Wetland Impacts	No adverse impacts to wetlands	< 0.1 acre	-	< 1 acre	≥ 1 acre
Right-of-way ³	Property acquisition for preservation only or none	< 0.5 acre	≥ 0.5 acre	-	-
Relocations	None	-	-	< 5	≥ 5
Threatened/Endangered Species (Species Specific Programmatic for Indiana bat & northern long eared bat)	"No Effect", "Not likely to Adversely Affect" (Without AMMs ⁴ or with AMMs required for all projects ⁵)	"Not likely to Adversely Affect" (With any other AMMs)	-	"Likely to Adversely Affect"	Project does not fall under Species Specific Programmatic
Threatened/Endangered Species (Any other species)	Falls within guidelines of USFWS 2013 Interim Policy	"No Effect", ""Not likely to Adversely Affect"	-	-	"Likely to Adversely Affect"
Environmental Justice	No (disproportionately) (high and adverse) (impacts)	-	-	-	Potential ⁶
Sole Source Aquifer	Detailed Assessment Not Required	-	-	-	Detailed Assessment
Floodplain	No Substantial (Impacts)	-	-	-	Substantial Impacts
Coastal Zone Consistency	Consistent	-	-	-	Not Consistent
National Wild and Scenic River	Not Present	-	-	-	Present
New Alignment	None	-	-	-	Any
Section 4(f) Impacts	None	-	-	-	Any
Section 6(f) Impacts	None	-	-	-	Any
Added Through Lane	None	-	-	_	Any
Permanent Traffic Alteration	None	-	-	_	Any
Coast Guard Permit	None	-	-	-	Any
Noise Analysis Required	No	-	-	-	Yes
Air Quality Analysis Required	No	-	-		Yes ⁷
Approval Level	Concurrence by INDOT District				
 District Env. Supervisor Env. Services Division FHWA 	Environmental or Environmental Services	Yes	Yes	Yes Yes	Yes Yes Yes

¹Coordinate with INDOT Environmental Services. INDOT will then coordinate with the appropriate FHWA Environmental Specialist.

²Any involvement with a bridge processed under the Historic Bridge Programmatic Agreement.

³Permanent and/or temporary right-of-way.

⁴AMMs = Avoidance and Mitigation Measures.

⁵AMMs determined by the IPAC decision key to be needed that are listed in the USFWS User's Guide for the Range-wide Programmatic Consultation for Indiana bat and Northern long agreed bat as "required for all projects"

for Indiana bat and Northern long-eared bat as "required for all projects". ⁶Potential for causing a disproportionately high and adverse impact.

⁷Hot Spot Analysis and/or MSAT Quantitative Emission Analysis.

*Substantial public or agency controversy may require a higher-level NEPA document.

Indiana Department of Transportation								
County Knox	Route	SR 159	Des. No. 0015070	Project No.	STP-4942			

FHWA-Indiana Environmental Document CATEGORICAL EXCLUSION DOCUMENT FORM GENERAL PROJECT INFORMATION

Road No./County:

SR 159 / Knox County

0015070

Designation Number:

Project Description/Termini:

Bridge Over Wells Ditch, 2.49 miles North of SR 67

Document Approval

After completing this form, I conclude that this project qualifies for the following type of Categorical Exclusion (FHWA must review/approve if Level 4 CE):

х	Categorical Exclusion, Level 2 – The proposed action meets the criteria for Categorical Exclusion Manual Level 2 - table 1, CE Level Thresholds. Additional research and documentation is necessary to determine the effects on the environment. Categorical Exclusion Form to be prepared. Projects that do not meet the criteria for CE Level 2 shall be processed at the appropriate higher level. Required Signatories: ESM, District Planning Director (DPD).
	Categorical Exclusion, Level 3 – The proposed action meets the criteria for Categorical Exclusion Manual Level 3 - table 1, CE Level Thresholds. Additional research and documentation is necessary to determine the effects on the environment. Categorical Exclusion Form to be prepared. Projects that do not meet the criteria for CE Level 31 shall be processed at the appropriate higher level. Required Signatories: ESM, DPD, OES.
	Categorical Exclusion, Level 4 – The proposed action meets the criteria for Categorical Exclusion Manual Level 4 - table 1, CE Level Thresholds. Additional research and documentation is necessary to determine the effects on the environment. Categorical Exclusion Form to be prepared. Projects that do not meet the criteria for CE Level 4 shall be processed at the appropriate higher level. Required Signatories: ESM, DPD, OES, FHWA.
	Environmental Assessment (EA) – EAs require a separate FONSI. Additional research and documentation is necessary to determine the effects on the environment.
Approval (Very Dittelberge 6/18/07 Cerry 6/18/07 ESM Signature Date Date Dete

OES Signature	Date	FHWA Signature	Date			
Note: Do not approve until after Section 106 public involvement and all other environmental requirements have been satisfied.						
Name and organization of CE Preparer: BUHN	ey Smi	<u>th, INDOT</u>				

This is page 1 of 18, which is part of:

SR 159 Bridge over Wells Ditch, Des # 0015070

6/13/07

Form version: March 200	7
Attachment 2	

Date:

					Indi	ana De	epartm	ent of Tra	nsportatio	n	
			County	Knox	Ro	ute <u>s</u>	R 159	Des. No.	0015070	Project No.	STP-4942
			ł		ang tanàn ang taon Taona ang taona ang ta			da ka sa	an Taona Maria		
					·						
		1 5 - 1 - 1	ء مراجع مريد مري				· .			1. J. I.	n an tha Mhaire an se
				1949 - 1949 1949 - 1949 1949 - 1949			i de pri			la parte de la companya	
		1		· •					· · · · · ·		
		1				м 2011 г. 1.		e Agentadores Agentadores	. * .		
			e a ser en	an tha an	ан сайта. Ал сайта с		e e tra		e din.		da an an an an an an An an an an an an an An an an an
			All and the		$(1, 5, \dots, 1)$	1.11	and the second	1.000	1940 - E.	a de la composition d	
			的机构的	e de la de	and the second	$\{ i_1, \ldots, i_n \}$. v	1	e na start in		
		•	n geografieren.		:	ty inte					
			l Av	Alara da Alara Alara	tana ang tanàn ang taona 2014. Ny kaodim-paositra dia kaominina dia kaominina dia kaominina dia kaominina dia kaominina dia kaominina dia kaomi	- 1	11. ⁴¹		e state	er All Arres	: :
					$1, N \in \{1, 2, 8\}$	1.1	n an sa Ta			a an an an an an Arthreachan an an An an Antara an Arthreac An an Antara an	· · · · · · · · · · · · · · · · · · ·
		. :			in in the States and the				14 - 14 14 - 14	ala ana sa ala Arta a ala Arta	
andar Maria Maria ang kanalang ang kana	andar Arabian and an		n an	• •		: 		ν 			
					· · ·	۰ ۲۰۰۰ ۲۰					a Alas ang
			5. J. D. D.		•••••••••••••••••••••••••••••••••••••••		м				1
									. •	,	e e e e

	Indi	ana Departm	ent of Tra	ansporta	ntion		
County Know	Roi	ute SR 159	_ Des. No.	0015070	Project N	o. <u>STP-4942</u>	_
<u>Part I - Genera</u>	al Project I	dentificatio	<u>n, Desc</u>	ription,	and Desig	n Informati	ion
Sponsor of the Project: Local Name of the Facility:	INDOT SR 159		··· ·	· · · · · · · · · · · · · · · · · · ·	INDOT District:	Vincennes	
Funding Source: X Fe	deral X State	e 🔄 Local	Privat	e		angabat selem pala ang	
PROJECT DESCRIPTIC	N (PREFERRE	D ALTERNATIV	E):				
County: Municipality:	Knox Freelandvill	e					
Limits of Proposed Work: Total Work Length:		n, 2.49 miles North mi	of SR 67				
Is an Interchange Modificati If yes, when did FHWA grar				JS) required	Yes ¹ Date:	No	
If an IMS or IJS is required; approval of the IMS/IJS.	a copy of the appl	roved CE docume	nt must be su	ıbmitted to F	∃HWA with a requ	est for final	
n the Remarks box below, de discussion of logical termini.	Discuss any majo						
deficiencies if these are issue The bridge replacement p miles North of SR 67 in K currently hydraulically ina existing R/W width along acres of Permanent R/W replaced with a new struct	project is located nox County at F dequate. The si SR 159 is indic and 0.07 acres	RP 2+49. The pro ite experiences r ated as 45 feet e of Temporary R/	oject lies wil oad overflov ach side of W be taken	hin the Vir w during 2 center line . The exist	ncennes District. 5 year storm eve 9. The project will 1 ing bridge will be	The bridge is ents. The total I require 1.195 e removed and	
across the structure.							
· ·							
		an a				lah wasin si di di Masari kacin	1
		te est			na di Santa Santa Sa Nga Santa Santa Nga Santa Santa	a an	- -

This is page 3 of 18, which is part of: <u>SR 159 Bridge over Wells Ditch, Des # 0015070</u>

6/13/07 Date:

•		mulana	Departi	nent of Transportation		
	County Knox	Route	SR 159	Des. No. 0015070	Project No.	STP-4942

<i>Describ</i> The p deteri	POSE AND NEED FOR THE PL e the problem that the project will a roject need is primarily due to it oration of selected elements of s. The timber wingwalls are cru	address. ts hydraulic inade the structure. Th	e site experience	s road overflow o	luring 25 y	ear storm
	urpose of the project is to provi ulics and suitable clear roadwa			dequate structur	and a second	-
		 		1		۰۰. ۱۹۰۰ - ۱۹۰۹ ۲۹
					an an Maria an an	an a
			1999 - A.	. • • • · · ·	· ·	tals i i i i
			· .		÷ + 2	

OTHER ALTERNATIVES CONSIDERED:

Describe alternatives considered, including the Do-Nothing Alternative and an explanation of why each non-preferred alternative was not selected.

Do-Nothing Alternative; not selected due to the fact that the bridge is detenorating and needs to be replaced for the traveling public's safety.

The Do Nothing Alternative is not feasible, prudent or practicable because (Mark all that apply):

It would not correct existing capacity deficiencies;

It would not correct existing safety hazards;

It would not correct the existing roadway geometric deficiencies:

It would not correct existing deteriorated conditions and maintenance problems, or

It would result in serious impacts to the motoring public and general welfare of the economy.

Other (Describe)

This is page 4 of 18, which is part of:

SR 159 Bridge over Wells Ditch, Des # 0015070

Date: 6/13/07

X X

Х

Х

ROADWAY CHARACT	ER:					
			and the second			
Functional Classification:	Durol M	faior Collector 3D	, et el construction de la constru La construction de la construction d		en de la companya de la tradición de la companya d La companya de la comp	
Current ADT:	2,360	1ajor Collector, 3R VPD 20(05)	Design Year ADT:	3,090	VPD 20 (25)
Current Year DHV		ucks(%) 3	Design Year DHV	340	Trucks (%) 11	<u>/</u>
Designed Speed (mph):		gal Speed (mph):	55		a de la companya de	n de la companya de l
		n se é classique en en	e el major de la composición de la comp	u strategické s	an tanàn amin'ny kaodim-paositra dia mandritra dia kaominina	and the second
· · ·	Exi	sting	Proposed		an a	
Number of Lanes:	2	. 2	n an the state of the	na dhi ta Shi ay tao	an an an tha an an tha thair. An an an thair an thair	
Type of Lanes:	Through		rough	- There is a second s	n ser strans i de	an an an an ann an 1976. An Na Anna an 1977 an t-
Pavement Width:	36	ft. 36		- Peritte j	ption in the second second	and the sender of
Shoulder Width:	7	ft7	ft.			
Median Width: Sidewalk Width:	N/A N/A	ft <u></u>			a da ser esta de la constante de la constante La constante de la constante de	n an an Artan an Arta An an
	IN/A	ft//	<u>а н.</u> И.			-
Setting:	Urban	Suburba	n x Rural			
Topography:	Level	x Rolling	Hilly			
the proposed action has m	ultiple roadway	rs, this section shou	Ild be filled out for each	roadway.		
				••••••••••••••	· · · · · · · · · · · · · · · · · · ·	· ·
DESIGN CRITERIA FOI	REALDERS:					, .
Structure Number(s):	159-42-06350	R	Sufficiency Ratin	g: 28.3		
Structure Humber(s).				y. <u>20.5</u>		
	Exis	sting	Proposed			
	· _		·			
Bridge Type:		ressed Concrete Box	Pre-cast Reinforc	ed Concrete	3-sided Box	
Number of Spans: Weight Restrictions:	Single		Single None ton			
Height Restrictions:	None		None ft.			
Curb to Curb Width:	N/A	ft.	N/A ft.			an a
Outside to Outside W		ft.	51 ft.			$\sum_{i=1}^{n} \frac{1}{i} \sum_{i=1}^{n} \frac{1}{i} \sum_{i$
	7	ft.	7 ft.			1. 1. 1. 1. 1. 1. 1. 1. 1. 1. 1. 1. 1. 1
Shoulder Width:	•	ff ·	· N/A A			
Length of Channel Wo	•	ft.	N/A ft.			
Length of Channel Wo Describe bridges and	ork: N/A structures; prov	vide specific locatio	n information for small s			
Length of Channel Wo Describe bridges and	ork: N/A structures; prov	vide specific locatio			2-06350B.	
Length of Channel Wo Describe bridges and	ork: N/A structures; prov	vide specific locatio	n information for small s		2-06350B.	
Length of Channel Wo Describe bridges and	ork: N/A structures; prov	vide specific locatio	n information for small s		2-06350B.	n an
Length of Channel Wo Describe bridges and	ork: N/A structures; prov	vide specific locatio	n information for small s		2-06350B.	
Length of Channel Wo Describe bridges and	ork: N/A structures; prov	vide specific locatio	n information for small s	nber 159-4	2-06350B.	
Length of Channel Wo Describe bridges and	ork: N/A structures; prov	vide specific locatio	n information for small s	nber 159-4		n an an The second s The second s
Length of Channel Wo Describe bridges and	ork: N/A structures; prov	vide specific locatio	n information for small s	nber 159-4	e Service Serv	
Length of Channel Wo Describe bridges and	ork: N/A structures; prov	vide specific locatio	n information for small s	nber 159-4		
Length of Channel Wo Describe bridges and	ork: N/A structures; prov	vide specific locatio	n information for small s	nber 159-4	e Service Serv	
Length of Channel Wo Describe bridges and Remarks: The bridg Vill the structure be rehabil	ork: N/A structures; pro- e over SR 159	vide specific locatio will be replaced as	on information for small to the project. Bridge Nun	nber 159-4	Yes	
Length of Channel Wo Describe bridges and Remarks: The bridg Vill the structure be rehabil	ork: N/A structures; pro- e over SR 159	vide specific locatio will be replaced as	on information for small to the project. Bridge Nun	nber 159-4	Yes	
Length of Channel Wo Describe bridges and	ork: N/A structures; pro- e over SR 159	vide specific locatio will be replaced as	on information for small to the project. Bridge Nun	nber 159-4	Yes	
Length of Channel Wo Describe bridges and Remarks: The bridg Vill the structure be rehabil	ork: N/A structures; pro- e over SR 159	vide specific locatio will be replaced as	on information for small to the project. Bridge Nun	nber 159-4	Yes	
Length of Channel Wo Describe bridges and Remarks: The bridg Vill the structure be rehabil	ork: N/A structures; pro- e over SR 159	vide specific locatio will be replaced as	on information for small to the project. Bridge Nun	nber 159-4	Yes	
Length of Channel Wo Describe bridges and Remarks: The bridg Vill the structure be rehabil	ork: N/A structures; pro- e over SR 159	vide specific locatio will be replaced as	on information for small to the project. Bridge Nun	nber 159-4	Yes	
Length of Channel Wo Describe bridges and Remarks: The bridg Vill the structure be rehabil	ork: N/A structures; pro- e over SR 159	vide specific locatio will be replaced as	on information for small to the project. Bridge Nun	nber 159-4	Yes	

. (County	Knox	Route	SR 15	i9	Des. N	lo (0015070) <u> </u>	roject No.	STP-	4942
				• •								
							•					2011. 2011
MAINTEN	IANCE C	OF TRAFFIC (MO	T) DURII	NG CO	NSTRU	CTION	:	· · · · · ·				
ls a tempo Will the pro Provisio Provisio	rary roadw oject involv ons will be ons will be	e proposed? vay proposed? ve the use of a detor made for access by made for through-tr	/ local trai	ffic and s endent b	o poste usiness	d. es.		. •	ks)		Yes X X X N/A	No X X
Will the pro	bstantial c	made to accommod DT substantially cha ontroversy associat	nge the e ed with th	environm e propos	ental co sed met	nseque hod for l	nces of MOT?	the act			N/A	X X
Remarks:	traffic m	cial detour route wil naintenance plan wil he summer due to t	ll be refine	ed in the								
		·				· · · ·	et alt. <u></u> ter			* <u>.</u>		
												······································
ESTIMAT	ED PRO	JECT COST AND	SCHED	ULE:			-					· · · · ·
Engineering Anticipated		\$ <u>25,000</u> e of Construction:		t-of-Way Հ <u>ոown</u>	: \$	25,000		Con	struction	: \$ <u>610,</u>	000	і.
RIGHT OF	WAY A		DLVEME	NT:					·			
			. *				Dorm	anent	Amount		nporary	
		Land Use Impact	s				Feili	anent			nporary	
Residential				· .		0.18				0.07		er en fre
Commercia				1. 1.		0.00			:	0.00	n de Brig. Recent	ite di angli Serie di angli
Agricultural Forest						0.96 0.06				0.00 0.00	•	the second s
Wetlands				м н н,	ъ.,	0.00				0.00	۰.	
Other:												
Other:				5 - A						a da tali. A	·. ·	
Other:				_	: *	· · · ·		1	•			÷
				I	FOTAL	1.20				0.07		
							Y	'es		No	Un	known
		nission facilities loc	ated withi	n the						X		
project area		explain. utility easements wi	ithin the r	roiect ar	~~ ?		_				x	
		cted by the project?		noject ar	ea:						X	
lf unknown, e	explain in i	remarks.										
Remarks:	The add	litional right-of-way OT Design Manual.										
			•									
This is	page 6 of	18, which is part of:	<u> </u>	SR 159 B	ridge ov	er Wells	Ditch, I	Des # 00	15070	Date	e: <u>6</u>	/13/07

BECTION	A – ECOLOGICAL RESOURCES	······································			
	ivers, Watercourses & Jurisdictional Ditche Scenic or Recreational River	s X	ce I No* Yes* X	mpacts ** No** X X	
temarks:	The bridge to be replaced is located ove work done. Therefore, there will be no in		existing stream	will have mini	mal to no
	No wild, scenic or recreational rivers are	within the project	limits.	· · ·	
				1990 - 1997 1991 - 1997 - 1997 1997 - 1997 - 1997 - 1997	
ther Surfa eservoirs akes arm Ponds etention Ba torm Water ther:			Ince I No* Yes* X	x x X X X X X X X X X X X X X X	
emarks:	No surface waters are located in or near	the project area.			
··· .	e de la companya de l Antes de la companya d	<u>Prese</u> Yes		I <u>mpacts</u> es*** No**	

Date:

Indiana Department of Transportation

County Knox Route SR 159 Des. No. 0015070 Project No. STP-4942

Wetland No.	Classification	Total Size (Acres)	Impacted Acres	Comments
1				
		1 : 1	· · · ·	
2				and the second secon
-				· · · · · · · · · · · · · · · · · · ·

Wetlands*****

Wetland Determination

Wetland Delineation Report

Individual Wetland Finding

Improvements that will not result in any wetland impacts are not practicable because such avoidance would result in (Mark all that apply and explain):

Substantial adverse impacts to adjacent homes, business or other improved properties;

Substantially increased project costs;

Unique engineering, traffic, maintenance, or safety problems;

Substantial adverse social, economic, or environmental impacts, or

The project not meeting the identified needs.

USACE Isolated Waters Determination

Mitigation Plan

Measures to avoid, minimize and mitigate wetland impacts need to be discussed in the remarks section

Remarks: No wetlands were identified on the National Wetlands Inventory map. No wetlands or potential wetland areas were observed in or near the project area during field investigation by the Office of Environmental Services on 12/4/06.

*If the resource is not present, the remainder of this subject section will not be completed

If the resource is present but no impacts are anticipated, the reason why is described under Remarks. *Any impacts, mitigation, and agency coordination are described under Remarks and coordination letters are attached.

****If "no", discuss in the Remarks details how this determination was made.

*****If the proposed action has multiple wetlands, this section should be filled out for each wetland.

This is page 8 of 18, which is part of: ______ SR 159 Bridge over Wells Ditch, Des # 0015070

6/13/07

Form version: March 2007 Attachment 2

Docum	ientati	on

Yes

No

	Indiana Depart	ment of Tr	ansport	tation		
Ċ	County Knox Route SR 159	Des. No	00150	70 F	Project No.	STP-4942
errestrial	Habitat	Presence Yes No X	<u>e</u> o****	Imp: Yes***	no**	
e the rema emarks:	The project is located in the Southwestern are common include hackberry, red maple characteristic of this section include prairie quadrant is mostly residential and the north southeast quadrant is mown grass.	Lowlands Na , silver maple kingsnake ar hwest and sou	tural Reg and gree nd the cra uthwest q	ion Glacia n ash. Fa wfish fro <u>c</u> uadrants	ated Section Junal specie J. The North are row cro	n. Trees that is that are neast
		а. т. <u>I</u>	Presence	•••	Impa	<u>cts</u>
4		Yes	No	****	Yes***	No**
arst pes the pr	oposed project involve the Karst Region of Indian	1a?	X			X
	orks table to identify any karst features within the p October 13, 1998) The project is located out of the designated 1993 MOU. No karst features were observed proposed project area.	d karst area o	f the state	as ident	ified in the (October 13,
					ja e se s	e Alexandre de la companya Alexandre de la companya de
		· · · ·	• .	*	. *	
	in a state of the second s The second se The second se	n an tha th	<u></u>	· · · · ·		
÷	arar an trainin Anna Ar	Pres	sence		Impacts	
	or Endangered Species	Yes	No****	Ì	Yes***	No
Any critic Federal s onsultation State spe th IDNR)?	cies found in project area (based upon consultat		X X X X			
Any critic Federal s nsultation State spe h IDNR)? Is Section	al habitat identified within project area? species found in project area (based upon informa)? ecies found in project area (based upon consultat n 7 formal consultation required for this action? The project is within the range of two federally e there were no indicators of the species or critica	al tion endangered speal habitat at the	X X X ecies and c site when	the biolog	Illy threatene ical assessm	K K K d species, but ient was
Any critic Federal s insultation State spe th IDNR)?	al habitat identified within project area? species found in project area (based upon informa)? ecies found in project area (based upon consultat n 7 formal consultation required for this action? The project is within the range of two federally e	al tion endangered speal habitat at the	X X X ecies and c site when	the biolog	Illy threatene	K K K d species, but ient was

This is page 9 of 18, which is part of: <u>SR 159 Bridge over Wells Ditch, Des # 0015070</u>

6/13/07 Date:

	County _										
SECTION	B – OTHI	ER RESOL	URCES		· · · · · ·						
		· ·			÷.,	Pres	sence	<u>l</u>	mpacts	. 1	e e e
		e de la			$\frac{1}{2}$	Yes	No*	Yes	No		
Drinking W Sole Sol	later Reso urce Aquife		•	1	in an		x	<u> </u>		la fu bu ser Suite teach	
ls	the Projec	t in the St			stem?		X	- 1 - 1 - 1 - 1 - 1 - 1 - 1 - 1 - 1 - 1	X		ten (
		/EPA SSA Jwater Asse			 ว		X		X		
		undwater A					X		X		
		ction Area(s)				X		X		
	/ater Systei tial Well(s)	n(s)				X	X		X X		
								•	· · · · · · · · · · · · · · · · · · ·		
Remarks:	This pro	ject is not	located v	vithin th	e legally o	lesignated S	St. Joseph	Aquifer	System.		
	-										
				· ·				н	1.11	e ·	·
	-							:			
	[·									
					t en	Prese	nce	<u>Im</u>	pacts		
										A	
						Yes	No*	Yes	No	a da	
Flood Plain		chmont				Yes		Yes	s		
Longitud	i s inal Encroa se Encroad		-	·		Yes	No*	Yes	No X X		·
Longitud Transver Is the pro	inal Encroa se Encroac oject locate	hment d in a FEM/					X X X	Yes	X X X	·	
Longitud Transver Is the pro Homes lo	inal Encroa se Encroac oject locate	hment					X X	Yes	X X		
Longitud Transver Is the pro Homes lo project.	inal Encroa se Encroad oject locate ocated in fle	hment d in a FEM/ podplain wit	thin 1000'	up/dowr	nstream fro	m	X X X X		X X X X X	nmontal Si	tudios"
Longitud Transver Is the pro Homes lo project.	inal Encroa se Encroad oject locate ocated in flo	chment d in a FEM/ bodplain wit ng to classi	thin 1000' ification sy	up/dowr <u>/stem de</u>	nstream fro		X X X X ral Manual	for Prepa	X X X X X		tudies".
Longitud Transver Is the pro Homes to project. iscuss impa	inal Encroad se Encroad oject locate ocated in flo octs accordi The proj	chment d in a FEM/ podplain wit ng to classi ect does n	hin 1000' i <u>fication sy</u> ot encro	up/dowr / <u>stem de</u> ach upo	nstream fro escribed in on the HUI	m	X X X X ral Manual ood Haza	for Prepa	X X X X X The project		tudies".
Longitud Transver Is the pro Homes to project. iscuss impa	inal Encroad se Encroad oject locate ocated in flo octs accordi The proj	chment d in a FEM/ podplain wit ng to classi ect does n	hin 1000' i <u>fication sy</u> ot encro	up/dowr / <u>stem de</u> ach upo	nstream fro escribed in on the HUI	m the "Procedul D Special Fi	X X X X ral Manual ood Haza	for Prepa	X X X X X The project		tudies".
Longitud Transver Is the pro Homes to project. iscuss impa	inal Encroad se Encroad oject locate ocated in flo octs accordi The proj	chment d in a FEM/ podplain wit ng to classi ect does n	hin 1000' i <u>fication sy</u> ot encro	up/dowr / <u>stem de</u> ach upo	nstream fro escribed in on the HUI	m the "Procedua D Special Fl ned from FE <u>Presence</u>	X X X X ral Manual ood Haza MA flood	for Prepa rd Area. plain ma	X X X X X The project ps.		tudies".
Longitud Transver Is the pro Homes to project. iscuss impa	inal Encroad se Encroad oject locate ocated in flo octs accordi The proj	chment d in a FEM/ podplain wit ng to classi ect does n	hin 1000' i <u>fication sy</u> ot encro	up/dowr / <u>stem de</u> ach upo	nstream fro escribed in on the HUI	m the "Procedua D Special Fl ned from FE	X X X X ral Manual ood Haza MA flood	for Prepa rd Area. plain ma	X X X X X The project ps.		tudies".
Longitud Transver Is the pro Homes to project. <i>iscuss impa</i> Remarks: Farmland Agricultur	inal Encroa se Encroad oject locate ocated in flo ocated in flo ocated i located i	chment d in a FEM/ bodplain wit <u>ng to classi</u> ect does n n a regula	hin 1000' fication sy ot encrost tory flood	up/dowr / <u>stem de</u> ach upo	nstream fro escribed in on the HUI	m the "Procedual D Special Fil ned from FE <u>Presence</u> Yes M X	X X X X ral Manual ood Haza MA flood	for Prepa rd Area. plain ma	X X X X X The project ps.		tudies".
Longitud Transver Is the pro Homes to project. <i>iscuss impa</i> Remarks: Farmland Agricultur	inal Encroa se Encroad oject locate ocated in flo ocated in flo ocated i located i	chment d in a FEM/ podplain wit ng to classi ect does n	hin 1000' fication sy ot encrost tory flood	up/dowr / <u>stem de</u> ach upo	nstream fro escribed in on the HUI	m the "Procedual D Special Fl ned from FE <u>Presence</u> Yes M	X X X X ral Manual ood Haza MA flood	for Prepa rd Area. plain ma <u>Im</u> Yes	X X X X X The project ps.		t <mark>udies".</mark>
Longitud Transver Is the pro Homes lo project. <i>iscuss impa</i> Remarks: Farmland Agricultur NRCS-Cl	inal Encroa se Encroad oject locate ocated in flo cts accordi The proj located i located i ral Lands PA-106 For	chment d in a FEM/ bodplain wit <u>ng to classi</u> ect does n n a regula m scored ≥	thin 1000' fication sy ot encroso tory flood	up/dowr <u>vstem de</u> ach upo Jplain as	nstream fro escribed in in the HUI is determin	m the "Procedual D Special Fil ned from FE <u>Presence</u> Yes M X	X X X X ral Manual ood Haza MA flood	for Prepa rd Area. plain ma Yes	x x x x x x x x x x x x x x x x x x x	ct is not	
Longitud Transver Is the pro Homes lo project. <i>iscuss impa</i> Remarks: Farmland Agricultur NRCS-Cl rovide the Nection.	inal Encroa se Encroad oject locate ocated in flo octs accordi The proj located i located i PA-106 For IRCS score	chment d in a FEM/ bodplain wit <u>ng to classi</u> ect does n n a regula m scored ≥ and state v	thin 1000' fication sy tory flood : 160? whether th	up/dowr <u>vstem de</u> ach upo Jplain as	nstream fro escribed in in the HUI s determin s determin	m he "Procedua D Special Fl ned from FE <u>Presence</u> Yes M X	X X X X ral Manual ood Haza MA flood	for Prepa rd Area. plain ma Yes X	X X X X X The project ps. Dacts No	ct is not	s
Longitud Transver Is the pro Homes lo project. <i>iscuss impa</i> Remarks: Farmland Agricultur NRCS-Cl	inal Encroa se Encroad oject locate ocated in flo cts accordi The proj located i located i RCS score Approxim agricultu	chment d in a FEM/ bodplain wit ng to classi ect does n n a regulat ma scored ≥ and state v nately 1.2 ral purpose	thin 1000' fication sy ot encrost tory flood : 160? whether th acres of es will be	up/dowr <u>vstem de</u> ach upo dplain as nere is a statewic e convei	nstream fro escribed in in the HUI is determin significant de and loo rted as a i	m the "Procedual D Special Fil D Special Fil ned from FE <u>Presence</u> Yes M X Joss of farmla cal importan result of this	X X X X ral Manual ood Haza MA flood MA flood	for Prepa rd Area. plain ma Yes X sult of the current	x x x x x x x x x x x x x x x x x x x	the remark	's d for nd
Longitud Transver Is the pro Homes lo project. <i>iscuss impa</i> Remarks: Farmland Agricultur NRCS-Cl rovide the Nection.	inal Encroa se Encroad oject locate ocated in flo cts accordi The proj located i located i RCS score Approxin agricultu Protectio	chment d in a FEM/ bodplain wit ng to classi ect does n n a regulat mately 1.2 ral purpose n Policy A	thin 1000' fication sy ot encrost tory flood : 160? whether the acres of es will be act, coord	up/dowr <u>vstem de</u> ach upo dplain as here is a statewic e convei lination	nstream fro escribed in in the HUI is determin significant de and loc rted as a r with the N	m the "Procedue D Special Fil D Special Fil ned from FE <u>Presence</u> Yes M X loss of farmla cal importan result of this IRCS has be	X X X X x and As a re t farmland project. A	for Prepa rd Area. plain ma Yes X sult of the current As is req leted an	x x x x x x x x x x x x x x x x x x x	the remark	's d for nd CPA-
Longitud Transver Is the pro Homes lo project. <i>iscuss impa</i> Remarks: Farmland Agricultur NRCS-Cl rovide the Nection.	inal Encroa se Encroad oject locate ocated in flo cts accordi The proj located i located i RCS score Approxin agricultu Protectio 106 has	chment d in a FEM/ bodplain wit <u>ng to classi</u> ect does n n a regulat mately 1.2 ral purpos n Policy A been com	thin 1000' fication sy ot encroatory flood tory flood whether the acres of es will be act, coord pleted. S	up/dowr <u>vstem de</u> ach upo dplain as bere is a statewic e conver lination Since th	stream fro scribed in in the HUI s determin de and loc rted as a i with the N is project	m the "Procedue D Special Fil Ded from FE Presence Yes M X loss of farmla cal importan result of this IRCS has be received a t	X X X X x and as a re t farmland project. A een comp otal point	for Prepa rd Area. plain ma Yes X sult of the current As is req leted an value of	x x x x x x x x x x x x x x x x x x x	the remark busly used ne Farmla nNRCS-C 160 point	s d for nd CPA- s,
Longitud Transver Is the pro Homes lo project. <i>iscuss impa</i> Remarks: Farmland Agricultur NRCS-Cl rovide the Nection.	inal Encroa se Encroad oject locate ocated in flo acts accordi The proju- located i located i RCS score Approxim agricultu Protectio 106 has this site v	chment d in a FEM/ bodplain wit <u>ng to classi</u> ect does n n a regulat mately 1.2 ral purpos n Policy A been com	thin 1000' fication sy ot encroa tory flood tory flood whether the acres of es will be act, coord pleted. Se e no furth	up/dowr <u>vstem de</u> ach upo dplain as bere <i>is a</i> statewid e conver lination Since th her cons	stream fro scribed in in the HUI s determin de and loc rted as a i with the N is project	m the "Procedue D Special Fil D Special Fil ned from FE <u>Presence</u> Yes M X loss of farmla cal importan result of this IRCS has be	X X X X x and as a re t farmland project. A een comp otal point	for Prepa rd Area. plain ma Yes X sult of the current As is req leted an value of	x x x x x x x x x x x x x x x x x x x	the remark busly used ne Farmla nNRCS-C 160 point	s d for nd CPA- s,
Longitud Transver Is the pro Homes lo project. <i>iscuss impa</i> Remarks: Farmland Agricultur NRCS-Cl rovide the Nection.	inal Encroa se Encroad oject locate ocated in flo acts accordi The proju- located i located i RCS score Approxim agricultu Protectio 106 has this site v	chment d in a FEM/ bodplain wit <u>ng to classi</u> ect does n n a regulat mately 1.2 ral purpose n Policy A been com will receive	thin 1000' fication sy ot encroa tory flood tory flood whether the acres of es will be act, coord pleted. Se e no furth	up/dowr <u>vstem de</u> ach upo dplain as bere <i>is a</i> statewid e conver lination Since th her cons	stream fro scribed in in the HUI s determin de and loc rted as a i with the N is project	m the "Procedue D Special Fil Ded from FE Presence Yes M X loss of farmla cal importan result of this IRCS has be received a t	X X X X x and as a re t farmland project. A een comp otal point	for Prepa rd Area. plain ma Yes X sult of the current As is req leted an value of	x x x x x x x x x x x x x x x x x x x	the remark busly used ne Farmla nNRCS-C 160 point	s d for nd CPA- s,
Longitud Transver Is the pro Homes lo project. <i>iscuss impa</i> Remarks: Farmland Agricultur NRCS-Cl rovide the Nection.	inal Encroa se Encroad oject locate ocated in flo acts accordi The proju- located i located i RCS score Approxim agricultu Protectio 106 has this site v	chment d in a FEM/ bodplain wit <u>ng to classi</u> ect does n n a regulat mately 1.2 ral purpose n Policy A been com will receive	thin 1000' fication sy ot encroa tory flood tory flood whether the acres of es will be act, coord pleted. Se e no furth	up/dowr <u>vstem de</u> ach upo dplain as bere <i>is a</i> statewid e conver lination Since th her cons	stream fro scribed in in the HUI s determin de and loc rted as a i with the N is project	m the "Procedue D Special Fil Ded from FE Presence Yes M X loss of farmla cal importan result of this IRCS has be received a t	X X X X x and as a re t farmland project. A een comp otal point	for Prepa rd Area. plain ma Yes X sult of the current As is req leted an value of	x x x x x x x x x x x x x x x x x x x	the remark busly used ne Farmla nNRCS-C 160 point	s d for nd CPA- s,
Longitud Transver Is the pro Homes lo project. <i>iscuss impa</i> Remarks: Farmland Agricultur NRCS-Cl rovide the Nection.	inal Encroa se Encroad oject locate ocated in flo acts accordi The proju- located i located i RCS score Approxim agricultu Protectio 106 has this site v	chment d in a FEM/ bodplain wit <u>ng to classi</u> ect does n n a regulat mately 1.2 ral purpose n Policy A been com will receive	thin 1000' fication sy ot encroa tory flood tory flood whether the acres of es will be act, coord pleted. Se e no furth	up/dowr <u>vstem de</u> ach upo dplain as bere <i>is a</i> statewid e conver lination Since th her cons	stream fro scribed in in the HUI s determin de and loc rted as a i with the N is project	m the "Procedue D Special Fil Ded from FE Presence Yes M X loss of farmla cal importan result of this IRCS has be received a t	X X X X x and as a re t farmland project. A een comp otal point	for Prepa rd Area. plain ma Yes X sult of the current As is req leted an value of	x x x x x x x x x x x x x x x x x x x	the remark busly used ne Farmla nNRCS-C 160 point	s d for nd CPA- s,

This is page 10 of 18, which is part of:

SR 159 Bridge over Wells Ditch, Des # 0015070

Date: 6/13/07

india	na Deparun	encorna	isportation		
County Knox Route	e SR 159	Des. No.	0015070	Project No.	STP-4942
SECTION C - CULTURAL RESOURCES	·····	······································		n Na sa sa sa	
	Category	Туре	SHPO/0	DES/FHWA Ap	proval Dates
Minor Projects PA Clearance – N/A					
	Eligible	s of Research and/or Listed urce Present	No Historic Properties	<u>Project Effec</u> No Adverse	<u>st</u> <u>st</u> <u>st</u> <u>st</u> <u>st</u> <u>st</u> <u>st</u> <u>st</u> <u>st</u> <u>st</u> <u>st</u> <u>st</u> <u>st</u> <u>st</u> <u>st</u> <u>st</u> <u>st</u> <u>st</u> <u>st</u> <u>st</u> <u>st</u> <u>st</u> <u>st</u> <u>st</u> <u>st</u> <u>st</u> <u>st</u> <u>st</u> <u>st</u> <u>st</u> <u>st</u> <u>st</u> <u>st</u> <u>st</u> <u>st</u> <u>st</u> <u>st</u> <u>st</u> <u>st</u> <u>st</u> <u>st</u> <u>st</u> <u>st</u> <u>st</u> <u>st</u> <u>st</u> <u>st</u> <u>st</u> <u>st</u> <u>st</u> <u>st</u> <u>st</u> <u>st</u> <u>st</u> <u>st</u> <u>st</u> <u>st</u> <u>st</u> <u>st</u> <u>st</u> <u>st</u> <u>st</u> <u>st</u> <u>st</u> <u>st</u> <u>st</u> <u>st</u> <u>st</u> <u>st</u> <u>st</u> <u>st</u> <u>st</u> <u>st</u> <u>st</u> <u>st</u> <u>st</u> <u>st</u> <u>st</u> <u>st</u> <u>st</u> <u>st</u> <u>st</u> <u>st</u> <u>st</u> <u>st</u> <u>st</u> <u>st</u> <u>st</u> <u>st</u> <u>st</u> <u>st</u> <u>st</u> <u>st</u> <u>st</u> <u>st</u> <u>st</u> <u>st</u> <u>st</u> <u>st</u> <u>st</u> <u>st</u> <u>st</u> <u>st</u> <u>st</u> <u>st</u> <u>st</u> <u>st</u> <u>st</u> <u>st</u> <u>st</u> <u>st</u> <u>st</u> <u>st</u> <u>st</u> <u>st</u> <u>st</u> <u>st</u> <u>st</u> <u>st</u> <u>st</u> <u>st</u> <u>st</u> <u>st</u> <u>st</u> <u>st</u> <u>st</u> <u>st</u> <u>st</u> <u>st</u> <u>st</u> <u>st</u> <u>st</u> <u>st</u> <u>st</u> <u>st</u> <u>st</u> <u>st</u> <u>st</u> <u>st</u> <u>st</u> <u>st</u> <u>st</u> <u>st</u> <u>st</u> <u>st</u> <u>st</u> <u>st</u> <u>st</u> <u>st</u> <u>st</u> <u>st</u> <u>st</u> <u>st</u> <u>st</u> <u>st</u> <u>st</u> <u>st</u> <u>st</u> <u>st</u> <u>st</u> <u>st</u> <u>st</u> <u>st</u> <u>st</u> <u>st</u> <u>st</u> <u>st</u> <u>st</u> <u>st</u> <u>st</u> <u>st</u> <u>st</u> <u>st</u> <u>st</u> <u>st</u> <u>st</u> <u>st</u> <u>st</u> <u>st</u> <u>st</u> <u>st</u> <u>st</u> <u>st</u> <u>st</u> <u>st</u> <u>st</u> <u>st</u> <u>st</u> <u>st</u> <u>st</u> <u>st</u> <u>st</u> <u>st</u> <u>st</u> <u>st</u> <u>st</u> <u>st</u> <u>st</u> <u>st</u> <u>st</u> <u>st</u> <u>st</u> <u>st</u> <u>st</u> <u>st</u> <u>st</u> <u>st</u> <u>st</u> <u>st</u> <u>st</u> <u>st</u> <u>st</u> <u>st</u> <u>st</u> <u>st</u> <u>st</u> <u>st</u> <u>st</u> <u>st</u> <u>st</u> <u>st</u> <u>st</u> <u>st</u> <u>st</u> <u>st</u> <u>st</u> <u>st</u> <u>st</u> <u>st</u> <u>st</u> <u>st</u> <u>st</u> <u>st</u> <u>st</u> <u>st</u> <u>st</u> <u>st</u> <u>st</u> <u>st</u> <u>st</u> <u>st</u> <u>st</u> <u>st</u> <u>st</u> <u>st</u> <u>st</u> <u>st</u> <u>st</u> <u>st</u> <u>st</u> <u>st</u> <u>st</u> <u>st</u> <u>st</u> <u>st</u> <u>st</u> <u>st</u> <u>st</u> <u>st</u> <u>st</u> <u>st</u> <u>st</u> <u>st</u> <u>st</u> <u>st</u> <u>st</u> <u>st</u> <u>st</u> <u>st</u> <u>st</u> <u>st</u> <u>st</u> <u>st</u> <u>st</u> <u>st</u> <u>st</u> <u>st</u> <u>st</u> <u>st</u> <u>st</u> <u>st</u> <u>st</u> <u>st</u> <u>st</u> <u>st</u> <u>st</u> <u>st</u> <u>st</u> <u>st</u> <u>st</u> <u>st</u> <u>st</u> <u>st</u> <u>st</u> <u>st</u> <u>st</u> <u>st</u> <u>st</u> <u>st</u> <u>st</u> <u>st</u> <u>st</u> <u>st</u> <u>st</u> <u>st</u> <u>st</u> <u>st</u> <u>st</u> <u>st</u> <u>st</u> <u>st</u> <u>st</u> <u>st</u> <u>st</u> <u>st</u> <u>st</u> <u>st</u> <u>st</u> <u>st</u> <u>st</u> <u>st</u> <u>st</u> <u>st</u> <u>st</u> <u>st</u> <u>st</u> <u>st</u> <u>st</u> <u>st</u> <u>st</u> <u>st</u> <u>st</u> <u>st</u> <u>st</u> <u>st</u> <u>st</u> <u>st</u> <u>st</u> <u>st</u> <u>st</u> <u>st</u>
	Yes	No	Affected	Effect	Effect
Archaeology History/Architecture NRHP Buildings/Site(s) NRHP District(s) NRHP Bridge(s)		X X X X X	X X X X X X		
	Document Prepared	<u>ation</u>			a de la composición d Este de la composición de la composición Este de la composición
Documentation	Yes	Not Applicable		ES/FHWA App	roval Dates
Historic Properties Short Report	X	······ ··· ·····	4/23/07 - OES	·	
Historic Property Report		х			
Archaeological Records Check/ Review	X				
Archaeological Phase la Survey Report	X	· · ·	3/15/07 - OES		
Archaeological Phase Ic Survey Report		. <u>X</u>		· · ·	· · ·
Archaeological Phase II Investigation Report		<u>X</u>	┦ ┝────		
Archaeological Phase III Data Recovery		X			
APE, Eligibility and Effect Determination	X		4/3/07 - OES		· · · · ·
800.11 Documentation	IX I		5/16/07 - SHP	0	

Describe all efforts to document cultural resources, including a detailed summary of the Section 106 process. The completion of the Section 106 process requires that a Legal Notice be published in local newspapers. Please indicate the publication date, name of paper(s) and the comment period deadline. Likewise include any further Section 106 work which must be completed at a later date, such as mitigation or deep trenching.

Remarks:

Memorandum of Agreement

A finding of "no adverse effect" was issued by INDOT's Cultural Resources Section. A letter informing consulting parties of the finding, including the SHPO, was sent on March 16, 2007. A notice informing the public of the finding and opportunity to comment on the finding was published in the Vincennes Sun-Commercial on April 26, 2007. Two responses were received by the end of the 30-day comment period. The SHPO responded April 3, 2007 that no historic buildings, structures, districts, objects or archaeological resources listed in or eligible for listing in the National Register were identified within the APE. Historic Landmarks Foundation of Indiana-Western Regional Office also applied in a letter date April 3, 2007 that their organization had no objection to the proposed project.

This is page 11 of 18, which is part of: SR 159 Bridge over Wells Ditch, Des # 0015070

Date: 6/13/07

Indiana Depa	rtment	of Tran	sportation		
County Knox Route SR 159) <u>.</u> D	es. No.	0015070	Project	No. <u>STP-4942</u>
SECTION D - SECTION 4(f) RESOURCES/ SECTION	DN 6(f) R	ESOURC	ES		
Parks & Other Recreational Land Publicly owned park Publicly owned recreation area Programmatic Section 4(f) Evaluation Individual Section 4(f) Other (school, state/national forest, bikeway, etc.) "De minimis" Impact	Yes	Sence No**** X X X X X X X	¥es***	<u>se</u> No**	FHWA / OES Approval/dates
	<u>Pre</u> Yes	<u>sence</u> No****	<u>U</u> Yes***	<u>se</u> No**	FHWA / OES
Wildlife & Waterfowl Refuges Federal National Wildlife Refuge State State Fish & Wildlife Area recreation or refuge areas only Programmatic Section 4(f) Individual Section 4(f) Evaluation "De minimis" Impact		X X X X X X X X		· · · · · · · · · · · · · · · · · · ·	Approval/dates
Historic Properties Sites eligible and/or listed on the NRHP Programmatic Section 4(f) Individual Section 4(f) Evaluation "De minimis" Impact	Yes	No** X X X X	Yes***	No**	FHWA / OES approval/dates
Section 6(f) Involvement	Yes	No	Yes	No	r.*

Discuss Programmatic Section 4 (f) impacts in the remarks section below. Individual Section 4(f) documentation must be separate Draft and Final documents. For further discussions on Programmatic and Individual Section 4(f) documents please refer to the "Procedural Manual for the Preparation of Environmental Studies". Discuss proposed alternatives that satisfy the requirements of Section 4(f) and Section 6(f). Discuss any Section 6(f) involvement. Remarks: There are no Section 4(f) resources located in or near the project area.

1	
	(c) the probability of the second second by the first of the second s Second second s Second second seco

This is page 12 of 18, which is part of:

SR 159 Bridge over Wells Ditch, Des # 0015070

Date: 6/13/07

County Knox Route SR 159 Des. No. 0015070 Proje	ect No	STP-4942
SECTION E – AIR QUALITY	· · · · ·	
<u>Air Quality</u>	Yes	No
Conformity Status of the Project Is the project in an air quality non-attainment or maintenance area? Is this project in the INSTIP? Is the current design for this project in the most current MPO air quality conforming TIP/TP? If NO, is this project exempt from conformity analysis?	X	X X X
Project-Level Analysis and Impacts Is this a project of air quality concern? If yes, is a hot spot analysis required for CO or PM?	Yes	No X X
Remarks: This project is located in Knox County. This county is currently in attainment fo pollutants and this project is of no regional significance. Therefore, the conform of 40 CFR Part 93 do not apply.		
	n Ny Estado Ny Estado Ny Estado Ny Estado	
	4 	
SECTION F - NOISE		
Noise Is a noise analysis required in accordance with FHWA regulations and INDOT's noise policy?	Yes	No X
Remarks: This project is not a Type 1 project. In accordance with 23 CFR 772 and the IN Noise Policy (FHWA concurrence on February 26, 2007), this action does not r noise analysis.		
SECTION G – COMMUNITY IMPACTS		
Regional, Community & Neighborhood Factors Will the proposed action comply with the local/regional development patterns for the area? Will the proposed action result in substantial impacts to community cohesion? Will the proposed action result in substantial impacts to local tax base or property values? Will construction activities impact community events (festivals, fairs, etc.)?	Yes	No X X X X

This is page 13 of 18, which is part of:

SR 159 Bridge over Wells Ditch, Des # 0015070

Date: 6/13/07

Indiana	Department	of Transportation
---------	------------	-------------------

C	County Knox	Route	SR 159	Des. No.	0015070	Project No.	STP-4942
emarks:	This project will	not have subst	antial communi	ty impacts.			
							·
/ill the pro	posed action result	in substantial ind	irect or cumulative	e impacts?		Yes	No X
emarks:	This project will	not result in su	bstantial indirec	t or cumulativ	ve impacts.		
1.1		·	·		ana ana ang ang ang ang ang ang ang ang		an an an an 1999. Tha na san an a
					ng tanàn ang taong ta Taong taong		The second second
			$A_{\mu} = A_{\mu} = 4$	· · ·	n e na d _{ar}		
-				· ·			
· .							
ublic Faci	ilities & Services					Yes	No
ilities, fire,	posed action result , police, emergency facilities?						X
emarks:	This project will						
	والمستعد بالأستان والمستعم والمستعد المستعد	jugged if the brid					
	substantially rec		ge is constructe	ed during the	summer due to	the school.	
			ge is constructe	ed during the	summer due to	the school.	· · · .
-		luced if the brid	ge is constructe	ed during the	summer due to	the school.	
			ge is constructe	ed during the	summer due to	the school.	· · · · ·
uring the c re any EJ [ntal Justice (EJ) (F levelopment of the p populations located	Presidential EO 1 project were EJ is within the projec	2898) ssues identified? t area?			Yes	No X X
uring the c re any EJ	ntal Justice (EJ) (F	Presidential EO 1 project were EJ is within the projec	2898) ssues identified? t area?				No X
uring the c e any EJ ill the proj	ntal Justice (EJ) (F levelopment of the p populations located	Presidential EO 1 project were EJ is within the projec ely high or dispro w-income populitionately high ad	2898) ssues identified? t area? portionate impact ations or minori dverse environn	s to the EJ pop ty population nental or hea	pulation? s known in the	Yes	No X X X X . There will
uring the c e any EJ ill the proj	ntal Justice (EJ) (F development of the p populations located ect result in adverse There are no low be no disproport	Presidential EO 1 project were EJ is within the projec ely high or dispro w-income populitionately high ad	2898) ssues identified? t area? portionate impact ations or minori dverse environn	s to the EJ pop ty population nental or hea	pulation? s known in the	Yes	No X X X X . There will
uring the c e any EJ ill the proj	ntal Justice (EJ) (F development of the p populations located ect result in adverse There are no low be no disproport	Presidential EO 1 project were EJ is within the projec ely high or dispro w-income populitionately high ad	2898) ssues identified? t area? portionate impact ations or minori dverse environn	s to the EJ pop ty population nental or hea	pulation? s known in the	Yes	No X X X X . There will
uring the c e any EJ ill the proj	ntal Justice (EJ) (F development of the p populations located ect result in adverse There are no low be no disproport	Presidential EO 1 project were EJ is within the projec ely high or dispro w-income populitionately high ad	2898) ssues identified? t area? portionate impact ations or minori dverse environn	s to the EJ pop ty population nental or hea	pulation? s known in the	Yes	No X X X X . There will
uring the c e any EJ ill the proj	ntal Justice (EJ) (F development of the p populations located ect result in adverse There are no low be no disproport	Presidential EO 1 project were EJ is within the projec ely high or dispro w-income populitionately high ad	2898) ssues identified? t area? portionate impact ations or minori dverse environn	s to the EJ pop ty population nental or hea	pulation? s known in the	Yes	No X X X X . There will
uring the c e any EJ ill the proj	ntal Justice (EJ) (F development of the p populations located ect result in adverse There are no low be no disproport	Presidential EO 1 project were EJ is within the projec ely high or dispro w-income populitionately high ad	2898) ssues identified? t area? portionate impact ations or minori dverse environn	s to the EJ pop ty population nental or hea	pulation? s known in the	Yes	No X X X X . There will
uring the c re any EJ ill the proj emarks: splaceme ill the prop	ntal Justice (EJ) (F development of the p populations located ect result in adverse There are no low be no disproport	Presidential EO 1 project were EJ is within the project ally high or dispro- v-income popul- tionately high ad lations as a res	2898) ssues identified? t area? portionate impact ations or minori dverse environn ult of this projec	s to the EJ pop ty population nental or hea	pulation? s known in the	Yes	No X X X X . There will
uring the c e any EJ ill the proj emarks: splaceme ill the prop a busines	ntal Justice (EJ) (F development of the p populations located ect result in adverse There are no low be no disproport or minority popu	Presidential EO 1 project were EJ is within the project ally high or dispro- v-income popul- tionately high ad lations as a res	2898) ssues identified? t area? portionate impact ations or minori dverse environn ult of this projec	ts to the EJ por ty population nental or hea ct.	pulation? s known in the	Yes project area ow-income p	No X X X X There will populations
uring the c e any EJ ill the proj emarks: splaceme ill the prop a busines	ntal Justice (EJ) (F development of the p populations located ect result in adverse There are no low be no disproport or minority popu	Presidential EO 1 project were EJ is within the project ely high or dispro- v-income popul- tionately high ad lations as a res lations as a res	2898) ssues identified? t area? portionate impact ations or minori dverse environn ult of this projec s: sses or farms?	ts to the EJ por ty population nental or hea ct.	pulation? s known in the lth impacts to l	Yes project area ow-income p	No X X X X There will populations

Indiana Department of Transportation	Indiana	Department	of Transportation
--------------------------------------	---------	------------	-------------------

0015070

County Knox

Route SR 159 Des. No.

Project No. S

STP-4942

If a Business Information Survey or Conceptual Stage Relocation Plan has been conducted, discuss the results in the Remarks section.

Remarks:	No relocations of people, businesses, or farms will take place as a result of this project.					
		 A set to a second A set to a second A set to a set to a second seco				

SECTION H - PUBLIC INVOLVEMENT

Every Federal action requires some level of public involvement, providing for early and continuous opportunities throughout the project development process. The level of public involvement should be commensurate with the proposed action.

Discuss what public involvement activities (legal notices, letters to affected property owners and residents, meetings, special purpose meetings, newspaper articles, etc.) have occurred for this project.

Remarks:	Historic Properties	s Affected" was adv ent period closed 30	ertised in the Vince	nts of Section 106, FHWA's finding of "No ennes Sun-Commercial on April 26, 2007. At of the public notice and the affidavit of
	×		$\delta = (y_1)^{-1}$	
				and the second

Public Controversy on Environmental Grounds

Will the project involve substantial controversy concerning community and/or natural resource impacts?

Remarks:

This project will not cause public controversy concerning community or natural resource impacts.

This is page 15 of 18, which is part of: <u>SR 159 Bridge over Wells Ditch, Des # 0015070</u>

Date: 6/13/07

Yes

No

Х

This is page 16 of 18, which is part of:

SR 159 Bridge over Wells Ditch, Des # 0015070

SECTION	I – HAZARDOUS MATERIAL	S & REGULATI	ED SUBSTANC	ES		
	· · · · · · · · · · · · ·			Documentation		
Phase II Pre	vestigation al Site Assessment (ISA) eliminary Site Investigation(PSI) cifications for Remediation requir	ed?		Yes X X X X X X X X X		:
Include a sun Remarks:	Mary of findings for each investion A red flag survey was complete Materials Unit of OES. No project area. A site inspection permanent or temporary right time.	eted on Novemb otentially hazard n did not show a	ous sites were i any evidence of	dentified in the p hazardous mate	project vicinity or rials within the	r in the 🗠
SECTION .	J – PERMITS CHECKLIST					
	inary Permit Determination		<u>Required</u>	<u>Not Required</u>	Complete Yes No	
Indiv Nati Reg Pre- Othe Wett IDEM Sect Isola Rule Othe Wett Strea IDNR Cons Navi Lake Othe Mitig US Coast G	land Mitigation required tion 401 WQC ated Wetlands determination a 5 ar land Mitigation required am Mitigation required struction in a Floodway igable Waterway Permit a Preservation Permit				? ? ? ? ? ? ? ? ? ? ? ? ? ? ? ? ? ? ?	
·						

Indiana Department of Transportation

County Knox³ Route

Des. No. __0015070 SR 159

6/13/07

Indiana Department of Transportation

С	County Knox Route	^{s.} SR 159	Des. No. 0015070	Project No.	STP-4942
Remarks:	Permits may be required for this to OES to process permits. Pleas permits will be required.	se note that thi	is stream is a Waters	of the U.S. and the	necessary
		ana ang sang sang sang sang sang sang sa		n in an	an tai An Arthrean An Arthrean Anna Anna Anna Anna Anna Anna Anna A
		·			

SECTION K- ENVIRONMENTAL COMMITMENTS MADE INCLUDING RESOURCES TO BE AVOIDED

Information below must be included on Commitments Summary Form. List all commitments, indicating which are firm and which are optional.

Remarks:	If any archaeological artifacts or human remains are uncovered during construction, demolition, or earthmoving activities, state law requires that the discovery must be reported to the Department of Natural Resources within two business days. Any further disturbance will cease until an INDOT, CRS archaeologist is contacted and mitigation is completed.
	Erosion control measures will be taken as if this project had a Rule 5 Erosion Control Permit.
	All permit regulations will be followed.
	If hazardous materials are found, work will cease and the Hazardous Materials Department at the Office of Environmental Services will be contacted.
	If any scope changes take place, the Vincennes District Planning and Programming Office shall be consulted. A scope change could cause this environmental document to no longer be valid.
	المحلي محليها من الدارية من المحلية المحلية المحلية المحلية المحلية المحلية المحلية المحلية المحلية محلية المح المحلية المحلية المحلية المحلية المحلية المحلية المحلية المحلية
	가 가져 주셨다. 이는 사람 가 있는 것은 사람이 가지 않는 것은 가장은 가장을 가지 않는 것이 가지 않는 것이 가지 않는 것이 같다. 가 나는 것은 것은 것이 가지 않는 것이 같은 것이 있는 것이 같은 것이 같이 같이 같이 같이 같이 같 같은 것이 같은 것이 같이 같

This is page 17 of 18, which is part of: SR 159 Bridge over Wells Ditch, Des # 0015070

SR 159 Bridge over Wells Ditch, Des # 0015070 Form version: March 2007

Attachment 2

6/13/07 Date:

SECTION L- EARLY COORDINATION

This is page 18 of 18, which is part of:

County

Please list the date coordination was sent and all agencies that were contacted as a part of the development of this Environmental Study. Also, include the date of their response and if they failed to respond so indicate.

Agency	Sent Date	Response Date
US Fish & Wildlife	2/13/07	2/20/07 – Project falls under PA
NRCS	2/13/07	5/15/07 – Sent Farmland Conversion Impact Sheet (sent filled out copy back 4/26/07)
Indiana Geology Survey	2/13/07	4/24/07 – No resources impacted
INDOT Aeronautics	2/13/07	3/21/07 - No impact
National Park Service	2/13/07	No Response
Federal Highway Administration	2/13/07	No Response
Wayne-Hoosier National Forest	2/13/07	No Response
Department of Army	2/13/07	3/21/07 - No impacts
Second Coast Guard District	2/13/07	2/21/07 – No impacts
IDEM	2/13/07	2/13/07 – Auto Response has been incorporated to CE
SHPO	3/16/07	5/16/07 – No Historic Properties Affected
Historic Landmarks Foundation of Indiana	3/16/07	4/3/07 - No objections
Knox County Historian	3/16/07	No Response
Vincennes/Knox County Preservation Assoc.	3/16/07	No Response

No impacts are anticipated based on the Early Coordination Responses.

*If the resource is not present, the remainder of this subject section will not be completed **If the resource is present but no impacts are anticipated, the reason why is described under Remarks. ***Any impacts, mitigation, and agency coordination are described under Remarks and coordination letters are attached.

****If "no", discuss in the Remarks details how this determination was made.

*****If the proposed action has multiple wetlands, this section should be filled out for each wetland.

Remarks:

Knox Route

SR 159 Des. No. 0015070

Indiana Department of Transportation

Project No. STP-4942

Additional Information (AI) to CE Level 2 Dated 6/18/07 SR 159 Bridge Replacement over Wells Ditch Des # 0015070

The original Environmental Document is a CE Level 2. It was completed 6/18/07. This AI is being written due to the change in the Maintenance of Traffic (MOT) scheme. The original MOT consisted of closing the road. The MOT was changed to a temporary runaround. The temporary runaround will be built to the west of the existing structure.

A lesser amount of permanent right-of-way is required for the project as compared to what was stated in the Environmental Document, while an increased amount of temporary right-of-way is required. Total permanent right-of-way required will be 0.53 acres compared to 1.2 acres assumed in the Environmental Document. Total temporary right-of-way required will be 3.0 acres, where the Environmental document estimated 0.07 acres.

Coordination was done with the INDOT Office of Environmental Services to ensure that the additional right-of-way due to the runaround would not add additional environmental affects. Joshua Mott from the ecology section confirmed the will be no additional biological effects (wetlands, stream impacts, etc.) due to the additional right-of-way. An updated biological assessment was prepared to reflect the new right-of-way amounts. See Attachment 1 for the updated biological assessment.

Further archaeology was required on the west side of SR 159 because of the addition of the temporary right-of-way. David Moffat with the Office of Environmental Services archaeology section conducted the additional fieldwork. No additional affects were found.

Section 106 coordination was completed with the State Historic Preservation Office (SHPO). After a 30-day review period, they agreed with the "no historic properties affected" finding of the INDOT Office of Environmental Services. See Attachment 2 for the letter from SHPO.

All permit conditions will have to be followed to minimize environmental impacts as stated in the Environmental Document.

AI Prepared by: Environmental/Scoping Engineer, Brittney Smith, E.I. Signature: <u>Bittnuy</u> Smith Date: <u>B/14/08</u>

Al Reviewed by: Environmental/Scoping Manager, Wayne Dittelberger, P.E. Signature: Wayne Dittelberger, Date: 8/18/09

Attachment 1 Updated Biological Assessment

Biological Assessment SR 159 Bridge Replacement Bridge over Tilley Ditch Designation Number 0015070

Prepared By: Joshua Mott, Environmental Scientist December 4, 2006

A biological assessment was conducted by the Ecology Unit of the Office of Environmental Services of INDOT for the immediate area surrounding the bridge over Tilley Ditch in Knox County on November 15, 2006.

The project is located in the Southwestern Lowlands Natural Region Glaciated Section as described by Homoya *et al.* (1985). Natural communities in this section are commonly flatwoods communities dominated by *Carya spp.* and *Quercus spp*. Other trees that are common to these flatwood communities include *Celtis occidentalis* (hackberry), *Acer rubrum* (red maple), *A. saccharinum* (silver maple), and *Fraxinus pennsylvanica* (green ash). Faunal species that are characteristic of this section include *Lampropeltis* (prairie kingsnake) and *Rana areolata* (crawfish frog).

Fraxinus pennsylvanica was observed in the slim riparian zone along Tilley Ditch during the biological assessment suggesting that the area may have been a flatwood community at one time. No other species common with this community were observed. Other plant species observed were *Ulmus americana* (American elm), *Morus sp.* (mulberry), and *Festuca sp.* (fescue).

The project is within the range of two federally endangered species and one federally threatened species, but there were no indicators of the species or critical habitat at the site. The only faunal observations were *Procyon lotor* (raccoon) tracks along the stream.

The northeast quadrant was mostly residential with a drive that came to the road. The northwest and southwest quadrants were almost entirely row crops with the exception of the mown grass within the existing right-of-way. The southeast quadrant was mown grass that was the lawn to a small water works facility. The terrain throughout the landscape was gently rolling. No indicators of wetlands were observed.

The area surrounding the project is typical of that region of Indiana in that the area is primarily farmed due to the highly alluvial soils characteristic of the natural region that it is in. For the data sheets, maps of the project location and pictures of the project area see attached pages.

BIOLOGICAL ASSESSMENT FORM

Road: <u>SR 159</u>	Des. No: _ <u>0015070</u>	Project No: _ <u>S</u>	STP-4942-003	County:	Knox	
Project Description	: Bridge Replacement					
Project Location: Bridge over Tilley Ditch, 2.49 miles north of SR 67						

 Natural Region and Section:
 Southwestern Lowlands -Glaciated

 8-Digit Watershed:
 05120111
 USGS Quadrangle:
 Bicknell
 Soil Survey Map Sheet _17_____

<u>RIGHT-OF-WAY BY LAND USE TYPE</u>

Permanent Right-of-way

Land Use Type	R/W (ha)	R/W (ac)
Commercial	0	0
Industrial	0	0
Residential	0	0
Agricultural	0.21	0.53
Wooded	0	0
Total Perm R/W	0.21	0.53

Temporary Right-of-way

Land Use Type	R/W (ha)	R/W (ac)
Commercial	0	0
Industrial	0	0
Residential	0	0
Agricultural	1.21	3
Wooded	0	0
Total Temp R/W	1.21	3.0

Is the project located in an urban or a rural setting? <u>rural</u> Is land use in the project changing? Yes No If yes, explain: <u>N/A</u>

QUADRANT DESCRIPTION

Northeast	Mostly residential
Northwest	Agriculture and small riparian zone
Southeast	Mown grass
Southwest	Agriculture with small riparian zone

STREAM INFORMATION

Channel Width: 8 ft.		Channel	Depth:	<u>1 ft.</u>		Maximum	Water	Depth in Channe	el: <u>3 ft.</u>
Substrate Material: (circle	one)	silt		sand		gravel		loose rock	bedrock
Flow Velocity: (circle on	e)	stagnan	t	slow		moderate		swift	rapid
Does the stream contain r	iffle/pool	complex	es?	Yes	No				-
Does the stream contain n	neanders v	within th	e propos	ed right-o	of-way?	Yes 1	No		
Is channel work proposed	as part of	f this pro	ject?	Yes	No	If yes, des	scribe:		
Is aquatic flora present?	Yes	No	If yes, p	lease list	: <u>algae</u>				
Is aquatic fauna present?	Yes	No	If yes, p	lease list	:_ <u>macro</u>	invertebrate	<u>e</u>		
Comments:	· · · · · · · · · · · · · · · · · · ·				· · · · · · · · ·				
TERRAIN Immediate Area:	Depress		Flat		Gently	-		Rolling	Hilly
Extended Area:	Depress	ea	Flat		Gently	Kolling		Rolling	Hilly

TERRESTRIAL WILDLIFE

Fauna Observed or Indicated

Class ¹	Common Name	Scientific Name	Indication ²
Mammal	Raccoon	Procyon lotor	Tracks

¹Mammal, Bird, Reptile, or Amphibian

²Observed Animal, Tracks, Scat, Homes, and/or Markings

Dominant Flora Observed

Strata ¹	Common Name	Scientific Name	Wetland Indicator ²	Location ³
Overstory	American Elm	Ulmus americana	FACW-	Floodplain
Overstory	Green Ash	Fraxinus pennsylvanica	FACW	Floodplain
Overstory	Mulberry	Morus sp.	FAC	Floodplain
Herbaceous	Fescue	Festuca sp.	FACU	Floodplain

¹Overstory, Understory, Vine, or Herbaceous

²UPL, FACU-, FACU, FACU+, FAC-, FAC, FAC+, FACW-, FACW, FACW+, or OBL ³Floodplain, Depression, or Upland

SOILS INFORMATION

Abbreviation	Soil Name	Soil Texture	Drainage Class ¹	Hydric Soil Status ²	Location ³
Wa	Wakeland	Silt loam	SWPD	HI	Depression
HoB2	Hosmer	Silt loam	WD	NH	Upland

¹ED-Excessively Drained, WD-Well Drained, MWD-Moderately Well Drained, SWPD-Somewhat Poorly Drained, PD-Poorly Drained, VPD-Very Poorly Drained

²H-Hydric Soil, HI-Contains Hydric Inclusions, NH-Non-Hydric

³Floodplain, Depression, or Upland

ENDANGERED AND THREATENED SPECIES

Is this project located within the range of any Federally Endangered or Threatened Species? Yes No If yes, please list below.

Common Name	Scientific Name	Status	Suitable Habitat Present
Indiana Bat	Myotis sodalist	Endangered	Yes No
Bald Eagle	Haliaeetus leucocephalus	Threatened	Yes No
Fat Pocketbook	Potamilus capax	Endangered	Yes No
			Yes No
			Yes No

Will any of the above listed species be impacted by the planned improvements? Yes No

NATURAL AREAS

Are there any natural areas located within 5 miles of the project area? Yes No If yes, please list below.

Property Name	Ownership	Proximity to Project
Yocum Woods Wildlife Mgmt. Area	State of Indiana	4.72 miles NW of project

Will any of the above listed properties be impacted by the planned improvements? Yes No

WETLAND INFORMATION

Are wetlands mapped within or adjacent to project limits? Yes No

If yes, please list below.

Wetland Type	Abbreviation	Location within Project	Confirmed in Field?		
			Yes	No	Undetermined
			Yes	No	Undetermined
			Yes	No	Undetermined
			Yes	No	Undetermined
			Yes	No	Undetermined
			Yes	No	Undetermined
			Yes	No	Undetermined
			Yes	No	Undetermined

Were any of the following wetland indicators observed in or adjacent to project limits?

	Yes	<u>No</u>	Location within Project
Standing Water		<u>X</u>	
Saturated Soil		<u>X</u>	
Depressional Areas		X	
Water Marks on Trees		<u>X</u>	
Drift Lines		<u>X</u>	
Fluted Tree Trunks/Roots		X	
Sediment Deposits		<u>X</u>	
Water Stained Leaves		<u>X</u>	
Other		<u>X</u>	

Is there a potential for impacts to jurisdictional wetlands as a result of the planned improvements? Yes No Comments:

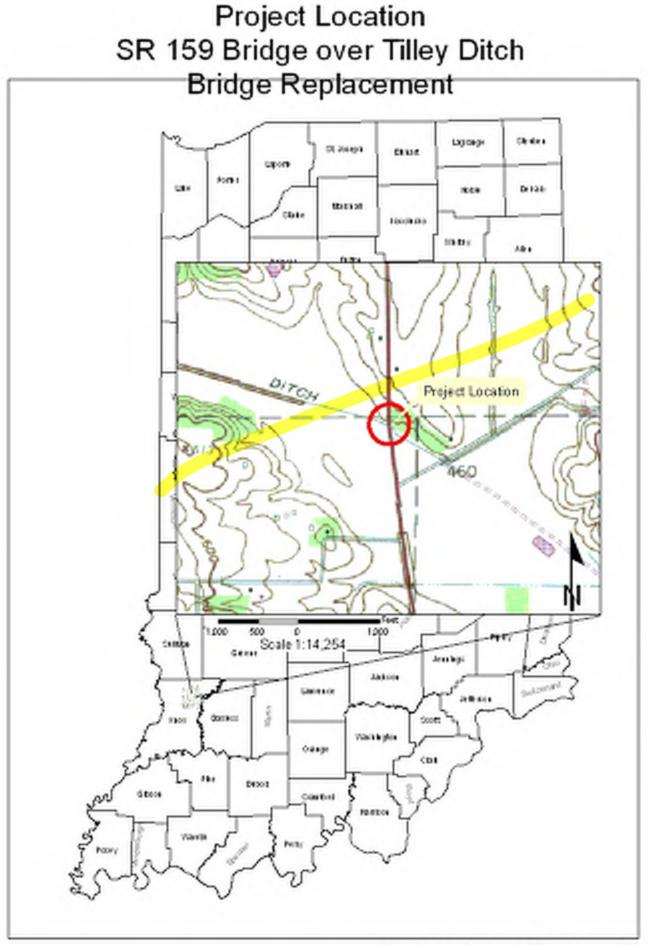
GENERAL PROJECT COMMENTS

The NWI showed that there are two palustrine emergent seasonally flooded wetlands to the southwest of the project area but it does not seem likely that these will be impacted by the project due to runoff or any other factors.

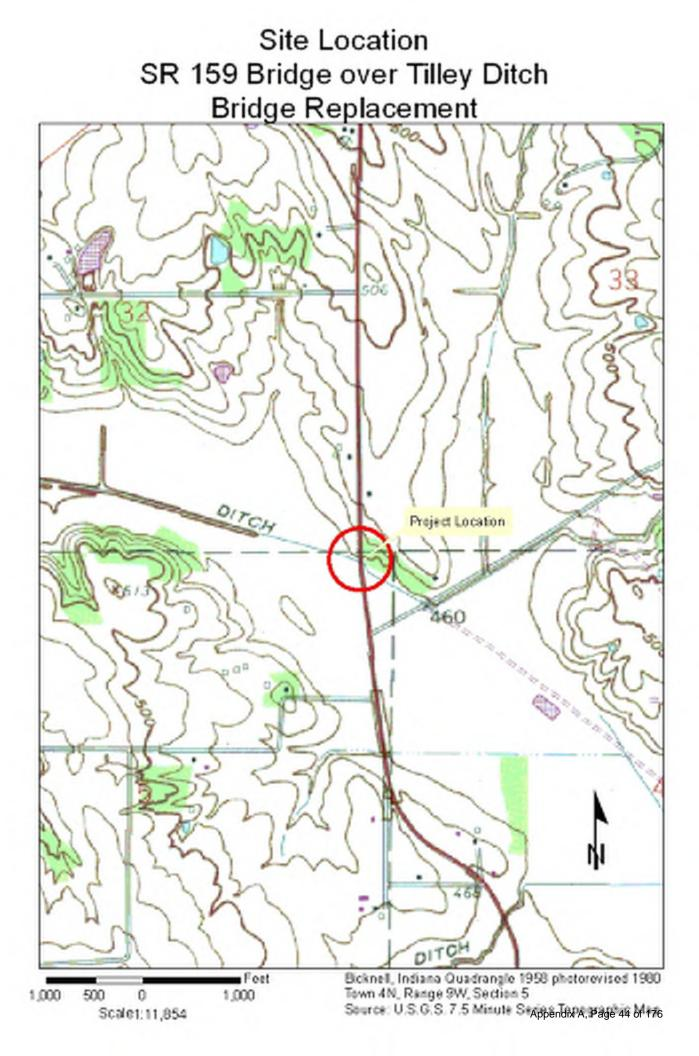
ATTACHMENTS

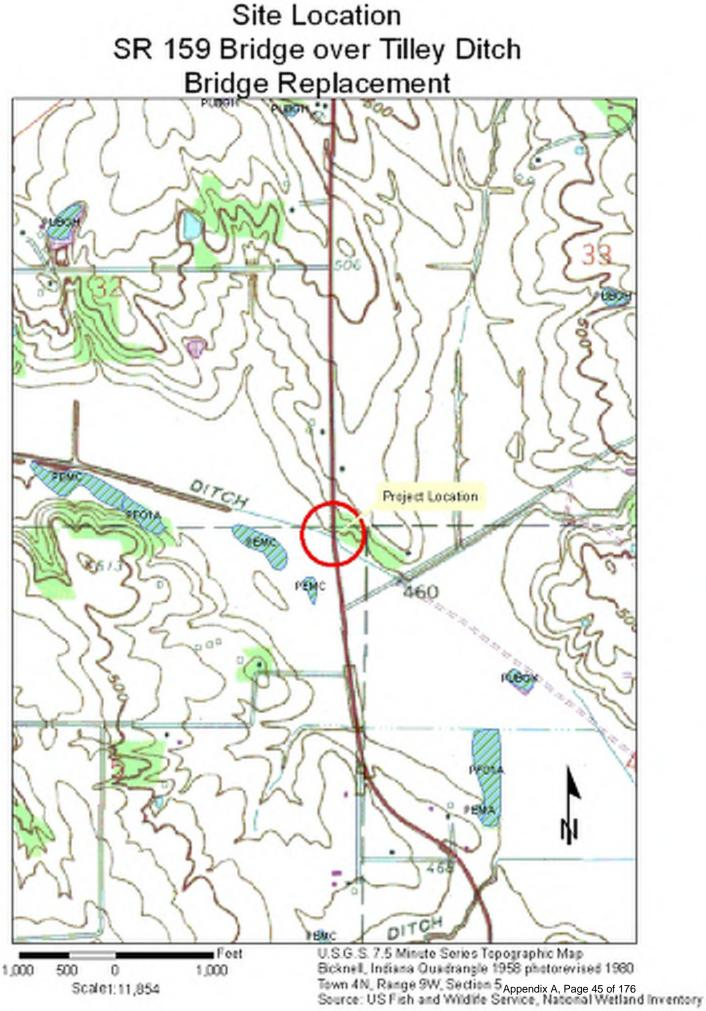
State/Location Map USGS Quad Map NWI Map Soils Map Aerial Photograph Project Graphics or Written Description Photographs Hydraulics Report

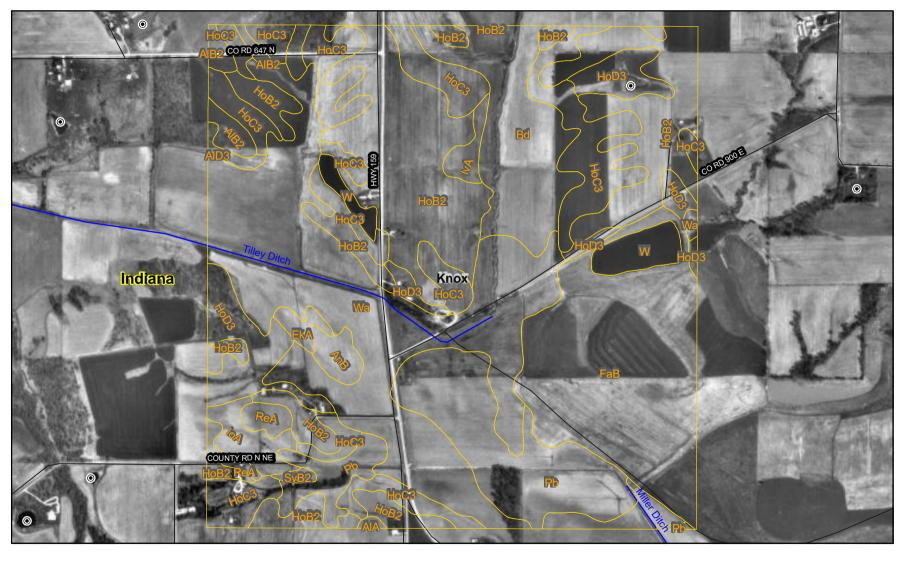
> Performed by: <u>Mott, Collins, Myers, Faust-Hamblin, Pfouts</u> Date: <u>11-15-2006</u>




Dianel Induce Cuscome 555, photometer 1900 Ton 4N, Rappe 7W, Section 5 Source U.S.O.S. 7 5 Minute Strict Toopstoff Map Appendix A, Page 43 of 176











Appendix A, Page 46 of $176_{11/3/2006}$ Page 1 of 3

SOIL SURVEY OF KNOX COUNTY, INDIANA

Г

MAP LEGEND	MAP INFORMATION
Soil Map Units	
Cities	Source of Map: Natural Resources Conservation Service
Detailed Counties	Web Soil Survey URL: http://websoilsurvey.nrcs.usda.gov
Detailed States	
Interstate Highways	Coordinate System: UTM Zone 16
Roads	Soil Survey Area: Knox County, Indiana
Rails	Spatial Version of Data: 1
Water	Soil Map Compilation Scale: 1:15840
Hydrography	
Oceans	
▲▼▲→	
Escarpment, non-bedrock	
Gulley	
IIIIIIIIIII Levee	
····· Slope	
• Blowout	
Borrow Pit	
* Clay Spot	
 Depression, closed 	
= Eroded Spot	
🔀 Gravel Pit	
Gravelly Spot	
\sim Gulley	
\wedge Lava Flow	
Landfill	Map comprised of aerial images photographed on these dates:
😐 Marsh or Swamp	1998
Miscellaneous Water	
Rock Outcrop	
+ Saline Spot	
Sandy Spot	
Slide or Slip	
♦ Sinkhole	
ø Sodic Spot	The orthophoto or other base map on which the soil lines were compiled and
🛎 Spoil Area	digitized probably differs from the background imagery displayed on these ma
O Stony Spot	As a result, some minor shifting of map unit boundaries may be evident.
C Very Stony Spot	
 Perennial Water 	Web Soil Survey 1.1 Appendix A, Page 47 of 1

Map Unit Legend Summary

Knox County, Indiana

Map Unit Symbol	Map Unit Name	Acres in AOI	Percent of AOI
AlA	Alford silt loam, 0 to 2 percent slopes	0.8	0.1
AlB2	Alford silt loam, 2 to 6 percent slopes, eroded	8.7	1.2
AlD3	Alford silt loam, 12 to 18 percent slopes, severely eroded	2.4	0.3
AnB	Alvin fine sandy loam, 2 to 6 percent slopes	6.3	0.8
Bd	Birds silt loam, rarely flooded	51.7	6.9
EkA	Elkinsville silt loam, 0 to 2 percent slopes	3.8	0.5
FaB	Fairpoint parachannery silt loam, 0 to 8 percent slopes	107.6	14.3
HoB2	Hosmer silt loam, 2 to 6 percent slopes, eroded	155.9	20.7
HoC3	Hosmer silt loam, 6 to 12 percent slopes, severely eroded	99.0	13.1
HoD3	Hosmer silt loam, 12 to 18 percent slopes, severely eroded	40.0	5.3
IoA	Iona silt loam, 0 to 2 percent slopes	10.3	1.4
IvA	Iva silt loam, 0 to 2 percent slopes	5.0	0.7
Pb	Patton silt loam	69.4	9.2
ReA	Reesville silt loam, 0 to 2 percent slopes	7.0	0.9
SyB2	Sylvan silt loam, 2 to 6 percent slopes, eroded	1.4	0.2
W	Water	14.1	1.9
Wa	Wakeland silt loam, frequently flooded	170.5	22.6

Site Location SR 159 Bridge over Tilley Ditch Bridge Replacement



300

300 150 Scale1:2,813

0

Aerial Photograph 2005 Town 4N, Range 9W, Section 5 Source: 2005 Indiana OrthophoAppendix A, Page 49 of 176 Framework Data www.indianamap.org)



Looking at downstream section of bridge over Tilley Ditch.



Looking downstream from bridge.



Looking at southwestern quadrant of project area.



Looking upstream of bridge to be replaced.



Looking at northeastern quadrant of project.



Looking at southeastern quadrant of project.



Looking at upstream side of bridge over Tilley Ditch.



Looking at upstream side of bridge over Tilley Ditch.



Looking at northwestern quadrant of project.

Attachment 2 SHPO Coordination



Indiana Department of Natural Resources

Division of Historic Preservation & Archaeology+402 W. Washington Street, W274 - Indianapolis, IN 46204-2739 Phone 317-232-1646+Fax 317-232-0693 - dhpa@dnr.IN.gov



Mitchell E. Daniels, Jr., Governor Robert E. Carter, Jr., Director

July 14, 2008

Christopher Koeppel Cultural Resources Section Office of Environmental Services Indiana Department of Transportation 100 North Senate Avenue, Room N642 Indianapolis, Indiana 46204

Federal Agency: Federal Highway Administration ("FHWA")

Re: Notification of the INDOT's finding of "no historic properties affected," on behalf of the FHWA, concerning the replacement of Bridge #159-42-6350B carrying SR 159 over Wells Ditch (Tilley Ditch) (Designation #0015070; DHPA #1862)

Dear Mr. Koeppel:

Pursuant to Section 106 of the National Historic Preservation Act (16 U.S.C. § 470f), 36 C.F.R. Part 800, and the "Programmatic Agreement among the Federal Highway Administration, the Indiana Department of Transportation, the Advisory Council on Historic Preservation, the Indiana State Historic Preservation Officer regarding the implementation of the Federal Aid Highway Program in the State of Indiana," the staff of the Indiana State Historic Preservation Officer has conducted an analysis of the materials dated July 8, 2008 and received on July 10, 2008, for the above indicated project in Widner Township, Knox County, Indiana.

As previously indicated, we have not identified any historic buildings, structures, districts, objects, or archaeological resources listed in or eligible for inclusion in the National Register of Historic Places within the probable area of potential effects.

Therefore, we concur with the INDOT's July 8, 2008 finding, on behalf of the FHWA, that there are no historic buildings, structures, districts, objects, or archaeological resources within the area of potential effects that will be affected by the above indicated project.

If any archaeological artifacts or human remains are uncovered during construction, demolition, or earthmoving activities, state law (Indiana Code 14-21-1-27 and 29) requires that the discovery must be reported to the Department of Natural Resources within two (2) business days. In that event, please call (317) 232-1646. Be advised that adherence to Indiana Code 14-21-1-27 and 29 does not obviate the need to adhere to applicable federal statutes and regulations.

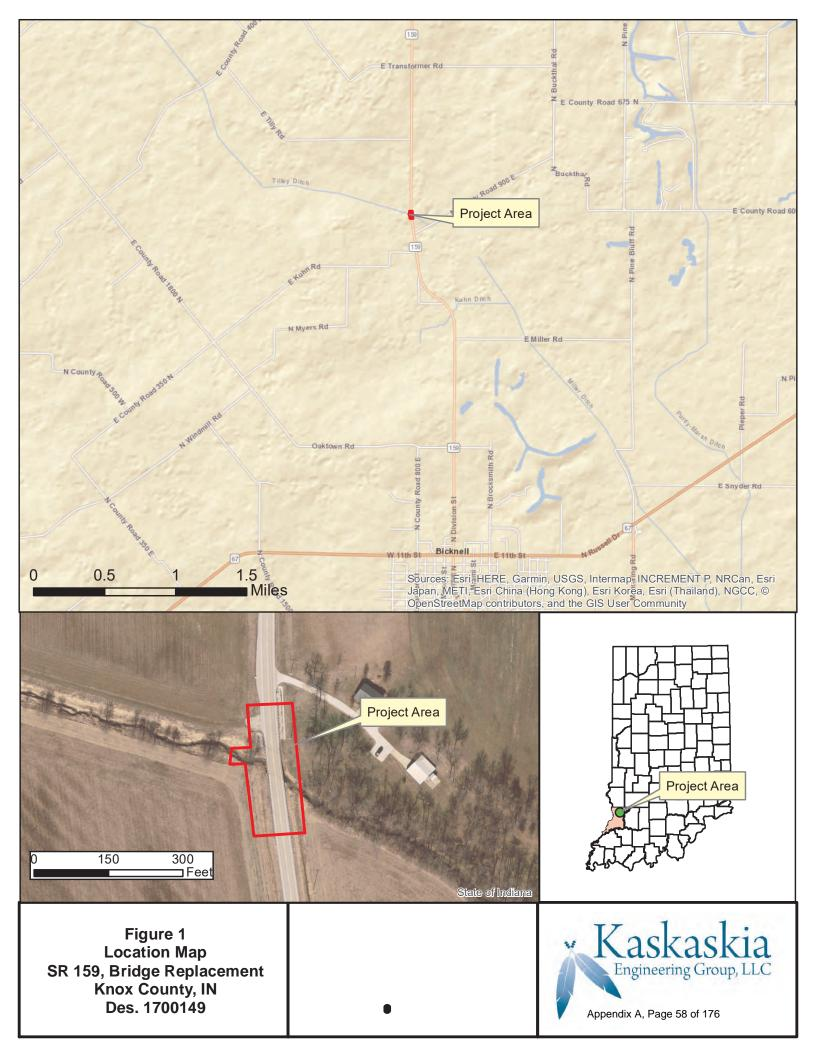
If you have questions about archaeological issues please contact Amy L. Johnson at (317) 232-6982 or ajohnson@dnr.IN.gov. If you have questions about buildings or structures please contact Shana Kelso at (317) 232-3491 or skelso@dnr.IN.gov.

Very truly yours,

Jamès A. Glass, Ph.D. Deputy State Historic Preservation Officer

JAG:SNK:snk

Appendix B of the AI approved March 30, 2020



DES 1700149: SR 159 over Wells Ditch, Bridge Replacement, Knox County Photos Taken: 09/12/19





Photo Log

DES 1700149: SR 159 over Wells Ditch, Bridge Replacement, Knox County Photos Taken: 09/12/19



DES 1700149: SR 159 over Wells Ditch, Bridge Replacement, Knox County Photos Taken: 09/12/19





Photo Log

DES 1700149: SR 159 over Wells Ditch, Bridge Replacement, Knox County Photos Taken: 09/12/19



4

DES 1700149: SR 159 over Wells Ditch, Bridge Replacement, Knox County Photos Taken: 09/12/19



DES 1700149: SR 159 over Wells Ditch, Bridge Replacement, Knox County Photos Taken: 09/12/19



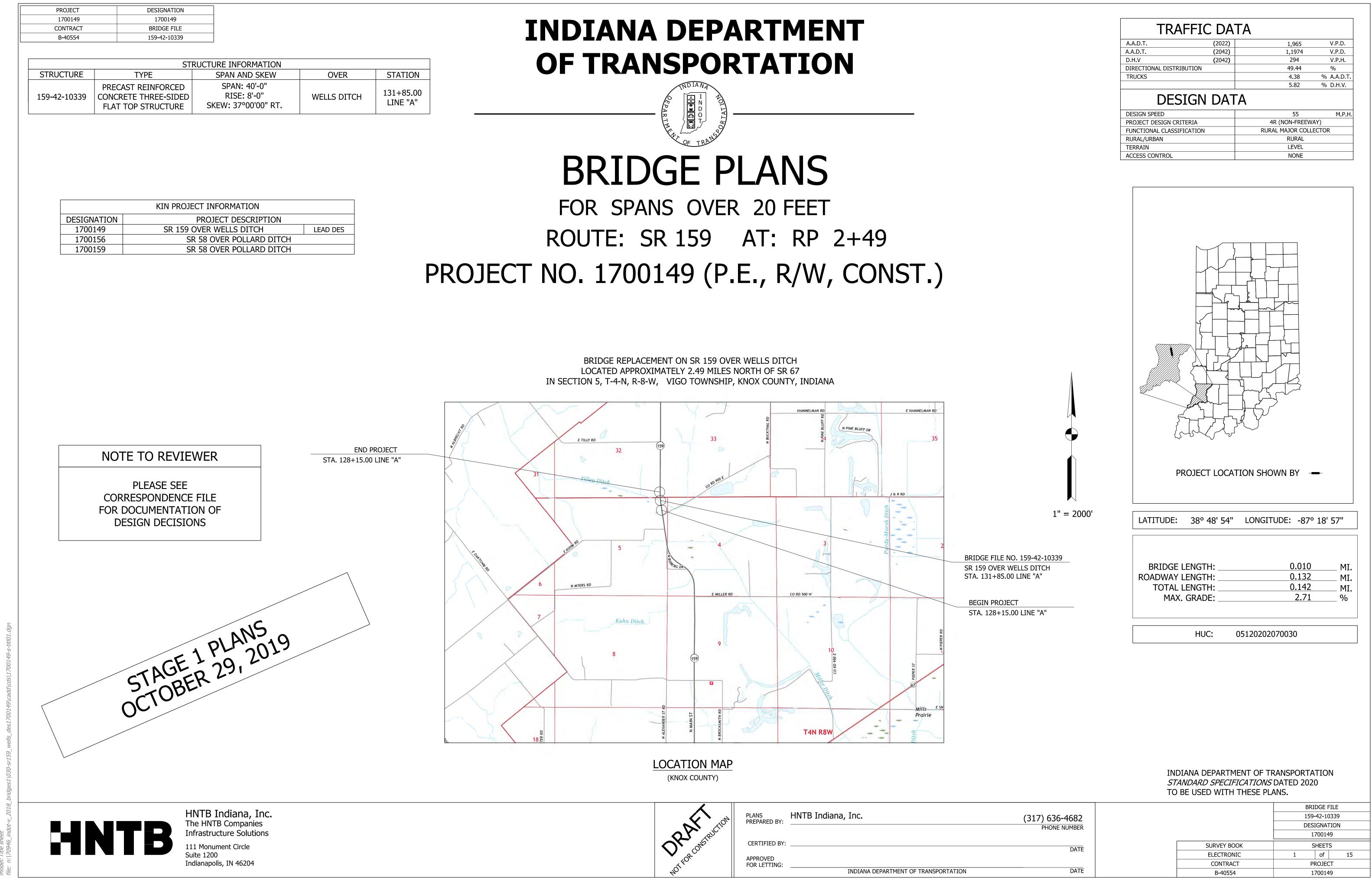
DES 1700149: SR 159 over Wells Ditch, Bridge Replacement, Knox County Photos Taken: 09/12/19



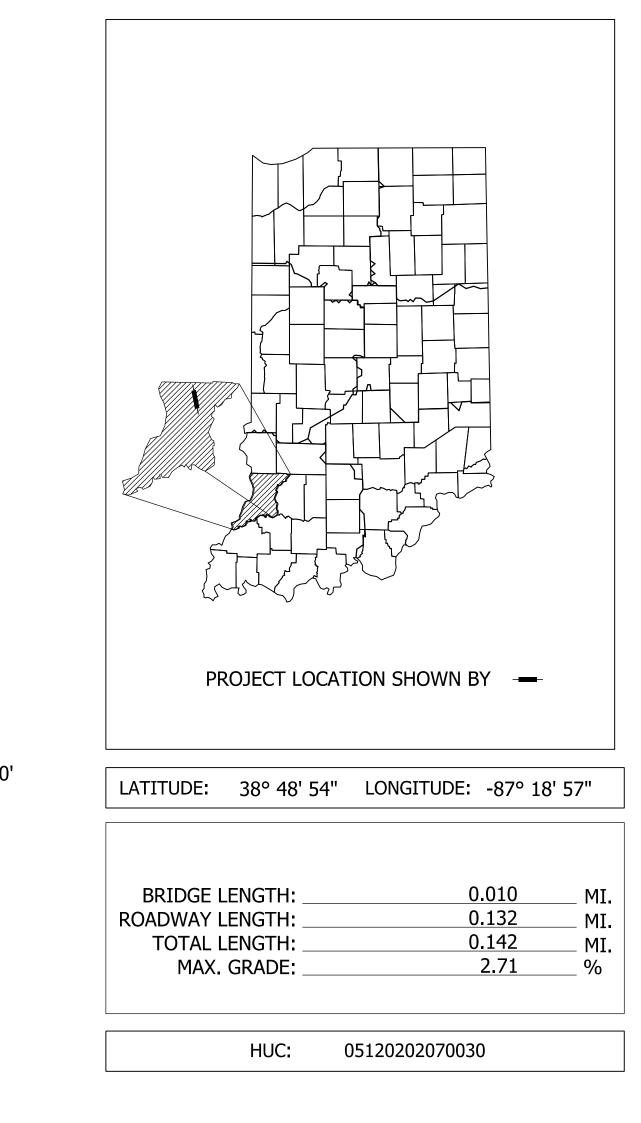
DES 1700149: SR 159 over Wells Ditch, Bridge Replacement, Knox County Photos Taken: 09/12/19

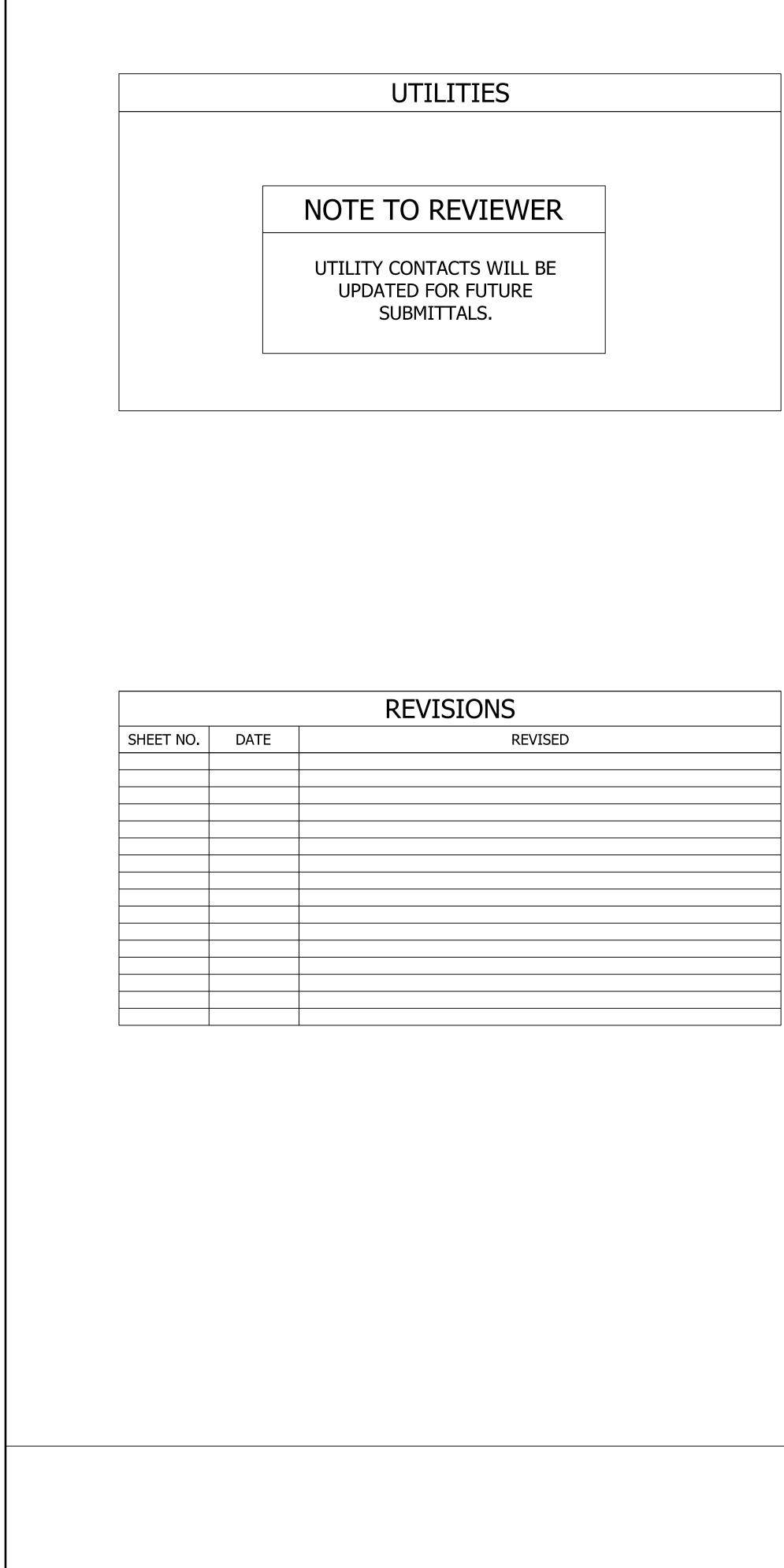


31. Facing north on SR 159 near southern limits of investigated area. RSD 2 on right and RSD 3 on left (Google Earth, Image Date: 09/2012).



TRAFFIC DATA							
A.A.D.T.	(2022)	1,965	V.P.D.				
A.A.D.T.	(2042)	1,1974	V.P.D.				
D.H.V	(2042)	294	V.P.H.				
DIRECTIONAL DISTRIBUTI	ON	49.44	%				
TRUCKS		4.38	% A.A.D.T.				
		5.82	% D.H.V.				
DESIG	IN DATA	l					
DESIGN SPEED		55	M.P.H.				
PROJECT DESIGN CRITERI	A	4R (NON-FREEW)	4Y)				
FUNCTIONAL CLASSIFICAT	ION	RURAL MAJOR COLL	ECTOR				
RURAL/URBAN		RURAL					
TERRAIN		LEVEL					
ACCESS CONTROL		NONE					





e

O A CUCTION	FOR APPROVAL			DATE		
OP CONSTRUCT	DESIGNED:	CLF	DRAWN:	CLF		
NOTED	CHECKED:	MEW	CHECKED:	MEW		

	INDEX					
SHEET NO.	SUBJECT					
1	TITLE					
2	INDEX					
3	TYPICAL SECTIONS					
4-5	MAINTENANCE OF TRAFFIC DETAILS					
6	PLAN AND PROFILE					
7	LAYOUT					
8-9	GENERAL PLAN					
10-15	CROSS SECTIONS					

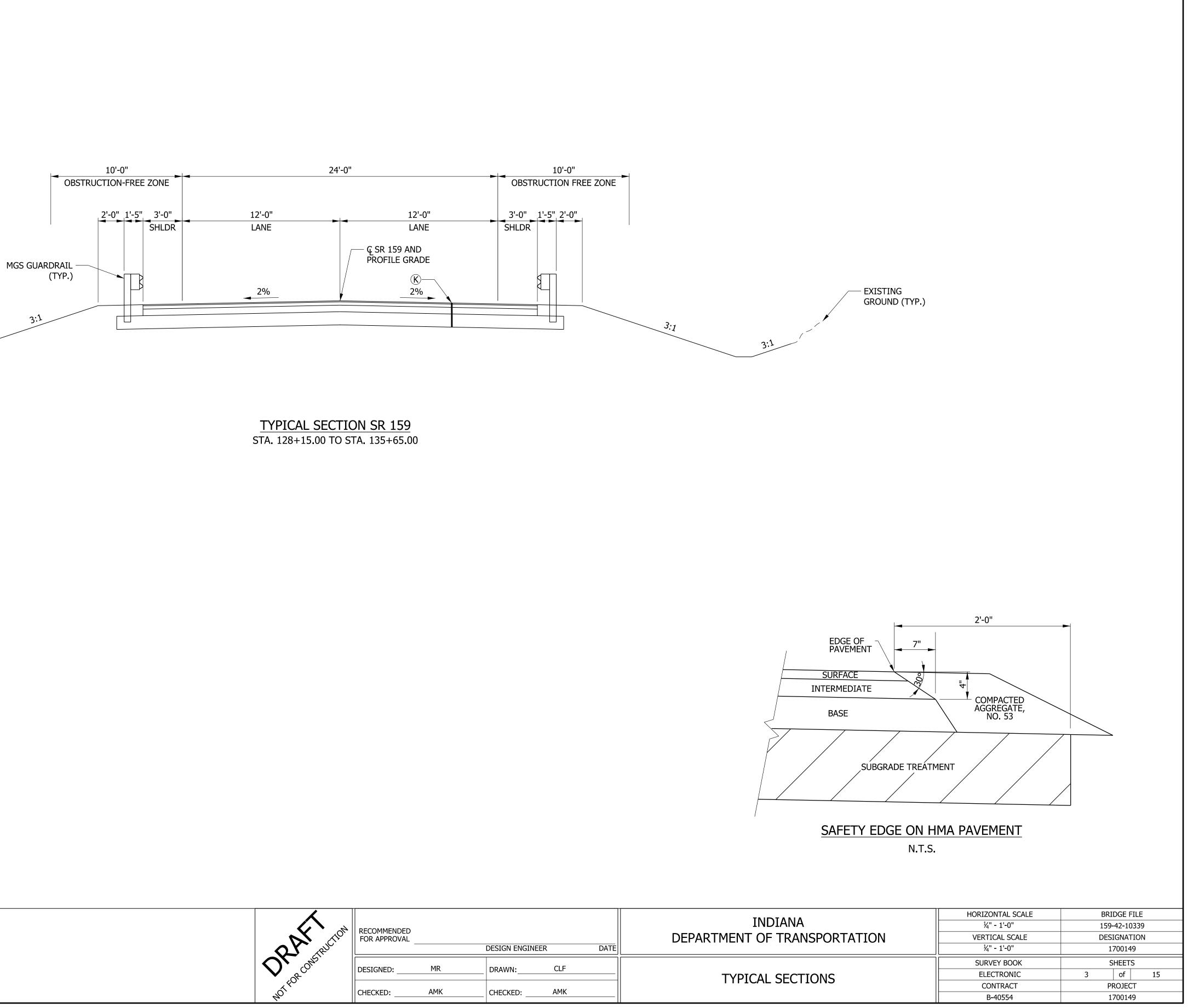
	HORIZONTAL SCALE	BRIDGE FILE		
INDIANA	N/A			
DEPARTMENT OF TRANSPORTATION	VERTICAL SCALE	DESIGNATION		
	N/A	1700149		
	SURVEY BOOK	SHEETS		
INDEX	ELECTRONIC	2	of	15
INDEX	CONTRACT	PROJECT		Т
	B-40554	1700149		



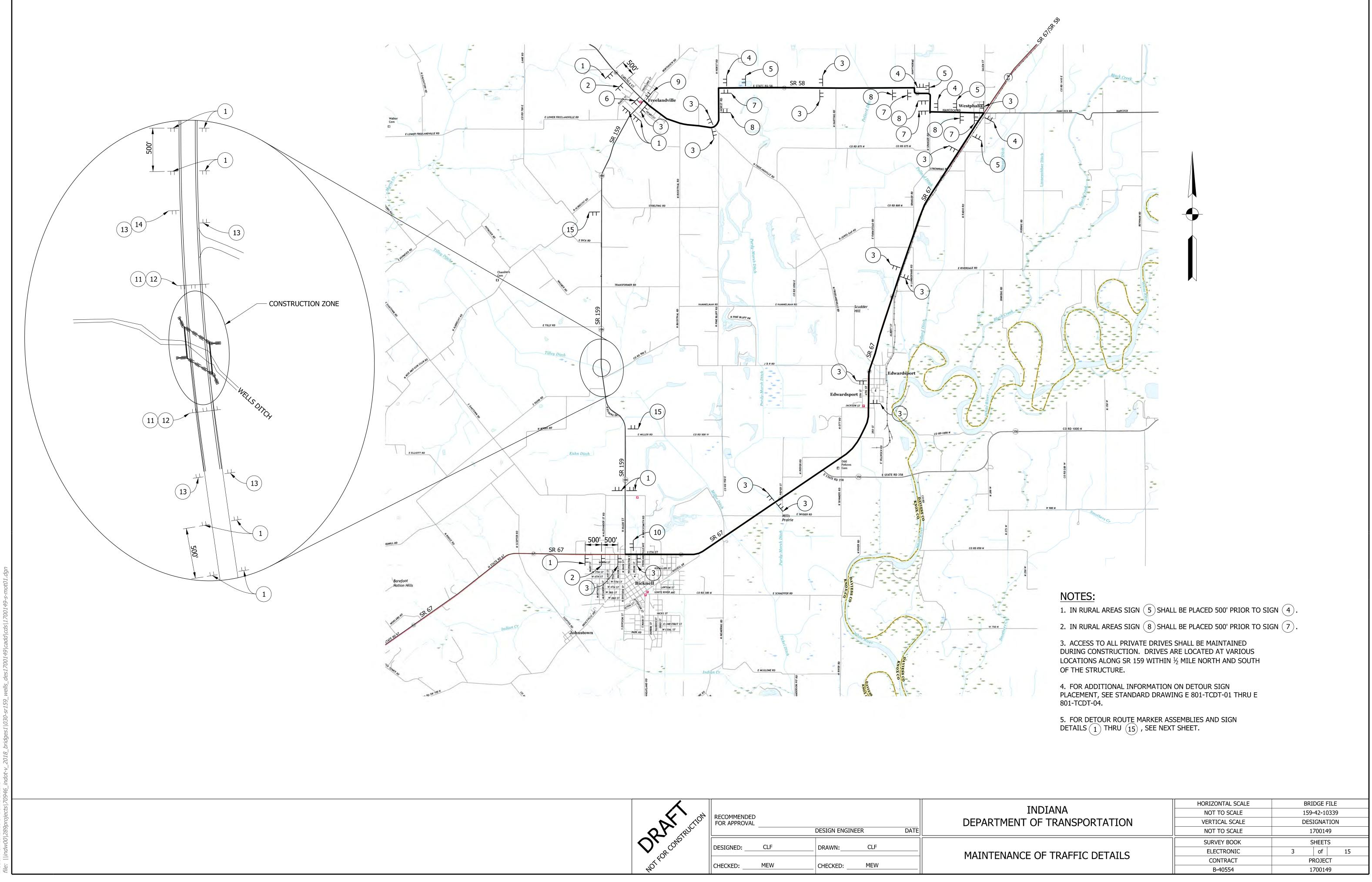
3:1

FINAL PAVEMENT SECTION WILL BE DETERMINED FOR FUTURE SUBMISSIONS FOLLOWING APPROVED PAVEMENT DESIGN.

K QC/QA-HMA, 2, 64, SURFACE, 9.5 MM ON QC/QA-HMA, 2, 64, INTERMEDIATE, 19.0 MM ON QC/QA-HMA, 2, 64, BASE, 25.0 MM ON SUBGRADE TREATMENT, TYPE IC

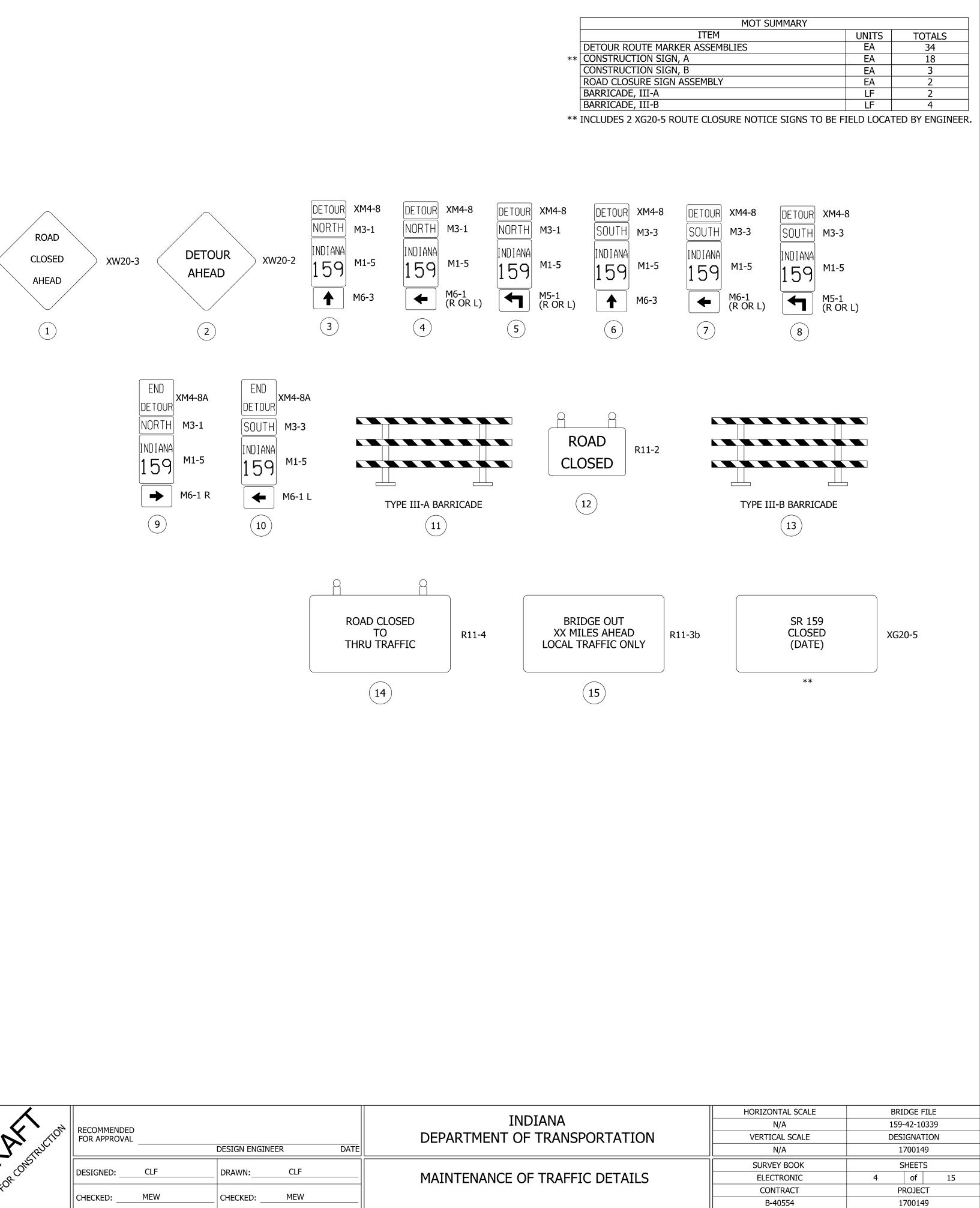


ALOUCHON	RECOMMENDED FOR APPROVAL		DESIGN ENGINEER	DATE	
OP CONSTRUCT	DESIGNED:	MR	DRAWN:	CLF	
A COL	CHECKED:	АМК	CHECKED:	АМК	

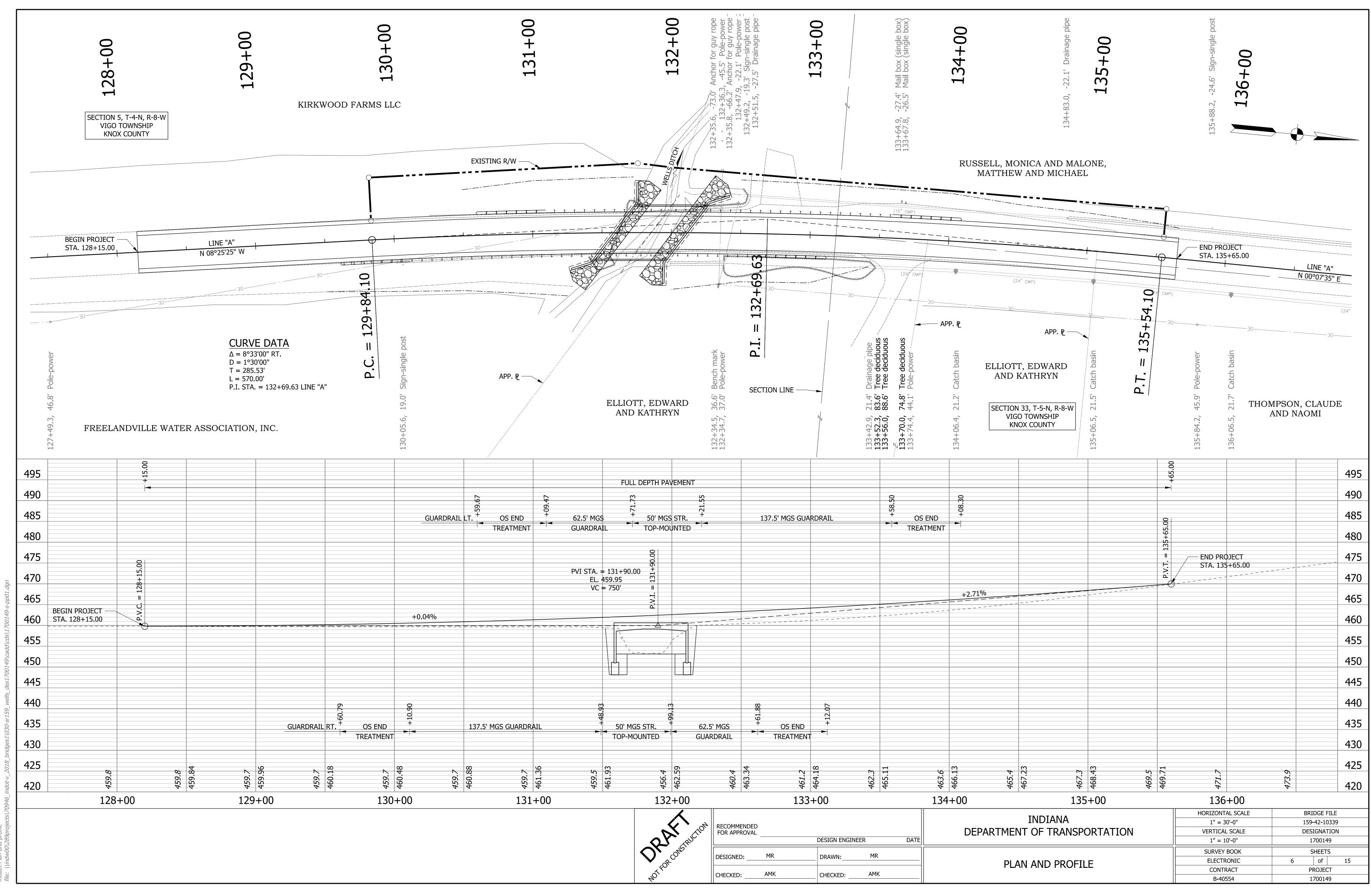


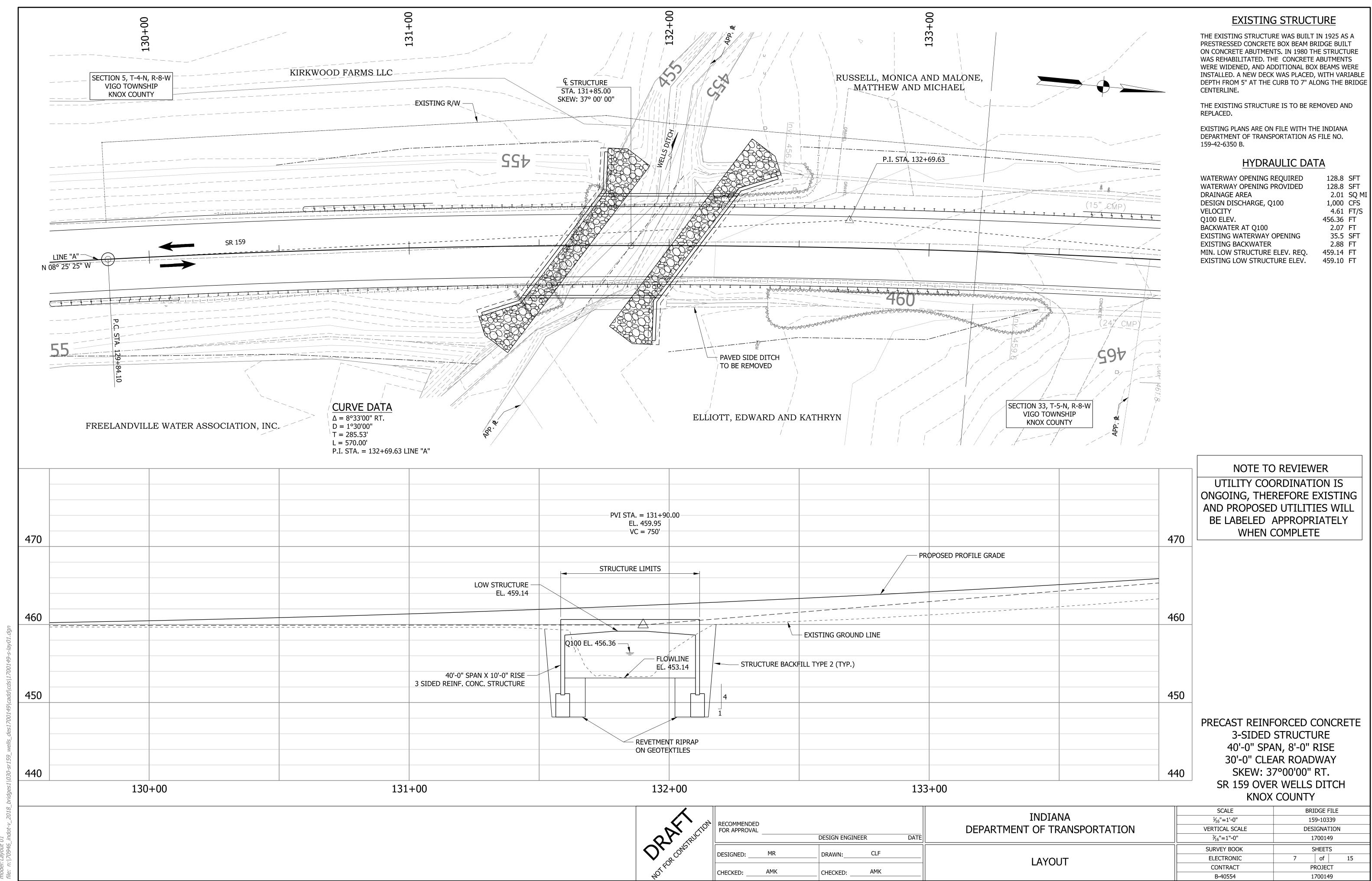
A A R U C T D N D N D N D D D D D D D D	RECOMMENDED FOR APPROVAL		Design Engineer	TE	
O reconst	DESIGNED:	CLF	DRAWN:	CLF	_
NOTE	CHECKED:	MEW	CHECKED:	MEW	_

9:29: 02 00|28 7el: 1el:



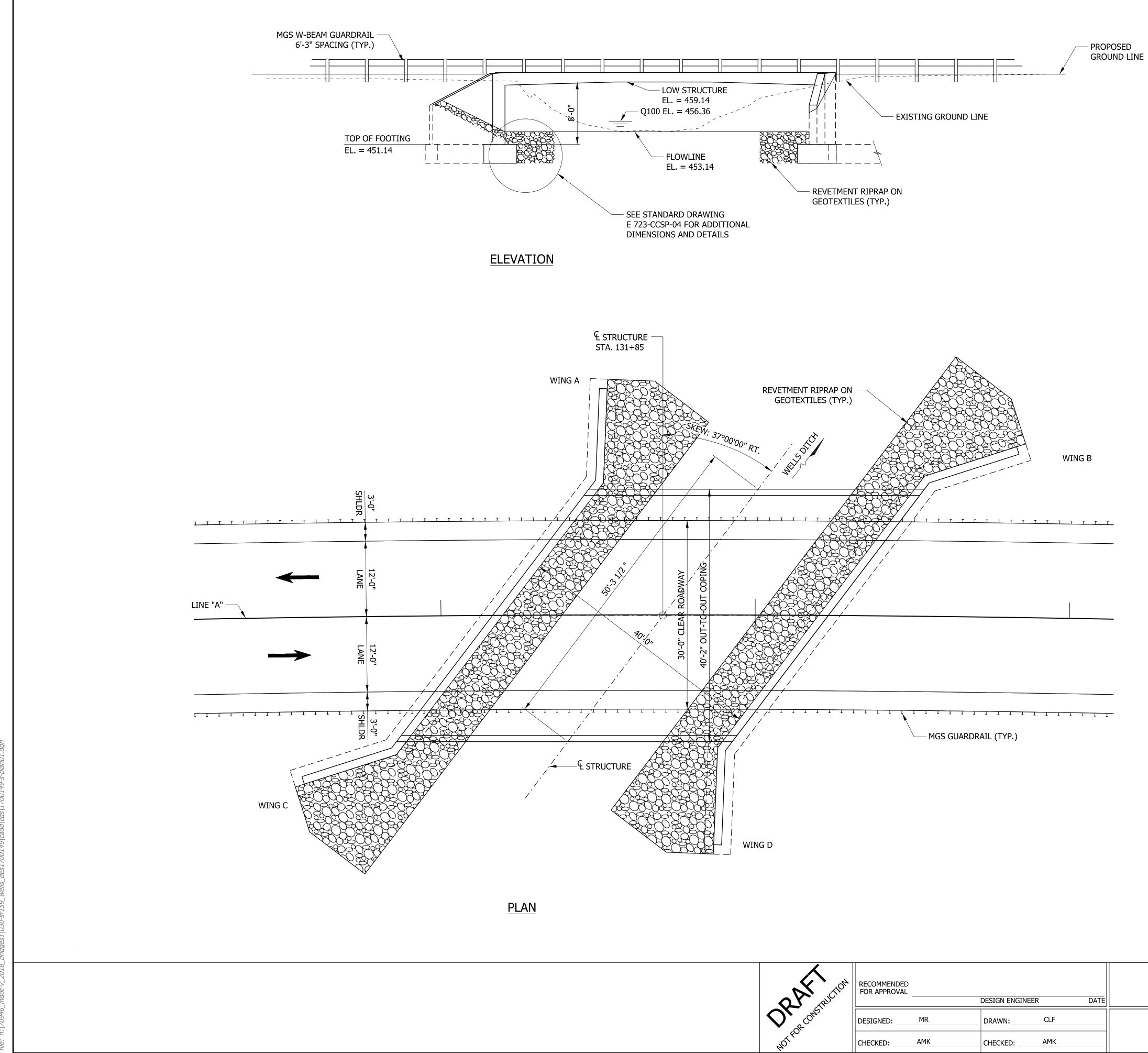
ORAH CONSTRUCTION	RECOMMENDED FOR APPROVAL	DESIGN ENGINEER DATE	
O ^t CORCONS.	DESIGNED:CLF	DRAWN: CLF	
NOTE	CHECKED: MEW	CHECKED: MEW	





	PVI STA. = 131+90.00		
	EL. 459.95 VC = 750'		
	VC - 750		
		PRØ	POSED
	STRUCTURE LIMITS		
LOW STRUCTURE — EL. 459.14			
		EXISTING GROUND LINE	
	Q100 EL. 456.36 FLØWLINE		
40'-0" SPAN X 10'-0" RISE	EL. 453.14 STRUCTURE BAC	KFILL TYPE 2 (TYP.)	
D REINF. CONC. STRUCTURE			
	ON GEOTEXTILES		

A RUCTION	RECOMMENDED FOR APPROVAL		DESIGN ENGINEEF	R DATE	
OP KINGTRUC	DESIGNED:	MR	DRAWN:	CLF	
NOTFO	CHECKED:	АМК	CHECKED:	АМК	



NOTFORCONS RUCT		RECOMMENDED FOR APPROVAL	DESIGN ENGINEER	INDIANA DEPARTMENT OF TRANSPORTATION	HORIZONTAL SCALE ¹ / ₈ " = 1'-0" VERTICAL SCALE ¹ / ₈ " = 1'-0"	BRIDGE FILE 159-42-10339 DESIGNATION 1700149
		DESIGNED: M	IR DRAWN: CLF		SURVEY BOOK ELECTRONIC	SHEETS 8 of 15
	NOTEO.	CHECKED: AI	MK CHECKED: AMK	GENERAL PLAN	CONTRACT B-40554	PROJECT 1700149

GENERAL NOTES

MODIFIED SURFACE SEAL SHALL BE APPLIED TO ALL EXPOSED FACES OF HEADWALLS, WINGWALLS, AND FACE OF STRUCTURE SECTIONS. MODIFIED SURFACE SEAL MAY BE APPLIED TO PRECAST CONCRETE MEMBERS IN THE SHOP OR IN THE FIELD

A THREE-SIDED ARCH-TOPPED OR TRUE-ARCH STRUCTURE WILL NOT BE PERMITTED AT THIS LOCATION.

FOOTING DIMENSIONS SHALL BE DETERMINED BY THE PRECAST UNIT MANUFACTURER.

ALL DIMENSIONS AND ELEVATIONS ARE IN FEET (FT.), EXCEPT AS NOTED.

MAXIMUM NOMINAL SOIL BEARING RESISTANCE = XXXX PSF.

DESIGN DATA

LIVE LOAD

STRUCTURE SHALL BE DESIGNED FOR HL-93 AND PEDESTRIAN LOADING, IN ACCORDANCE WITH AASHTO LRFD BRIDGE DESIGN SPECIFICATIONS, 8TH EDITION, 2017 AND ITS SUBSEQUENT INTERIMS.

DEAD LOAD DESIGN FOR ACTUAL WEIGHT PLUS 35 PSF FOR FUTURE WEARING SURFACE.

SEISMIC DESIGN DATA

SEISMIC PERFORMANCE ZONE = 1ACCELERATION COEFFICIENT = XXXX SEISMIC SOIL PROFILE TYPE = XXXX

DESIGN STRENGTHS

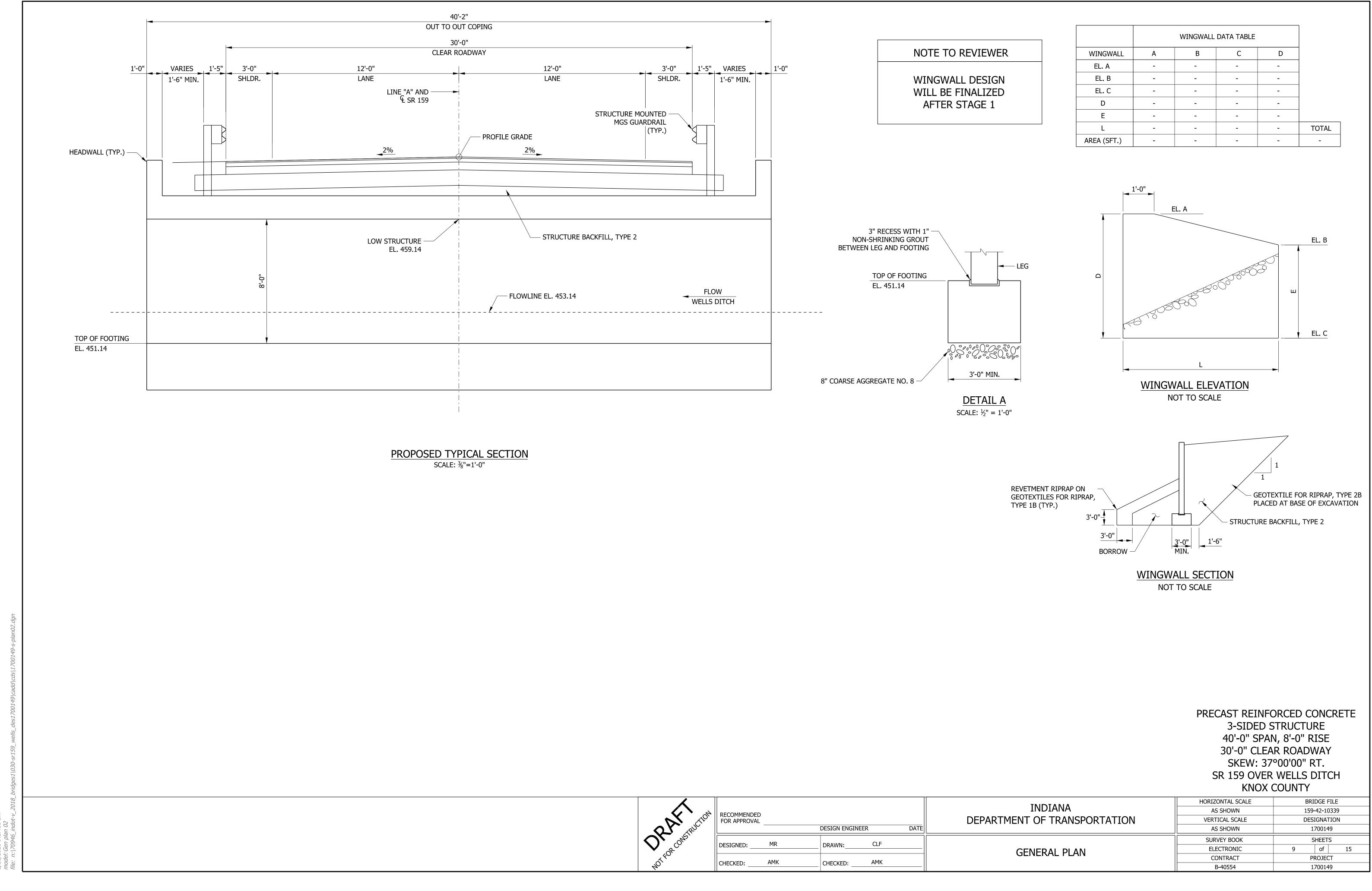
THE MINIMUM DESIGN CONCRETE COMPRESSIVE STRNGTH FOR STRUCTURE SECTIONS SHALL BE 5000 PSI. FOR WINGWALLS, HEADWALLS, AND SPANDREL WALLS, IT SHALL BE 4000 PSI. THE YIELD STRENGTH FOR REINFORCING BARS SHALL BE 60000 PSI.

REINFORCING BARS fy = 60,000 PSI

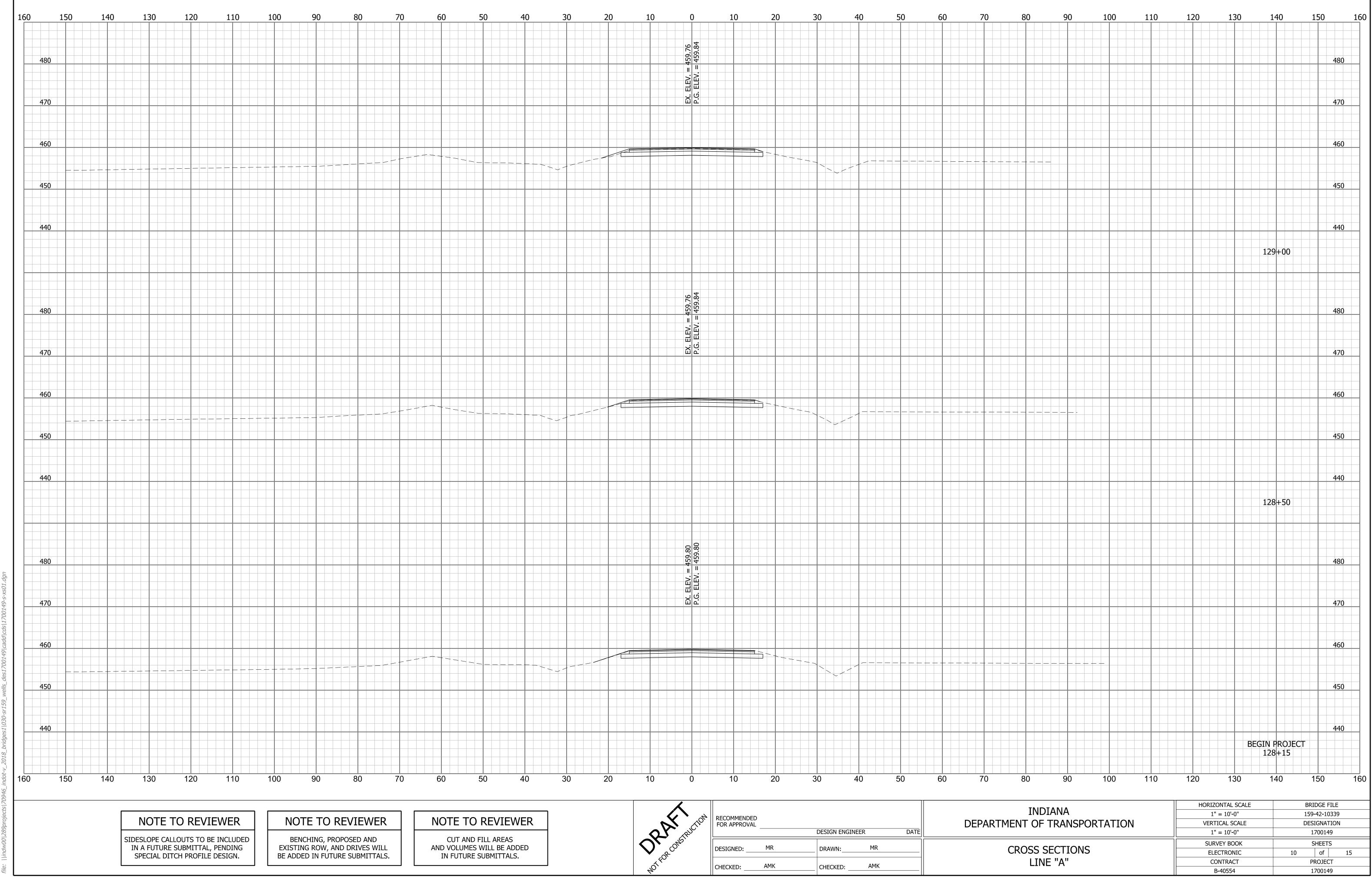
NOTE TO REVIEWER

WINGWALL DESIGN WILL BE FINALIZED AFTER STAGE 1

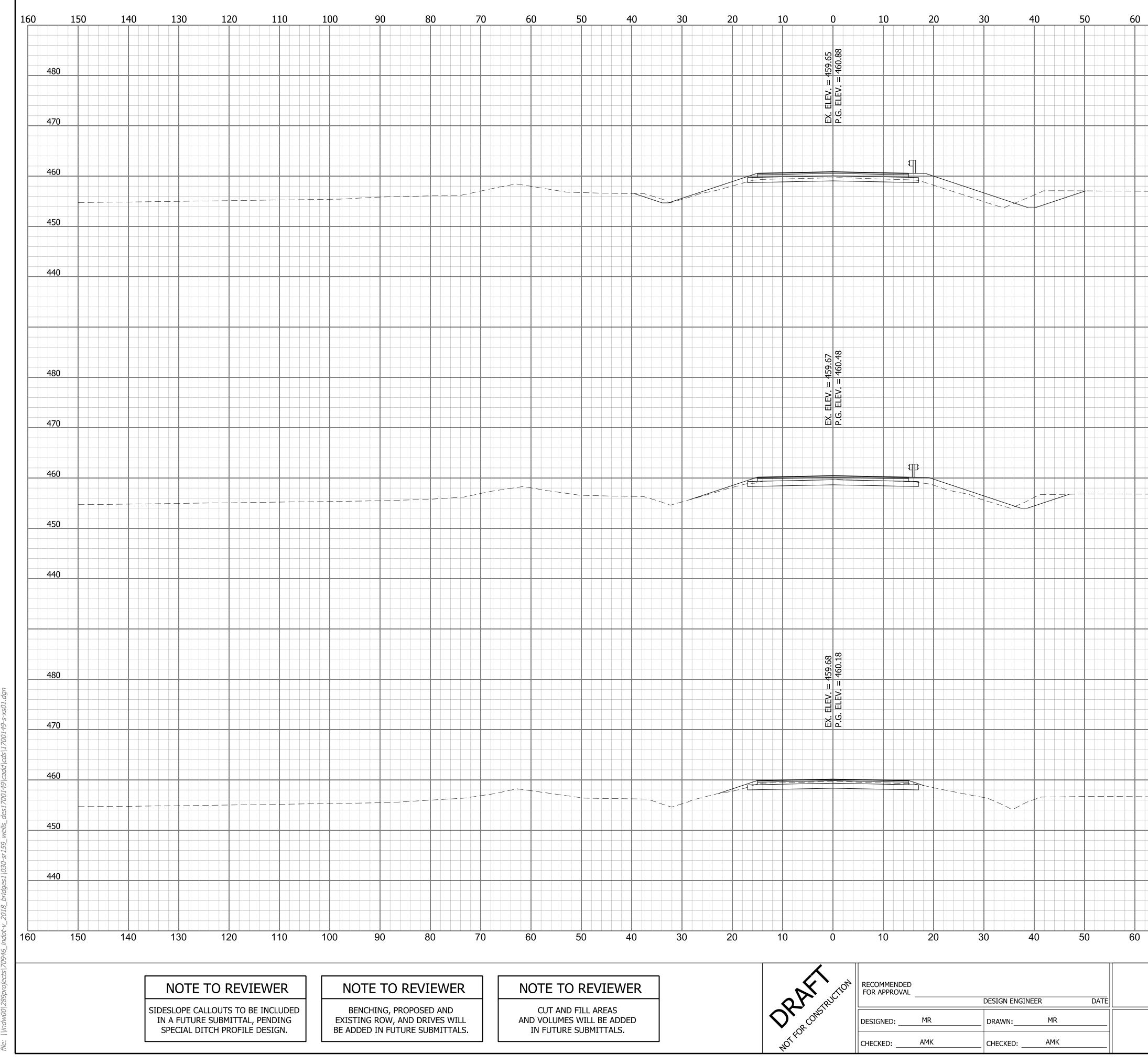
PRECAST REINFORCED CONCRETE **3-SIDED STRUCTURE** 40'-0" SPAN, 8'-0" RISE 30'-0" CLEAR ROADWAY SKEW: 37°00'00" RT. SR 159 OVER WELLS DITCH KNOX COUNTY



ALCHON	RECOMMENDED FOR APPROVAL		DESIGN ENGINEER	DATE	
OP CONSTRUCT	DESIGNED:	MR	DRAWN:	CLF	
	CHECKED:	АМК	CHECKED:	АМК	

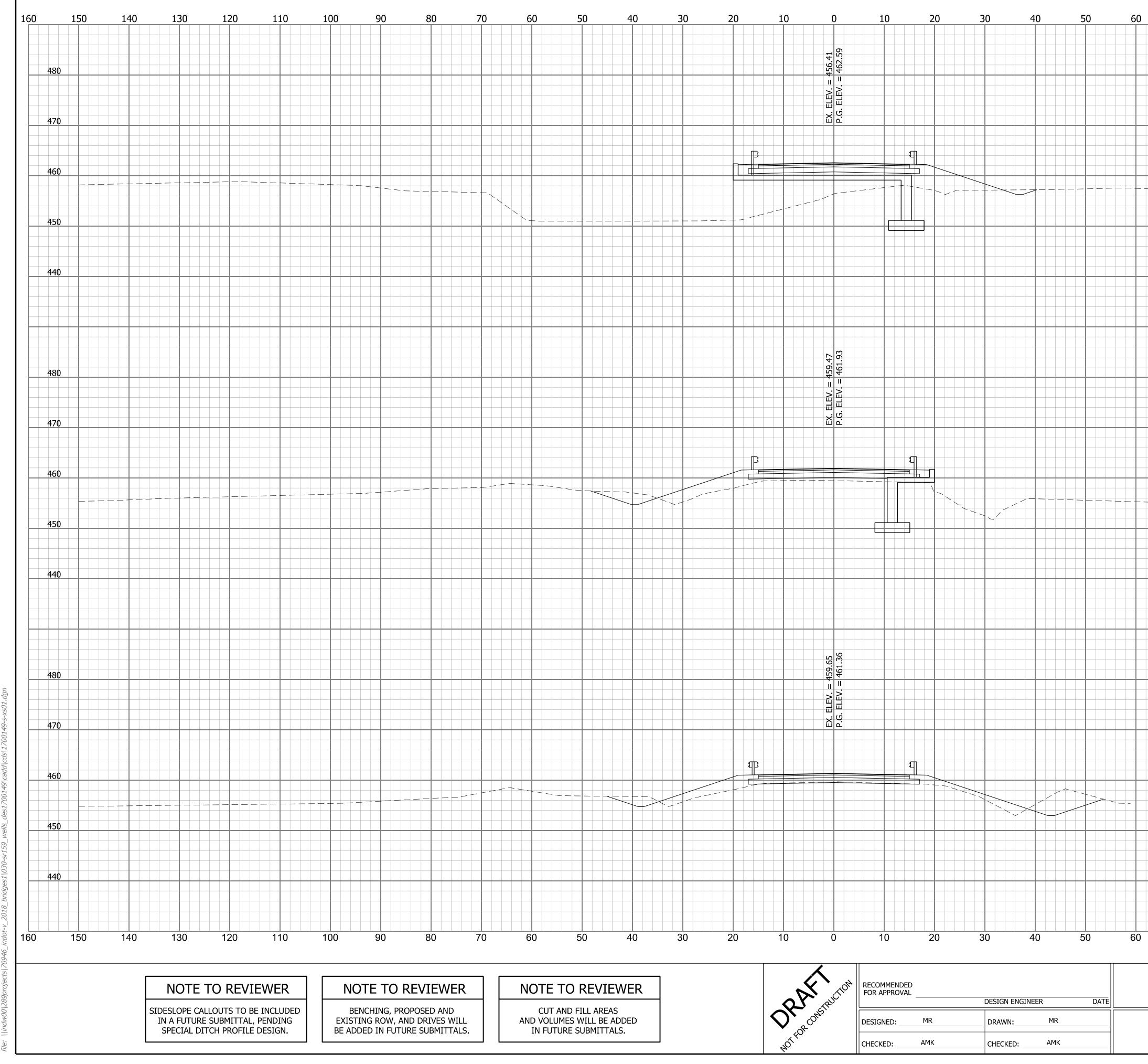


IOTE TO REVIEWER	A TION	RECOMMENDED FOR APPROVAL					
CUT AND FILL AREAS ND VOLUMES WILL BE ADDED IN FUTURE SUBMITTALS.	Reconstruct	DESIGNED:	MR	DESIGN ENGINEER	MR	DATE	
INTOTORE SUBMITTALS.	NOTES	CHECKED: A	AMK	CHECKED:	АМК		



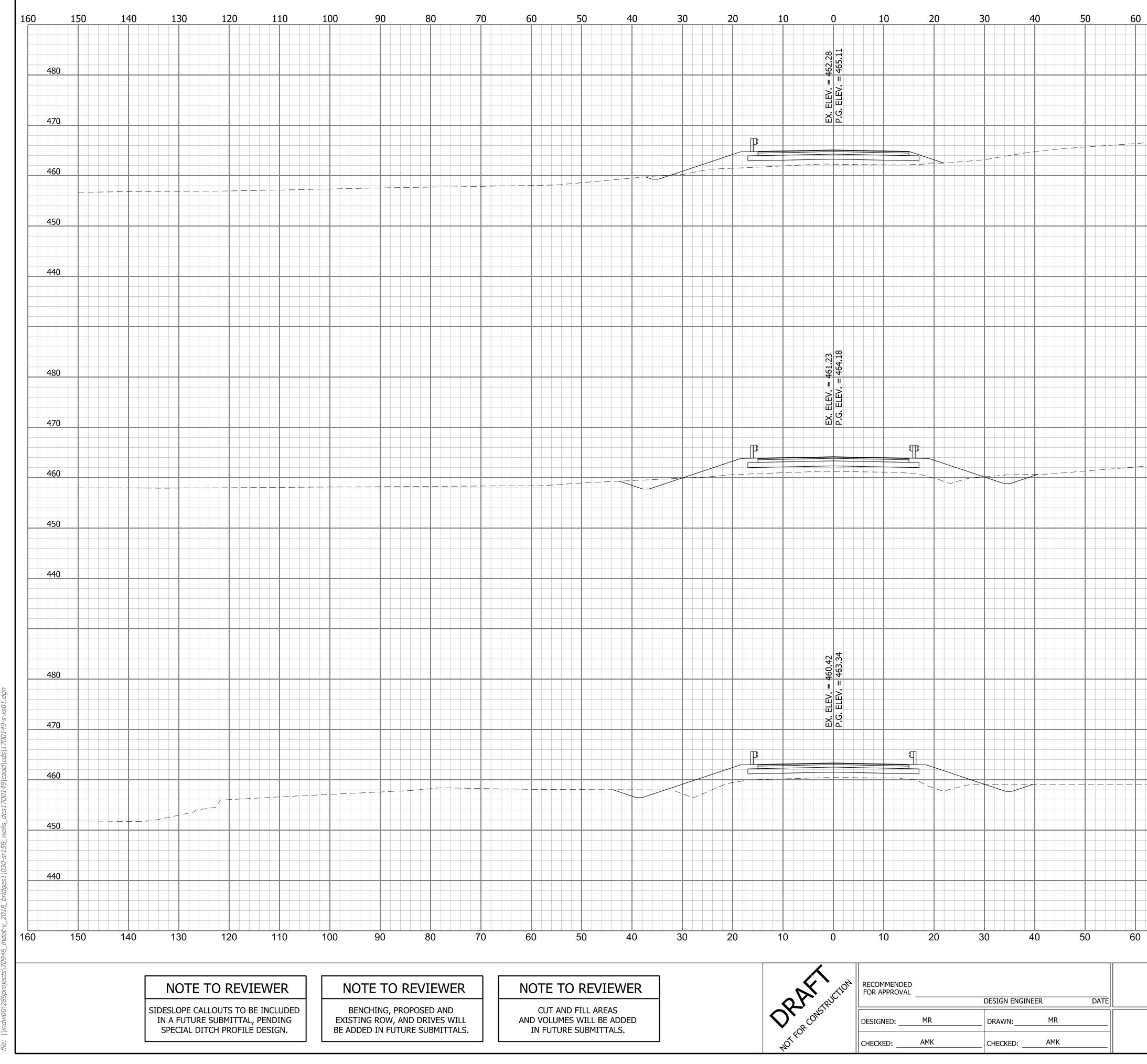
OTE TO REVIEWER	A CTION	RECOMMENDED FOR APPROVAL			
CUT AND FILL AREAS D VOLUMES WILL BE ADDED IN FUTURE SUBMITTALS.	RCONSTRUC.	DESIGNED: MR	DESIGN ENGINEER DRAWN:MR	DATE	
	NOTE	CHECKED:AMK	CHECKED:AMK		

0	70	80 90 100 110 120 130					140	150	160	
									48	0
									47	0
									46	0
									45	0
									44	0
								130+50		
								150+50		
									48	0
									47	0
									46	0
									45	0
									44	0
								130+00		
									48	0
									47	0
									46	0
									45	0
									44	0
								129+50		
0	70	80	90	100	110	120	130	140	150	16
							ZONTAL SCALE	I	BRIDGE FILE	
			IANA	ᡣ᠇᠇᠈᠇᠇ᠬ	AI.	1	" = 10'-0"		159-42-10339	
		1ENT OF			N	1	TICAL SCALE ." = 10'-0"		DESIGNATION 1700149	
		CROSS S		5			RVEY BOOK LECTRONIC	11	SHEETS of	15
		LINE					ONTRACT		PROJECT	



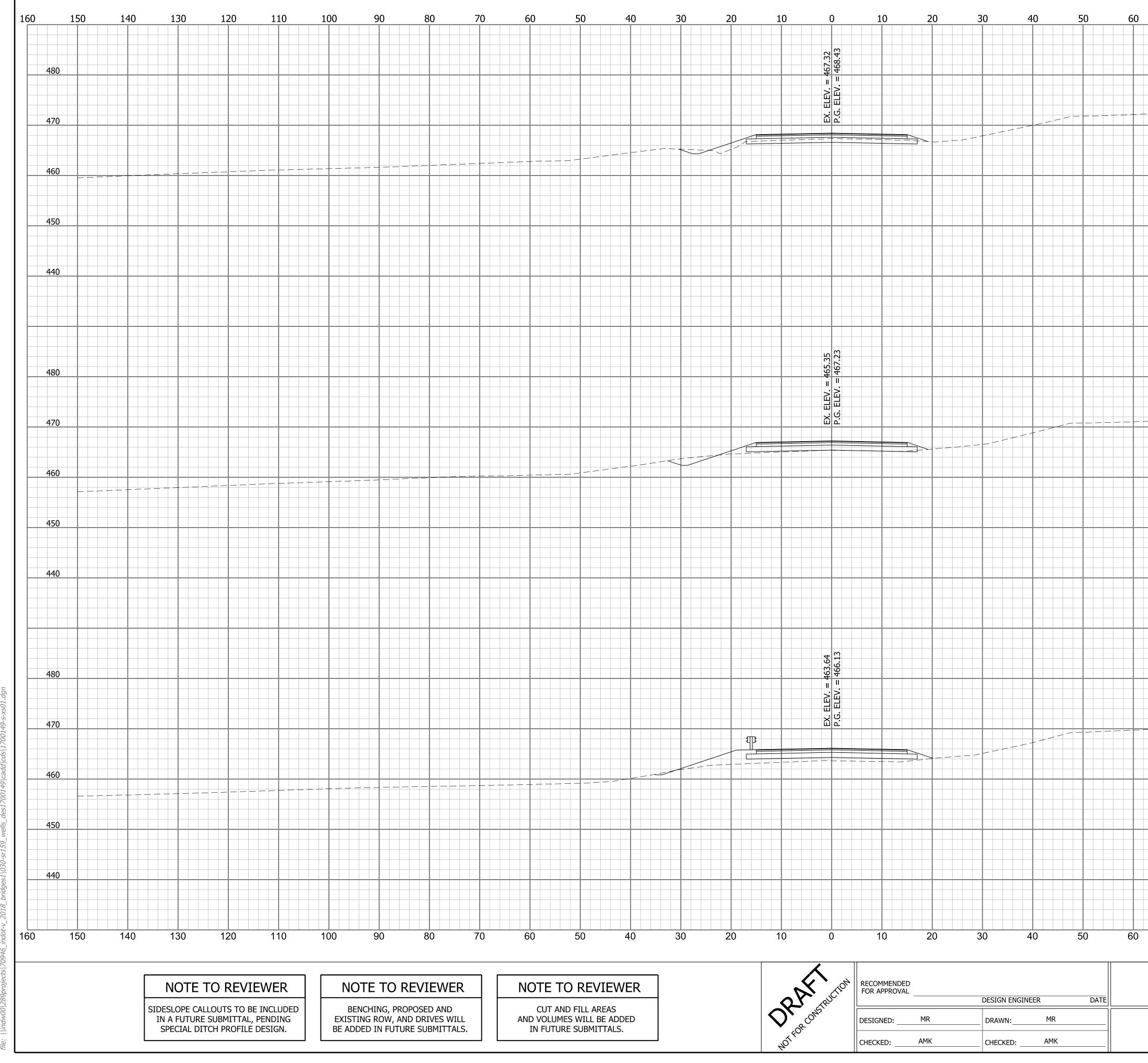
IOTE TO REVIEWER	A CTION	RECOMMENDED FOR APPROVAL				
CUT AND FILL AREAS ND VOLUMES WILL BE ADDED IN FUTURE SUBMITTALS.	Reconstruct	DESIGNED:		DESIGN ENGINEER	DA MR	<u> </u>
	NOTE	CHECKED: A	АМК	CHECKED:	АМК	_

0	70	80	90	100	110	120	130	140	150	160
									48	0
									47	0
									46	0
									45	0
									44	0
								132+00		
									48	0
									47	0
									46	0
									45	0
									44	0
								121.50		
								131+50		
									48	0
									47	0
									46	0
									45	
									44	0
								121.00		
								131+00		
D C	70	80	90	100	110	120	130	140	150	16
								1		
			[ANA				ZONTAL SCALE " = 10'-0"		BRIDGE FILE 159-42-10339	
	DEPARTN	1ENT OF	TRANSPO	ORTATIO	N		TICAL SCALE " = 10'-0"		DESIGNATION 1700149	
		CROSS S	ECTIONS	5		SUF	RVEY BOOK		SHEETS	1 Г
			E "A"	-		С	ECTRONIC ONTRACT	12	PROJECT	15
							B-40554		1700149	



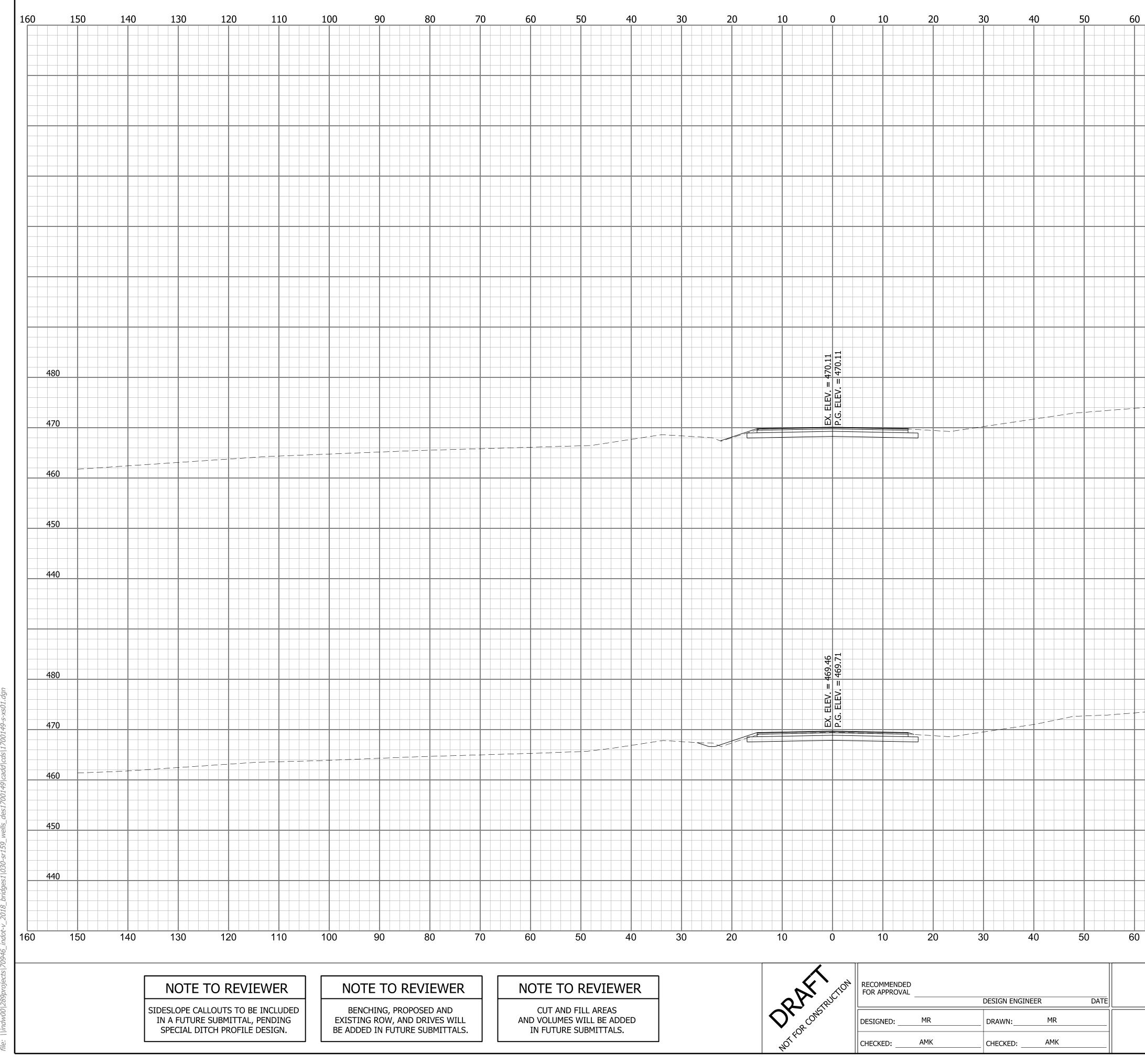
IOTE TO REVIEWER	CTION CTION	RECOMMENDED FOR APPROVAL		_
CUT AND FILL AREAS ND VOLUMES WILL BE ADDED IN FUTURE SUBMITTALS.	SP CONSTRUCT	DESIGNED: MR	DESIGN ENGINEER DAT	<u> </u>
	NOTED	CHECKED: AMK	CHECKED: AMK	_

70			80)		ç	90		1	00			11	0		12	20		130		140		150		160
																								480	
			+							+														470	
			- +																						
			+							+														460	
			+							+														450	_
			_							+														440	
																					22150				
																				L	33+50				
										+														480	+
			+							+														470	
																								460	
																								450	
																								450	
																								440	
															_					1	33+00)			
															_										
															_									480	
																								470	\square
																								460	\square
																								450	+
																								440	+
																				1	32+50				
70		_	80)		g	90		1	00			11	0		1:	20		130		140		150		16
																	HUr	<u> </u>	ITAL SCAL	E		RI	RIDGE	FJI F	
N - -	-							P -	 _									1" =	10'-0"			15	9-42-1	0339	
DEPA	RTM	1Eľ	١T	OF	= TI	RA	NS	POF	λ Τλ	T1	[O]	N					VE		AL SCALE 10'-0"				SIGNA 17001		
		~-			<u> </u>												S		Y BOOK				SHEET		
		Ch			SE NE			12											TRONIC TRACT			13	of PROJE		.5
					NĽ	н													0554				17001		



IOTE TO REVIEWER	A TION	RECOMMENDED FOR APPROVAL		
CUT AND FILL AREAS ND VOLUMES WILL BE ADDED IN FUTURE SUBMITTALS.	OP CONSTRUCT	DESIGNED: MR	DESIGN ENGINEER DATE DRAWN: MR	
INTOTORE SOBPITIALS.	NOTES	CHECKED: AMK	CHECKED:AMK	

70	80	90	100	110	120	130	140	150	160
								480	
								470	
								460	
								450	
								440	
							135+00		
								480	
								470	
								460	
								450	
								440	
							134+50		
								480	
								470	
								460	
								450	
								440	
							134+00		
70	80	90	100	110	120	130	140	150	160
		DIANA				ONTAL SCALE		BRIDGE FILE	
DEPA	RTMENT OF		RTATION		VERT	' = 10'-0" FICAL SCALE		159-42-10339 DESIGNATION	
					SUR	' = 10'-0" XVEY BOOK		1700149 SHEETS	
		SECTIONS E "A"			C	ECTRONIC ONTRACT	14	PROJECT	15
	•	-				B-40554		1700149	



OTE TO REVIEWER	TION N	RECOMMENDED FOR APPROVAL		
CUT AND FILL AREAS ID VOLUMES WILL BE ADDED IN FUTURE SUBMITTALS.	R CONSTRUCT	DESIGNED: MR	DESIGN ENGINEER DRAWN: MR	
INTOTORE SOBALLARS.	NOTE	CHECKED: AMK	_ CHECKED:AMK	

Image: Note of the second s	70	0			8()	9	90		10	00		11	.0		120			13	0		14	40		15	50		160
1 460 450 460 460 460 490 460 135+65 460 460 460 460 460 470 460 480 460 480 460 480 460 480 460 480 460 460 460 460 460 460 460 460 460 460 460 460 460 460 460 460 460 460 460 460 460 460 460 460 460 460 460 460 460 460 460 460 460 135+50 130 460 135+50 135+50 130 140 150 150																												
1 460 460 460 400 460 400 400																												_
1 460 460 460 400 460 400 400																												
1 460 460 460 400 460 400 400																												
70 80 90 100 110 120 130 140 150 70 80 90 100 110 120 130 140 150 160 INDIANA MERIZONTAL SCALE BRIDE PILE INDIANA DEPARTMENT OF TRANSPORTATION																												
1 460 460 460 400 460 400 400																												_
1 460 460 460 400 460 400 400																												
1 460 460 460 400 460 400 400																												
1 460 460 460 400 460 400 400																												
1 460 460 460 400 460 400 400																												
1 460 450 460 460 460 135+65 460 460 460 460 460 470 470 470 470 470 470 470 470 470 135 470																												
470 460 460 460 5ND PROJECT 135+65 480 135+50 490 135+50																										4	80	
460 450 450 450 450 450 490 100 1	 						 					·																
1 440 FND PROJECT 135+65 135+65 480 470 480 480 480 490 135+50 70 80 90 100 10 120 130 140 150 160 108 109 109 109																										4	70	
1 1 1 440 1 1 1 440 END PROJECT 135+65 480 1 1 480 480 1 1 1 460 1 1 1 1 1 1 1 1 1 1 1 1 1 1 1 1 1 1 1 1 1 1 1 1 1 1 1 1 1 1 1 1 1 1 1 1 1 1 1																												
Image: Sector of the sector																										4	60	
INDIANA HORIZONTAL SCALE BENDER ILE OF TRANSPORTATION VENERAL SCALE DESIGNATION																												
END PROJECT 135+65 135+65 135+65 135+65 135+65 135+65 135+65 135+65 135+65 135+65 135+65 135+65 135+65 140 140 135+50 159-42:0339 159-42:0339 VERCALSCALE DESENATION																										4	50	
END PROJECT 135+65 135+65 135+65 135+65 135+65 135+65 135+65 135+65 135+65 135+65 135+65 135+65 135+65 140 140 135+50 159-42:0339 159-42:0339 VERCALSCALE DESENATION																										4	40	
70 80 90 100 110 120 130 140 150 160 HORIZONTAL SCALE BRIDGE FILE INDIANA HORIZONTAL SCALE BRIDGE FILE INDIANA DEPARTMENT OF TRANSPORTATION																					ENI		ROJI	ECT				
1 470 470 470 470 470 470 470 470 460 470 450 450 450 450 450 135+50 440 135+50 100 110 120 130 140 150 160 100 110 120 130 140 150 160 100 100 110 120 130 140 150 160 100 100 110 120 130 140 150 160 100 100 110 120 130 140 150 160 100 100 110 120 130 140 150 160																						155						
1 470 470 470 470 470 470 470 470 460 470 450 450 450 450 450 135+50 440 135+50 100 110 120 130 140 150 160 100 110 120 130 140 150 160 100 100 110 120 130 140 150 160 100 100 110 120 130 140 150 160 100 100 110 120 130 140 150 160 100 100 110 120 130 140 150 160																												_
1 470 470 470 460 460 460 460 450 450 70 80 90 100 110 120 130 140 150 160 100 100 120 130 140 150 160 101 100 110 120 130 140 150 160 101 100 110 120 130 140 150 160 101 100 120 130 140 150 160 101 100 120 130 140 150 160 101 100 120 130 140 150 160 101 120 130 140 150 160																										4	80	
Image: Solution of the second seco	 						 			=																		
1 1																										4	70	
Image: Sector of the sector																												
70 80 90 100 110 120 130 140 150 160 HORIZONTAL SCALE BRIDGE FILE 1"= 10"-0" 159-42-10339 VERTICAL SCALE BRIDGE FILE 1"= 10"-0" 159-42-10339 VERTICAL SCALE DESIGNATION																										4	60	
70 80 90 100 110 120 130 140 150 160 HORIZONTAL SCALE BRIDGE FILE 1"= 10"-0" 159-42-10339 VERTICAL SCALE BRIDGE FILE 1"= 10"-0" 159-42-10339 VERTICAL SCALE DESIGNATION																+											50	
Image: State of the state																										4		
70 80 90 100 110 120 130 140 150 160 HORIZONTAL SCALE BRIDGE FILE 1" = 10'-0" 159-42-10339 VERTICAL SCALE DESIGNATION																										4	40	_
70 80 90 100 110 120 130 140 150 160 HORIZONTAL SCALE BRIDGE FILE 1" = 10'-0" 159-42-10339 VERTICAL SCALE DESIGNATION																						135	+50)				
INDIANAHORIZONTAL SCALEBRIDGE FILEDEPARTMENT OF TRANSPORTATIONVERTICAL SCALEDESIGNATION														0						<u> </u>								
INDIANA1" = 10'-0"159-42-10339DEPARTMENT OF TRANSPORTATIONVERTICAL SCALEDESIGNATION	/(J			8(J 	 	<i>1</i> U		1(.U		11	U		120			13	U		14	+U					160
		ח.	T N /	 1 "					 ז~ר	 ∧ ⊤ (יאר						1" =	10'-0	^{II}	=				159 - 4	2-1033	9	
1" = 10'-0" 1700149 SURVEY BOOK SHEFTS	:r/	•К										אוע						1" =	10'-0	II					170	0149		
CROSS SECTIONS LINE "A"SURVEY BOOKSHEETSCONTRACT15of15B-405541700149				CF					١S								E	LEC CON	rron: Trac	IC T				15	PRO	of DJECT	15	

Appendix C of the AI approved March 30, 2020

The following lists the date coordination was sent and all agencies that were contacted as part of the development of this Environmental Study. Also included below is the date of their response, or an indication that no response was received.

Agency/Party	Response Date(s)
Federal and State Natural Resource/Regulatory Agencies – Sent 11/6/19	
Federal Highway Administration	No Response
Indiana Geological Survey	11/6/19
Indiana Department of Environmental Management, Auto-Generated	Signed 02/21/20
Indiana Department of Environmental Management, Wellhead	11/27/19
Indiana Department of Natural Resources, Division of Fish and Wildlife	12/6/19
Indiana Department of Transportation, Public Hearings	11/7/19
U.S. Department of Housing and Urban Development	No Response
National Park Service	No Response
Indiana Department of Transportation, Vincennes District	11/8/19
U.S. Fish and Wildlife Service	11/6/19
Natural Resources Conservation Service	11/20/19
U.S. Army Corps of Engineers	No Response
Local and County Agencies – Sent 11/6/19	
Knox County Commissioners	No Response
Knox County Highway Department	No Response
Freelandville Water Association (sent 12/2/19)	No Response
Local Floodplain Administrator (sent 2/3/20)	No Response

Proceeding this list is an example of the Early Coordination Letter, as submitted, and the agency responses.



323 Main Street Suite E Evansville, Indiana 47708 812.314.7041 phone

November 6, 2019

Ms. Robin McWilliams, Field Supervisor U.S. Fish and Wildlife Service Bloomington Indiana Field Office 620 South Walker Street Bloomington, Indiana 47403-2121

Sample Early Coordination Letter

Re: DES No: 1700149, Bridge Replacement Project over Wells Ditch SR 159, 2.49 miles north of the SR 67 junction with SR 159 Knox County, Indiana.

Dear Interested Party:

The Indiana Department of Transportation (INDOT) and Federal Highway Administration (FHWA) intends to proceed with a project involving the aforementioned structure in Knox County, Indiana. This letter is part of the early coordination phase of the environmental review process. We are requesting comments from your area of expertise regarding any possible environmental effects associated with this project. **Please use the above designation number and description in your reply.** We will incorporate your comments into a study of the project's environmental impacts.

Project Location: This project is located on SR 159, 2.49 miles north of the SR 67 junction with SR 159, in Knox County.

Existing Conditions: This section of SR 159 is a two lane Rural Major Collector. The existing pre-stressed concrete box bridge (SN 159-42-06350 B; National Bridge Inventory [NBI] 028050) cross section consists of two 11-foot lanes bordered by 7-foot shoulders. The existing bridge is 54 feet in length, and 28 feet wide curb-to-curb. Per the INDOT Bridge Inspection Report (June 20, 2019), the bridge deck has several full length, longitudinal cracks visible on the topside ranging from 0.020 to 0.040 inches wide. Minor efflorescence visible along underside joints between beams in a few local areas. Surface delamination have been detected along full width at the ends of the bridge deck. On the superstructure, some pre-stressed concrete bridge beams exhibit longitudinal cracking up to 0.040 to 0.050 inches wide. Efflorescence, cracking, and spalling is visible on beams. On the substructure, the timber planks and widened caps are in poor condition. The stream channel has heavy aggregation/deposition along the north abutment. The approximate existing right-of-way is 45 feet on the west side of the roadway centerline throughout the project area and is the edge of pavement on the east side of the roadway. This bridge is not eligible for inclusion on the National Register.

Purpose and Need: The purpose of this project is to ensure safety to the traveling public on SR 159 over Wells Ditch while maintaining adequate hydraulic function within the project area. The need of the project is due to deteriorating condition of the bridge.

Proposed Project: The current proposed project would replace the existing bridge over Wells Ditch. The project would require the acquisition of 0.7 acre of permanent right-of-way. Proposed right-of-way widths along SR 159 would be 50 feet maximum to the west and 55 feet maximum to the east from centerline. The project limits would be approximately 750 feet in length. The method of traffic maintenance would be a full road closure with an official state detour. It is estimated that four trees will be removed. Construction is anticipated to begin in spring of 2022.

Surrounding Resources: Land use in the vicinity of the project is agricultural and open pasture, with nearby residential structures. Wells Ditch flows beneath the bridge. A Waters of the U.S. Report will be completed. The INDOT Ecology & Waterway Permitting Office (EWPO) will review the report for ecological resources that may be present. All applicable permits will be obtained before construction begins. This project qualifies for the application of the USFWS range-wide programmatic informal consultation for the Indiana bat and northern long-eared bat and project information will be submitted through USFWS's Information for Planning and Consultation (IPaC) separately. During the June 20, 2019 bridge inspection no evidence of bats was seen or heard at the bridge. Coordination with INDOT Cultural Resources will occur.

Should we not receive your response within thirty (30) calendar days from the date of this letter, it will be assumed that your agency feels that there will be no adverse effects incurred as a result of the proposed project. However, should you find that an extension to the response time is necessary; a reasonable amount may be granted upon request. If you have any questions regarding this matter. please feel free to contact me. at 812-314-7041 or VFlynn@kaskaskiaeng.com. Troy Arnold, INDOT-ES, 812-895-7348 or at or Tarnold1@indot.in.gov. Thank you in advance for your input.

Respectfully,

KASKASKIA ENGINEERING GROUP, LLC

Virginia Flynn

Virginia Flynn Senior Environmental Scientist

Enclosures

- Early Coordination Letter Recipient List
- Maps (Location, Aerial, Topographic)
- Photo Log
- cc: Dan Thatcher, HNTB Megan Wallace, HNTB



Organization and Project Information

Project ID:18-1036.01Des. ID:1700149Project Title:SR 159 Bridge ReplacementName of Organization:Kaskaskia Engineering Group, LLCRequested by:Virginia Flynn

Environmental Assessment Report

1. Geological Hazards:

- Potential Mine Subsidence (CMIS)
- High liquefaction potential

2. Mineral Resources:

- Bedrock Resource: High Potential
- Sand and Gravel Resource: Low Potential
- 3. Active or abandoned mineral resources extraction sites:
 - Petroleum Exploration Wells
 - Underground Coal Mines
 - Surface Coal Mines

*All map layers from Indiana Map (maps.indiana.edu)

DISCLAIMER:

This document was compiled by Indiana University, Indiana Geological Survey, using data believed to be accurate; however, a degree of error is inherent in all data. This product is distributed "AS-IS" without warranties of any kind, either expressed or implied, including but not limited to warranties of suitability to a particular purpose or use. No attempt has been made in either the design or production of these data and document to define the limits or jurisdiction of any federal, state, or local government. The data used to assemble this document are intended for use only at the published scale of the source data or smaller (see the metadata links below) and are for reference purposes only. They are not to be construed as a legal document or survey instrument. A detailed on-the-ground survey and historical analysis of a single site may differ from these data and this document.

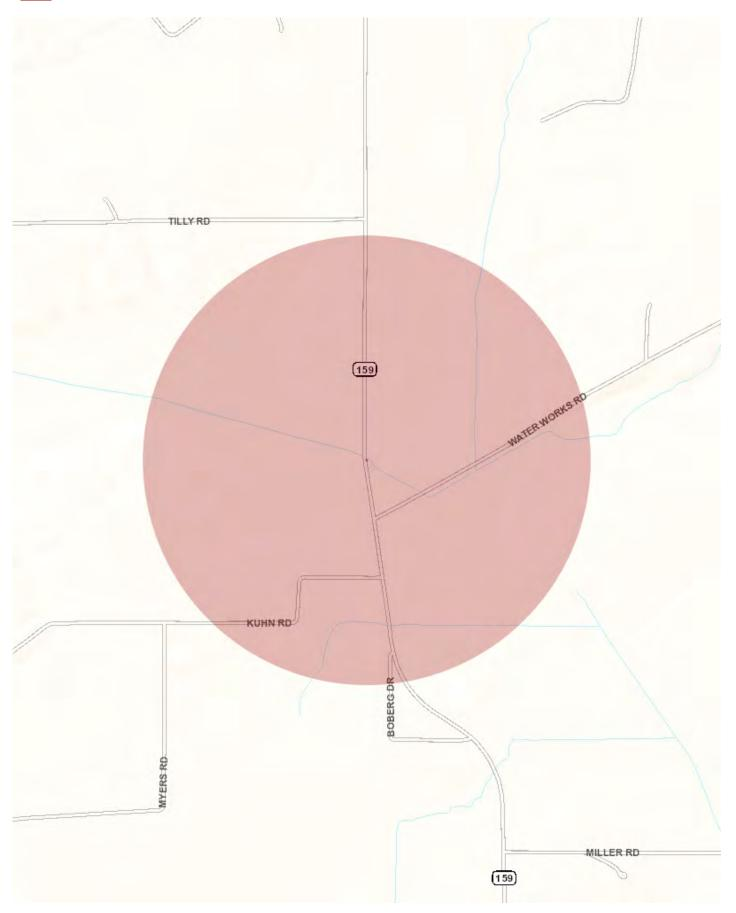
This information was furnished by Indiana Geological Survey

Address: 420 N. Walnut St., Bloomington, IN 47404

Email: IGSEnvir@indiana.edu

Phone: 812 855-7428

Date: November 06, 2019 Appendix A. Page 86 of 176



Metadata:

Π

- https://maps.indiana.edu/metadata/Geology/Petroleum_Wells.html
- https://maps.indiana.edu/metadata/Geology/Coal_Mines_Underground.html
- https://maps.indiana.edu/metadata/Geology/Coal_Mines_Surface.html
- https://maps.indiana.edu/metadata/Geology/Seismic_Earthquake_Liquefaction_Potential.html
- $\bullet\ https://maps.indiana.edu/metadata/Geology/Industrial_Minerals_Sand_Gravel_Resources.html$
- https://maps.indiana.edu/metadata/Geology/Bedrock_Geology.html

Indiana Department of Environmental Management

We Protect Hoosiers and Our Environment.

100 North Senate Avenue - Indianapolis, IN 46204 (800) 451-6027 [9] - (317) 232-8603 [9] - www.idem.IN.gov

INDOT Troy Arnold 3650 SOUTH U.S. 41 Vincennes , IN 47591 Kaskaskia Engineering Group, LLC Virginia Flynn 208 E. Main Street Suite 100 Belleville , IN 62220

Date

To Engineers and Consultants Proposing Roadway Construction Projects:

RE: The current proposed project would replace the existing bridge over Wells Ditch. The project would require the acquisition of 0.7 acre of permanent right-of-way. Proposed right-of-way widths along SR 159 would be 50 feet maximum to the west and 55 feet maximum to the east from centerline. The project limits would be approximately 750 feet in length. The method of traffic maintenance would be a full road closure with an official state detour. It is estimated that four trees will be removed. Construction is anticipated to begin in spring of 2022. Land use in the vicinity of the project is agricultural and open pasture, with nearby residential structures. Wells Ditch flows beneath the bridge. A Waters of the U.S. Report will be completed. The INDOT Ecology & Waterway Permitting Office (EWPO) will review the report for ecological resources that may be present. All applicable permits will be obtained before construction begins. This project qualifies for the application of the USFWS range-wide programmatic informal consultation for the Indiana bat and northern long-eared bat and project information will be submitted through USFWS's Information for Planning and Consultation (IPaC) separately. During the June 20, 2019 bridge inspection no evidence of bats was seen or heard at the bridge. Coordination with INDOT Cultural Resources will occur.

This letter from the Indiana Department of Environmental Management (IDEM) serves as a standardized response to enquiries inviting IDEM comments on roadway construction, reconstruction, or other improvement projects within existing roadway corridors when the proposed scope of the project is beneath the threshold requiring a formal National Environmental Policy Act-mandated Environmental Assessment or Environmental Impact Statement. As the letter attempts to address all roadway-related environmental topics of potential concern, it is possible that not every topic addressed in the letter will be applicable to your particular roadway project.

For additional information on specific roadway-related topics of interest, please visit the appropriate Web pages cited below, many of which provide contact information for persons within the various program areas who can answer questions not fully addressed in this letter. Also please be mindful that some environmental requirements may be subject to change and so each person intending to include a copy of this letter in their project documentation packet is advised to download the most recently revised version of the letter; found at: http://www.in.gov/idem/5283.htm (http://www.in.gov/idem/5283.htm).

To ensure that all environmentally-related issues are adequately addressed, IDEM recommends that you read this letter in its entirety, and consider each of the following issues as you move forward with the planning of your proposed roadway construction, reconstruction, or improvement project:

WATER AND BIOTIC QUALITY

1. Section 404 of the Clean Water Act requires that you obtain a permit from the U.S. Army Corps of Engineers (USACE) before discharging dredged or fill materials into any wetlands or other waters, such as rivers, lakes, streams, and ditches. Other activities regulated include the relocation, channelization, widening, or other such alteration of a stream, and the mechanical clearing (use of heavy construction equipment) of wetlands. Thus, as a project owner or sponsor, it is your responsibility to ensure that no wetlands are disturbed without the proper permit. Although you may initially refer to the U.S. Fish and Wildlife Service National Wetland Inventory maps as a means of identifying potential areas of concern, please be mindful that those maps do not depict jurisdictional wetlands regulated by the USACE or the Department of Environmental Management. A valid jurisdictional wetlands determination can only be made by the USACE, using the 1987 Wetland Delineation Manual.

USACE recommends that you have a consultant check to determine whether your project will abut, or lie within, a wetland area. To view a list of consultants that have requested to be included on a list posted by the USACE on their Web site, see USACE Permits and Public Notices (http://www.lrl.usace.army.mil/orf/default.asp) (http://www.lrl.usace.army.mil/orf/default.asp) (http://www.lrl.usace.army.mil/orf/default.asp)) and then click on "Information" from the menu on the right-hand side of that page. Their "Consultant List" is the fourth entry down on the "Information" page. Please note that the USACE posts all consultants that request to appear on the list, and that inclusion of any particular consultant on the list does not represent an endorsement of that consultant by the USACE, or by IDEM.

Much of northern Indiana (Newton, Lake, Porter, LaPorte, St. Joseph, Elkhart, LaGrange, Steuben, and Dekalb counties; large portions of Jasper, Starke, Marshall, Noble, Allen, and Adams counties; and lesser portions of Benton, White, Pulaski, Kosciusko, and Wells counties) is served by the USACE District Office in Detroit (313-226-6812). The central and southern portions of the state (large portions of Benton, White, Pulaski, Kosciosko, and Wells counties; smaller portions of Jasper, Starke, Marshall , Noble, Allen, and Adams counties; and all other Indiana counties located in north-central, central, and southern Indiana) are served by the USACE Louisville District Office (502-315-6733).

Additional information on contacting these U.S. Army Corps of Engineers (USACE) District Offices, government agencies with jurisdiction over wetlands, and other water quality issues, can be found at http://www.in.gov/idem/4396.htm (http://www.in.gov/idem/4396.htm). IDEM recommends that impacts to wetlands and other water resources be avoided to the fullest extent.

- In the event a Section 404 wetlands permit is required from the USACE, you also must obtain a Section 401 Water Quality Certification from the IDEM Office of Water Quality Wetlands Program. To learn more about the Wetlands Program, visit: http://www.in.gov/idem/4384.htm (http://www.in.gov/idem/4384.htm).
- 3. If the USACE determines that a wetland or other water body is isolated and not subject to Clean Water Act regulation, it is still regulated by the state of Indiana . A State Isolated Wetland permit from IDEM's Office of Water Quality (OWQ) is required for any activity that results in the discharge of dredged or fill

materials into isolated wetlands. To learn more about isolated wetlands, contact the OWQ Wetlands Program at 317-233-8488

- 4. If your project will involve over a 0.5 acre of wetland impact, stream relocation, or other large-scale alterations to water bodies such as the creation of a dam or a water diversion, you should seek additional input from the OWQ Wetlands Program staff. Consult the Web at: http://www.in.gov/idem/4384.htm (http://www.in.gov/idem/4384.htm) for the appropriate staff contact to further discuss your project.
- 5. Work within the one-hundred year floodway of a given water body is regulated by the Department of Natural Resources, Division of Water. The Division issues permits for activities regulated under the follow statutes:
 - IC 14-26-2 Lakes Preservation Act 312 IAC 11
 - IC 14-26-5 Lowering of Ten Acre Lakes Act No related code
 - · IC 14-28-1 Flood Control Act 310 IAC 6-1
 - IC 14-29-1 Navigable Waterways Act 312 IAC 6
 - IC 14-29-3 Sand and Gravel Permits Act 312 IAC 6
 - · IC 14-29-4 Construction of Channels Act No related code

For information on these Indiana (statutory) Code and Indiana Administrative Code citations, see the DNR Web site at: http://www.in.gov/dnr/water/9451.htm (http://www.in.gov/dnr/water/9451.htm) . Contact the DNR Division of Water at 317-232-4160 S for further information.

The physical disturbance of the stream and riparian vegetation, especially large trees overhanging any affected water bodies should be limited to only that which is absolutely necessary to complete the project. The shade provided by the large overhanging trees helps maintain proper stream temperatures and dissolved oxygen for aquatic life.

- For projects involving construction activity (which includes clearing, grading, excavation and other land disturbing activities) that result in the disturbance of one (1), or more, acres of total land area, contact the Office of Water Quality – Watershed Planning Branch (317/233-1864) regarding the need for of a Rule 5 Storm Water Runoff Permit. Visit the following Web page
 - http://www.in.gov/idem/4902.htm (http://www.in.gov/idem/4902.htm)

To obtain, and operate under, a Rule 5 permit you will first need to develop a Construction Plan (http://www.in.gov/idem/4917.htm#constreq (http://www.in.gov/idem/4917.htm#constreq)), and as described in 327 IAC 15-5-6.5 (http://www.in.gov/legislative/iac/T03270/A00150 [PDF] (http://www.in.gov/legislative/iac/T03270/A00150.PDF), pages 16 through 19). Before you may apply for a Rule 5 Permit, or begin construction, you must submit your Construction Plan to your county Soil and Water Conservation District (SWCD) (http://www.in.gov/isda/soil/contacts/map.html (http://www.in.gov/isda/soil/contacts/map.html)).

Upon receipt of the construction plan, personnel of the SWCD or the Indiana Department of Environmental Management will review the plan to determine if it meets the requirements of 327 IAC 15-5. Plans that are deemed deficient will require re-submittal. If the plan is sufficient you will be notified and instructed to submit the verification to IDEM as part of the Rule 5 Notice of Intent (NOI) submittal. Once construction begins, staff of the SWCD or Indiana Department of Environmental Management will perform inspections of activities at the site for compliance with the regulation. Please be mindful that approximately 149 Municipal Separate Storm Sewer System (MS4) areas are now being established by various local governmental entities throughout the state as part of the implementation of Phase II federal storm water requirements. All of these MS4 areas will eventually take responsibility for Construction Plan review, inspection, and enforcement. As these MS4 areas obtain program approval from IDEM, they will be added to a list of MS4 areas posted on the IDEM Website at: http://www.in.gov/idem/4900.htm (http://www.in.gov/idem/4900.htm).

If your project is located in an IDEM-approved MS4 area, please contact the local MS4 program about meeting their storm water requirements. Once the MS4 approves the plan, the NOI can be submitted to IDEM.

Regardless of the size of your project, or which agency you work with to meet storm water requirements, IDEM recommends that appropriate structures and techniques be utilized both during the construction phase, and after completion of the project, to minimize the impacts associated with storm water runoff. The use of appropriate planning and site development and appropriate storm water quality measures are recommended to prevent soil from leaving the construction site during active land disturbance and for post construction water quality concerns. Information and assistance regarding storm water related to construction activities are available from the Soil and Water Conservation District (SWCD) offices in each county or from IDEM.

- 7. For projects involving impacts to fish and botanical resources, contact the Department of Natural Resources Division of Fish and Wildlife (317/232-4080) for addition project input.
- 8. For projects involving water main construction, water main extensions, and new public water supplies, contact the Office of Water Quality Drinking Water Branch (317-308-3299) regarding the need for permits.
- For projects involving effluent discharges to waters of the State of Indiana , contact the Office of Water Quality - Permits Branch (317-233-0468) regarding the need for a National Pollutant Discharge Elimination System (NPDES) permit.
- 10. For projects involving the construction of wastewater facilities and sewer lines, contact the Office of Water Quality Permits Branch (317-232-8675) regarding the need for permits.

AIR QUALITY

The above-noted project should be designed to minimize any impact on ambient air quality in, or near, the project area. The project must comply with all federal and state air pollution regulations. Consideration should be given to the following:

 Regarding open burning, and disposing of organic debris generated by land clearing activities; some types of open burning are allowed (http://www.in.gov/idem/4148.htm (http://www.in.gov/idem/4148.htm)) under specific conditions. You also can seek an open burning variance from IDEM.

However, IDEM generally recommends that you take vegetative wastes to a registered yard waste composting facility or that the waste be chipped or shredded with composting on site (you must register with IDEM if more than 2,000 pounds is to be composted; contact 317/232-0066). The finished compost can then be used as a mulch or soil amendment. You also may bury any vegetative wastes

(such as leaves, twigs, branches, limbs, tree trunks and stumps) onsite, although burying large quantities of such material can lead to subsidence problems, later on.

Reasonable precautions must be taken to minimize fugitive dust emissions from construction and demolition activities. For example, wetting the area with water, constructing wind barriers, or treating dusty areas with chemical stabilizers (such as calcium chloride or several other commercial products). Dirt tracked onto paved roads from unpaved areas should be minimized.

Additionally, if construction or demolition is conducted in a wooded area where blackbirds have roosted or abandoned buildings or building sections in which pigeons or bats have roosted for 3-5 years precautionary measures should be taken to avoid an outbreak of histoplasmosis. This disease is caused by the fungus Histoplasma capsulatum, which stems from bird or bat droppings that have accumulated in one area for 3-5 years. The spores from this fungus become airborne when the area is disturbed and can cause infections over an entire community downwind of the site. The area should be wetted down prior to cleanup or demolition of the project site. For more detailed information on histoplasmosis prevention and control, please contact the Acute Disease Control Division of the Indiana State Department of Health at (317) 233-7272

2. The U.S. EPA and the Surgeon General recommend that people not have long-term exposure to radon at levels above 4 pCi/L. (For a county-by-county map of predicted radon levels in Indiana, visit: http://www.in.gov/idem/4145.htm (http://www.in.gov/idem/4145.htm).)

The U.S. EPA further recommends that all homes (and apartments within three stories of ground level) be tested for radon. If in-home radon levels are determined to be 4 pCi/L, or higher, EPA recommends a follow-up test. If the second test confirms that radon levels are 4 pCi/L, or higher, EPA recommends the installation of radon-reduction measures. (For a list of qualified radon testers and radon mitigation (or reduction) specialists visit:

http://www.in.gov/isdh/regsvcs/radhealth/pdfs/radon_testers_mitigators_list.pdf (http://www.in.gov/isdh/regsvcs/radhealth/pdfs/radon_testers_mitigators_list.pdf).) It also is recommended that radon reduction measures be built into all new homes, particularly in areas like Indiana that have moderate to high predicted radon levels.

To learn more about radon, radon risks, and ways to reduce exposure visit: http://www.in.gov/isdh/regsvcs/radhealth/radon.htm (http://www.in.gov/isdh/regsvcs/radhealth/radon.htm), http://www.in.gov/idem/4145.htm (http://www.in.gov/idem/4145.htm), or http://www.epa.gov/radon/index.html (http://www.epa.gov/radon/index.html).

3. With respect to asbestos removal: all facilities slated for renovation or demolition (except residential buildings that have (4) four or fewer dwelling units and which will not be used for commercial purposes) must be inspected by an Indiana-licensed asbestos inspector prior to the commencement of any renovation or demolition activities. If regulated asbestos-containing material (RACM) that may become airborne is found, any subsequent demolition, renovation, or asbestos removal activities must be performed in accordance with the proper notification and emission control requirements.

If no asbestos is found where a renovation activity will occur, or if the renovation involves removal of less than 260 linear feet of RACM off of pipes, less than 160 square feet of RACM off of other facility components, or less than 35 cubic feet of RACM off of all facility components, the owner or operator of the project does not need to notify IDEM before beginning the renovation activity.

For questions on asbestos demolition and renovation activities, you can also call IDEM's Lead/Asbestos section at 1-888-574-8150 [9].

However, in all cases where a demolition activity will occur (even if no asbestos is found), the owner or operator must still notify IDEM 10 working days prior to the demolition, using the form found at http://www.in.gov/icpr/webfile/formsdiv/44593.pdf (http://www.in.gov/icpr/webfile/formsdiv/44593.pdf).

Anyone submitting a renovation/demolition notification form will be billed a notification fee based upon the amount of friable asbestos containing material to be removed or demolished. Projects that involve the removal of more than 2,600 linear feet of friable asbestos containing materials on pipes, or 1,600 square feet or 400 cubic feet of friable asbestos containing material on other facility components, will be billed a fee of \$150 per project; projects below these amounts will be billed a fee of \$50 per project. All notification remitters will be billed on a quarterly basis.

For more information about IDEM policy regarding asbestos removal and disposal, visit: http://www.in.gov/idem/4983.htm (http://www.in.gov/idem/4983.htm).

- 4. With respect to lead-based paint removal: IDEM encourages all efforts to minimize human exposure to lead-based paint chips and dust. IDEM is particularly concerned that young children exposed to lead can suffer from learning disabilities. Although lead-based paint abatement efforts are not mandatory, any abatement that is conducted within housing built before January 1, 1978, or a child-occupied facility is required to comply with all lead-based paint work practice standards, licensing and notification requirements. For more information about lead-based paint removal visit: http://www.in.gov/isdh/19131.htm (http://www.in.gov/isdh/19131.htm).
- Ensure that asphalt paving plants are permitted and operate properly. The use of cutback asphalt, or asphalt emulsion containing more than seven percent (7%) oil distillate, is prohibited during the months April through October. See 326 IAC 8-5-2, Asphalt Paving Rule (http://www.ai.org/legislative/iac/T03260/A00080.PDF (http://www.ai.org/legislative/iac/T03260/A00080.PDF)).
- 6. If your project involves the construction of a new source of air emissions or the modification of an existing source of air emissions or air pollution control equipment, it will need to be reviewed by the IDEM Office of Air Quality (OAQ). A registration or permit may be required under 326 IAC 2 (View at: www.ai.org/legislative/iac/t03260/a00020.pdf (http://www.ai.org/legislative/iac/t03260/a00020.pdf).) New sources that use or emit hazardous air pollutants may be subject to Section 112 of the Clean Air Act and corresponding state air regulations governing hazardous air pollutants.
- For more information on air permits visit: http://www.in.gov/idem/4223.htm (http://www.in.gov/idem/4223.htm), or to initiate the IDEM air permitting process, please contact the Office of Air Quality Permit Reviewer of the Day at (317) 233-0178 or OAMPROD atdem.state.in.us.

LAND QUALITY

In order to maintain compliance with all applicable laws regarding contamination and/or proper waste disposal, IDEM recommends that:

1. If the site is found to contain any areas used to dispose of solid or hazardous waste, you need to contact the Office of Land Quality (OLQ)at 317-308-3103 9.

- 2. All solid wastes generated by the project, or removed from the project site, need to be taken to a properly permitted solid waste processing or disposal facility. For more information, visit http://www.in.gov/idem/4998.htm (http://www.in.gov/idem/4998.htm).
- 3. If any contaminated soils are discovered during this project, they may be subject to disposal as hazardous waste. Please contact the OLQ at 317-308-3103 to obtain information on proper disposal procedures.
- 4. If PCBs are found at this site, please contact the Industrial Waste Section of OLQ at 317-308-3103
- 5. If there are any asbestos disposal issues related to this site, please contact the Industrial Waste Section of OLQ at 317-308-3103 for information regarding the management of asbestos wastes (Asbestos removal is addressed above, under Air Quality).
- If the project involves the installation or removal of an underground storage tank, or involves contamination from an underground storage tank, you must contact the IDEM Underground Storage Tank program at 317/308-3039. See: http://www.in.gov/idem/4999.htm (http://www.in.gov/idem/4999.htm).

FINAL REMARKS

Should you need to obtain any environmental permits in association with this proposed project, please be mindful that IC 13-15-8 requires that you notify all adjoining property owners and/or occupants within ten days your submittal of each permit application. However, if you are seeking multiple permits, you can still meet the notification requirement with a single notice if all required permit applications are submitted with the same ten day period.

Should the scope of the proposed project be expanded to the extent that a National Environmental Policy Act Environmental Assessment (EA) or Environmental Impact Statement (EIS) is required, IDEM will actively participate in any early interagency coordination review of the project.

Meanwhile, please note that this letter does not constitute a permit, license, endorsement or any other form of approval on the part of the Indiana Department of Environmental Management regarding any project for which a copy of this letter is used. Also note that is it the responsibility of the project engineer or consultant using this letter to ensure that the most current draft of this document, which is located at http://www.in.gov/idem/5284.htm (http://www.in.gov/idem/5284.htm), is used.

Signature(s) of the Applicant

I acknowledge that the following proposed roadway project will be financed in part, or in whole, by public monies.

Project Description

The current proposed project would replace the existing bridge over Wells Ditch. The project would require the acquisition of 0.7 acre of permanent right-of-way. Proposed right-of-way widths along SR 159 would be 50 feet maximum to the west and 55 feet maximum to the east from centerline. The project limits would be

approximately 750 feet in length. The method of traffic maintenance would be a full road closure with an official state detour. It is estimated that four trees will be removed. Construction is anticipated to begin in spring of 2022. Land use in the vicinity of the project is agricultural and open pasture, with nearby residential structures. Wells Ditch flows beneath the bridge. A Waters of the U.S. Report will be completed. The INDOT Ecology & Waterway Permitting Office (EWPO) will review the report for ecological resources that may be present. All applicable permits will be obtained before construction begins. This project qualifies for the application of the USFWS range-wide programmatic informal consultation for the Indiana bat and northern long-eared bat and project information will be submitted through USFWS's Information for Planning and Consultation (IPaC) separately. During the June 20, 2019 bridge inspection no evidence of bats was seen or heard at the bridge. Coordination with INDOT Cultural Resources will occur.

With my signature, I do hereby affirm that I have read the letter from the Indiana Department of Environment that appears directly above. In addition, I understand that in order to complete that project in which I am interested, with a minimum of impact to the environment, I must consider all the issues addressed in the aforementioned letter, and further, that I must obtain any required permits.

Date:									

Signature of the INDOT Project Engineer or Other Responsible Agent

Troy Arnold Troy Arnold

Date:

Signature of the For Hire Consultant

V. Flynn

Virginia Flynn

November 27, 2019

66-33 Kaskaskia Engineering Group Attention: Virginia Flynn 323 Main Street, Suite E Evansville, Indiana 47708

Dear Virginia Flynn,

RE: Wellhead Protection Area Proximity Determination Des No 1700149 Bridge Replacement Project over Wells Ditch SR 159, 2.49 miles north of the SR 67 junction with SR 159 Knox County, Indiana

Upon review of the above referenced project site, it has been determined that the proposed project area **is located within** a Wellhead Protection Area. If the contact information is needed for the WHPA, please contact the reference located at the bottom of the letter for the appropriate information. The information is accurate to the best of our knowledge; however, there are in some cases a few factors that could impact the accuracy of this determination. Some Wellhead Protection Area Delineations have not been submitted, and many have not been approved by this office. In these cases we use a 3,000 foot fixed radius buffer to make the proximity determination. To find the status of a Public Water Supply System's (PWSS's) Wellhead Protection Area Delineation please visit our tracking database at http://www.in.gov/idem/cleanwater/2456.htm and scroll to the bottom of the page.

Note: The Drinking Water Branch has launched a self-service feature which allows one to determine source water proximity without submitting the application form. This tool will identify whether a site is located in a Source Water Susceptibility Area and/or Wellhead Protection Area. Use the following instructions:

- 1. Go to http://idemmaps.idem.in.gov/whpa2/
- 2. Use the search tool located in the upper left hand corner of the application to zoom to your site of interest by way of city, county, or address; or use the mouse to click on the site of interest displayed on the map.
- 3. Once the site of interest has been located and selected, move the map so that the point is in the center of the window, and use the print tool to create a .pdf of a source water proximity determination response.

In the future please use this self service feature if it is suits your needs.

If you have any additional questions please feel free to contact me at the address above or at (317) 233-9158 and aturnbow@idem.in.gov.

Sincerely,

Alisha Turnbow

Alisha Turnbow, Environmental Manager, Groundwater Section, Drinking Water Branch, Office of Water Quality

THIS IS NOT A PERMIT

State of Indiana DEPARTMENT OF NATURAL RESOURCES Division of Fish and Wildlife 12 1.100 1-4 1 8

DNR #:	ER-21976	Request Received: November 6, 2019								
Requestor:	Kaskaskia Er Virginia Flynr 323 Main Stre Evansville, IN	eet, Suite E								
Project:		SR 159 bridge (SN 159-42-06350 B) replacement over Tilley (Wells) Ditch, 2.49 miles north of SR 67; Des #1700149								
County/Site info:		Knox								
		The Indiana Department of Natural Resources has reviewed the above referenced project per your request. Our agency offers the following comments for your information and in accordance with the National Environmental Policy Act of 1969.								
		If our agency has regulatory jurisdiction over the project, the recommendations contained in this letter may become requirements of any permit issued. If we do not have permitting authority, all recommendations are voluntary.								
Regulatory Assessment:		This proposal will require the formal approval of our agency for construction in a floodway pursuant to the Flood Control Act (IC 14-28-1), unless it qualifies for a bridge exemption (see enclosure). Please include a copy of this letter with the permit application if the project does not meet the bridge exemption criteria.								
Natural Heritage Database:		The Natural Heritage Program's data have been checked. To date, no plant or animal species listed as state or federally threatened, endangered, or rare have been reported to occur in the project vicinity.								
Fish & Wildlife Comments:		Avoid and minimize impacts to fish, wildlife, and botanical resources to the greatest extent possible, and compensate for impacts. The following are recommendations that address potential impacts identified in the proposed project area:								
		1) Crossing Structure: For purposes of maintaining fish and wildlife passage through a crossing structure, the Environmental Unit recommends bridges rather than culverts and bottomless culverts rather than box or pipe culverts. Wide culverts are better than narrow culverts, and culverts with shorter through lengths are better than culverts with longer through lengths. If box or pipe culverts are used, the bottoms should be buried a minimum of 6" (or 20% of the culvert height/pipe diameter, whichever is greater up to a maximum of 2') below the stream bed elevation to allow a natural streambed to form within or under the crossing structure. Crossings should: span the entire channel width (a minimum of 1.2 times the OHWM width); maintain the natural stream substrate within the structure; have a minimum openness ratio (height x width / length) of 0.25; and have stream depth, channel width, and water velocities during low-flow conditions that are approximate to those in the natural stream channel. Banklines should be restored within box and pipe structures to allow for wildlife passage above the ordinary highwater mark.								
Attachmente: A - Bridge Even		2) Bank Stabilization & Wildlife Passage: The new, replacement, or rehabbed structure, and any bank stabilization under the structure, should not create conditions that are less favorable for wildlife passage under the structure compared to current conditions. A level area of natural ground under the structure is ideal for wildlife passage. If channel clearing will result in a flat bench area above the normal water level under the structure, this area should allow wildlife								

State of Indiana DEPARTMENT OF NATURAL RESOURCES Division of Fish and Wildlife Early Coordination/Environmental Assessment

passage and should remain free of riprap and other similar materials that can impair wildlife passage.

Minimize the use of riprap and use alternative erosion protection materials whenever possible. Riprap must not be placed in the active thalweg channel or placed in the streambed in a manner that precludes fish or aquatic organism passage (riprap must not be placed above the existing streambed elevation). Where riprap must be used, we recommend placing only enough riprap to provide stream bank toe protection, such as from the toe of the bank up to the ordinary high water mark (OHWM). The banks above the OHWM must be restored, stabilized, and revegetated using geotextiles and a mixture of grasses, sedges, wildflowers, shrubs, and trees native to the area and specifically for stream bank/floodway stabilization purposes as soon as possible upon completion.

While hard armoring alone (e.g. riprap or glacial stone) may be needed in certain instances, soft armoring and bioengineering techniques should be considered first. In many instances, one or more methods are necessary to increase the likelihood of vegetation establishment. Combining vegetation with most bank stabilization methods can provide additional bank protection and help reduce impacts upon fish and wildlife. If hard armoring is needed, wildlife passage can be facilitated by using a smooth-surfaced armoring material instead of riprap, such as articulated concrete block mats, fabric-formed concrete mats, or other similar smooth-surfaced material.

Information about bioengineering techniques can be found at http://www.in.gov/legislative/iac/20120404-IR-312120154NRA.xml.pdf. Also, the following is a USDA/NRCS document that outlines many different bioengineering techniques for streambank stabilization: http://directives.sc.egov.usda.gov/17553.wba.

3) Riparian Habitat:

We recommend a mitigation plan be developed (and submitted with the permit application, if required) for any unavoidable habitat impacts that will occur. The DNR's Floodway Habitat Mitigation guidelines (and plant lists) can be found online at: http://www.in.gov/legislative/iac/20190130-IR-312190041NRA.xml.pdf.

Impacts to non-wetland forest of one (1) acre or more should be mitigated at a minimum 2:1 ratio. If less than one acre of non-wetland forest is removed in a rural setting, replacement should be at a 1:1 ratio based on area. Impacts to non-wetland forest under one (1) acre in an urban setting should be mitigated by planting five trees, at least 2 inches in diameter-at-breast height (dbh), for each tree which is removed that is 10" dbh or greater (5:1 mitigation based on the number of large trees).

The additional measures listed below should be implemented to avoid, minimize, or compensate for impacts to fish, wildlife, and botanical resources:

1. Revegetate all bare and disturbed areas with a mixture of native grasses, sedges, wildflowers, and also native hardwood trees and shrubs if any woody plants are disturbed during construction as soon as possible upon completion. Do not use any varieties of Tall Fescue or other non-native plants, including prohibited invasive species (see 312 IAC 18-3-25).

Minimize and contain within the project limits inchannel disturbance and the clearing of trees and brush.

3. Do not work in the waterway from April 1 through June 30 without the prior written approval of the Division of Fish and Wildlife.

4. Do not cut any trees suitable for Indiana bat or Northern Long-eared bat roosting (greater than 5 inches dbh, living or dead, with loose hanging bark, or with cracks, crevices, or cavities) from April 1 through September 30.

5. Do not excavate in the low flow area except for the placement of piers, foundations,

Attachments:

A - Bridge Exemption Criteria

THIS IS NOT A PERMIT

State of Indiana DEPARTMENT OF NATURAL RESOURCES Division of Fish and Wildlife

Early Coordination/Environmental Assessment

and riprap, or removal of the old structure.

6. Do not construct any temporary runarounds, access bridges, causeways, cofferdams, diversions, or pumparounds.

7. Use minimum average 6 inch graded riprap stone extended below the normal water level to provide habitat for aquatic organisms in the voids.

8. Plant native hardwood trees along the top of the bank and right-of-way to replace the vegetation destroyed during construction.

9. Appropriately designed measures for controlling erosion and sediment must be implemented to prevent sediment from entering the stream or leaving the construction site; maintain these measures until construction is complete and all disturbed areas are stabilized.

10. Seed and protect all disturbed streambanks and slopes not protected by other methods that are 3:1 or steeper with erosion control blankets that are heavy-duty, biodegradable, and net free or that use loose-woven / Leno-woven netting to minimize the entrapment and snaring of small-bodied wildlife such as snakes and turtles (follow manufacturer's recommendations for selection and installation); seed and apply mulch on all other disturbed areas.

Contact Staff:

Christie L. Stanifer, Environ. Coordinator, Fish & Wildlife Our agency appreciates this opportunity to be of service. Please contact the above

staff member at (317) 232-4080 if we can be of further assistance.

Christie L. Stanifer Environ. Coordinator Division of Fish and Wildlife Date: December 6, 2019

The Flood Control Act (IC 14-28-1) contains a provision (Section 22), which exempts certain bridge projects from its permitting requirement. Specifically, the Act states:

A permit is not required for "a construction or reconstruction project on a state or county highway bridge in a rural area that crosses a stream having an upstream drainage area of not more than fifty (50) square miles..."

Therefore, in order for a bridge project to be exempt, it must:

- be a state or county highway department project;
- be a bridge;
- be located in a rural area; and
- cross a stream having an upstream drainage area of less than 50 square miles.

The initial criterion is very specific - the structure must be a state or county highway department project.

The second requirement mandates that the project be a bridge (for this provision, the Department of Natural Resources considers a culvert to be a bridge). Projects such as bank protection, spoil disposal, borrow pits, etc. are not automatically exempt. Anyone proposing to undertake a non-bridge related activity should consult with the Division of Water's Technical Services Section staff at 317-232-4160 (or toll free at 1-877-928-3755) regarding the applicability of the exemption prior to initiating work.

The third criterion states that the project must be located in a rural area. The phrase "rural area" is defined as an area:

- where the lowest floor elevation, including a basement, of any residential, commercial, or industrial building impacted by the project is at least 2 feet above the 100 year flood elevation with the project in place;

- located outside the corporate boundaries of a consolidated or an incorporated city or town; and

- located outside of the territorial authority for comprehensive planning (generally, a 2 mile planning buffer around a city or town).

The final criterion limits the exemption to a project crossing a stream having an upstream drainage area of less than 50 square miles. The drainage area includes all land area contributing to runoff above the project site and is determined from the United States Geological Survey 7¹/₂ minute series quadrangle maps. The Department of Natural Resources will determine the drainage area upon written request.

This exemption has been grossly misunderstood and liberally applied in the past. As a result, the Department of Natural Resources is taking a firm stance on future violations. If challenged, it will be the responsibility of the person claiming the exemption to prove to the Department that all 4 criteria have been satisfied. Failure to do so will result in the Department initiating litigation with the potential for the imposition of fines in amounts up to \$10,000 per day.

Note: This exemption only applies to the Flood Control Act. If a bridge is to be constructed over a navigable waterway, or over or near a public freshwater lake, a permit will be required.

From:	Wright, Mary <mwright@indot.in.gov></mwright@indot.in.gov>
Sent:	Thursday, November 07, 2019 9:30 AM
То:	Virginia Flynn
Subject:	RE: Early Coordination, INDOT Project Des. No. 1700149, SR 159 Bridge Replacement, Knox County, Indiana

Early Coordination and Creating a Public Involvement Plan (PIP)

We have received your early coordination notification packet for the above referenced project(s). Our office prefers to be notified at the early coordination stage in order to encourage early and ongoing public involvement aside from the specific legal requirements as outlined in our Public Involvement Manual http://www.in.gov/indot/2366.htm. Seeking the public's understanding of transportation improvement projects early in the project development stage can allow the opportunity for the public to express their concerns, comments, and to seek buy-in. Early coordination is the perfect opportunity to examine the proposed project and its impacts to the community along with the many ways and or tools to inform the public of the improvements and seek engagement. A good public involvement plan, or PIP, should consider the type, scope, impacts, and the level of public awareness that should, or could, be implemented. In other words, although there are cases where no public involvement is legally required, sometimes it is simply the right thing to do in order to keep the public informed. The public involvement office is always available to provide support and resources to bolster any public involvement activities you may wish to implement or discuss. Please feel free to contact our office anytime should you have any questions or concerns. Thank you for notifying our office about your proposed project. We trust you will not only analyze the appropriate public involvement required, but also consider the opportunity to do go above and beyond those requirements in creating a good PIP.

Rickie Clark, Manager 100 North Senate Avenue, Room N642 Indianapolis, IN 46204 Phone: 317-232-6601 Email: rclark@indot.in.gov

From: Virginia Flynn [mailto:VFlynn@kaskaskiaeng.com]
Sent: Wednesday, November 06, 2019 12:14 PM
To: Clark, Rickie <RCLARK@indot.IN.gov>
Cc: Wright, Mary <MWRIGHT@indot.IN.gov>
Subject: Early Coordination, INDOT Project Des. No. 1700149, SR 159 Bridge Replacement, Knox County, Indiana

**** This is an EXTERNAL email. Exercise caution. DO NOT open attachments or click links from unknown senders or unexpected email. ****

Dear Mr. Clark,

Please find attached an early coordination letter and supporting exhibits for the above reference project.

Thank you,



Virginia Flynn

From:	Falls, Ryan G <rfalls@indot.in.gov></rfalls@indot.in.gov>
Sent:	Friday, November 08, 2019 9:15 AM
То:	Virginia Flynn
Subject:	Vincennes Env Early Coordination Response INDOT Project Des. No. 1700149

Virginia Flynn,

Please use a more general subject line in future early coordination letters (i.e. Bridge Project rather than Bridge Replacement). This was mentioned in the last NEPA refresher I attended.

Thank you for the opportunity to respond to early coordination.

Ryan Falls

Capital Program Management-Senior Environmental Manager Supervisor Indiana Department of Transportation 3650 South US Highway 41 Vincennes, IN 47591 Office: 812-895-7326 Cell: 812-582-1387 Fax: 812-895-7474 Cisco: 14605 Email: rfalls@indot.IN.gov

From: Virginia Flynn [mailto:VFlynn@kaskaskiaeng.com]
Sent: Wednesday, November 6, 2019 12:19 PM
To: Falls, Ryan G <RFalls@indot.IN.gov>
Subject: Early Coordination, INDOT Project Des. No. 1700149, SR 159 Bridge Replacement, Knox County, Indiana

**** This is an EXTERNAL email. Exercise caution. DO NOT open attachments or click links from unknown senders or unexpected email. ****

Dear Mr. Falls,

Please find attached an early coordination letter and supporting exhibits for the above reference project.

Thank you,



Virginia Flynn Senior Environmental Scientist, PWS Certified: WBE/DBE/WOSB/EDWOSB

Virginia Flynn

From:	McWilliams, Robin <robin_mcwilliams@fws.gov></robin_mcwilliams@fws.gov>
Sent:	Wednesday, November 06, 2019 12:49 PM
То:	Virginia Flynn
Subject:	Re: [EXTERNAL] Early Coordination, INDOT Project Des. No. 1700149, SR 159 Bridge
	Replacement, Knox County, Indiana

Dear Virginia,

This responds to your recent letter, requesting our comments on the aforementioned project.

These comments have been prepared under the authority of the Fish and Wildlife Coordination Act (I6 U.S.C. 661 et. seq.) and are consistent with the intent of the National Environmental Policy Act of I969, the Endangered Species Act of I973, and the U.S. Fish and Wildlife Service's Mitigation Policy.

The project is within the range of the Indiana bat (*Myotis sodalis*) and northern long-eared bat (*Myotis septentrionalis*) and should follow the new Indiana bat/northern long-eared bat programmatic consultation process, if applicable (*i.e.* a federal transportation nexus is established). We will review that information once it is received.

Based on a review of the information you provided, the U.S. Fish and Wildlife Service has no objections to the project as currently proposed. However, should new information arise pertaining to project plans or a revised species list be published, it will be necessary for the Federal agency to reinitiate consultation. Standard recommendations are provided below.

We appreciate the opportunity to comment at this early stage of project planning. If project plans change such that fish and wildlife habitat may be affected, please recoordinate with our office as soon as possible. If you have any questions about our recommendations, please call (812) 334-4261 x. 207.

Sincerely, Robin McWilliams Munson

Standard Recommendations:

1. Do not clear trees or understory vegetation outside the construction zone boundaries. (This restriction is not related to the "tree clearing" restriction for potential Indiana Bat habitat.)

2. Restrict below low-water work in streams to placement of culverts, piers, pilings and/or footings, shaping of the spill slopes around the bridge abutments, and placement of riprap.

Culverts should span the active stream channel, should be either embedded or a 3-sided or open-arch culvert, and be installed where practicable on an essentially flat slope. When an open-bottomed culvert or arch is used in a stream, which has a good natural bottom substrate, such as gravel, cobbles and boulders, the existing substrate should be left undisturbed beneath the culvert to provide natural habitat for the aquatic community.

3. Restrict channel work and vegetation clearing to the minimum necessary for installation of the stream crossing structure.

4. Minimize the extent of hard armor (riprap) in bank stabilization by using bioengineering techniques whenever possible. If rip rap is utilized for bank stabilization, extend it below low-water elevation to provide aquatic habitat.

5. Implement temporary erosion and sediment control methods within areas of disturbed soil. All disturbed soil areas upon project completion will be vegetated following INDOT's standard specifications.

6. Avoid all work within the inundated part of the stream channel (in perennial streams and larger intermittent streams) during the fish spawning season (April 1 through June 30), except for work within sealed structures such as caissons or cofferdams that were installed prior to the spawning season. No equipment shall be operated below Ordinary High Water Mark during this time unless the machinery is within the caissons or on the cofferdams.

7. Evaluate wildlife crossings under bridge/culverts projects in appropriate situations. Suitable crossings include flat areas below bridge abutments with suitable ground cover, high water shelves in culverts, amphibian tunnels and diversion fencing.

Robin McWilliams Munson

U.S. Fish and Wildlife Service 620 South Walker Street Bloomington, Indiana 46403 812-334-4261 x. 207 Fax: 812-334-4273

Monday, Tuesday - 7:30a-3:00p Wednesday, Thursday - telework 8:30a-3:00p

On Wed, Nov 6, 2019 at 12:24 PM Virginia Flynn <<u>VFlynn@kaskaskiaeng.com</u>> wrote:

Dear Ms. McWilliams,

Please find attached an early coordination letter and supporting exhibits for the above reference project.

Thank you,



Virginia Flynn

Senior Environmental Scientist, PWS



November 20, 2019

Virginia Flynn Kaskaski Engineering Group, LLC 323 Main Street, Suite E Evansville, Indiana 47708

Dear Ms. Flynn:

The proposed project to replace the bridge that carries State Road 159 over Wells Ditch in Knox County, Indiana (Des No. 1700149), as referred to in your letter received November 6, 2019, will cause a conversion of prime farmland.

The attached packet of information is for your use completing Parts VI and VII of the AD-1106. After completion, the federal funding agency needs to forward one copy to NRCS for our records.

If you need additional information, please contact John Allen at 317-295-5859.

Sincerely,

JERRY RAYNOR Digitally signed by JERRY RAYNOR Date: 2019.11.22 13:02:34 -05'00'

JERRY RAYNOR State Conservationist

Enclosures

F	U.S. Departme	0		ATING			
PART I (To be completed by Federal Agen	су)	Date Of Land Evaluation Request 11/6/2019					
Name of Project DES1700149_Bridg	de Replacement	Federal Agency Involved IDOT-FHWA					
Proposed Land Use INDOT Right-of			y and State Knox				
PART II (To be completed by NRCS)		Date F NRCS	Request Received	Ву	Person C	ompleting For	m:
Does the site contain Prime, Unique, Statev (If no, the FPPA does not apply - do not con		?	YES NO	Acres II	rrigated	Average 627	Farm Size
Major Crop(s)	Farmable Land In Govt. Acres: 296184 % 88		ion		armland As	Defined in FF 7	'PA
Name of Land Evaluation System Used LESA	Name of State or Local S		essment System		Evaluation Re	eturned by NF	RCS
PART III (To be completed by Federal Age	ncy)					Site Rating	
A. Total Acres To Be Converted Directly				Site A 0.007	Site B	Site C	Site D
B. Total Acres To Be Converted Indirectly				0.693			+
C. Total Acres In Site				0.093			+
PART IV (To be completed by NRCS) Lan	d Evaluation Information			0.70			
A. Total Acres Prime And Unique Farmland				0.70			+
B. Total Acres Statewide Important or Local				0.00			
C. Percentage Of Farmland in County Or Lo	ocal Govt. Unit To Be Converted			< 0.001			1
D. Percentage Of Farmland in Govt. Jurisdi	ction With Same Or Higher Relat	ive Valu	e	80			
PART V (To be completed by NRCS) Land	Evaluation Criterion			66			1
Relative Value of Farmland To Be C		s)	Marrimore				
PART VI (To be completed by Federal Age (Criteria are explained in 7 CFR 658.5 b. For		CPA-10	6) Maximum	Site A	Site B	Site C	Site D
1. Area In Non-urban Use			(15)	15			
2. Perimeter In Non-urban Use			(10)	10			
3. Percent Of Site Being Farmed			(20)	16			
4. Protection Provided By State and Local	Government		(20)	0			
5. Distance From Urban Built-up Area			(15)	15			
6. Distance To Urban Support Services			(15)	10			
7. Size Of Present Farm Unit Compared To	o Average		(10)	5			
8. Creation Of Non-farmable Farmland			(10)	0			-
9. Availability Of Farm Support Services			(5)	3			
10. On-Farm Investments			(20)	15			-
11. Effects Of Conversion On Farm Suppor			(10)	0			
12. Compatibility With Existing Agricultural	Use			0			
TOTAL SITE ASSESSMENT POINTS			160	89	0	0	0
PART VII (To be completed by Federal A			0				
Relative Value Of Farmland (From Part V)		100	66	0	0	0	
Total Site Assessment (From Part VI above	160	89	0	0	0		
TOTAL POINTS (Total of above 2 lines)			260	155 Was A Loca	0 I Site Asses	0 sment Used?	0
Site Selected: A	Date Of Selection 11/25/19	9		YE			
Reason For Selection:							



NOTICE OF SURVEY

June 14, 2019

RE: SR 159 Small Structure Replacement Knox County, Indiana

Dear Property Owner:

Our information indicates that you own or occupy property near this proposed highway project. Our employees will be doing a survey of the project area in the near future. It may be necessary for them to come onto your property to complete this work. This is allowed by law by Indiana Code IC 8-23-7-26. They will show you their identification, if you are available, before coming onto your property. If you have sold this property, or it is occupied by someone else, please let us know the name and address of the new owner or current occupant so we can contact them about the survey.

At this stage we generally do not know what effect, if any, our project may eventually have on your property. If we determine later that your property is involved, we will contact you with additional information.

The survey work will include mapping the location of features such as trees, buildings, fences and drives, and obtaining ground elevations. The survey work may also include the identification and mapping of wetlands, archaeological investigations (which may include excavation of small shovel test probes), and various other environmental studies. The survey is needed for the proper planning and design of this highway project. Please be assured of our sincere desire to cause you as little inconvenience as possible during this survey. If any problems do occur, please contact our field crew or contact me at the phone number or address shown herein.

Sincerely,

VS Engineering, Inc. Alex Daugherty, P.S. Project Surveyor 812-401-0303

Des. No. 1700149



United States Department of the Interior

FISH AND WILDLIFE SERVICE Indiana Ecological Services Field Office 620 South Walker Street Bloomington, IN 47403-2121 Phone: (812) 334-4261 Fax: (812) 334-4273 http://www.fws.gov/midwest/Endangered/section7/s7process/step1.html



In Reply Refer To: November 08, 2019 Consultation Code: 03E12000-2020-SLI-0211 Event Code: 03E12000-2020-E-00981 Project Name: SR 159, Bridge Replacement over Wells Ditch (Tilley Ditch), DES 1700149

Subject: Updated list of threatened and endangered species that may occur in your proposed project location, and/or may be affected by your proposed project

To Whom It May Concern:

The attached species list identifies any federally threatened, endangered, proposed and candidate species that may occur within the boundary of your proposed project or may be affected by your proposed project. The list also includes designated critical habitat if present within your proposed project area or affected by your project. This list is provided to you as the initial step of the consultation process required under section 7(c) of the Endangered Species Act, also referred to as Section 7 Consultation.

Section 7 of the Endangered Species Act of 1973 requires that actions authorized, funded, or carried out by Federal agencies not jeopardize federally threatened or endangered species or adversely modify designated critical habitat. To fulfill this mandate, Federal agencies (or their designated non-federal representative) must consult with the Service if they determine their project "may affect" listed species or critical habitat.

Under 50 CFR 402.12(e) (the regulations that implement Section 7 of the Endangered Species Act) the accuracy of this species list should be verified after 90 days. This verification can be completed formally or informally. You may verify the list by visiting the ECOS-IPaC website http://ecos.fws.gov/ipac/ at regular intervals during project planning and implementation and completing the same process you used to receive the attached list. As an alternative, you may contact this Ecological Services Field Office for updates.

Please use the species list provided and visit the U.S. Fish and Wildlife Service's Region 3 Section 7 Technical Assistance website at - <u>http://www.fws.gov/midwest/endangered/section7/</u> <u>s7process/index.html</u>. This website contains step-by-step instructions which will help you determine if your project will have an adverse effect on listed species and will help lead you through the Section 7 process.

For all **wind energy projects** and **projects that include installing towers that use guy wires or are over 200 feet in height**, please contact this field office directly for assistance, even if no federally listed plants, animals or critical habitat are present within your proposed project or may be affected by your proposed project.

Although no longer protected under the Endangered Species Act, be aware that bald eagles are protected under the Bald and Golden Eagle Protection Act (16 U.S.C. 668 *et seq*.) and Migratory Bird Treaty Act (16 U.S.C. 703 *et seq*), as are golden eagles. Projects affecting these species may require measures to avoid harming eagles or may require a permit. If your project is near an eagle nest or winter roost area, see our Eagle Permits website at http://www.fws.gov/midwest/ midwestbird/EaglePermits/index.html to help you determine if you can avoid impacting eagles or if a permit may be necessary.

We appreciate your concern for threatened and endangered species. Please include the Consultation Tracking Number in the header of this letter with any request for consultation or correspondence about your project that you submit to our office.

Attachment(s):

Official Species List

Official Species List

This list is provided pursuant to Section 7 of the Endangered Species Act, and fulfills the requirement for Federal agencies to "request of the Secretary of the Interior information whether any species which is listed or proposed to be listed may be present in the area of a proposed action".

This species list is provided by:

Indiana Ecological Services Field Office 620 South Walker Street

Bloomington, IN 47403-2121 (812) 334-4261

Project Summary

Consultation Code:	03E12000-2020-SLI-0211
Event Code:	03E12000-2020-E-00981
Project Name:	SR 159, Bridge Replacement over Wells Ditch (Tilley Ditch), DES 1700149
Project Type:	BRIDGE CONSTRUCTION / MAINTENANCE
Project Description:	This project is located on SR 159, 2.49 miles north of the SR 67 junction with SR 159 Knox County, Indiana. The existing pre-stressed concrete box bridge (SN 159-42-06350 B; National Bridge Inventory [NBI] 028050) cross section consists of two 11-foot lanes bordered by 7-foot shoulders. The existing bridge is 54 feet in length, and 28 feet wide curb-to-curb. The current proposed project would replace the existing bridge over Wells Ditch. The project would require the acquisition of 0.7 acre of permanent right-of-way. Proposed right-of-way widths along SR 159 would be 50 feet maximum to the west and 55 feet maximum to the east from centerline. The project limits would be approximately 750 feet in length. The method of traffic maintenance would be a full road closure with an official state detour. Installation of temporary or permanent lighting is not anticipated. Land use in the vicinity of the project is agricultural and open pasture, with nearby residential structures. Wells Ditch (Tilley Ditch) flows beneath the bridge. Suitable summer habitat is located adjacent to the project along Wells Ditch. The dominate species is silver maple. It is estimated that four trees will be removed during the inactive season. INDOT personnel form the Vincennes district indicated on September 17, 2019 that a review of the USFWS database did not indicate the presence of endangered bat species in or within 0.5 mile of the project area. A September 12, 2019 inspection by Kaskaskia Engineering Group, LLC did not indicate the presence of bats.

Construction is anticipated to begin in spring 2022.

Project Location:

Approximate location of the project can be viewed in Google Maps: <u>https://</u> www.google.com/maps/place/38.814995943289944N87.31582359370765W



Counties: Knox, IN

Endangered Species Act Species

There is a total of 2 threatened, endangered, or candidate species on this species list.

Species on this list should be considered in an effects analysis for your project and could include species that exist in another geographic area. For example, certain fish may appear on the species list because a project could affect downstream species. Note that 1 of these species should be considered only under certain conditions.

IPaC does not display listed species or critical habitats under the sole jurisdiction of NOAA Fisheries¹, as USFWS does not have the authority to speak on behalf of NOAA and the Department of Commerce.

See the "Critical habitats" section below for those critical habitats that lie wholly or partially within your project area under this office's jurisdiction. Please contact the designated FWS office if you have questions.

1. <u>NOAA Fisheries</u>, also known as the National Marine Fisheries Service (NMFS), is an office of the National Oceanic and Atmospheric Administration within the Department of Commerce.

Mammals

NAME	STATUS
Indiana Bat <i>Myotis sodalis</i> There is final critical habitat for this species. Your location is outside the critical habitat. Species profile: <u>https://ecos.fws.gov/ecp/species/5949</u> Species survey guidelines: <u>https://ecos.fws.gov/ipac/guideline/survey/population/1/office/31440.pdf</u>	Endangered
 Northern Long-eared Bat Myotis septentrionalis No critical habitat has been designated for this species. This species only needs to be considered under the following conditions: Incidental take of the NLEB is not prohibited here. Federal agencies may consult using the 4(d) rule streamlined process. Transportation projects may consult using the programmatic process. See www.fws.gov/midwest/endangered/mammals/nleb/index.html Species profile: https://ecos.fws.gov/ecp/species/9045 	Threatened

Critical habitats

THERE ARE NO CRITICAL HABITATS WITHIN YOUR PROJECT AREA UNDER THIS OFFICE'S JURISDICTION.

APPENDIX D: Bridge/Structure Assessment Form

This form will be completed and submitted to the District Environmental Manager by the Contractor prior to conducting any work below the deck surface either from the underside; from activities above that bore down to the underside; from activities that could impact expansion joints; from deck removal on bridges; or from structure demolition for bridges/structures within 1000 feet of suitable bat habitat.

DOT Project # Water Body		Date/Time of Inspection	Within 1,000ft of suitable bat habitat (circle		
1700149	Wells Ditch (Tilley Ditch)	Sept. 12, 2019 / 1:30 pm	one) Yes No		

Route County		Federal Structure ID
SR 159	Knox	NBI #: 028050 SN: 159-42-0635

If the bridge/structure is 1,000 feet or more from suitable bat habitat (e.g., an urban or agricultural area without suitable foraging habitat or corridors linking the bridge to suitable foraging habitat), check box and STOP HERE. No assessment required. Please submit to the U.S. Fish and Wildlife Service.

Areas Inspected (Check all that apply)

Bridges		Culverts/Other Structures	Summary Info (circle all that apply)				
All vertical crevices sealed at the top and 0.5-1.25" wide & ≥4" deep	x	Crevices, rough surfaces or imperfections in concrete	Human disturbance or traffic under bridge/in culvert or at the structure	High	Low	None	
All crevices >12" deep & not sealed	x	Spaces between walls, ceiling joists	Possible corridors for netting	None/poor	Marginal	Excellent	
All guardrails	х						
All expansion joints	x						
Spaces between concrete end walls and the bridge deck	х						

Last Revised May 31, 2017

Vertical surfaces on concrete I-					
beams					

Evidence of Bats (Circle all that apply) Presence of one or more indicators is sufficient evidence that bats may be using the structure.

Visual (e.g. survey, thermal, emergent etc.) Guano

- Live __number seen
- Dead __number seen

Odor Y/N Photo documentation Y/N Staining definitively from bats Photo documentation Y/N

Photo documentation Y/N

Audible

Assessment Conducted By: _	Krista Bollmann	Signature(s):Rollmann	
District Environmental Use C	Only: Date Received by Dis	trict Environmental Manager:	

DOT Bat Assessment Form Instructions

- 1. Assessments must be completed no more than 2 years prior to conducting any work below the deck surface on all bridges, regardless of whether assessments have been conducted in the past.
- 2. Any bridge/structure suspected of providing habitat for any species of bat will be removed from work schedules until such time that the DOT has coordinated with the USFWS. Additional studies may be undertaken by the DOT to determine what species may be utilizing each structure identified as supporting bats prior to allowing any work to proceed.
- 3. Any questions should be directed to the District Environmental Manager.

Last Revised June 2017



United States Department of the Interior

FISH AND WILDLIFE SERVICE Indiana Ecological Services Field Office 620 South Walker Street Bloomington, IN 47403-2121 Phone: (812) 334-4261 Fax: (812) 334-4273 http://www.fws.gov/midwest/Endangered/section7/s7process/step1.html



In Reply Refer To: November 08, 2019 Consultation Code: 03E12000-2020-I-0211 Event Code: 03E12000-2020-E-00989 Project Name: SR 159, Bridge Replacement over Wells Ditch (Tilley Ditch), DES 1700149

Subject: Concurrence verification letter for the 'SR 159, Bridge Replacement over Wells Ditch (Tilley Ditch), DES 1700149' project under the revised February 5, 2018, FHWA, FRA, FTA Programmatic Biological Opinion for Transportation Projects within the Range of the Indiana Bat and Northern Long-eared Bat.

To whom it may concern:

The U.S. Fish and Wildlife Service (Service) has received your request dated to verify that the **SR 159, Bridge Replacement over Wells Ditch (Tilley Ditch), DES 1700149** (Proposed Action) may rely on the concurrence provided in the February 5, 2018, FHWA, FRA, FTA Programmatic Biological Opinion for Transportation Projects within the Range of the Indiana Bat and Northern Long-eared Bat (PBO) to satisfy requirements under Section 7(a)(2) of the Endangered Species Act of 1973 (ESA) (87 Stat. 884, as amended; 16 U.S.C 1531 *et seq.*).

Based on the information you provided (Project Description shown below), you have determined that the Proposed Action is within the scope and adheres to the criteria of the PBO, including the adoption of applicable avoidance and minimization measures, may affect, but is <u>not likely to</u> <u>adversely affect</u> (NLAA) the endangered Indiana bat (*Myotis sodalis*) and/or the threatened Northern long-eared bat (*Myotis septentrionalis*).

The Service has 14 calendar days to notify the lead Federal action agency or designated nonfederal representative if we determine that the Proposed Action does not meet the criteria for a NLAA determination under the PBO. If we do <u>not</u> notify the lead Federal action agency or designated non-federal representative within that timeframe, you may proceed with the Proposed Action under the terms of the NLAA concurrence provided in the PBO. This verification period allows Service Field Offices to apply local knowledge to implementation of the PBO, as we may identify a small subset of actions having impacts that were unanticipated. In such instances, Service Field Offices may request additional information that is necessary to verify inclusion of the proposed action under the PBO. **For Proposed Actions that include bridge/structure removal, replacement, and/or maintenance activities:** If your initial bridge/structure assessments failed to detect Indiana bats, but you later detect bats during construction, please submit the Post Assessment Discovery of Bats at Bridge/Structure Form (User Guide Appendix E) to this Service Office. In these instances, potential incidental take of Indiana bats may be exempted provided that the take is reported to the Service.

If the Proposed Action is modified, or new information reveals that it may affect the Indiana bat and/or Northern long-eared bat in a manner or to an extent not considered in the PBO, further review to conclude the requirements of ESA Section 7(a)(2) may be required. If the Proposed Action may affect any other federally-listed or proposed species, and/or any designated critical habitat, additional consultation is required. If the proposed action has the potential to take bald or golden eagles, additional coordination with the Service under the Bald and Golden Eagle Protection Act may also be required. In either of these circumstances, please contact this Service Office.

Project Description

The following project name and description was collected in IPaC as part of the endangered species review process.

Name

SR 159, Bridge Replacement over Wells Ditch (Tilley Ditch), DES 1700149

Description

This project is located on SR 159, 2.49 miles north of the SR 67 junction with SR 159 Knox County, Indiana. The existing pre-stressed concrete box bridge (SN 159-42-06350 B; National Bridge Inventory [NBI] 028050) cross section consists of two 11-foot lanes bordered by 7-foot shoulders. The existing bridge is 54 feet in length, and 28 feet wide curbto-curb. The current proposed project would replace the existing bridge over Wells Ditch. The project would require the acquisition of 0.7 acre of permanent right-of-way. Proposed right-of-way widths along SR 159 would be 50 feet maximum to the west and 55 feet maximum to the east from centerline. The project limits would be approximately 750 feet in length. The method of traffic maintenance would be a full road closure with an official state detour. Installation of temporary or permanent lighting is not anticipated. Land use in the vicinity of the project is agricultural and open pasture, with nearby residential structures. Wells Ditch (Tilley Ditch) flows beneath the bridge. Suitable summer habitat is located adjacent to the project along Wells Ditch. The dominate species is silver maple. It is estimated that four trees will be removed during the inactive season. INDOT personnel form the Vincennes district indicated on September 17, 2019 that a review of the USFWS database did not indicate the presence of endangered bat species in or within 0.5 mile of the project area. A September 12, 2019 inspection by Kaskaskia Engineering Group, LLC did not indicate the presence of bats.

Construction is anticipated to begin in spring 2022.

Determination Key Result

Based on your answers provided, this project(s) may affect, but is not likely to adversely affect the endangered Indiana bat and/or the threatened Northern long-eared bat. Therefore, consultation with the U.S. Fish and Wildlife Service pursuant to Section 7(a)(2) of the Endangered Species Act of 1973 (ESA) (87 Stat. 884, as amended 16 U.S.C. 1531 *et seq.*) is required. However, also based on your answers provided, this project may rely on the concurrence provided in the revised February 5, 2018, FHWA, FRA, FTA Programmatic Biological Opinion for Transportation Projects within the Range of the Indiana Bat and Northern Long-eared Bat.

Qualification Interview

1. Is the project within the range of the Indiana bat^[1]?

[1] See Indiana bat species profile Automatically answered Yes

2. Is the project within the range of the Northern long-eared bat^[1]?

[1] See <u>Northern long-eared bat species profile</u> Automatically answered *Yes*

- 3. Which Federal Agency is the lead for the action?*A) Federal Highway Administration (FHWA)*
- 4. Are *all* project activities limited to non-construction^[1] activities only? (examples of nonconstruction activities include: bridge/abandoned structure assessments, surveys, planning and technical studies, property inspections, and property sales)

[1] Construction refers to activities involving ground disturbance, percussive noise, and/or lighting. No

5. Does the project include *any* activities that are **greater than** 300 feet from existing road/ rail surfaces^[1]?

[1] Road surface is defined as the actively used [e.g. motorized vehicles] driving surface and shoulders [may be pavement, gravel, etc.] and rail surface is defined as the edge of the actively used rail ballast.

No

6. Does the project include *any* activities **within** 0.5 miles of a known Indiana bat and/or NLEB hibernaculum^[1]?

[1] For the purpose of this consultation, a hibernaculum is a site, most often a cave or mine, where bats hibernate during the winter (see suitable habitat), but could also include bridges and structures if bats are found to be hibernating there during the winter.

No

- 7. Is the project located **within** a karst area? *No*
- 8. Is there *any* suitable^[1] summer habitat for Indiana Bat or NLEB **within** the project action area^[2]? (includes any trees suitable for maternity, roosting, foraging, or travelling habitat)

[1] See the Service's <u>summer survey guidance</u> for our current definitions of suitable habitat.

[2] The action area is defined as all areas to be affected directly or indirectly by the Federal action and not merely the immediate area involved in the action (50 CFR Section 402.02). Further clarification is provided by the national consultation FAQs.

Yes

9. Will the project remove *any* suitable summer habitat^[1] and/or remove/trim any existing trees **within** suitable summer habitat?

[1] See the Service's <u>summer survey guidance</u> for our current definitions of suitable habitat. *Yes*

10. Will the project clear more than 20 acres of suitable habitat per 5-mile section of road/rail? *No*

11. Have presence/probable absence (P/A) summer surveys^{[1][2]} been conducted^{[3][4]} within the suitable habitat located within your project action area?

[1] See the Service's <u>summer survey guidance</u> for our current definitions of suitable habitat.

[2] Presence/probable absence summer surveys conducted within the fall swarming/spring emergence home range of a documented Indiana bat hibernaculum (contact local Service Field Office for appropriate distance from hibernacula) that result in a negative finding requires additional consultation with the local Service Field Office to determine if clearing of forested habitat is appropriate and/or if seasonal clearing restrictions are needed to avoid and minimize potential adverse effects on fall swarming and spring emerging Indiana bats.

[3] For projects within the range of either the Indiana bat or NLEB in which suitable habitat is present, and no bat surveys have been conducted, the transportation agency will assume presence of the appropriate species. This assumption of presence should be based upon the presence of suitable habitat and the capability of bats to occupy it because of their mobility.

[4] Negative presence/probable absence survey results obtained using the <u>summer survey guidance</u> are valid for a minimum of two years from the completion of the survey unless new information (e.g., other nearby surveys) suggest otherwise.

No

12. Does the project include activities **within documented Indiana bat habitat**^{[1][2]}?

[1] Documented roosting or foraging habitat – for the purposes of this consultation, we are considering documented habitat as that where Indiana bats and/or NLEB have actually been captured and tracked using (1) radio telemetry to roosts; (2) radio telemetry biangulation/triangulation to estimate foraging areas; or (3) foraging areas with repeated use documented using acoustics. Documented roosting habitat is also considered as suitable summer habitat within 0.25 miles of documented roosts.)

[2] For the purposes of this key, we are considering documented corridors as that where Indiana bats and/or NLEB have actually been captured and tracked to using (1) radio telemetry; or (2) treed corridors located directly between documented roosting and foraging habitat.

No

13. Will the removal or trimming of habitat or trees occur **within** suitable but **undocumented Indiana bat** roosting/foraging habitat or travel corridors?

Yes

- 14. What time of year will the removal or trimming of habitat or trees **within** suitable but **undocumented Indiana bat** roosting/foraging habitat or travel corridors occur^[1]?
 - [1] Coordinate with the local Service Field Office for appropriate dates.
 - B) During the inactive season

15. Does the project include activities **within documented NLEB habitat**^{[1][2]}?

[1] Documented roosting or foraging habitat – for the purposes of this consultation, we are considering documented habitat as that where Indiana bats and/or NLEB have actually been captured and tracked using (1) radio telemetry to roosts; (2) radio telemetry biangulation/triangulation to estimate foraging areas; or (3) foraging areas with repeated use documented using acoustics. Documented roosting habitat is also considered as suitable summer habitat within 0.25 miles of documented roosts.)

[2] For the purposes of this key, we are considering documented corridors as that where Indiana bats and/or NLEB have actually been captured and tracked to using (1) radio telemetry; or (2) treed corridors located directly between documented roosting and foraging habitat.

No

- 16. Will the removal or trimming of habitat or trees occur within suitable but undocumented NLEB roosting/foraging habitat or travel corridors?
 Yes
- 17. What time of year will the removal or trimming of habitat or trees **within** suitable but **undocumented NLEB** roosting/foraging habitat or travel corridors occur?

B) During the inactive season

- 18. Will *any* tree trimming or removal occur **within** 100 feet of existing road/rail surfaces? *Yes*
- 19. Will the tree removal alter *any* **documented** Indiana bat or NLEB roosts and/or alter any surrounding summer habitat **within** 0.25 mile of a documented roost? *No*
- 20. Will *any* tree trimming or removal occur **between** 100-300 feet of existing road/rail surfaces?

No

21. Are *all* trees that are being removed clearly demarcated?

Yes

- 22. Will the removal of habitat or the removal/trimming of trees include installing new or replacing existing **permanent** lighting?*No*
- 23. Does the project include wetland or stream protection activities associated with compensatory wetland mitigation? *No*
- 24. Does the project include slash pile burning? *No*
- 25. Does the project include *any* bridge removal, replacement, and/or maintenance activities (e.g., any bridge repair, retrofit, maintenance, and/or rehabilitation work)? *Yes*
- 26. Is there *any* suitable habitat^[1] for Indiana bat or NLEB **within** 1,000 feet of the bridge? (includes any trees suitable for maternity, roosting, foraging, or travelling habitat)

[1] See the Service's current <u>summer survey guidance</u> for our current definitions of suitable habitat. *Yes*

27. Has a bridge assessment^[1] been conducted **within** the last 24 months^[2] to determine if the bridge is being used by bats?

[1] See <u>User Guide Appendix D</u> for bridge/structure assessment guidance

[2] Assessments must be completed no more than 2 years prior to conducting any work below the deck surface on all bridges that meet the physical characteristics described in the Programmatic Consultation, regardless of whether assessments have been conducted in the past. Due to the transitory nature of bat use, a negative result in one year does not guarantee that bats will not use that bridge/structure in subsequent years.

Yes

SUBMITTED DOCUMENTS

 BridgeStructureAssessmentFormDes1700149.pdf <u>https://ecos.fws.gov/ipac/project/</u> <u>MZQK7FDGHZEOZJNQUIHOTM4JOI/</u> <u>projectDocuments/19028551</u> 28. Did the bridge assessment detect *any* signs of Indiana bats and/or NLEBs roosting in/under the bridge (bats, guano, etc.)^[1]?

[1] If bridge assessment detects signs of *any* species of bats, coordination with the local FWS office is needed to identify potential threatened or endangered bat species. Additional studies may be undertaken to try to identify which bat species may be utilizing the bridge prior to allowing *any* work to proceed.

Note: There is a small chance bridge assessments for bat occupancy do not detect bats. Should a small number of bats be observed roosting on a bridge just prior to or during construction, such that take is likely to occur or does occur in the form of harassment, injury or death, the PBO requires the action agency to report the take. Report all unanticipated take within 2 working days of the incident to the USFWS. Construction activities may continue without delay provided the take is reported to the USFWS and is limited to 5 bats per project.

No

- 29. Will the bridge removal, replacement, and/or maintenance activities include installing new or replacing existing **permanent** lighting? *No*
- 30. Does the project include the removal, replacement, and/or maintenance of *any* structure other than a bridge? (e.g., rest areas, offices, sheds, outbuildings, barns, parking garages, etc.)

No

- 31. Will the project involve the use of **temporary** lighting *during* the active season? *No*
- 32. Will the project install new or replace existing **permanent** lighting? *No*
- 33. Does the project include percussives or other activities (not including tree removal/ trimming or bridge/structure work) that will increase noise levels above existing traffic/ background levels? Yes
 - Will the activities that use percuss
- 34. Will the activities that use percussives (**not including tree removal/trimming or bridge**/ **structure work**) and/or increase noise levels above existing traffic/background levels be conducted *during* the active season^[1]?

[1] Coordinate with the local Service Field Office for appropriate dates. *No*

35. Are *all* project activities that are **not associated with** habitat removal, tree removal/ trimming, bridge and/or structure activities, temporary or permanent lighting, or use of percussives, limited to actions that DO NOT cause any additional stressors to the bat species?

Examples: lining roadways, unlighted signage, rail road crossing signals, signal lighting, and minor road repair such as asphalt fill of potholes, etc.

Yes

36. Will the project raise the road profile **above the tree canopy**?

No

37. Are the project activities that use percussives (not including tree removal/trimming or bridge/structure work) and/or increase noise levels above existing traffic/background levels consistent with a No Effect determination in this key?

Automatically answered

Yes, because the activities are within 300 feet of the existing road/rail surface, greater than 0.5 miles from a hibernacula, and conducted during the inactive season

38. Is the habitat removal portion of this project consistent with a Not Likely to Adversely Affect determination in this key?

Automatically answered

Yes, because the tree removal/trimming that occurs outside of the active season occurs greater than 0.5 miles from the nearest hibernaculum, is less than 100 feet from the existing road/rail surface, includes clear demarcation of the trees that are to be removed, and does not alter documented roosts and/or surrounding summer habitat within 0.25 miles of a documented roost

39. Is the habitat removal portion of this project consistent with a Not Likely to Adversely Affect determination in this key?

Automatically answered

Yes, because the tree removal/trimming that occurs outside of the active season occurs greater than 0.5 miles from the nearest hibernaculum, is less than 100 feet from the existing road/rail surface, includes clear demarcation of the trees that are to be removed, and does not alter documented roosts and/or surrounding summer habitat within 0.25 miles of a documented roost

40. Is the bridge removal, replacement, or maintenance activities portion of this project consistent with a No Effect determination in this key?

Automatically answered

Yes, because the bridge has been assessed using the criteria documented in the BA and no signs of bats were detected

41. General AMM 1

Will the project ensure *all* operators, employees, and contractors working in areas of known or presumed bat habitat are aware of *all* FHWA/FRA/FTA (Transportation Agencies) environmental commitments, including all applicable Avoidance and Minimization Measures?

Yes

42. Tree Removal AMM 1

Can *all* phases/aspects of the project (e.g., temporary work areas, alignments) be modified, to the extent practicable, to avoid tree removal^[1] in excess of what is required to implement the project safely?

Note: Tree Removal AMM 1 is a minimization measure, the full implementation of which may not always be practicable. Projects may still be NLAA as long as Tree Removal AMMs 2, 3, and 4 are implemented and LAA as long as Tree Removal AMMs 3, 5, 6, and 7 are implemented.

[1] The word "trees" as used in the AMMs refers to trees that are suitable habitat for each species within their range. See the USFWS' current summer survey guidance for our latest definitions of suitable habitat.

Yes

43. Tree Removal AMM 2

Can *all* tree removal activities be restricted to when Indiana bats are not likely to be present (e.g., the inactive season)^[1]?

[1] Coordinate with the local Service Field Office for appropriate dates.

Automatically answered Yes

44. Tree Removal AMM 2

Can *all* tree removal activities be restricted to when Northern long-eared bats are not likely to be present (e.g., the inactive season)^[1]?

[1] Coordinate with the local Service Field Office for appropriate dates.

Automatically answered *Yes*

45. Tree Removal AMM 3

Can tree removal be limited to that specified in project plans and ensure that contractors understand clearing limits and how they are marked in the field (e.g., install bright colored flagging/fencing prior to any tree clearing to ensure contractors stay within clearing limits)?

Yes

46. Tree Removal AMM 4

Can the project avoid cutting down/removal of *all* (1) **documented**^[1] Indiana bat or NLEB roosts^[2] (that are still suitable for roosting), (2) trees **within** 0.25 miles of roosts, and (3) documented foraging habitat any time of year?

[1] The word documented means habitat where bats have actually been captured and/or tracked.

[2] Documented roosting or foraging habitat – for the purposes of this consultation, we are considering documented habitat as that where Indiana bats and/or NLEB have actually been captured and tracked using (1) radio telemetry to roosts; (2) radio telemetry biangulation/triangulation to estimate foraging areas; or (3) foraging areas with repeated use documented using acoustics. Documented roosting habitat is also considered as suitable summer habitat within 0.25 miles of documented roosts.)

Yes

47. Lighting AMM 1

Will *all* **temporary** lighting used during the removal of suitable habitat and/or the removal/trimming of trees within suitable habitat be directed away from suitable habitat during the active season?

Yes

Project Questionnaire

1. Have you made a No Effect determination for *all* other species indicated on the FWS IPaC generated species list?

N/A

2. Have you made a May Affect determination for any other species on the FWS IPaC generated species list? N/A

3. How many acres^[1] of trees are proposed for removal between 0-100 feet of the existing road/rail surface?

[1] If described as number of trees, multiply by 0.09 to convert to acreage and enter that number. 0.36

4. Please describe the proposed bridge work:

SR 159, Bridge Replacement over Wells Ditch (Tilley Ditch), DES 1700149

This project is located on SR 159, 2.49 miles north of the SR 67 junction with SR 159 Knox County, Indiana. The existing pre-stressed concrete box bridge (SN 159-42-06350 B; National Bridge Inventory [NBI] 028050) cross section consists of two 11-foot lanes bordered by 7-foot shoulders. The existing bridge is 54 feet in length, and 28 feet wide curb-to-curb. The current proposed project would replace the existing bridge over Wells Ditch. The project would require the acquisition of 0.7 acre of permanent right-of-way. Proposed right-of-way widths along SR 159 would be 50 feet maximum to the west and 55 feet maximum to the east from centerline. The project limits would be approximately 750 feet in length. The method of traffic maintenance would be a full road closure with an official state detour. Installation of temporary or permanent lighting is not anticipated. Land use in the vicinity of the project is agricultural and open pasture, with nearby residential structures. Wells Ditch (Tilley Ditch) flows beneath the bridge. Suitable summer habitat is located adjacent to the project alona Wells Ditch. The dominate species is silver maple. It is estimated that four trees will be removed during the inactive season. INDOT personnel form the Vincennes district indicated on September 17, 2019 that a review of the USFWS database did not indicate the presence of endangered bat species in or within 0.5 mile of the project area. A September 12, 2019 inspection by Kaskaskia Engineering Group, LLC did not indicate the presence of bats.

- 5. Please state the timing of all proposed bridge work: *Spring 2022*
- 6. Please enter the date of the bridge assessment: *September 12, 2019*

Avoidance And Minimization Measures (AMMs)

This determination key result includes the committment to implement the following Avoidance and Minimization Measures (AMMs):

GENERAL AMM 1

Ensure all operators, employees, and contractors working in areas of known or presumed bat habitat are aware of all FHWA/FRA/FTA (Transportation Agencies) environmental commitments, including all applicable AMMs.

LIGHTING AMM 1

Direct temporary lighting away from suitable habitat during the active season.

TREE REMOVAL AMM 1

Modify all phases/aspects of the project (e.g., temporary work areas, alignments) to avoid tree removal.

TREE REMOVAL AMM 2

Apply time of year restrictions for tree removal when bats are not likely to be present, or limit tree removal to 10 or fewer trees per project at any time of year within 100 feet of existing road/ rail surface and **outside of documented** roosting/foraging habitat or travel corridors; visual emergence survey must be conducted with <u>no bats observed</u>.

TREE REMOVAL AMM 3

Ensure tree removal is limited to that specified in project plans and ensure that contractors understand clearing limits and how they are marked in the field (e.g., install bright colored flagging/fencing prior to any tree clearing to ensure contractors stay within clearing limits).

TREE REMOVAL AMM 4

Do not remove **documented** Indiana bat or NLEB roosts that are still suitable for roosting, or trees within 0.25 miles of roosts, or **documented** foraging habitat any time of year.

Determination Key Description: FHWA, FRA, FTA Programmatic Consultation For Transportation Projects Affecting NLEB Or Indiana Bat

This key was last updated in IPaC on March 16, 2018. Keys are subject to periodic revision.

This decision key is intended for projects/activities funded or authorized by the Federal Highway Administration (FHWA), Federal Railroad Administration (FRA), and/or Federal Transit Administration (FTA), which require consultation with the U.S. Fish and Wildlife Service (Service) under Section 7 of the Endangered Species Act (ESA) for the endangered **Indiana bat** (*Myotis sodalis*) and the threatened **Northern long-eared bat** (NLEB) (*Myotis septentrionalis*).

This decision key should <u>only</u> be used to verify project applicability with the Service's <u>February</u> 5, 2018, FHWA, FRA, FTA Programmatic Biological Opinion for Transportation Projects. The programmatic biological opinion covers limited transportation activities that may affect either bat species, and addresses situations that are both likely and not likely to adversely affect either bat species. This decision key will assist in identifying the effect of a specific project/activity and applicability of the programmatic consultation. The programmatic biological opinion is <u>not</u> intended to cover all types of transportation actions. Activities outside the scope of the programmatic biological opinion, or that may affect ESA-listed species other than the Indiana bat or NLEB, or any designated critical habitat, may require additional ESA Section 7 consultation.

Appendix D of the AI approved March 30, 2020

Date: 1/17/2020 **Project Designation Number:** 1700149

Route Number: SR 159

Project Description: Bridge replacement over Wells Ditch, 2.49 miles north of SR 67

The purpose of the proposed project is to replace the existing bridge (Bridge No. 159-42-06350B; NBI No. 28050), which has deteriorated beyond the point of cost-effective rehabilitation efforts. Specifically, some of the box beams have minor cracks and spalling; in addition, the southeast timber wing wall is in poor condition. Cracking with efflorescence is present in the south abutment.

Approximately 0.70 acre of permanent right-of-way (ROW) will need to be required for the proposed project. Excavation, to a depth of approximately 15 feet, will be required at the ends of the structure for bridge replacement. A full road closure will be required during construction; an official state detour route will be identified.

Feature crossed (if applicable): Wells Ditch (also known as Tilley Ditch)

Township: Washington Township

City/County: Knox County

Information reviewed (please check all that apply):

General project location map	project location map 🔽 USGS map		Interim Report
Written description of project an	rea 🔽 General pr	roject area photos 🔽 S	oil survey data
Previously completed historic pr	roperty reports	Previously completed	archaeology reports

✓ Bridge Inspection Information

Other (please specify): Bridge Inspection Assessment System (BIAS); SHAARD, SHAARD GIS, Indiana Historic Buildings, Bridges, and Cemeteries (IHBBC) map; *Knox County Interim Report* (1995; Washington Township); 2010 INDOT-sponsored *Historic Bridge Inventory* (HBI); online street-view imagery; County GIS data; project information provided by Kaskaskia Engineering Group, LLC, dated 11/20/2019 and on file at INDOT CRO.

Moffatt, Charles David

2007 An Archaeological Records Check and Phase Ia Reconnaissance: For the Bridge Replacement (Des. No. 0015070) Over Wells Ditch on SR 159, Knox County, Indiana. INDOT, CRO. Prepared for the INDOT Vincennes District.

2008 Reconnaissance of Additional Right of Way for the Bridge Replacement (Des. No. 0015070) Over Wells Ditch on SR 159, Knox County, Indiana. INDOT, CRO. Prepared for the INDOT Vincennes District.

Results of the Records Review for Above-Ground Resources:

With regard to above-ground resources, an INDOT Cultural Resources historian who meets the Secretary of the Interior's Professional Qualification Standards as per 36 CFR Part 61 first performed a desktop review, checking the Indiana Register of Historic Sites and Structures (State Register) and National Register of Historic Places (National Register) lists for Knox County. No listed resources are present within 0.25 mile of the project area, a distance that would serve as an adequate area of potential effects (APE) given the scope of the project and the surrounding terrain.

The *Knox County Interim Report* (1995; Washington Township) of the Indiana Historic Sites and Structures Inventory (IHSSI) was also consulted. The National Register & IHSSI information is available in the Indiana State Historic Architectural and Archaeological Research Database (SHAARD) and the Indiana Historic Buildings, Bridges, and Cemeteries (IHBBC) map. The SHAARD information was checked against the Interim Report hard copy maps. No IHSSI sites are recorded within 0.25 mile of the project.

Land surrounding the project area is rural and is dominated by agricultural fields, wooded areas, and scattered residential housing; the typology is primarily flat. Two (2) late 20th/early 21st century properties are located within 0.25 mile of the project area, but neither will be 50 years old or older by time of the project letting in 2022. No other above-ground resources are present within 0.25 mile of the proposed project area.

The subject structure (Bridge No. 159-42-06350B; NBI No. 28050) Bridge No. 91-00095; NBI No. 91-00073) is a pre-stressed concrete box beam or girder structure built in 1925 and was reconstructed in 1980. Due to its post-1965 construction date, the bridge was not included in the 2010 INDOT-sponsored *Historic Bridge Inventory* (HBI). On November 12, 2012 the Advisory Council on Historic Preservation (ACHP) issued the *Program Comment for Streamlining Section 106 Review for Actions Affecting Post-1945 Concrete and Steel Bridges (Program Comment)*. The *Program Comment* relieves federal agencies from the Section 106 requirement to consider the effects of undertakings on most concrete and steel bridges built after 1945. On March 19, 2013, federal agencies were approved to use the *Program Comment*.

The *Program Comment* applies for Bridge No. 159-42-06350B; NBI No. 28050 because it has not been previously listed in or determined eligible for listing in the National Register of Historic Places and it is not located in or adjacent to a historic district (Section IV.A of the *Program Comment*). As an example of prestressed concrete box beam or girder bridges, this bridge is also not one of the types to which the *Program Comment* does not apply (arch bridges, truss bridges, bridges with moveable spans, suspension bridges, cable-stayed bridges, or covered bridges [Section IV.B]). Additionally, this bridge has not been identified as having exceptional significance for association with a person or event, being a very early or particularly important example of its type in the state or the nation, having distinctive engineering of architectural features that depart from standard designs, or displaying other elements that were engineered to respond to a unique environmental context (Section IV.C). The bridge also has not been identified as having some exceptional quality. Because the above criteria from the *Program Comment* have been met, no individual consideration under Section 106 is required for Bridge No. 159-42-06350B; NBI No. 28050.

Based on the available information, as summarized above, no above-ground concerns exist as long as the project scope does not change.

Archaeology Report Author/Date: Moffatt/March 15, 2007

Summary of Archaeology Investigation Results:

With regard to archaeological resources, an INDOT Cultural Resources archaeologist who meets the Secretary of the Interior's Professional Qualification Standards as per 36 CFR Part 61 examined the entire project area (Moffatt 2007) under Des No 0015070, though the project was not completed at that time. An

adjacent area to the west of the current project was also examined (Moffatt 2008) as an addendum under Des No 0015070. In total, 3.1 ha (7.7 ac) were examined through a combination of pedestrian survey and screened shovel test probes (see the attached figure). No cultural materials were located and no additional archaeological was recommended.

A records check found that no new archaeological sites or reconnaissance surveys have been conducted within or adjacent to the current project area. The methods used in the 2007 and 2008 archaeological reconnaissances meet current standards and the area examined is much larger than the current project. No new archaeological investigated for this project.

Does the project appear to fall under the Minor Projects PA? yes no no

If yes, please specify category and number (applicable conditions are highlighted):

B-12. Replacement, widening, or raising the elevation of the superstructure on existing bridges, and bridge replacement projects (when both the superstructure and substructure are removed), under the following conditions [BOTH Condition A, which pertains to Archaeological Resources, and Condition B, which pertains to Above-Ground Resources, must be satisfied]:

Condition A (Archaeological Resources)

One of the two conditions listed below must be met *(EITHER Condition i or Condition ii must be satisfied)*:

- i. Work occurs in previously disturbed soils; OR
- ii. Work occurs in undisturbed soils and an archaeological investigation conducted by the applicant and reviewed by INDOT Cultural Resources Office determines that no National Register-listed or potentially National Register-eligible archaeological resources are present within the project area. If the archaeological investigation locates National Register-listed or potentially National Register-eligible archaeological resources, then full Section 106 review will be required. Copies of any archaeological reports prepared for the project will be provided to the DHPA and any archaeological site form information will be entered directly into the SHAARD by the applicant. The archaeological reports will also be available for viewing (by Tribes only) on IN SCOPE.

Condition B (Above-Ground Resources)

The conditions listed below must be met (BOTH Condition i and Condition ii must be satisfied)

- i. Work does not occur adjacent to or within a National Register-listed or National Registereligible district or individual above-ground resource; AND
- ii. With regard to the subject bridge, at least one of the conditions listed below is satisfied (AT LEAST one of the conditions a, b or c, must be fulfilled):
 - a. The latest Historic Bridge Inventory identified the bridge as non-historic (see http://www.in.gov/indot/2531.htm);
 - b. The bridge was built after 1945, and is a common type as defined in Section V. of the *Program Comment Issued for Streamlining Section 106 Review for Actions Affecting Post-1945 Concrete and Steel Bridges* issued by the Advisory Council on Historic Preservation on November 2, 2012 for so long as that *Program Comment* remains in effect AND the considerations listed in Section IV of the *Program Comment* do not apply;
 - c. The bridge is part of the Interstate system and was determined not eligible for the National Register under the Section 106 Exemption Regarding Effects to the Interstate Highway System adopted by the Advisory Council on Historic Preservation on March 10, 2005, for so long as that Exemption remains in effect.

If no, please explain:

Additional comments: If any archaeological artifacts or human remains are uncovered during construction, demolition, or earthmoving activities, construction in the immediate area of the find will be

stopped and the INDOT Cultural Resources Office and the Division of Historic Preservation and Archaeology will be notified immediately.

INDOT Cultural Resources staff reviewer(s): Susan Branigin and David Moffatt

***Be sure to attach this form to the National Environmental Policy Act documentation for this project. Also, the NEPA documentation shall reference and include the description of the specific stipulation in the PA that qualifies the project as exempt from further Section 106 review.



Location of the current project boundary for Des No 1700149 and the area previously surveyed under Des No 0015070.

Appendix E of the AI approved March 30, 2020



INDIANA DEPARTMENT OF TRANSPORTATION

100 North Senate Avenue Room N642 Indianapolis, Indiana 46204 PHONE: (317) 232-5113 FAX: (317) 233-4929 Eric Holcomb, Governor Joe McGuinness, Commissioner

Date: December 20, 2019

- To: Site Assessment & Management Environmental Policy Office – Environmental Services Division Indiana Department of Transportation 100 N Senate Avenue, Room N642 Indianapolis, IN 46204
- From: Virginia Flynn Kaskaskia Engineering Group, LLC 323 Main Street, Suite E Evansville, IN 47708 VFlynn@kaskaskiaeng.com
- Re: RED FLAG INVESTIGATION DES # 1700149, State Project Bridge Replacement SR 159, 159-42-06350B Knox County, Indiana

PROJECT DESCRIPTION

Brief Description of Project: The proposed state project is located 2.49 miles north of SR 67 junction with SR 159, north of Bicknell, Indiana in the Indiana Department of Transportation (INDOT) Vincennes District. The location is in Knox County, Washington Township, Bicknell Quadrangle. The current proposed project would remove the existing 54-foot long prestressed concrete bridge over Wells Ditch and replace it with a precast reinforced concrete three-sided flat top structure (50-foot long by 8-foot rise) with wingwalls. Revetment riprap will be placed on both banks of Wells Ditch under the structure. Approach pavement and guardrail will be replaced.

Bridge and/or Culvert Project: Yes ⊠ No □ Structure # <u>159-42-06350B (NBI 028050)</u>

If this is a bridge project, is the bridge Historical? Yes \Box No \boxtimes Select \Box Non-Select \Box

(Note: If the project involves a historical bridge, please include the bridge information in the Recommendations Section of the report).

Proposed right of way: Temporary □ # Acres Permanent ⊠ # Acres 0.70, Not Applicable □

Type of excavation: Excavation will be required at the ends of the new structure for the bridge replacement, approximately 15 feet deep. Excavation will be required for installing riprap along the channel banks, approximately 5 feet deep.

Maintenance of traffic: A full road closure will be required, with an official state detour route.

Work in waterway: Yes \boxtimes No \square Below ordinary high water mark: Yes \boxtimes No \square

State Project: ⊠ LPA: □

Any other factors influencing recommendations: N/A

www.in.gov/dot/ An Equal Opportunity Employer

INFRASTRUCTURE TABLE AND SUMMARY

Infrastructure

Indicate the number of items of concern found within the 0.5 mile search radius. If there are no items, please indicate N/A:

Religious Facilities	N/A	Recreational Facilities	N/A
Airports ¹	N/A	Pipelines	N/A
Cemeteries	N/A	Railroads	N/A
Hospitals	N/A	Trails	N/A
Schools	N/A	Managed Lands	N/A

¹In order to complete the required airport review, a review of public airports within 3.8 miles (20,000 feet) is required.

Explanation: No infrastructure features were identified within the 0.5 mile radius.

WATER RESOURCES TABLE AND SUMMARY

Water Resources

Indicate the number of items of concern found within the 0.5 mile search radius. If there are no items, please indicate N/A:

NWI - Points	2	Canal Routes - Historic	N/A
Karst Springs	N/A NWI - Wetlands		8
Canal Structures - Historic	N/A	N/A Lakes	
NPS NRI Listed	N/A	Floodplain - DFIRM	N/A
NWI-Lines	3	Cave Entrance Density	N/A
IDEM 303d Listed Streams and Lakes (Impaired)	N/A	Sinkhole Areas	N/A
Rivers and Streams	4	Sinking-Stream Basins	N/A

Explanation:

NWI - **Points** - Two (2) NWI-Points are located within the 0.5 mile search radius. The nearest point is located approximately 0.48 mile southeast of the project area. No impact is expected.

NWI - Lines - Three (3) NWI-Line segments are located within the 0.5 mile search radius. One (1) segment, associated with Wells Ditch, is located within the project area. A Waters of the US Report will be prepared and coordination with INDOT ES Ecology and Waterway Permitting will occur.

Rivers and Streams - Four (4) river and stream segments are located within the 0.5 mile search radius. One (1) river and stream segment, Wells Ditch, runs through the project area. A Waters of the US Report will be prepared and coordination with INDOT Ecology and Waterway Permitting will occur.

NWI – **Wetlands** – Eight (8) NWI-Wetlands are located within the 0.5 mile search radius. The nearest NWI-Wetland is located approximately 0.06 mile south of the project area. No impact is expected.

Lakes – Two (2) lakes are located within the 0.5 mile search radius. The nearest lake is located approximately 0.41 mile northwest of the project area. No impact is expected.

URBANIZED AREA BOUNDARY SUMMARY

Explanation: The project area is not located within an Urbanized Area Boundary.

MINING AND MINERAL EXPLORATION TABLE AND SUMMARY

Mining/Mineral Exploration

Indicate the number of items of concern found within the 0.5 mile search radius. If there are no items, please indicate N/A:

Petroleum Wells	1	Mineral Resources	N/A
Mines - Surface	2	Mines - Underground	1

Explanation:

Petroleum Wells – One (1) petroleum well is located within the 0.5 mile search radius. The petroleum well is located approximately 0.35 mile southwest of the project area. No impact is expected.

Mines – **Surface** – Two (2) surface mine areas are located within the 0.5 mile search radius. The nearest area is located approximately 0.13 mile southeast of the project area. No impact is expected.

Mines – **Underground** – One (1) underground mine area is located within the 0.5 mile search radius. The underground mine area is located approximately 0.28 mile northeast of the project area. No impact is expected.

HAZARDOUS MATERIAL CONCERNS TABLE AND SUMMARY

Hazardous Material Concerns

Indicate the number of items of concern found within the 0.5 mile search radius. If there are no items, please indicate N/A:

Superfund	N/A	Manufactured Gas Plant Sites	N/A
RCRA Generator/ TSD	N/A	Open Dump Waste Sites	N/A
RCRA Corrective Action Sites	N/A	Restricted Waste Sites	N/A
State Cleanup Sites	N/A	Waste Transfer Stations	N/A
Septage Waste Sites	N/A	Tire Waste Sites	N/A
Underground Storage Tank (UST) Sites	N/A	Confined Feeding Operations (CFO)	N/A
Voluntary Remediation Program	N/A	Brownfields	N/A
Construction Demolition Waste	N/A	Institutional Controls	N/A
Solid Waste Landfill	N/A	NPDES Facilities	1
Infectious/Medical Waste Sites	N/A	NPDES Pipe Locations	2
Leaking Underground Storage (LUST) Sites	N/A	Notice of Contamination Sites	N/A

Explanation:

NPDES Facilities – One (1) NPDES Facility is located within the 0.5 mile search radius. The NPDES Facility, Freelandville Water Association (12135 East Water Works Road), is located approximately 0.12 mile south of the project area. No impact is expected.

NPDES Pipe Locations – Two (2) NPDES Pipe Locations are located within the 0.5 mile radius. The nearest NPDES pipe location, associated with Freelandville Water Association, is approximately 0.13 mile south of the project area. No impact is expected.

ECOLOGICAL INFORMATION SUMMARY

The Knox County listing of the Indiana Natural Heritage Data Center information on endangered, threatened, or rare (ETR) species and high quality natural communities is attached with ETR species highlighted. A preliminary review of the Indiana Natural Heritage Database by INDOT Environmental Services did not indicate the presence of endangered species. Coordination with USFWS and IDNR will occur.

A review of the USFWS database did not indicate the presence of endangered bat species in or within 0.5 mile of the project area. The project is located in a rural area, surrounded by agricultural, open pastures, and sparse structures (residential). The June 20, 2019 inspection report for Bridge # 159-42-06350 B states that no evidence of bats was seen or heard at the bridge. The range-wide programmatic consultation for the Indiana Bat and Northern Long-eared Bat will be completed according to "Using the USFWS IPaC System for Listed Bat Consultation for INDOT Projects".

Rusty Patched Bumble Bee:

An inquiry using the USFWS Information for Planning and Consultation (IPaC) website did not indicate the presence of the federally endangered species, the Rusty Patched Bumble Bee, in or within 0.5 mile of the project area. No impact is expected.

RECOMMENDATIONS SECTION

Include recommendations from each section. If there are no recommendations, please indicate N/A:

INFRASTRUCTURE: N/A

WATER RESOURCES: The following water resources require the completion and submittal of a Waters of the US Report to INDOT Ecology and Waterway Permitting:

- One (1) NWI line segment is located within the project area.
- One (1) river and/or stream segment, Wells Ditch, flows through the project area.

URBANIZED AREA BOUNDARY: N/A

MINING/MINERAL EXPLORATION: N/A

HAZARDOUS MATERIAL CONCERNS: N/A

ECOLOGICAL INFORMATION: Coordination with USFWS and IDNR will occur. The range-wide programmatic consultation for the Indiana Bat and Northern Long-eared Bat will need to be completed according to "Using the USFWS's IPaC System for Listed Bat Consultation for INDOT Projects".

Nicole Fohey-Breting
Date: 2019.12.20
12:52:11 -05'00'
(Signature)

INDOT Environmental Services concurrence:

Prepared by:

Vuiginia Flynn

Virginia Flynn Senior Environmental Scientist Kaskaskia Engineering Group, LLC

Graphics:

A map for each report section with a 0.5 mile search radius buffer around all project area(s) showing all items identified as possible items of concern is attached. If there is not a section map included, please change the YES to N/A:

SITE LOCATION: YES

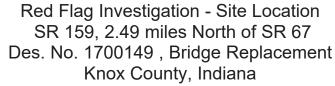
INFRASTRUCTURE: N/A

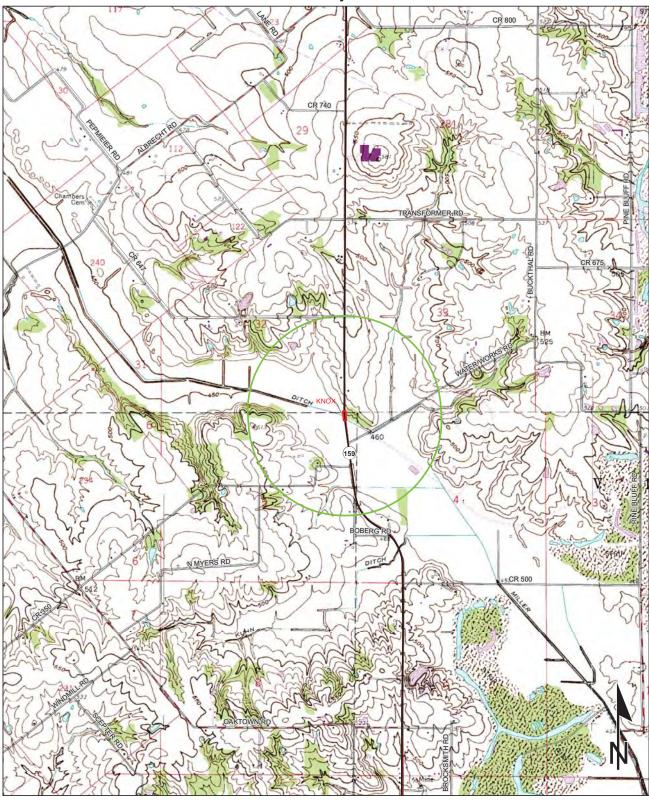
WATER RESOURCES: YES

URBANIZED AREA BOUNDARY: N/A

MINING/MINERAL EXPLORATION: YES

HAZARDOUS MATERIAL CONCERNS: YES

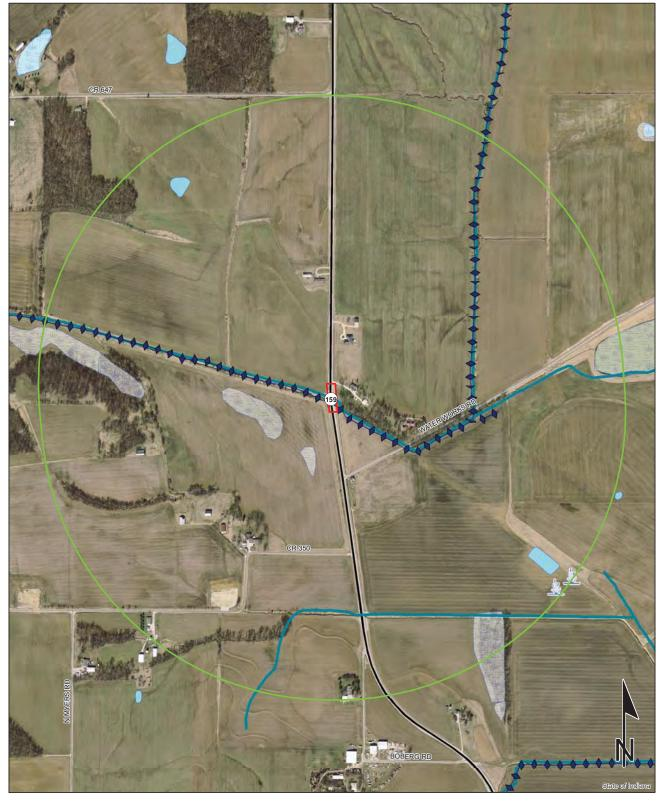




0.4 0.4 0.2 0 Sources: Non Orthophotography Data - Obtained from the State of Indiana Geographical Information Office Library Orthophotography - Obtained from Indiana Map Framework Data Miles (www.indianamap.org) Map Projection: UTM Zone 16 N Map Datum: NAD83

This map is intended to serve as an aid in graphic representation only. This information is not warranted for accuracy or other purposes.

BICKNELL QUADRANGLE INDIANA 7.5 MINUTE SERIES (TOPOGRAPHIC) Appendix A, Page 144 of 176 Red Flag Investigation - Water Resources SR 159, 2.49 miles North of SR 67 Des. No. 1700149, Bridge Replacement Knox County, Indiana



0.1 0.05 0

0.1 Miles

Sources:

Sources: <u>Non Orthophotography</u> <u>Data</u> - Obtained from the State of Indiana Geographical Information Office Library <u>Orthophotography</u> - Obtained from Indiana Map Framework Data (www.indianamap.org) <u>Map Projection</u>: UTM Zone 16 N <u>Map Datum</u>: NAD83

This map is intended to serve as an aid in graphic representation only. This information is not warranted for accuracy or other purposes.



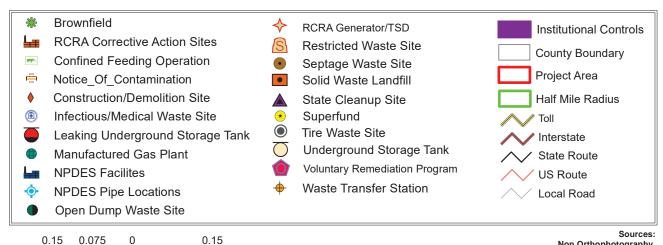
Red Flag Investigation - Mining and Mineral Exploration SR 159, 2.49 miles North of SR 67 Des. No. 1700149 , Bridge Replacement Knox County, Indiana





Red Flag Investigation - Hazardous Material Concerns SR 159, 2.49 miles North of SR 67 Des. No. 1700149 , Bridge Replacement Knox County, Indiana





This map is intended to serve as an aid in graphic representation only. This information is not warranted for accuracy or other purposes.

Miles

Non Orthophotography <u>Data</u> - Obtained from the State of Indiana Geographical <u>Appendix An Baga</u>145free Lifeary <u>Orthophotography</u> - Obtained from Indiana Map Framework Data (www.indianamap.org) <u>Map Projection</u>; UTM Zone 16 N <u>Map Datum</u>; NAD83

Page 1 of 3 05/09/2019

Indiana County Endangered, Threatened and Rare Species List

County: Knox

Species Name	Common Name	FED	STATE	GRANK	SRANK
Mollusk: Bivalvia (Mussels)					
Arcidens confragosus	Rock Pocketbook	_	_	G4	S2
Cyprogenia stegaria	Eastern Fanshell Pearlymussel	LE	SE	G1Q	<mark>S1</mark>
Epioblasma flexuosa	Leafshell		SX	GX	SX
Epioblasma propinqua	Tennessee Riffleshell	_	SX	GX	SX
Epioblasma rangiana	Northern Riffleshell	LE	SE	G2	<u>S1</u>
Epioblasma torulosa	Tubercled Blossom	LE	SX	GX	SX
Epioblasma triquetra	Snuffbox	LE	SE	G3	<mark>S1</mark>
Fusconaia subrotunda	Longsolid	С	SX	G3	SX
Hemistena lata	Cracking Pearlymussel	LE	SX	G1	SX
_ampsilis abrupta	Pink Mucket	LE	SX	G2	SX
_ampsilis ovata	Pocketbook	_	_	G5	S2
Obovaria retusa	Ring Pink	LE	SX	G1	SX
Obovaria subrotunda	Round Hickorynut	С	SE	G4	S1
Plethobasus cicatricosus	White Wartyback	LE	SX	G1	SX
Plethobasus cyphyus	Sheepnose	LE	SE	G3	<u>S1</u>
Pleurobema clava	Clubshell	LE	SE	G1G2	<mark>S1</mark>
Pleurobema cordatum	Ohio Pigtoe	_	SSC	G4	S2
Pleurobema plenum	Rough Pigtoe	LE	SE	G1	<mark>S1</mark>
Pleurobema rubrum	Pyramid Pigtoe	_	SX	G2G3	SX
Potamilus capax	Fat Pocketbook	LE	SE	G2	<mark>S1</mark>
Ptychobranchus fasciolaris	Kidneyshell	_	SSC	G4G5	S2
Quadrula cylindrica cylindrica	Rabbitsfoot	LT	SE	G3G4T3	S1
Insect: Coleoptera (Beetles)			av	G2G3	SX
Nicrophorus americanus	American Burying Beetle	LE	SX	0203	<u>SA</u>
Insect: Ephemeroptera (Mayflies) <mark>Homoeoneuria ammophila</mark>	Sand-loving Brush-legged Mayfly		ST	G4	<mark></mark>
Pseudiron centralis	White Crabwalker Mayfly		SE	G5	S1
Siphloplecton interlineatum			ST	G5	S2
	Flapless Cleft-footed Minnow Mayfly		51	05	52
Insect: Odonata (Dragonflies & Damselflies)					
Enallagma divagans	Turquoise Bluet		SR	G5	<mark>.83</mark>
Fish					
Ammocrypta clara	Western Sand Darter		SSC	G3	S2
Crystallaria asprella	Crystal Darter			G3	SX
Elassoma zonatum	Banded Pygmy Sunfish		SSC	G5	S1
Etheostoma squamiceps	Spottail Darter			G4G5	S2S3
Percina evides	Gilt Darter		SE	G4	<mark>S1</mark>
Percina uranidea	Stargazing Darter			G3	SX
Amphibian					

Indiana Natural Heritage Data Center	Fed:	LE = Endangered; LT = Threatened; C = candidate; PDL = proposed for delisting
Division of Nature Preserves	State:	SE = state endangered; ST = state threatened; SR = state rare; SSC = state species of special concern;
Indiana Department of Natural Resources		SX = state extirpated; SG = state significant; WL = watch list
This data is not the result of comprehensive county	GRANK:	Global Heritage Rank: G1 = critically imperiled globally; G2 = imperiled globally; G3 = rare or uncommon
surveys.		globally; G4 = widespread and abundant globally but with long term concerns; G5 = widespread and abundant
		globally; G? = unranked; GX = extinct; Q = uncertain rank; T = taxonomic subunit rank
	SRANK:	State Heritage Rank: S1 = critically imperiled in state; S2 = imperiled in state; S3 = rare or uncommon in state;
		G4 = widespread and abundant in state but with long term concern; SG = state significant; SH = historical in
		state; SX = state extirpated; B = breeding status; S? = unranked; SNR = unranked; SNA = nonbreeding status
		unranked Appendix A, Page 148 of 176

Page 2 of 3 05/09/2019

Indiana County Endangered, Threatened and Rare Species List

County: Knox

sis	Eastern Hellbender	C	SE	G3G4T3T4	<mark>S1</mark>
	Western Mud Snake		SSC	G5T5	SH
			_		<mark></mark>
		C			SH
					S2
					S2
	Eastern River Cooter		SE	G5T5	S1
				~	
			_		SXB
					<mark></mark>
	Bald Eagle			_	S2
	Loggerhead Shrike				S3B
	Barn Owl		SE	G5	<mark>. S2</mark>
	Little Brown Bat	С	SE	G3	<mark></mark>
					S2S3
					S1
					S1
					S2S3
					S1
	American Badger		SSC	G5	S2
				_	_
	Western Rockjasmine		ST		<u>82</u>
	Carolina Mosquito-fern		SR		<mark>83</mark>
	Roundleaf Water-hyssop		ST	=	<mark></mark>
	Clustered Poppy-mallow		SE	G3	<mark>S1</mark>
	Large Sedge		SE	G4	<mark>S1</mark>
	Heavy Sedge		SE	G5	<mark>S1</mark>
	Sand Hickory		SE	G5	<mark>S1</mark>
	Northern Catalpa		SR	G4?	<mark>83</mark>
	Rose Turtlehead		WL	G4T3	S3
	Pitcher Leather-flower		SR	G4G5	<mark>83</mark>
	Green Flatsedge		SR	G5	<mark>.</mark> 82
	Creeping Bur-head		SE	G5	<mark>S1</mark>
	Downy Gentian		SE	G4G5	<mark>S1</mark>
	Water-locust		SE	G5	<mark>S1</mark>
	Hairy Golden-aster		ST	G5TNR	<mark>83</mark>
	Hairy-fruited Hibiscus		SE	G5T4	<mark>S1</mark>
	Creeping St. John's-wort		SE	G3	<mark>S1</mark>
Fed:				-	
State:			= state specie	es of special concern	,
GRANK:			periled global	ly; G3 = rare or unco	ommon
					abundant
SRANK:					on in state;
	-	-		-	
	State: GRANK:	Western Mud Snake Eastern Mud Turtle Alligator Snapping Turtle Copperbelly Water Snake Smooth Green Snake Eastern River Cooter Bachman's Sparrow Short-eared Owl Bald Eagle Loggerhead Shrike Barn Owl Little Brown Bat Northern Long Eared Bat Indiana Bat Evening Bat Tricolored Bat Swamp Rabbit American Badger Western Rockjasmine Carolina Mosquito-fern Roundleaf Water-hyssop Clustered Poppy-mallow Large Sedge Heavy Sedge Sand Hickory Northern Catalpa Rose Turtlehead Pitcher Leather-flower Green Flatsedge Creeping Bur-head Downy Gentian Water-locust Hairy Golden-aster Hairy-fruited Hibiscus Creeping St. John's-wort Fed: LE = Endangered; LT = Threatened; C = canc State Heritage Rank: G1 = critically imperiled GeANK: Globall	Western Mud Snake Eastern Mud Turtle Alligator Snapping Turtle C Copperbelly Water Snake PS:LT Smooth Green Snake Eastern River Cooler Bachman's Sparrow Short-eared Owl Bald Eagle Loggerhead Shrike Barn Owl Eastern River Cooler Little Brown Bat C Northern Long Eared Bat LT Indiana Bat LE Evening Bat Tricolored Bat Swamp Rabbit American Badger Western Rockjasmine Carolina Mosquito-fern Roundleaf Water-hyssop Clustered Poppy-mallow Large Sedge Heavy Sedge Sand Hickory Northern Catalpa Rose Turtlehead Pitcher Leather-flower Green Flatscedge Creeping Bur-head Downy Gentian Water-locust Hairy Golden-aster Hairy Golden-aster Hairy Golden-aster Hairy endered; C = candidate; PDL = propes State: SE = state endangered; LT = Threataet chreatened; St = state errar, SSC SX = state extripated; G = state significant; W1 = watch hist GRANK: Golden-aster Hairy endespread and and and and and and bandy di golde)	Western Mud SnakeSSCEastern Mud TurtleCSEAlligator Snapping TurtleCSEAlligator Snapping TurtleCSECopperbelly Water SnakePSLTSESmooth Green SnakeSEEastern River CooterSEBachman's SparrowSSCShort-eared OwlSEBald EagleSSCLoggerhead ShrikeSEBarn OwlSEItitle Brown BatCSEItitle Brown BatLEEvening BatLEEvening BatSETricolored BatSESwamp RabbitSEAmerican BadgerSEWestern RockjasmineSTCarolina Mosquito-fernSRRoundleaf Water-hyssopSTClustered Poppy-mallowSEHavy SedgeSESand HickorySENorthern CatalpaSEMorthern CatalpaSESuge Subge Currel HatsedgeSESand HickorySEMorthern CatalpaSEMorthern CatalpaSESand HickorySESand HickorySEMater-locustSEMater-locustSEMater-locustSESand HickorySESand HickorySESand HickorySESate Hertage Rank, SI = state trace, SS = state stateSe + state endingered; SF = state threatened; SF = state race, SS = state stateSe + state endingered; SF = state threatened; SF = state race,	Western Mud SnakeSSCGSTSEastern Mud TurtleCSEGSTSCopperbelly Water SnakePSLTSEGSTSmooth Green SnakePSLTSEGSTEastern River CooterSEGSTBachman's SparrowSEGSBath EagleSSCGSLoggerhead SnikleSEGGBad EagleSSCGSLoggerhead SnikleSEGGBarn OwlSEGSItitle Brown BatCSECittle Brown BatSEGSTricciored BatLTSECittle Brown BatSEGSFricciored BatSEGSTricciored BatSEGSSwamp RabbitSEGSCarolina Mosquito-fernSEGSReser Norther Long Eared BatSEGSCarolina Mosquito-fernSEGSCarolina Mosquito-fernSEGSCarolina Mosquito-fernSEGSRoundleaf Water-hysopSEGSClustered Poppy-mallowSEGSCarolina Mosquito-fernSEGSRose TurtleheadWIG413Pitcher Leather-flowerSEGSCreening Bar-headSEGSSortheren CatalpaSEGSCortering Bar-headSEGSCortering Bar-headSEGSCortering Bar-headSEGSCortering Bar-headSEGSCortering Bar-head

Appendix A, Page 149 of 176

Indiana County Endangered, Threatened and Rare Species List

County: Knox

Species Name	Common Name	FED	STATE	GRANK	SRANK
Iresine rhizomatosa	Eastern Bloodleaf		ST	G5	<mark>S3</mark>
Isoetes melanopoda	Blackfoot Quillwort		ST	G5	S2
Monarda bradburiana	Eastern Bee-balm		SE	G5	<mark>S1</mark>
Orobanche riparia	Bottomland Broomrape		SE	<mark>G4?</mark>	<mark>S1</mark>
Passiflora incarnata	Purple Passion-flower		WL	G5	S3
Penstemon tubaeflorus	Tube Penstemon		SE	G5	<mark>S1</mark>
Phacelia ranunculacea	Blue Scorpion-weed		SE	G4	<mark>S1</mark>
Plantago cordata	Heart-leaved Plantain		SE	G4	<mark>S1</mark>
Prenanthes aspera	Rough Rattlesnake-root		SR	<mark>G4?</mark>	<mark>S3</mark>
Psoralidium tenuiflorum	Few-flowered Scurf-pea		SX	G5	SX
Pteridium aquilinum var. pseudocaudatum	Bracken Fern		SX	G5T5	SX
Rorippa aquatica	Lake Cress		SE	G4?	<mark>S1</mark>
Rudbeckia fulgida var. fulgida	Orange Coneflower		WL	G5T4?	S3
Silene regia	Royal Catchfly		SE	G3	<mark>S1</mark>
Strophostyles leiosperma	Slick-seed Wild-bean		WL	G5	S3
Taxodium distichum var. distichum	Bald Cypress		ST	G5	<mark></mark>
Trichostema dichotomum	Forked Bluecurl		WL	G5	S3
Vitis palmata	Catbird Grape		SR	G4	<mark>S3</mark>
High Quality Natural Community					
Barrens - sand	Sand Barrens		SG	G3	S2
Forest - floodplain wet-mesic	Wet-mesic Floodplain Forest		SG	G3?	S3
Forest - upland mesic Southwestern Lowlands	Southwestern Lowlands Mesic Upland Forest		SG	GNR	S1
Lake - pond	Pond		SG	GNR	SNR
Wetland - swamp forest	Forested Swamp		SG	G2?	S2
Other Significant Feature Geomorphic - Nonglacial Erosional Feature - Water Fall and Cascade	Water Fall and Cascade			GNR	SNR

Indiana Natural Heritage Data Center	Fed:	LE = Endangered; LT = Threatened; C = candidate; PDL = proposed for delisting
Division of Nature Preserves	State:	SE = state endangered; ST = state threatened; SR = state rare; SSC = state species of special concern;
Indiana Department of Natural Resources		SX = state extirpated; SG = state significant; WL = watch list
This data is not the result of comprehensive county	GRANK:	Global Heritage Rank: G1 = critically imperiled globally; G2 = imperiled globally; G3 = rare or uncommon
surveys.		globally; G4 = widespread and abundant globally but with long term concerns; G5 = widespread and abundant
		globally; G? = unranked; GX = extinct; Q = uncertain rank; T = taxonomic subunit rank
	SRANK:	State Heritage Rank: S1 = critically imperiled in state; S2 = imperiled in state; S3 = rare or uncommon in state;
		G4 = widespread and abundant in state but with long term concern; SG = state significant; SH = historical in
		state; SX = state extirpated; B = breeding status; S? = unranked; SNR = unranked; SNA = nonbreeding status
		unranked Appendix A, Page 150 of 176

Appendix F of the AI approved March 30, 2020

From:	Cooper, Nicholas
To:	<u>Virginia Flynn</u>
Cc:	<u>Arnold, Troy</u>
Subject:	RE: Des. 1700149 - Revised Waters Report based on IDNR floodplain layers
Date:	Friday, February 21, 2020 10:56
Attachments:	1700149 Revised Waters Report Approved 2.21.20.pdf

Virginia,

This is approved and I have attached the signed version. Thanks!

Nick Cooper

Ecology and Waterway Permitting Specialist Indiana Department of Transportation Ph. (317) 233-3698

From: Virginia Flynn [mailto:VFlynn@kaskaskiaeng.com]
Sent: Wednesday, February 19, 2020 4:12 PM
To: Cooper, Nicholas <NCooper5@indot.IN.gov>
Subject: Des. 1700149 - Revised Waters Report based on IDNR floodplain layers

**** This is an EXTERNAL email. Exercise caution. DO NOT open attachments or click links from unknown senders or unexpected email. ****

Nick,

Based on your response below, I am resubmitting a revised Waters Report for Des. 1700149 (SR 159 over Wells Ditch). I revised the discussion of floodplains based on the IDNR Best Available Data rather than the FEMA effective layer and updated the Figure 6 in the report accordingly. This will make it less confusing for our discussion of impacts in the CE and the discussion of the IDNR early coordination response and permits required.

Please review and let me know if you have any questions.

Thank you!

Virginia Flynn Senior Environmental Scientist, PWS Certified: WBE/DBE/WOSB/EDWOSB 618.233.5877 office VFlynn@kaskaskiaeng.com

From: Cooper, Nicholas [mailto:NCooper5@indot.IN.gov]
Sent: Friday, February 07, 2020 7:37 AM
To: Virginia Flynn <<u>VFlynn@kaskaskiaeng.com</u>>
Cc: Bowman, Sandra A <<u>SBowman@indot.IN.gov</u>>
Subject: RE: Des. 1700149 - Waters Report uploaded via ERMS for INDOT EWPO review

See Appendix B for Photo Log

WATERS OF THE U.S. DETERMINATION REPORT

SR 159 over Wells Ditch (Tilley Ditch) Bridge Replacement Knox County, Indiana

INDOT Des. No. 1700149

Authored By: Krista Bollmann And Virginia Flynn, PWS Kaskaskia Engineering Group, LLC 208 East Main Street, Suite 100 Belleville, Illinois 62220 618-233-5877

Prepared for: HNTB Corporation 111 Monument Circle, Suite 1200 Indianapolis, Indiana 46204

Original Report: October 30, 2019 Revised: December 4, 2019 2nd Revision: February 19, 2020



Alask log

INDOT Approved: 2/21/2020

WATERS OF THE U.S. DETERMINATION REPORT

SR 159, Bridge Replacement Knox County, Indiana Des. No. 1700149

This report has been revised to discuss floodplain information based on the IDNR best available floodplain data layer, which is used to determine permitting requirements. The previous version of this report used the FEMA effective floodplain layer.

1.0 **PROJECT INFORMATION**

Date of Waters Field Investigation:

September 12, 2019

Project Location:

Bicknell, Indiana Quadrangle Section 5, Township 4 N, Range 8 W 38.815 N, -87.31581 W Washington Township Knox County, Indiana

Project Description:

The proposed state project is located 2.49 miles north of the SR 67 junction with SR 159, north of Bicknell, Indiana in the Indiana Department of Transportation (INDOT) Vincennes District. The current proposed project includes replacing the existing single-span bridge (Structure No. 159-42-06350B; NBI No. 028050). Alternatives are still being analyzed for the type of bridge replacement.

2.0 OFFICE EVALUATION

Methodology:

A desktop review of the project area was conducted to identify areas likely to contain potential wetlands and Waters of the U.S. (streams, wetlands, ponds, etc.). This included a review of historic and recent aerial photography, National Wetland Inventory (NWI) mapping, United States Geological Survey (USGS) topographic maps (7.5'), and National Hydrography Dataset (NHD) mapping, which is a GIS-based database that interconnects and uniquely identifies the stream segments or reaches that make up the nation's surface water drainage system. The United States Department of Agriculture Natural Resources Conservation Service (USDA-NRCS) Web Soil Survey was used to review the mapped soil units in the project area. The Indiana Department of Natural Resources (IDNR) best available floodplain data was used to review the mapped floodplains adjacent to and within the project area.

Results:

NWI Mapping

The NWI map was reviewed for the presence of potential wetlands in, or adjacent to, the investigated area (Figure 2). The nearest wetland, classified as riverine (R2UBHx), is located within the investigated area associated with Wells Ditch. Two other wetlands (PEM1A), are located approximately 0.03 and 0.09 mile southwest of the investigated area.

USGS Mapping

The USGS Bicknell, Indiana 7.5 minute topographic quadrangle map indicates that Wells Ditch (referred to as Tilley Ditch on the USGS map) is a perennial blue-line stream within the investigated area (Figures 3a and 3b).

Mapped Soil Units

According to the Web Soil Survey geographic database for Knox County, Indiana (USDA- NRCS 2019), the investigated area contains three map units (Figure 4, Table 1). Wakeland silt loam is considered 5% hydric, while Hosmer silt loams are considered non-hydric.

Soil Unit Symbol	Soil Unit Name	Hydric Rating
Wa	Wakeland silt loam, 0 to 2 percent slopes, frequently flooded	Hydric (5%)
HoB2	Hosmer silt loam, 2 to 5 percent slopes, eroded	Not Hydric (0%)
HoC3	Hosmer silt loam, 5 to 10 percent slopes, severely eroded	Not Hydric (0%)

Table 1 - Soil Units within the Investigated Area

<u>Hydrology</u>

Wells Ditch has an upstream drainage area of 2 square miles (USGS StreamStats). It is within USGS 12-Digit Hydrological Unit Code 051201111802. Wells Ditch drains into Maria Creek approximately 3.3 miles northwest of the investigated area.

According to the USGS NHD map (Figure 5), two flowlines are located in the investigated area. One flows northwest under SR 159, representing Wells Ditch. The other flows north into Wells Ditch, within the southeastern quadrant of the investigated area.

According to the IDNR best available floodplain data layer, DFIRM ID#18083C, there is a floodplain located in the investigated area (Figure 6).

This project does not lie within the karst region of Indiana. A review of IndianaMAP data (<u>https://www.indianamap.org/</u>) did not indicate karst features within 0.5 mile of the investigated area.

3.0 FIELD RECONNAISSANCE

Methodology:

A field visit was conducted by Molly Barletta and Krista Bollmann on September 12, 2019 to survey and document water resources within the project area. The investigated area was approximately 100 feet wide by 260 feet long.

Streams were assessed for jurisdictional disposition Ordinary High Water Mark (OHWM) and relative quality. The OHWM measurements were taken by hand at the widest non-scour hole location, outside of the influence of the structure.

The investigated area was surveyed for the presence of vegetation, soil, or hydrological indicators that would signify a potential for wetlands to be present according to the *Regional Supplement to the Corps of Engineers Wetland Delineation Manual: Midwest Region* (Version 2.0).

All roadside ditches within the investigated area were also evaluated for consideration as jurisdictional or non-jurisdictional aquatic resources.

During a June 2019 INDOT bridge inspection, birds and/or nests were visible. The structure was investigated for the presence of migratory bird nests and evidence of bats during the September 2019 visit and bird nests were noted.

Water resources are summarized in Table 2. A water resource map showing all identified features within the investigated areas are located in Figure 7. Photographs and a photo direction map are included after the figures.

Results:

One likely jurisdictional stream and four roadside ditches were identified within the investigated area. No wetlands were found.

Wells Ditch

Wells Ditch would likely be classified as a perennial stream because it appears to have base flow. It is represented by a solid blue-line on the USGS topographic maps. It flows southeast to northwest under the bridge that carries SR 159. The stream is surrounded by agricultural fields and maintained turf. The dominant substrate in the stream was silt. Riffles and pools were present. An OHWM was observed that was approximately 15 feet wide and 18 inches deep. It was defined by a clear, natural line impressed on bank, vegetation matted down, bent, or absent, shelving, and scour. It had an average of 5 percent cover from instream vegetation. Some instream wetland vegetation was present. The dominant vegetation within the stream consisted of *Phalaris arundinacea* (reed canary grass) (FACW). The dominant vegetation along the banks consisted of *Helianthus hirsutus* (hairy sunflower) (UPL), *Commelina communis* (Asiatic dayflower) (FACU), *Persicaria pensylvanica* (pinkweed) (FACW), *Persicaria punctata* (dotted smartweed) (OBL), *Xanthium strumarium* (rough cocklebur) (FAC), and reed canary grass.

Due to instream structure, this stream is of average quality. Wells Ditch has a defined bed and bank, an OHWM, and drains into Maria Creek, and then into the Wabash River, a traditionally navigable waterway. Wells Ditch is likely a Waters of the U.S. (WOUS).

Wetlands:

No indicators of hydric soil, wetland vegetation, or hydrological indicators were found within the rest of the investigated area that would signify the presence of wetlands. Dominant plant species within the investigated area consisted of *Ambrosia trifida* (giant ragweed) (FAC), *Sorghum halepense* (Johnson grass) (FACU), reed canary grass (FACW), *Setaria viridis* (green foxtail) (UPL), *Elymus virginicus* (Virginia wild rye) (FACW), hairy sunflower (UPL), *Asclepias syriaca* (common milkweed) (FACU), and *Echinochloa crus-gallii* (barnyard grass) (FACW). No wetlands were identified within the investigated area.

Roadside Ditches:

There are four roadside ditches (RSD) within the investigated area. RSD 1 and RSD 4 are on the north side of Wells Ditch and drain into Wells Ditch. RSD 2 and RSD 3 are on the south side of Wells Ditch and drain into Wells Ditch. RSD 1 is a lined ditch, with part riprap and part concrete. It drains into an underground culvert via surface drains on the north side of a private drive and then outlets from a culvert on the south side of the drive. RSD 2 contained thick vegetation. RSD 3 contained partially mowed grass with thicker taller vegetation near the outfall into Wells Ditch. RSD 4 is concrete-lined on the north side of the investigated area. It drains into a culvert which outlets

on the south side of an agricultural drive and into Wells Ditch. This portion is overgrown with vegetation. Dominant plant species observed in the ditches consisted of the species listed above. Vegetation did not appear to be matted down or disturbed by flowing water. No defined OHWM was observed. No indicators of hydric soil, dominance of wetland vegetation, or hydrological indicators were found that would signify the presence of wetlands. It is likely these ditches hold water intermittently, but they would not be classified as a wetland or Waters of the U.S.

4.0 CONCLUSIONS

Field observations revealed the presence of one likely jurisdictional stream that has the potential to be impacted by the proposed project (Wells Ditch). Every effort should be taken to avoid and minimize impacts to wetlands and waterways. If impacts are necessary, then mitigation may be required. The INDOT Environmental Services Division should be contacted immediately if impacts will occur. The final determination of jurisdictional waters is ultimately made by the USACE. This report is our best judgment based on the guidelines set forth by the USACE.

5.0 ACKNOWLEDGEMENT

This waters determination report has been prepared based on the best available information, interpreted in the light of the investigator's training, experience, and professional judgement in conformance with the 1987 *Corps of Engineers Wetlands Delineation Manual*, the appropriate regional supplement, the USACE *Jurisdictional Determination Form Instructional Guidebook*, and other appropriate agency guidelines.

Respectfully,

Kaskaskia Engineering Group, LLC

Environmental Scientist II Kaskaskia Engineering Group, LLC

Table 2 - Stream Summary Table SR 159 over Wells Ditch, Bridge Replacement Knox County, Indiana - INDOT Des. No. 1700149

Coordinates (Decimal Degrees)							-	Estimated Amount of					
ID	Latitude	Longitude		Blue- Stre Line Typ	Stream Type	Riffle s/ Pools (Y/N)	Substrate	OHWM Width (ft.)	OHWM Depth (in.)	Stream Relative Quality	Aquatic Resources within Investigated Area (acres / linear feet)	Photograph Numbers	Likely Water of the U.S.?
Wells Ditch	38.81489	-87.315642	Yes	Perennial	Yes	Silt	15	18	Average	0.057 ac. / 166 lf	1-9	Yes	

6.0 **REFERENCES**

Cowardin, L. M., V. Carter, F. C. Golet, and E. T. LaRoe. 1979. *Classification of Wetlands and Deepwater Habitats of the United States.* U.S. Fish and Wildlife Service. FWS/OBS-79/31. Washington, DC.

Environmental Laboratory. 1987. U.S. Army Corps of Engineers Wetlands Delineation Manual. U.S. Army Engineer Waterways Experiment Station, Vicksburg, Miss. Technical Report Y-87-1. 207 p.

ESRI. 2014. ArcGIS, version 10.2.2. Environmental Systems Research Institute, Redlands, CA, USA.

IndianaMAP. 2016. Indiana Geological Survey. Available online at http://www.indianamap.org/index.php [Accessed September 2019].

Indiana Department of Natural Resources. 2020. Indiana Best Available Floodplain Mapping Data. Available online at https://www.in.gov/dnr/water/9846.htm [Accessed February 2020].

Natural Resources Conservation Service, United States Department of Agriculture. Web Soil Survey. Available online at http://websoilsurvey.sc.egov.usda.gov/App/HomePage.htm [Accessed September 2019].

U.S. Army Corps of Engineers. 2016. National Wetland Plant List, ((http://wetlandplants.usace.army.mil/nwpl_static/v33/home/home.html). U.S. Army Corps of Engineers, Engineer Research and Development Center, Cold Regions Research and Engineering Laboratory, Hanover, NH.

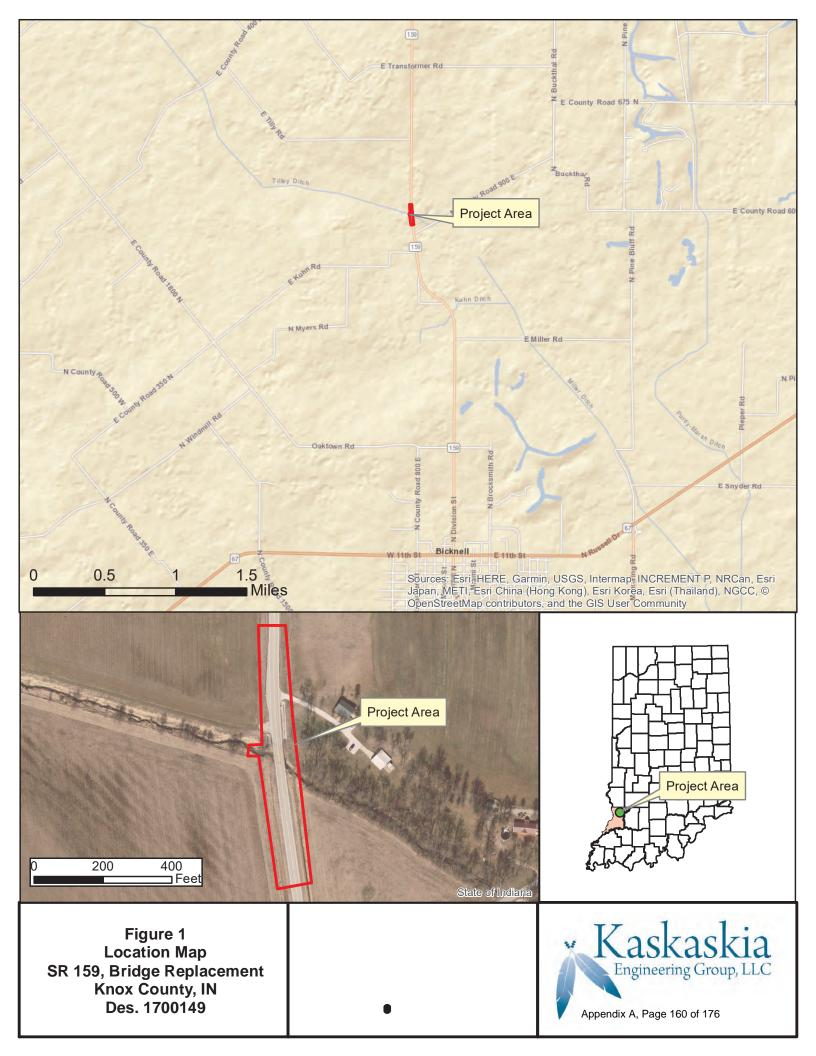
U.S. Army Corps of Engineers. 2010. Regional Supplement to the Corps of Engineers Wetland Delineation Manual: Midwest Region (Version 2.0), ed. J.S. Wakely, R.W. Lichvar, and C.V. Noble. ERDC/EL TR-10-16. Vicksburg, MS: U.S. Army Engineer Research and Development Center.

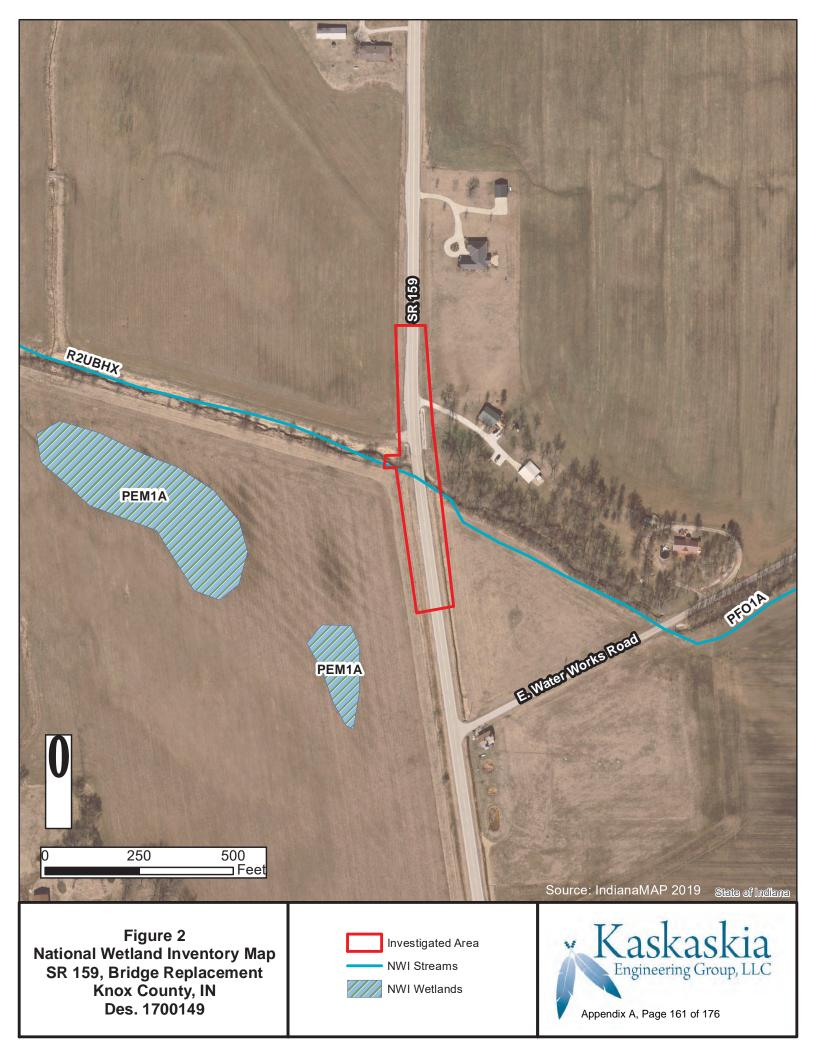
U.S. Department of Agriculture, Natural Resources Conservation Service. 2010. *Field indicators of hydric soils in the United States. Version 7.* L.M. Vasilas, G.W. Hunt, and C.V. Noble, eds. USDA, NRCS, in cooperation with the National Technical Committee for Hydric Soils.

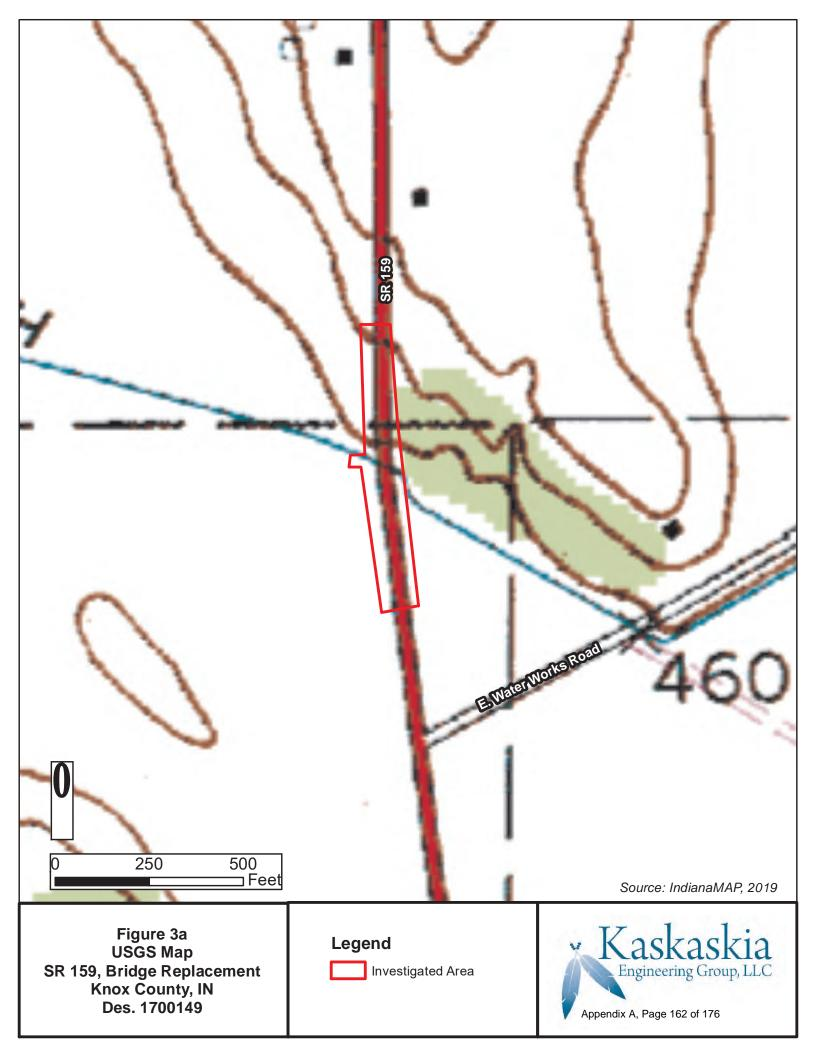
U.S. Fish and Wildlife Service. 2019. Wetlands Mapper, online at http://www.fws.gov/wetlands/Data/Mapper.html. [Accessed September 2019].

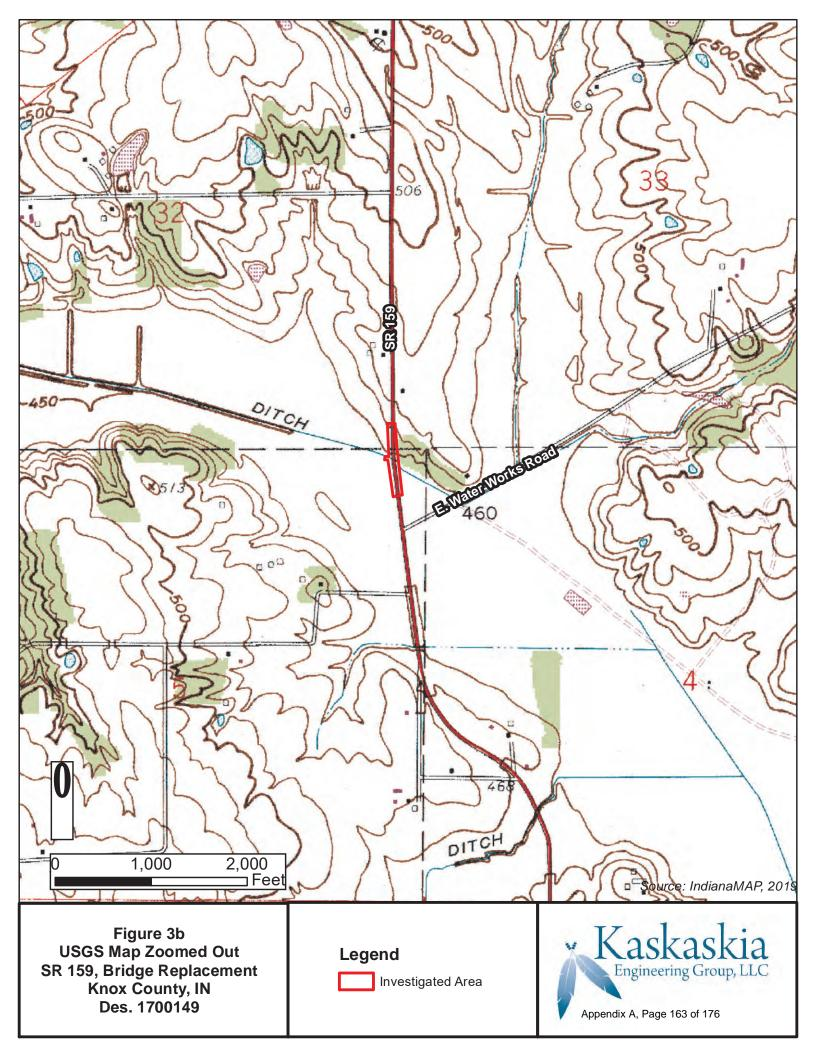
U.S. Geological Survey (USGS), 2017. The National Map. Hydrography Local Resolution Flowline, USGS NHD View (V 1.0). https://www.usgs.gov/core-science-systems/ngp/tnm-delivery/. [Accessed September 2019].

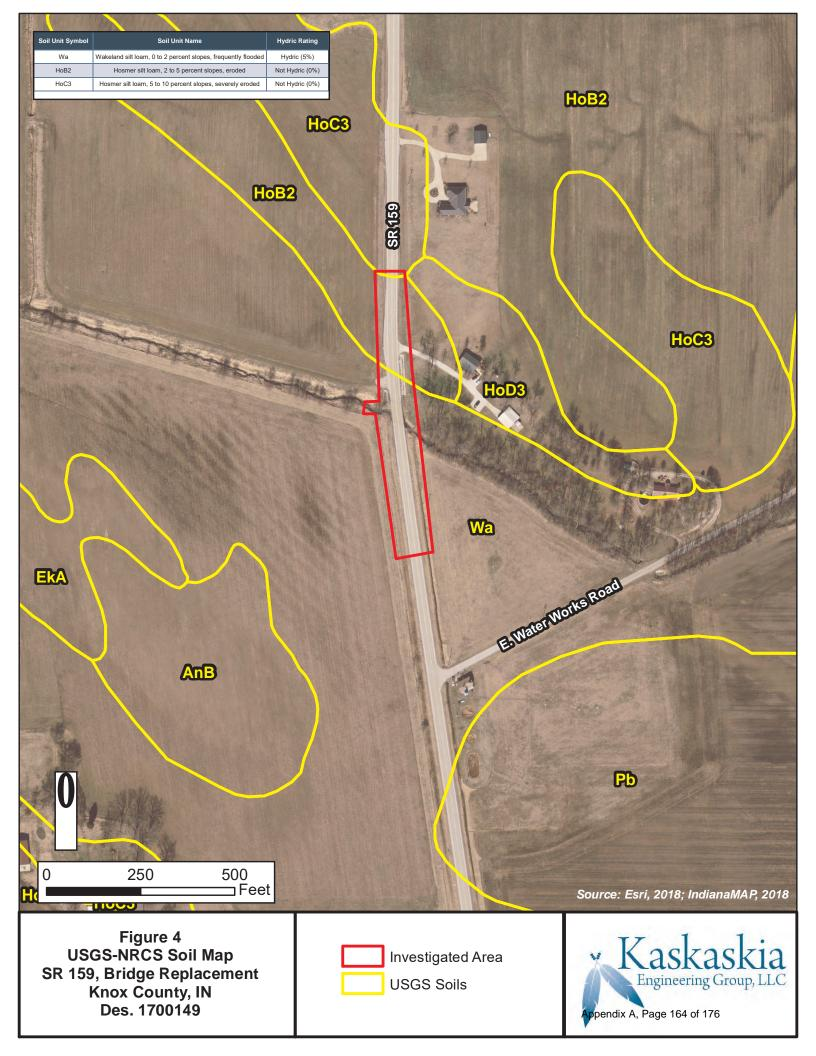
USGS StreamStats. 2016. Online at http://water.usgs.gov/osw/streamstats/indiana.html. [Accessed September 2019].

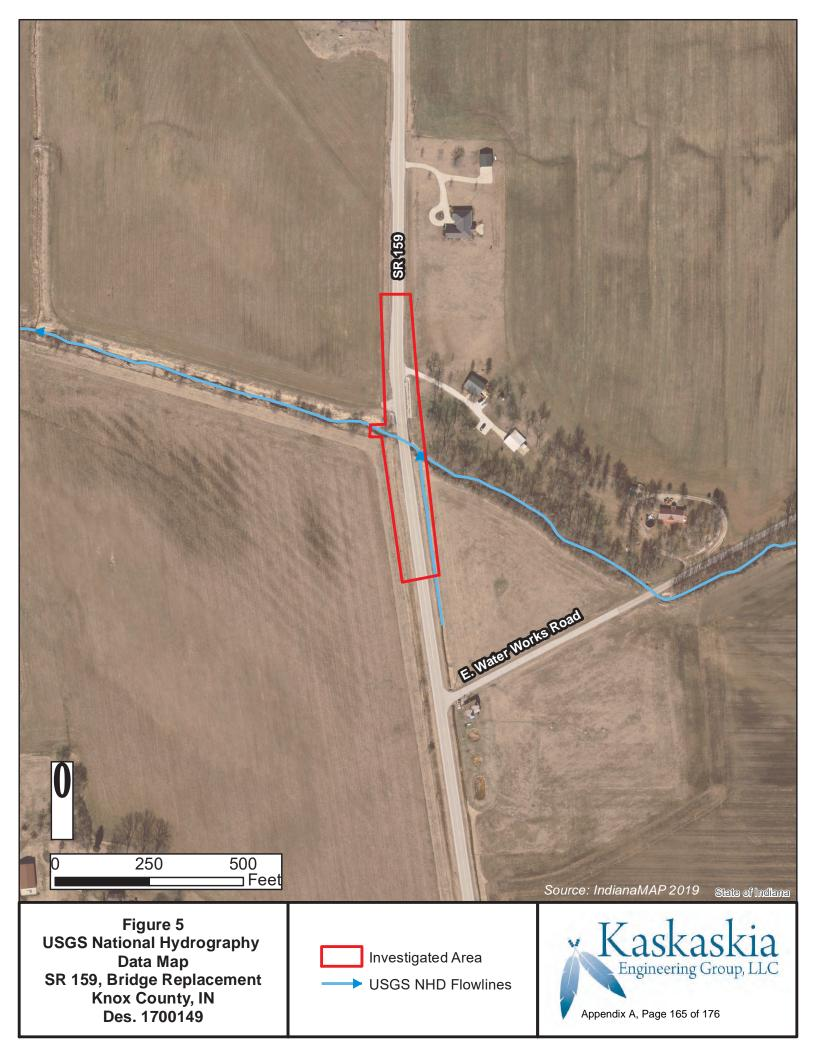


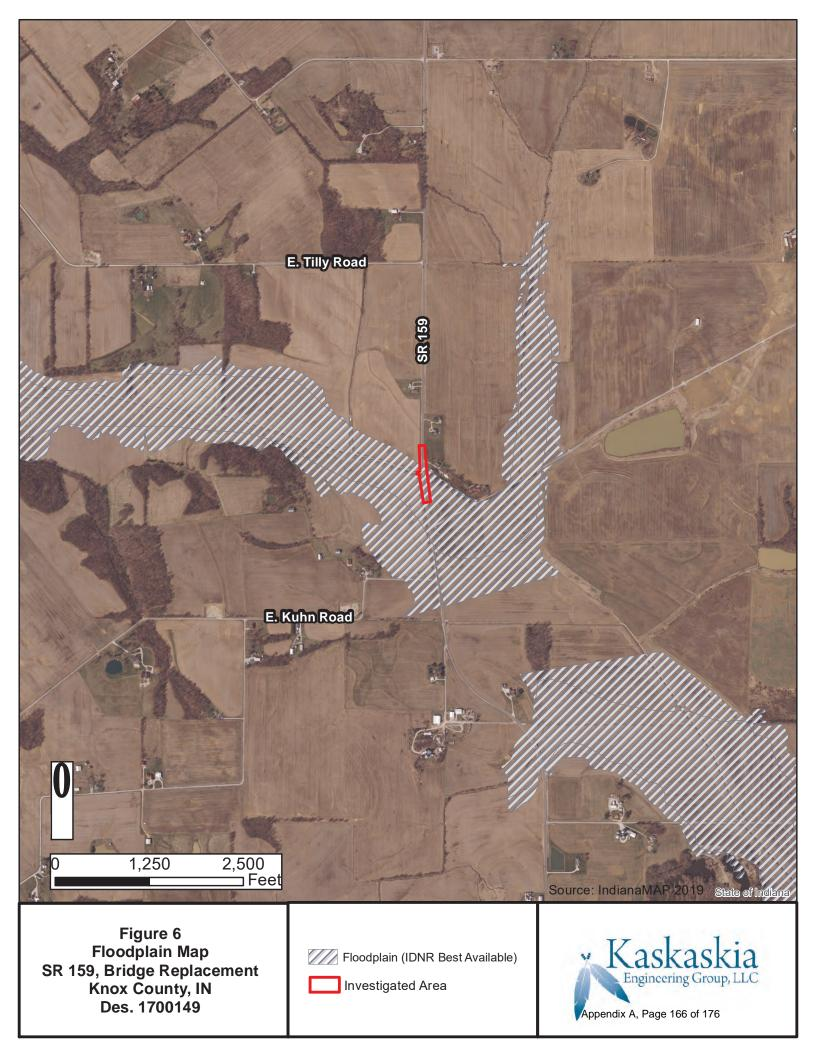


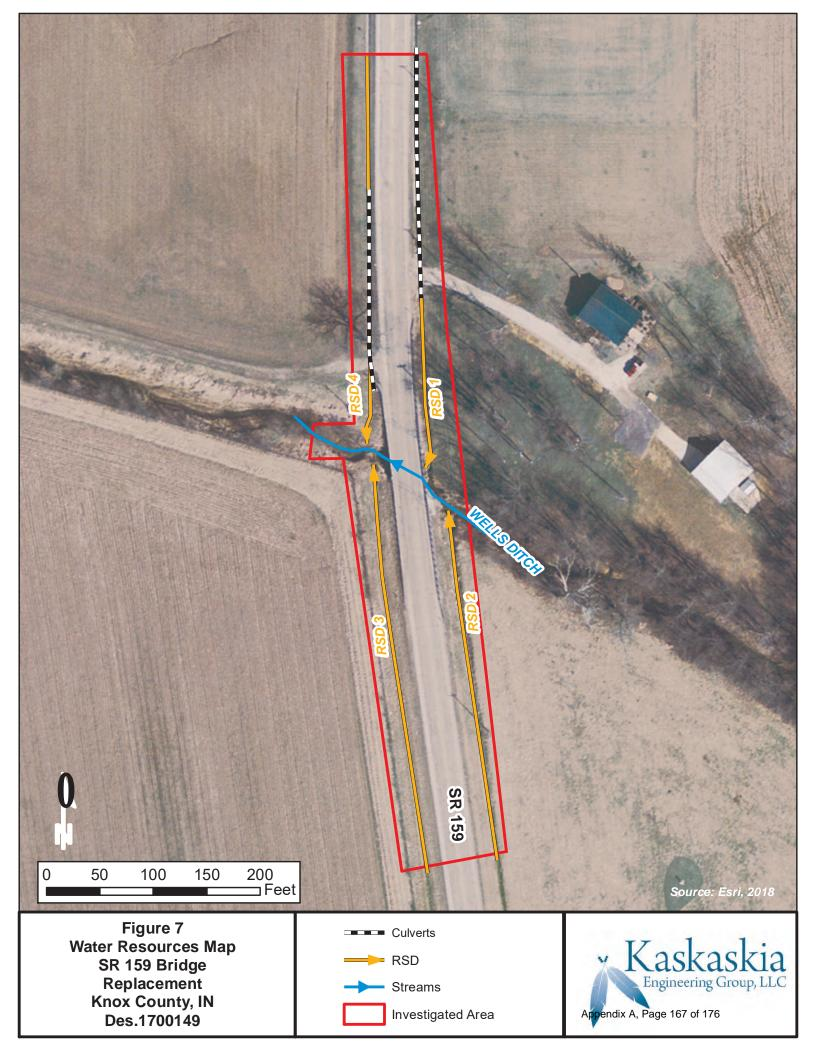


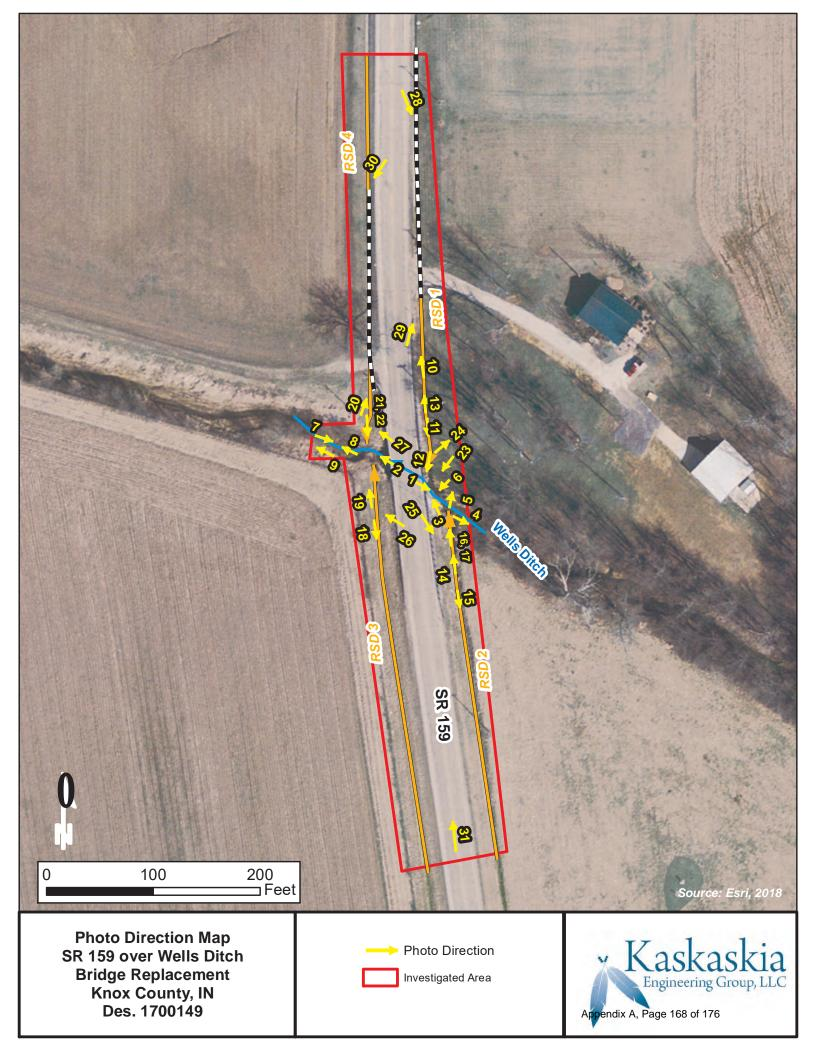












Appendix 2 - PRELIMINARY JURISDICTIONAL DETERMINATION (PJD) FORM

BACKGROUND INFORMATION

- A. REPORT COMPLETION DATE FOR PJD:
- B. NAME AND ADDRESS OF PERSON REQUESTING PJD:
- C. DISTRICT OFFICE, FILE NAME, AND NUMBER:

D. PROJECT LOCATION(S) AND BACKGROUND INFORMATION:

(USE THE TABLE BELOW TO DOCUMENT MULTIPLE AQUATIC RESOURCES AND/OR AQUATIC RESOURCES AT DIFFERENT SITES)

State: County/parish/borough:

Center coordinates of site (lat/long in degree decimal format):

Lat.: Long.:

Universal Transverse Mercator:

Name of nearest waterbody:

E. REVIEW PERFORMED FOR SITE EVALUATION (CHECK ALL THAT APPLY):

Office (Desk) Determination. Date:

Field Determination. Date(s):

City:

TABLE OF AQUATIC RESOURCES IN REVIEW AREA WHICH "MAY BE" SUBJECT TO REGULATORY JURISDICTION.

Site number	Latitude (decimal degrees)	Longitude (decimal degrees)	Estimated amount of aquatic resource in review area (acreage and linear feet, if applicable)	Type of aquatic resource (i.e., wetland vs. non-wetland waters)	Geographic authority to which the aquatic resource "may be" subject (i.e., Section 404 or Section 10/404)

- The Corps of Engineers believes that there may be jurisdictional aquatic resources in the review area, and the requestor of this PJD is hereby advised of his or her option to request and obtain an approved JD (AJD) for that review area based on an informed decision after having discussed the various types of JDs and their characteristics and circumstances when they may be appropriate.
- 2) In any circumstance where a permit applicant obtains an individual permit, or a Nationwide General Permit (NWP) or other general permit verification requiring "preconstruction notification" (PCN), or requests verification for a non-reporting NWP or other general permit, and the permit applicant has not requested an AJD for the activity, the permit applicant is hereby made aware that: (1) the permit applicant has elected to seek a permit authorization based on a PJD, which does not make an official determination of jurisdictional aquatic resources; (2) the applicant has the option to request an AJD before accepting the terms and conditions of the permit authorization, and that basing a permit authorization on an AJD could possibly result in less compensatory mitigation being required or different special conditions; (3) the applicant has the right to request an individual permit rather than accepting the terms and conditions of the NWP or other general permit authorization; (4) the applicant can accept a permit authorization and thereby agree to comply with all the terms and conditions of that permit, including whatever mitigation requirements the Corps has determined to be necessary; (5) undertaking any activity in reliance upon the subject permit authorization without requesting an AJD constitutes the applicant's acceptance of the use of the PJD; (6) accepting a permit authorization (e.g., signing a proffered individual permit) or undertaking any activity in reliance on any form of Corps permit authorization based on a PJD constitutes agreement that all aquatic resources in the review area affected in any way by that activity will be treated as jurisdictional, and waives any challenge to such jurisdiction in any administrative or judicial compliance or enforcement action, or in any administrative appeal or in any Federal court; and (7) whether the applicant elects to use either an AJD or a PJD, the JD will be processed as soon as practicable. Further, an AJD, a proffered individual permit (and all terms and conditions contained therein), or individual permit denial can be administratively appealed pursuant to 33 C.F.R. Part 331. If, during an administrative appeal, it becomes appropriate to make an official determination whether geographic jurisdiction exists over aquatic resources in the review area, or to provide an official delineation of jurisdictional aquatic resources in the review area, the Corps will provide an AJD to accomplish that result, as soon as is practicable. This PJD finds that there "may be" waters of the U.S. and/or that there "may be" navigable waters of the U.S. on the subject review area, and identifies all aquatic features in the review area that could be affected by the proposed activity, based on the following information:

SUPPORTING DATA. Data reviewed for PJD (check all that apply)

Checked items should be included in subject file. Appropriately reference sources below where indicated for all checked items:
Maps, plans, plots or plat submitted by or on behalf of the PJD requestor: Map: Figures 1-7
 Data sheets prepared/submitted by or on behalf of the PJD requestor. Office concurs with data sheets/delineation report. Office does not concur with data sheets/delineation report. Rationale:
Data sheets prepared by the Corps:
Corps navigable waters' study:
U.S. Geological Survey Hydrologic Atlas: USGS NHD (IndianaMAP)
■ USGS NHD data. USGS 8 and 12 digit HUC maps.
U.S. Geological Survey map(s). Cite scale & quad name: 7.5' Bicknell, IN Quad
Natural Resources Conservation Service Soil Survey. Citation: NRCS Web Soil Survey 2019
National wetlands inventory map(s). Cite name: USFWS Wetland Mapper Online 2019
State/local wetland inventory map(s):
FEMA/FIRM maps: Firm Panel ID: 1804220050C
 100-year Floodplain Elevation is:(National Geodetic Vertical Datum of 1929) Photographs: Aerial (Name & Date): IndianaMAP Best Available 2013-2018
or Other (Name & Date): Site Photos (September 12, 2019)
Previous determination(s). File no. and date of response letter:
Other information (please specify):

IMPORTANT NOTE: The information recorded on this form has not necessarily been verified by the Corps and should not be relied upon for later jurisdictional determinations.

Signature and date of Regulatory staff member completing PJD vflynn@kaskaskiaeng.com Date: 2019.03.08445.45.0500

Signature and date of person requesting PJD (REQUIRED, unless obtaining the signature is impracticable)¹

¹ Districts may establish timeframes for requestor to return signed PJD forms. If the requestor does not respond within the established time frame, the district may presume concurrence and no additional follow up is necessary prior to finalizing an action.

Appendix G of the AI approved March 30, 2020

Indiana Department of Transportation (INDOT)

	State Preservation	and Local Initiated	Proiects FY	2020 - 2024
--	--------------------	---------------------	-------------	-------------

SPONSOR	CONTR	STIP NAME	ROUTE	cts FY 2020 - 2024 work түре	LOCATION	DISTRICT	MILES	FEDERAL CATEGORY	Estimated Cost left to Complete Project*	PROGRAM	PHASE	FEDERAL	МАТСН	2020	2021	2022	2023	2024
Knox County	39839 / 1600892	Init.	IR 1009	Bridge Replacement, Other Construction	Bridge on Old US 41 over CSX Railroad	Vincennes	.16	STPBG		Local Bridge Program	CN	\$2,150,000.00	\$0.00		\$400,000.00	\$1,750,000.00		
	•								1	Local Bridge Program	RW	\$80,000.00	\$0.00	\$80,000.00				
										Local Funds	CN	\$0.00	\$537,500.00		\$100,000.00	\$437,500.00		
										Local Funds	RW	\$0.00	\$20,000.00	\$20,000.00				
Vincennes	39842 / 1600727	Init.	ST 1022	Road Reconstruction (3R/4R Standards)	Main Street from 900' NW of Ramsey Rd. to 200' SE of Felt King Rd.	Vincennes	.27	STPBG		Local Funds	CN	\$0.00	\$668,800.00		\$60,000.00	\$608,800.00		
		1	1	1		1		l		Local Funds	RW	\$0.00	\$40,000.00	\$40,000.00				
										Group III Program	CN	\$2,675,200.00	\$0.00		\$240,000.00	\$2,435,200.00		
										Group III Program	RW	\$160,000.00	\$0.00	\$160,000.00				
Indiana Department of Transportation	39927 / 1600734	Init.	SR 550	Small Structure Replacement	0.90 mi E Jct SR-67	Vincennes	C	STPBG		Bridge Construction	CN	\$734,394.40	\$183,598.60	\$350,000.00	\$567,993.00			
Indiana Department of Transportation	39927 / 1600734	A 04	SR 550	Small Structure Replacement	0.90 mi E Jct SR-67	Vincennes	0	NHPP	\$567,993.00	Bridge ROW	RW	\$32,000.00	\$8,000.00	\$40,000.00				
Comments:Amend 20		I IP. Addir	l Ig FY20 RV	 V \$40,000.00. Des# 160	0735 and 1600734. No MPO.													1
Indiana Department of Transportation	40029 / 1600066	Init.	US 41	Bridge Deck Overlay	Over South Fork Smalls Creek, 2.97 miles N SR-67, SBL	Vincennes	C	NHPP		Bridge Construction	CN	\$1,529,939.20	\$382,484.80	\$1,912,424.00				
Indiana Department of Transportation	40552 / 1500082	Init.		HMA Functional Overlay on PCCP	From E. Jct of US-41 SBL to 4.7 5 east of E Jct of US-41 SBL	Vincennes	3.466	NHPP		Road Construction	CN	\$8,928,649.60	\$2,232,162.40			\$11,160,812.00		
Indiana Department of Transportation	<mark>40554 /</mark> 1700149	Init.	<mark>SR 159</mark>	Bridge Replacement, Concrete	Over Wells Ditch, 02.49 miles North SR-67	Vincennes	C	STPBG)		Bridge ROW	RW	<mark>\$126,400.00</mark>	<mark>\$31,600.00</mark>	<mark>\$158,000.00</mark>				
		1	I	I					1	Bridge Construction	CN	<mark>\$4,077,786.40</mark>	<mark>(\$1,019,446.60</mark>)			<mark>\$5,097,233.00</mark>		
Indiana Department of Transportation	40639 / 1701410	Init.	US 50	Replace Superstructure	Old SR67 Over US50,0.59 mile W US-41	Vincennes	C	NHPP		Bridge Construction	CN	\$2,141,131.20	\$535,282.80		\$2,676,414.00			
ndiana Department of Transportation	40639 / 1701410	A 04	US 50	Replace Superstructure	Old SR67 Over US50,0.59 mile W US-41	Vincennes	C	NHPP	\$2,685,214.00	Bridge ROW	RW	\$7,040.00	\$1,760.00	\$8,800.00				
Comments:Amend 20	020-2024 ST	IP. Addin	ig FY20 RV	V \$8800.00. No MPO.	1	1		I	l		1	1				Į		1
Indiana Department of Transportation	41132 / 1800911	Init.	SR 58	Bridge Thin Deck Overlay	Over White River, 01.73 mi W SR-57	Vincennes	C	STPBG		Bridge ROW	RW	\$46,400.00	\$11,600.00	\$58,000.00				
	1									Bridge	CN	\$1,451,206.40	\$362,801.60		\$1,814,008.00			

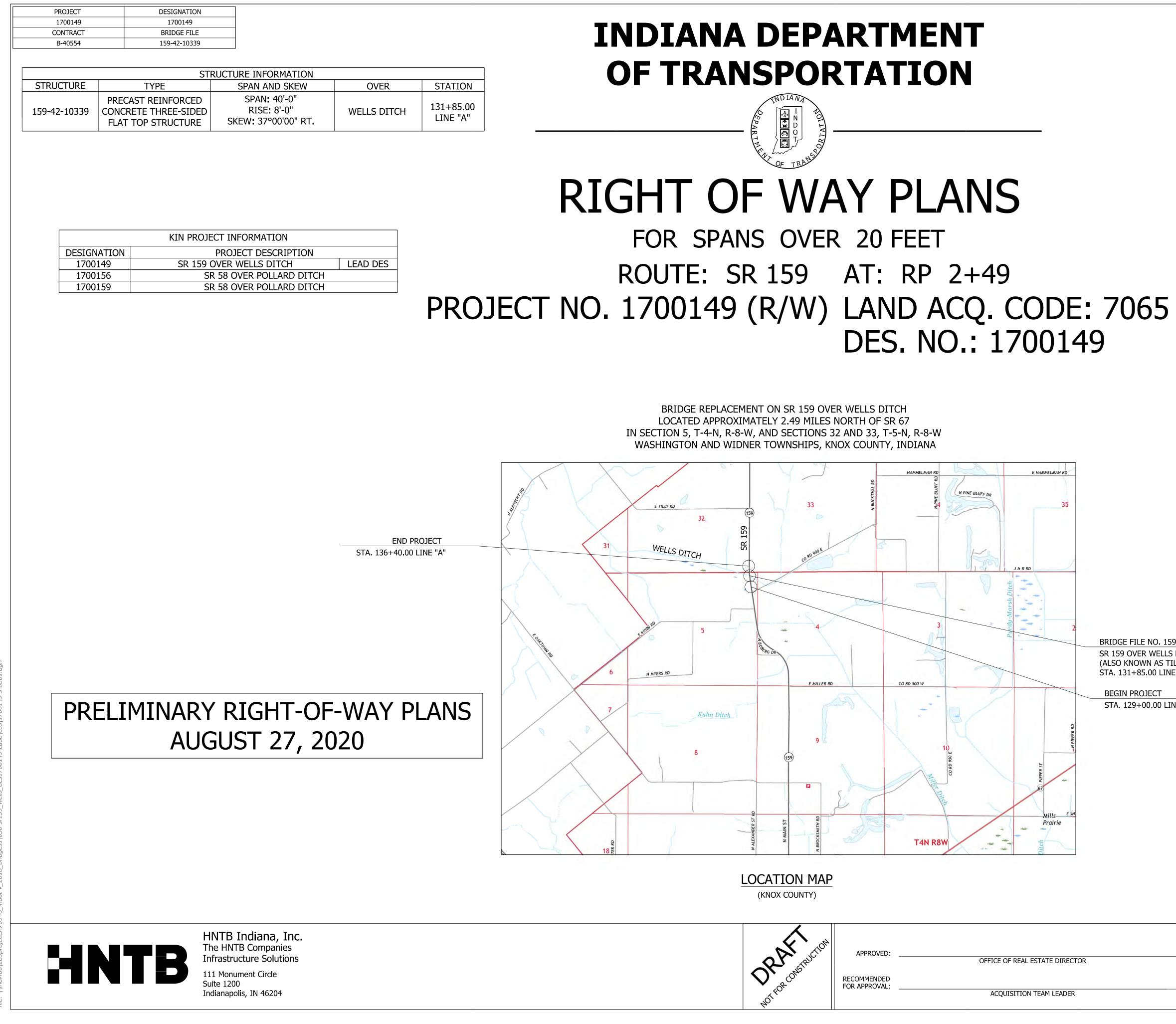
Appendix H of the AI approved March 30, 2020

Knox County LWCF Listings

objectid	State	County	Grant ID Element	Туре	Grant Element Title	Grant Sponsor	Fiscal Year	Amount
51339	Indiana	KNOX	197	D	FOUR LAKES PARK	VINCENNES PARK BOARD	1975	80044.9
51355	Indiana	KNOX	278	С	D/SANDBORN COMMUNITY PARK	SANDBORN PARK BOARD	1977	23361
51427	Indiana	KNOX	589	С	FOX RIDGE NATURE PARK	KNOX COUNTY PARKS AND RECREATION BOARD	2015	200000
60747	Indiana	Knox	344	С	OUBACHE TRAILS PARK	KNOX COUNTY PARKS AND RECREATION BOARD	1979	302471.5

SR 159 over Wells Ditch Bridge Replacement Knox County, Indiana Des. No. 1700149

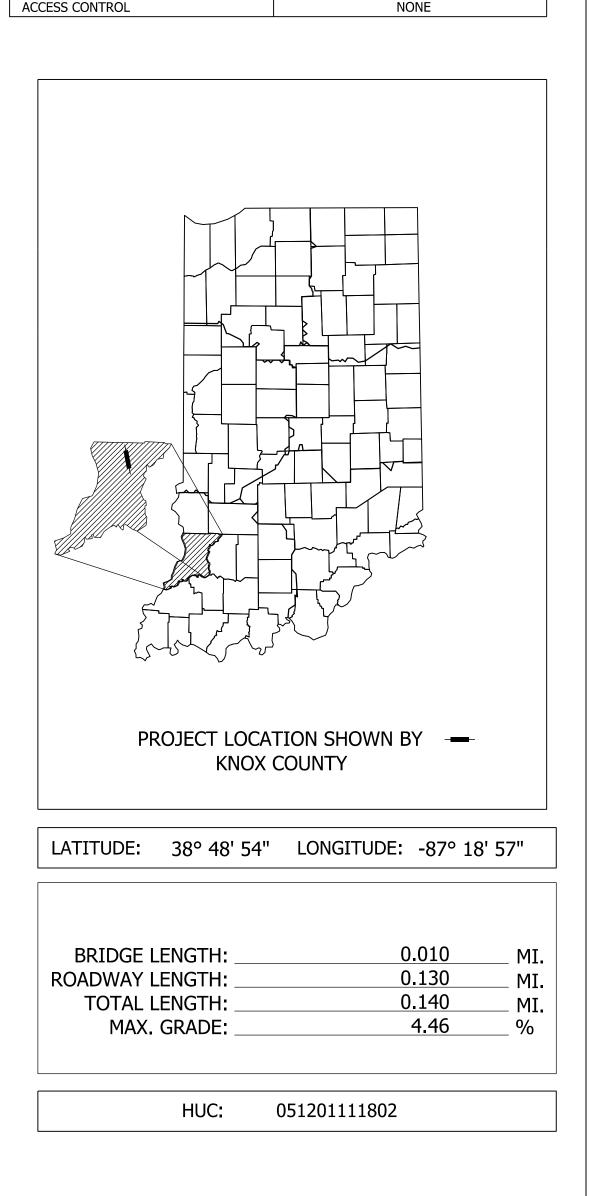
Appendix B: Graphics



DES. NO.: 1700149

LA CODE: 7065

TRAFFIC DATA										
A.A.D.T.	(2022)		1,965		V.P.D.					
A.A.D.T.	(2042)		1,974		V.P.D.					
D.H.V	(2042)		294		V.P.H.					
DIRECTIONAL DISTRIBUT	ION		49.44		%					
TRUCKS			4.38	%	A.A.D.T.					
			5.82	%	D.H.V.					
DESIC										
DESIGN SPEED			55		M.P.H.					
PROJECT DESIGN CRITER		3R (NON-FREEWA	Y)							
FUNCTIONAL CLASSIFICA		MAJOR COLLECTO)R							
RURAL/URBAN RURAL										
TERRAIN			LEVEL							
			NONE							



INDIANA DEPARTMENT OF TRANSPORTATION STANDARD SPECIFICATIONS DATED 2020

	TO BE USED WITH THESE PLANS.						
		BRIDGE FILE					
		159-42-10339					
		DESIGNATION					
DATE		1700149					
	SURVEY BOOK	SHEETS					
	ELECTRONIC	1 of 15					
DATE	CONTRACT	PROJECT					
	B-40554	1700149					

1" = 2000'

BRIDGE FILE NO. 159-42-10339

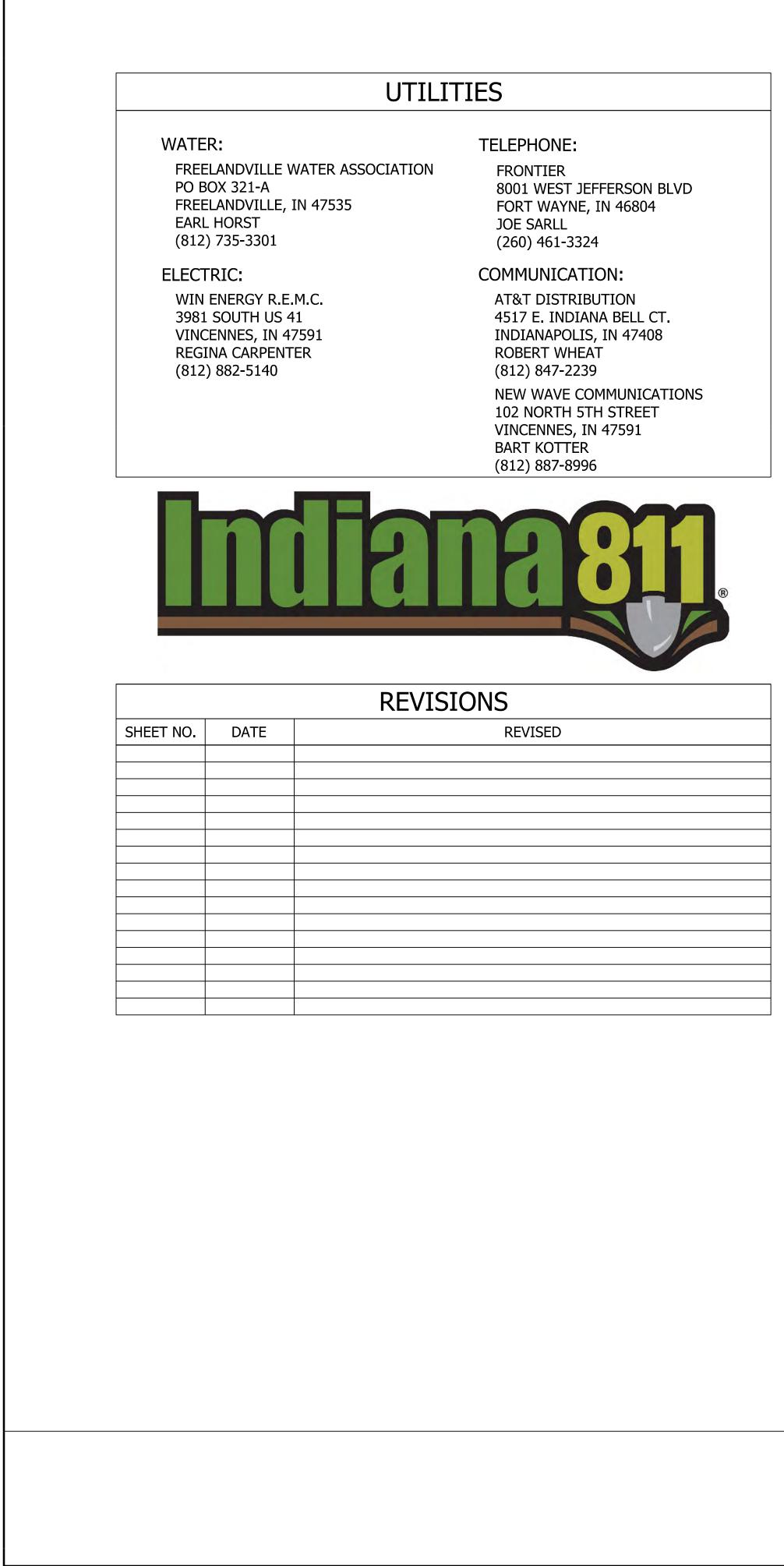
(ALSO KNOWN AS TILLEY DITCH)

SR 159 OVER WELLS DITCH

STA. 129+00.00 LINE "A"

STA. 131+85.00 LINE "A"

BEGIN PROJECT

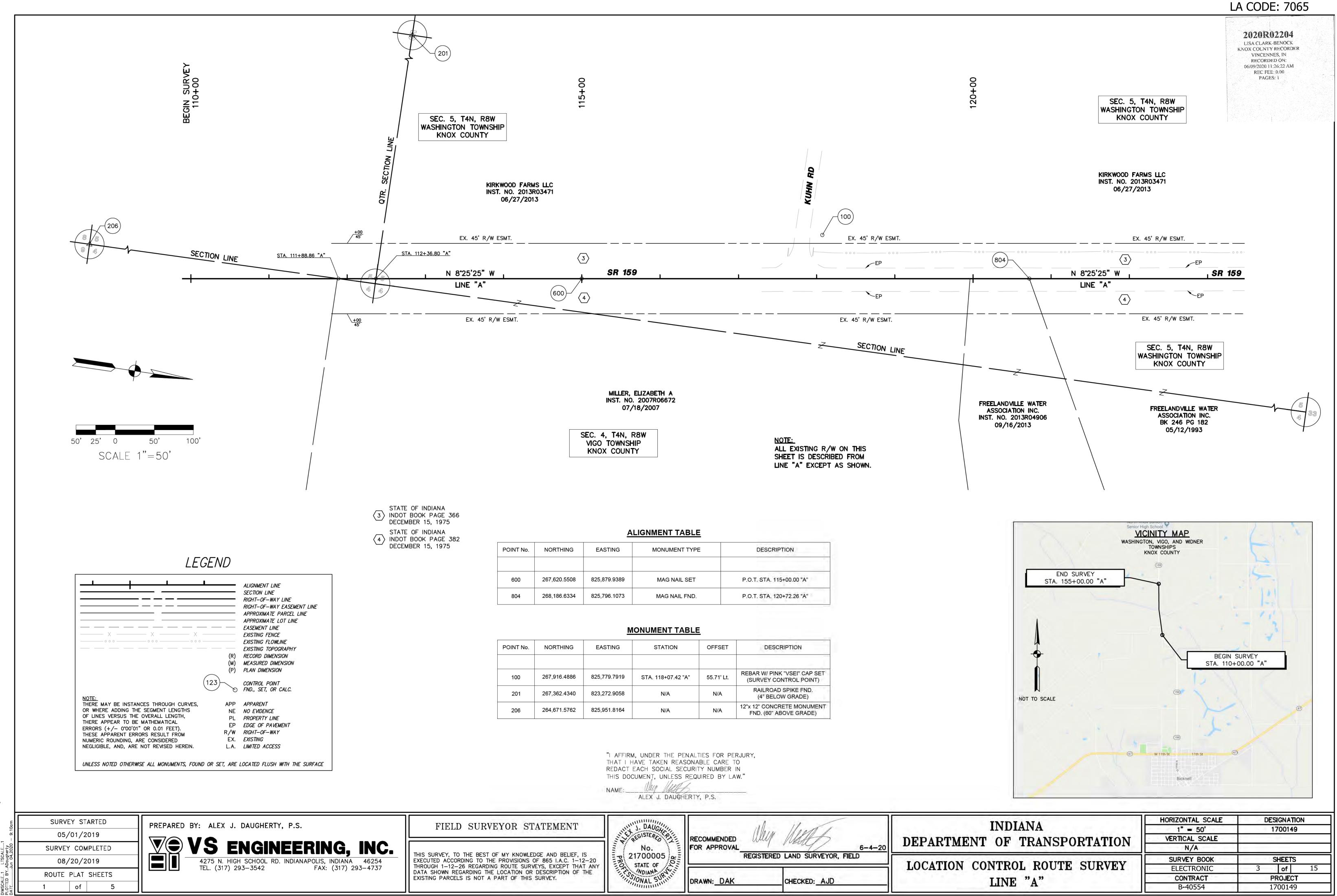


A RUCHON	RECOMMENDED FOR APPROVAL		DESIGN ENGINEER		DATE	
OP KINGTRUC	DESIGNED:	CLF	DRAWN:	CLF		
NOTE	CHECKED:	MEW	CHECKED:	MEW		

RIGHT OF WAY SHEET INDEX

SHEET NO.	SUBJECT
1	TITLE
2	R/W INDEX
3-7	LOCATION CONTROL ROUTE SURVEY
8	PLAT NO. 1
9-10	TYPICAL SECTIONS
11	PLAN AND PROFILE
12	LAYOUT
13-14	GENERAL PLAN
15	SUMMARY TABLES

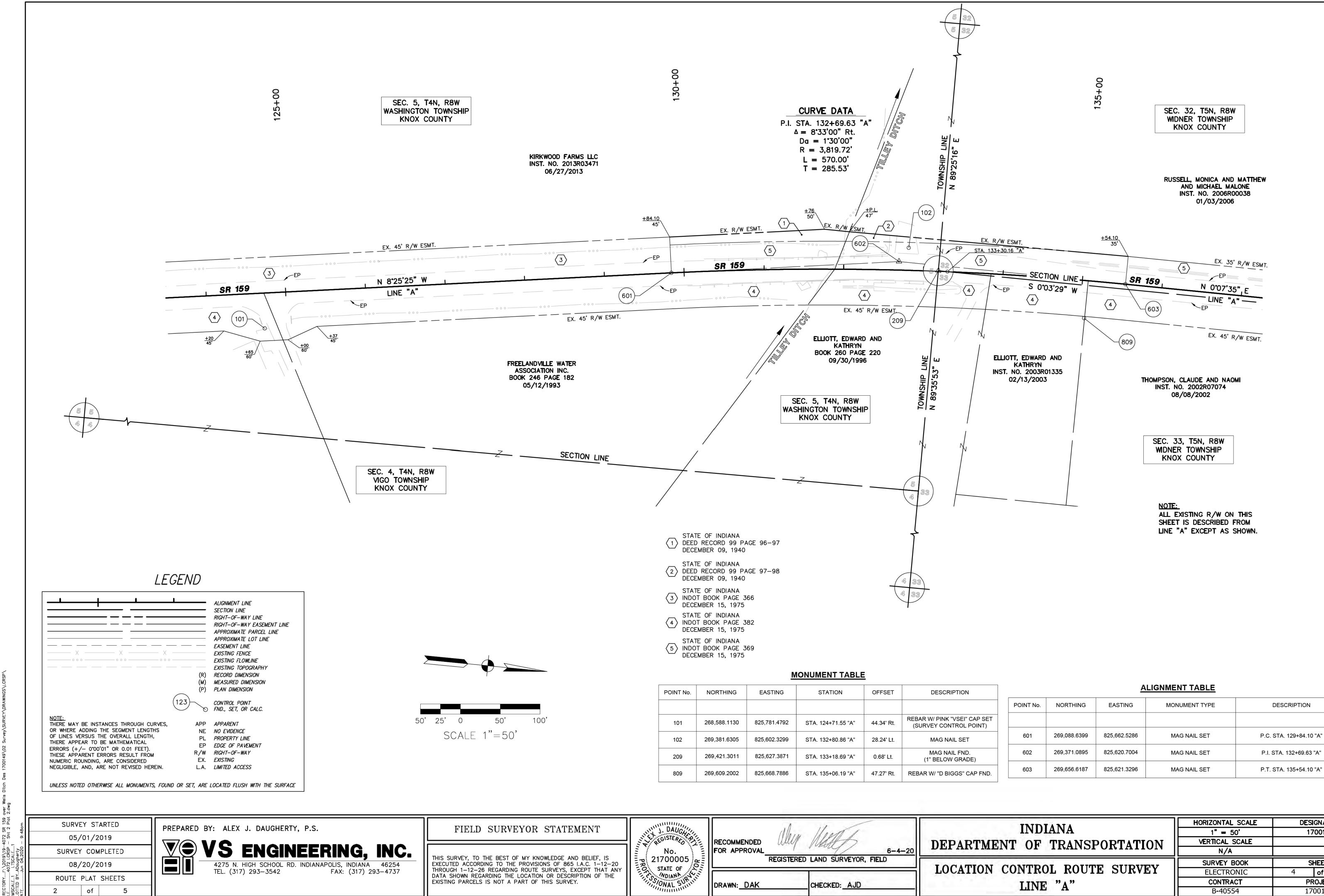
	1			
	HORIZONTAL SCALE	BR	IDGE FI	LE
INDIANA	N/A	159	9-42-103	39
DEPARTMENT OF TRANSPORTATION	VERTICAL SCALE	DE	SIGNATI	ON
	N/A	1700149		
	SURVEY BOOK		SHEETS	
	ELECTRONIC	2	of	15
R/W INDEX	CONTRACT	PROJECT		
	B-40554	1700149		



159 Plat 72 SR Sht 1

POINT No.	NORTHING	EASTING	STATION	OFFSET	DESCRIPTION
100	267,916.4886	825,779.7919	STA. 118+07.42 "A"	55.71' Lt.	REBAR W/ PINK "VSEI" CAP SET (SURVEY CONTROL POINT)
201	267,362.4340	823,272.9058	N/A	N/A	RAILROAD SPIKE FND. (4" BELOW GRADE)
206	264,671.5762	825,951.8164	N/A	N/A	12"x 12" CONCRETE MONUMENT FND. (60" ABOVE GRADE)

ELD SURVEYOR STATEMENT	J. DAUGHER	RECOMMENDED	When Marth	DEPA
Y, TO THE BEST OF MY KNOWLEDGE AND BELIEF, IS ACCORDING TO THE PROVISIONS OF 865 I.A.C. 1–12–20 –12–26 REGARDING ROUTE SURVEYS, EXCEPT THAT ANY	No. 21700005 STATE OF	FOR APPROVAL	REGISTERED LAND SURVEYOR, FIELD	LOCA
N REGARDING THE LOCATION OR DESCRIPTION OF THE ARCELS IS NOT A PART OF THIS SURVEY.	SC NDIANA RANK	DRAWN: DAK	CHECKED: AJD	HOOM



Υ,	то	THE	BES	ST O	F MY	KN	OWL	EDGE	E AN	DΒ	ELI	EF,	IS	
AC	CORI	DING	то	THE	PRO	VISI	ONS	OF	865	I.A.	C.	1-1	2–	20
-1	2–2	6 RE	GAR	DING	; ROI	JTE	SUR	VEY	S, EX	KCEF	РΤ	THA	Τ.	AN١
٧N	REG	ARDI	NG	THE	LOC/	ALIOI	N OF	r de	SCR	PTIC	DN	OF	ΤH	E
AR	CELS	S IS	ΝΟΤ	ΑF	PART	OF	THIS	S SU	RVE	í.				

72 SR Sht 2

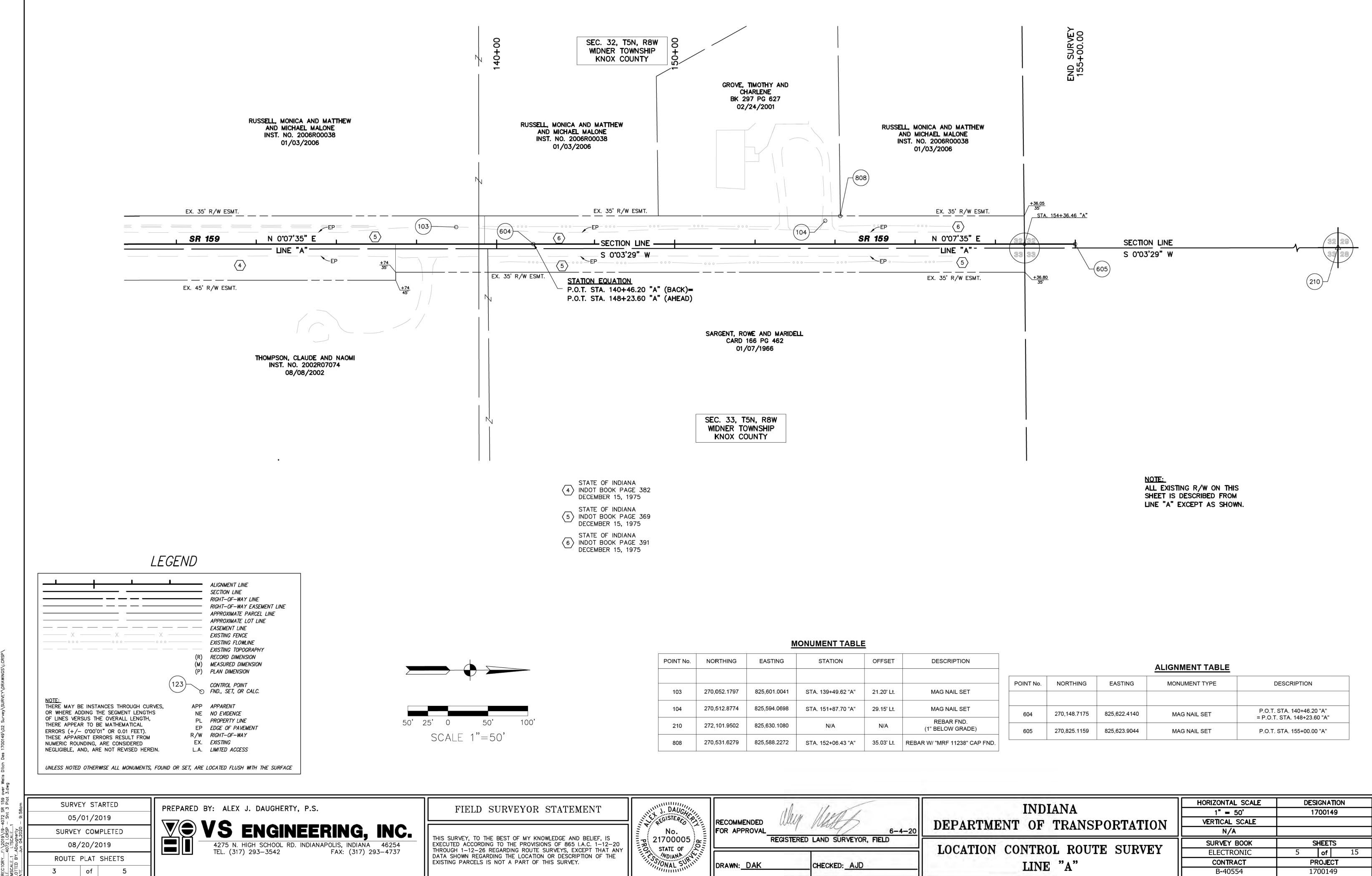
	J. DAUG	HE PLIT
PROFESSION)5 2

	Dey 1146 6-4-20	DEPA
	REGISTERED LAND SURVEYOR, FIELD	LOC
WN: DAK	CHECKED: AJD	LUC

ΓΙΟΝ			<u>A</u>	LIGNMENT TABLE	
	POINT No.	NORTHING	EASTING	MONUMENT TYPE	DESCRIPTION
SEI" CAP SET ROL POINT)					
SET	601	269,088.6399	825,662.5286	MAG NAIL SET	P.C. STA. 129+84.10 "A"
FND. GRADE)	602	269,371.0895	825,620.7004	MAG NAIL SET	P.I. STA. 132+69.63 "A"
S" CAP FND.	603	269,656.6187	825,621.3296	MAG NAIL SET	P.T. STA. 135+54.10 "A"

TRIDIANIA	HORIZONTAL SCALE	DESIGNATION
INDIANA	1" = 50'	1700149
ARTMENT OF TRANSPORTATION	VERTICAL SCALE	
ARTMENT OF TRANSFORTATION	N/A	
AFTAN CANFERAL DATES CLIDITAL	SURVEY BOOK	SHEETS
ATION CONTROL ROUTE SURVEY	ELECTRONIC	4 of 15
LINE "A"	CONTRACT	PROJECT
	B-40554	1700149

LA CODE: 7065

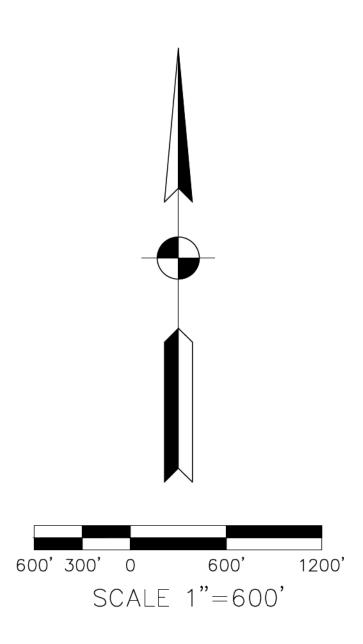


50'	100'
1"=50'	

POINT No.	NORTHING	EASTING	STATION	OFFSET	DESCRIPTION
103	270,052.1797	825,601.0041	STA. 139+49.62 "A"	21.20' Lt.	MAG NAIL SET
104	270,512.8774	825,594.0698	STA. 151+87.70 "A"	29.15' Lt.	MAG NAIL SET
210	272,101.9502	825,630.1080	N/A	N/A	REBAR FND. (1" BELOW GRADE
808	270,531.6279	825,588.2272	STA. 152+06.43 "A"	35.03' Lt.	REBAR W/ "MRF 11238" C

ELD SURVEYOR STATEMENT	J. DAUGH	RECOMMENDED	Men Metho	חדח
Y, TO THE BEST OF MY KNOWLEDGE AND BELIEF, IS ACCORDING TO THE PROVISIONS OF 865 I.A.C. 1–12–20 –12–26 REGARDING ROUTE SURVEYS, EXCEPT THAT ANY	No. 21700005 au	FOR APPROVAL	REGISTERED LAND SURVEYOR, FIELD	DEPA LOCA
N REGARDING THE LOCATION OR DESCRIPTION OF THE RCELS IS NOT A PART OF THIS SURVEY.	MDIANA SURVIUM	DRAWN: DAK	CHECKED: AJD	LUCZ

LA CODE: 7065



SECTION CORNER TABLE

POINT No.	NORTHING	EASTING	DESCRIPTION	MONUMENT
200	269,458.2709	830,897.4236	SOUTHEAST COR. SECTION 33	REBAR W/ "JOHNSON 20000002" CAP FND. (1" BELOW GRADE)
201	267,362.4340	823,272.9058	CENTER OF SECTION 5	RAILROAD SPIKE FND. (4" BELOW GRADE)
203	272,070.2413	822,990.3280	CENTER OF SECTION 32	RAILROAD SPIKE FND. (8" BELOW GRADE)
206	264,671.5762	825,951.8164	SOUTHEAST COR. SECTION 5	12"X12" CONCRETE MONUMENT FND. (60" ABOVE GRADE)
208	269,370.4444	820,594.1422	NORTHWEST COR. SECTION 5	CAPPED REBAR FND. (3" ABOVE GRADE) ILLEGIBLE
209	269,421.3011	825,627.3871	SOUTHWEST COR. SECTION 33	MAG NAIL FND. (1" BELOW GRADE)
210	272,101.9502	825,630.1080	EAST 1/4 COR. SECTION 32	REBAR FND. (1" BELOW GRADE)

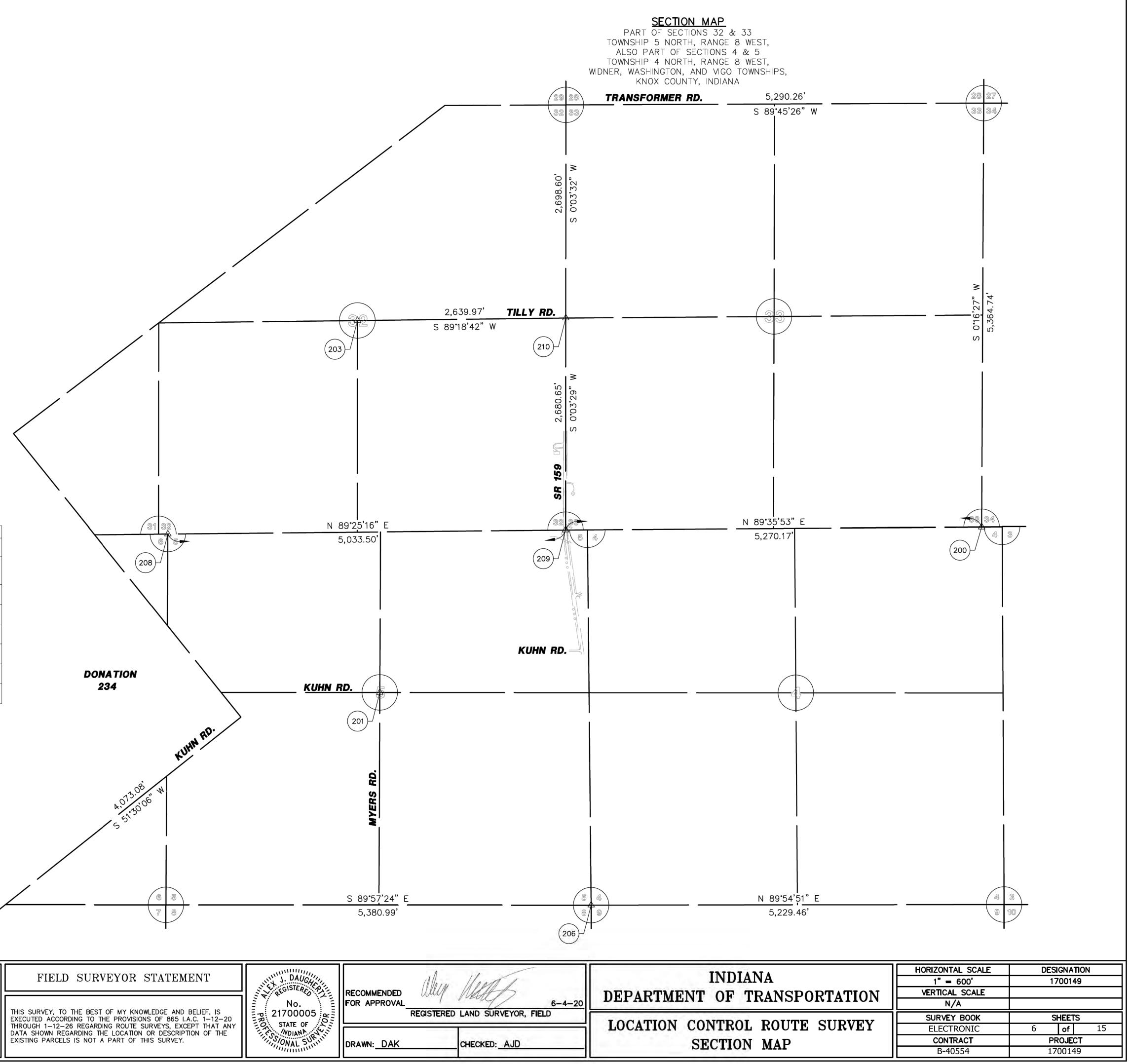
SURVE	Y ST	ARTED	
05/	01/2	019	
SURVEY	COM	IPLETED	
08/	20/2	019	
ROUTE	PLAT	SHEETS	
4	of	5	

PREPARED BY: ALEX J. DAUGHERTY, P.S.



VS ENGINEERING, INC.

4275 N. HIGH SCHOOL RD. INDIANAPOLIS, INDIANA 46254 TEL. (317) 293–3542 FAX: (317) 293–4737



SURVEYOR'S REPORT

ROUTE SURVEY OF STATE ROAD 159 DES. No. 1700149

General

This survey was prepared for INDOT - Vincennes District to establish the centerline alignment of State Road 159 and define its relationship to the United States Public Land Survey System (USPLSS). Parcel lines and corners shown herein have been placed per observed physical evidence and/or record documents acquired from Knox County government agencies and are not to be construed as defining actual property lines and corners as in a retracement or original survey. Topographic information was gathered for use in Bridge Replacement on State Road 159 over Tilley Ditch. The alignment was re-established for use in the design and in establishing any existing and/or proposed right—of—way lines.

- All monument reference ties are shown on the Route Survey Plat.
- Should additional USPLSS corners be needed where none were found or perpetuated, they should be reestablished and tied into this survey.
- This project is located in Sections 32 & 33, Township 5 North, Range 8 West and in Sections 4 & 5, Township 4 North, Range 8 West, in Widner, Washington, and Vigo Township, Knox County, Indiana.
- The Tilley Ditch Legal Drain crosses State Road 159 at STA. 131+88.84

Horizontal Datum

The horizontal datum for this project is Indiana Geospatial Coordinate System (InGCS) Knox County Zone, NAD83(2011). Coordinates were established on primary control points using a Trimble GNSS system and the INCORS Real-Time Network. Coordinates for secondary control points or monuments were established using a total station or GPS locations. All coordinates and distances are grid values and units are US Survey Feet, unless otherwise noted.

Vertical Datum

The vertical datum for this project is the National American Vertical Datum of 1988 (NAVD88). Starting benchmark for the project is Control Point #100 (Elev. = 456.62), elevation was established from a three point GPS average based on the Indiana Continuously Operating Reference Stations (INCORS). All level circuits were performed to at least third order accuracy with an allowable error of ± 12 mm X \sqrt{K} ; where K is the length of the circuit in kilometers. Temporary benchmarks were set along the route for easy retrieval during construction.

Alignments

Line "A" has been re-established from plans for INDOT Project No. 661 Sec. "A"(1941). Line "A" was re-created per plan geometry and fit to the project coordinate system by holding the intersection point of Kuhn Road and State Road 145 as STA. 117+70.00 as noted in said INDOT project. The alignment was then rotated between a mag nail found (Point 804) in center of State Road 159 and a capped rebar found on West right-of-way line (Point 808) which is 35 feet left of centerline.

Right-of-Way & Property Lines

Right-of-Way Easement lines shown have been constructed by the following information:

- INDOT Project No. 661 Sec. "A"(1941)
- Right-of-Way Grant-State of Indiana, DR 99 PG 96-97, Dec. 09, 1940
- Right-of-Way Grant-State of Indiana, DR 99 PG 97-98, Dec. 09, 1940
- Right-of-Way Grant-Knox County, Dec. 15, 1975 • Right-of-Way Grant-Knox County, Dec. 15, 1975
- Right-of-Way Grant-Knox County, Dec. 15, 1975
- Right-of-Way Grant-Knox County, Dec. 15, 1975

Right—of—Way Grants to the State of Indiana, were executed September of 1940 and Recorded in December of 1940. These are of timely recording and believed to be valid.

Right-of-Way Grants to Knox County, were executed in November of 1938 and Recorded in December of 1975. These are considered untimely and in some instances, not considered valid.

In areas where valid Right-of-Way does not exist, Right-of-Way may be confided to the edge of the traveled way, per case law.

Uncertainties

The following opinions regarding the uncertainty in the location of the points found or set and the lines established by this survey are offered. There may be unwritten rights associated with these uncertainties. The client should be aware there is an amount of uncertainty in any point and along any line equal in magnitude to the discrepancy in the location of the points and in the lines of possession from the survey.

Relative Positional Accuracy

The relative positional accuracy of points found, set, or calculated this survey due to random errors in measurements is +/- 0.07 feet plus 50 parts per million which does not exceed +/-0.50 feet.

Record Monuments

Capped rebar found bent (Point 809) differs from calculated position by 2.33 feet.

Occupation & Possession

No discrepancies in lines of occupation/possession noted in this survey.

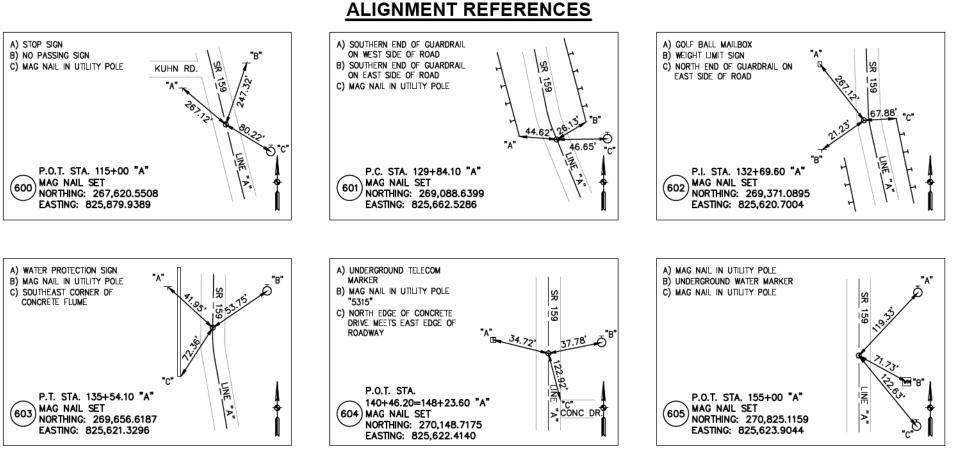
- 1:24pm	SURVEY STARTED 05/01/2019	PREPARED BY: ALEX J. DAUGHERTY, P.S.	FIELD SURVEYOR STATEMENT	J. DAUGHT	RECOMMENDED	day Meth	DEPA
ADaugherty Jun 04,2020	SURVEY COMPLETED 08/20/2019	4275 N. HIGH SCHOOL RD. INDIANA 46254	THIS SURVEY, TO THE BEST OF MY KNOWLEDGE AND BELIEF, IS EXECUTED ACCORDING TO THE PROVISIONS OF 865 I.A.C. 1–12–20 THROUGH 1–12–26 REGARDING ROUTE SURVEYS, EXCEPT THAT ANY	No. 21700005 STATE OF	FOR APPROVAL	REGISTERED LAND SURVEYOR, FIELD	LOCA
IMSCALE.1 PLOTTED BY	ROUTE PLAT SHEETS 5 of 5	E TEL. (317) 293-3342 FAX. (317) 293-4737	DATA SHOWN REGARDING THE LOCATION OR DESCRIPTION OF THE EXISTING PARCELS IS NOT A PART OF THIS SURVEY.	MDIANA WY	DRAWN: DAK	CHECKED: AJD	SURV

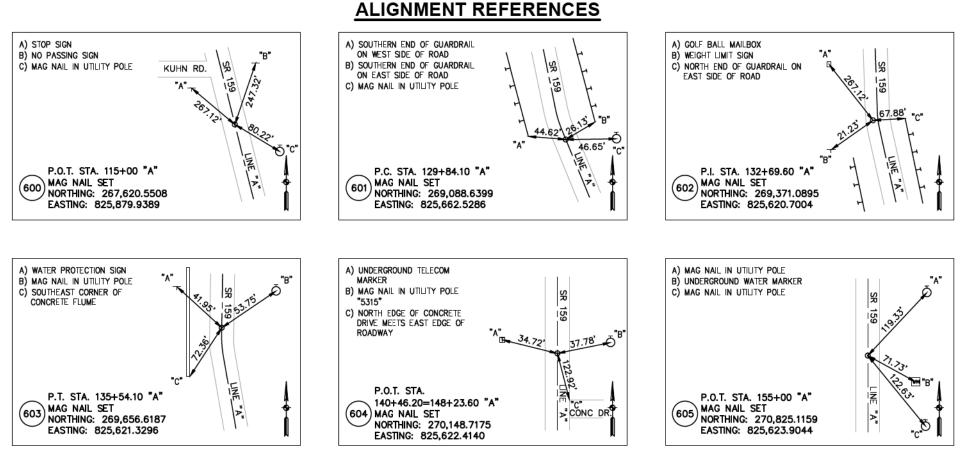
USPLSS Corners

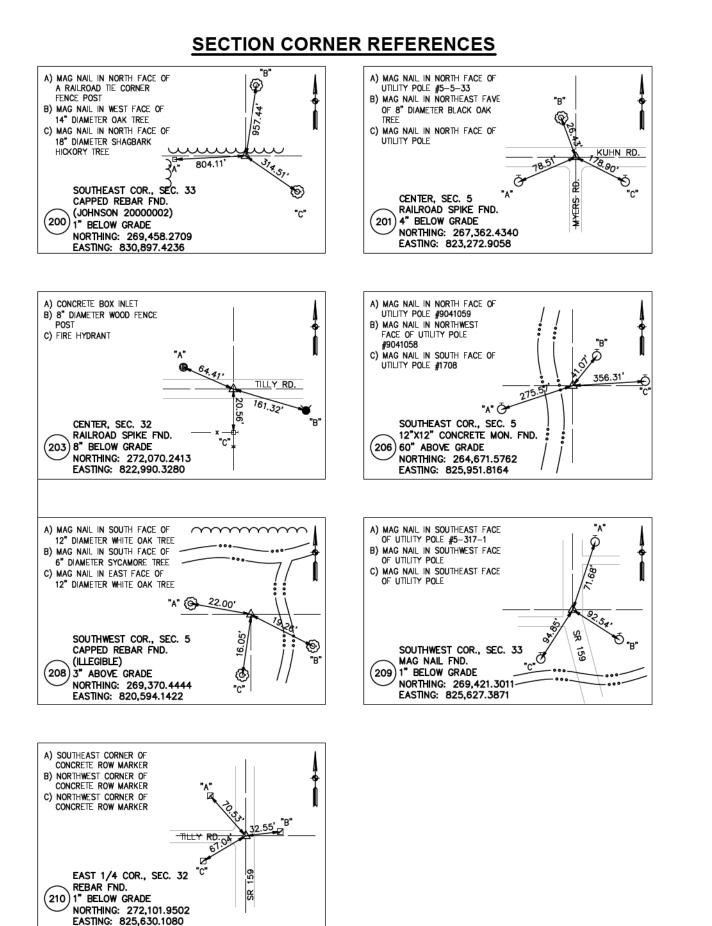
Twelve monuments (Points 200-202, 204-206, and 208-213 were found per the Knox

Rebar found flush, per the Knox County Surveyors Records

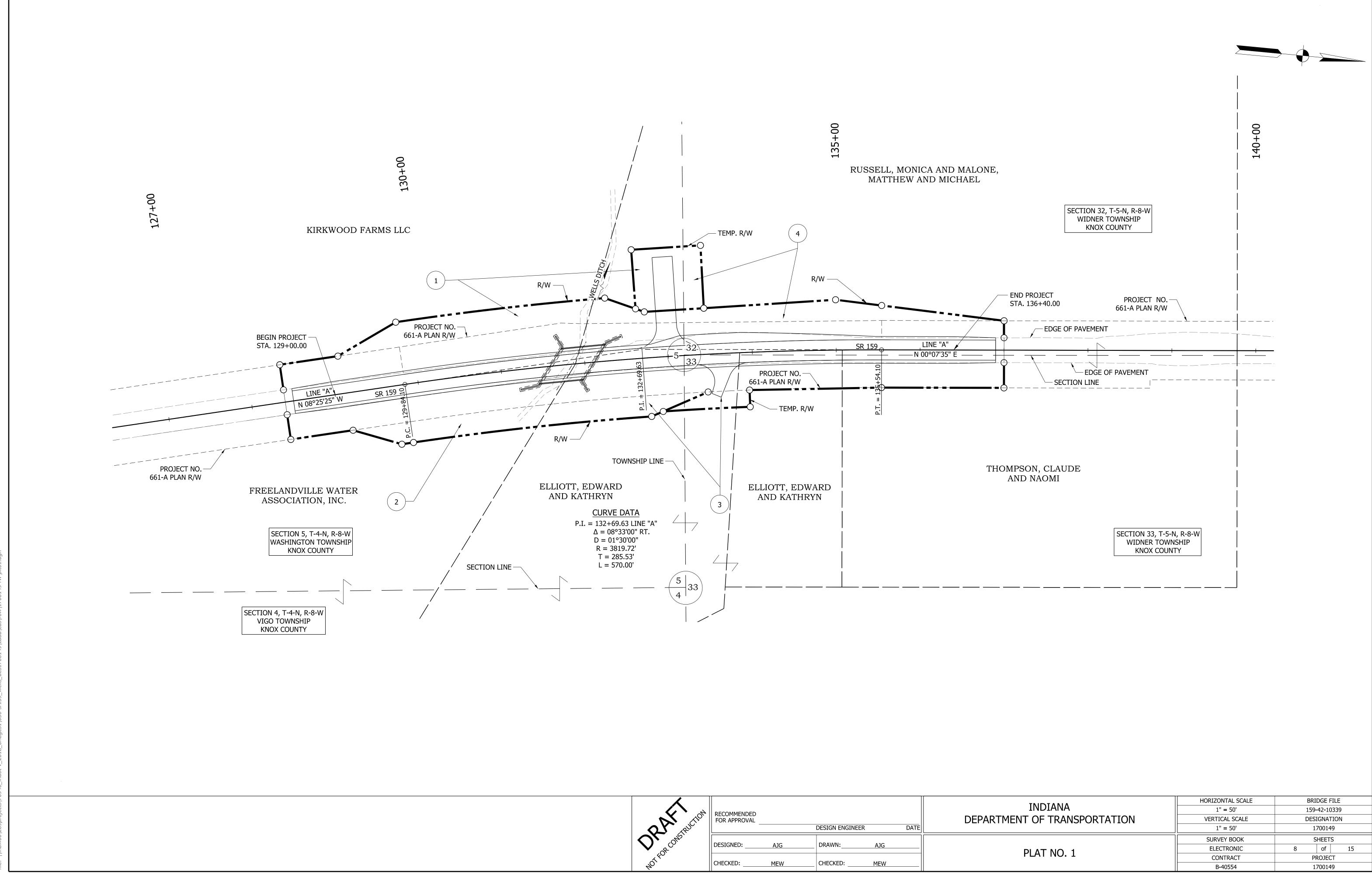
County Surveyor's Records and accepted as the location of the USPLSS corner they represent. The monuments are considered primia facie evidence. One additional monument (Point 203) was found and is not referenced within the Knox County Surveyor's Records. Point No. 200 - Southeast Corner Section 33 Rebar with "Johnson 20000002" cap found 1 inch below grade, per the Knox County Surveyors Records No uncertainties noted Point No. 201 – Center of Section 5 Railroad Spike found 4 inches below grade, per the Knox County Surveyors Records No uncertainties noted Point No. 202 - East Corner Donation 234 Rebar with "Knox County Surveyor" cap found 1 inch below grade, per the Knox County Surveyors Records No uncertainties noted Point No. 203 – Center of Section 32 Railroad Spike found 8 inches below grade, origin unknown No uncertainties noted Point No. 204 - Southeast Corner Section 6 Rebar found flush, per the Knox County Surveyors Records No uncertainties noted Point No. 205 - Southeast Corner Section 4 Rebar with "Knox County Surveyor" cap found flush, per the Knox County Surveyors Records No uncertainties noted Point No. 206 - Southeast Corner Section 5 12"x12" Concrete Monument found 60" above grade, per the Knox County Surveyors Records No uncertainties noted Point No. 208 – Northwest Corner Section 5 Rebar with illegible cap found 3 inches above grade, per the Knox County Surveyors Records No uncertainties noted Point No. 209 - Southwest Corner Section 33 Mag Nail found 1 inch below grade, per the Knox County Surveyors Records No uncertainties noted Point No. 210 - East Quarter Corner Section 32 Rebar found 1 inch below grade, per the Knox County Surveyors Records No uncertainties noted Point No. 211 - Northeast Corner Section 32 No uncertainties noted Point No. 212 – Northeast Corner Section 33 Rebar found 3 inches below grade, per the Knox County Surveyors Records No uncertainties noted Point No. 213 – South Corner Donation 234 Rebar found flush, per the Knox County Surveyors Records No uncertainties noted



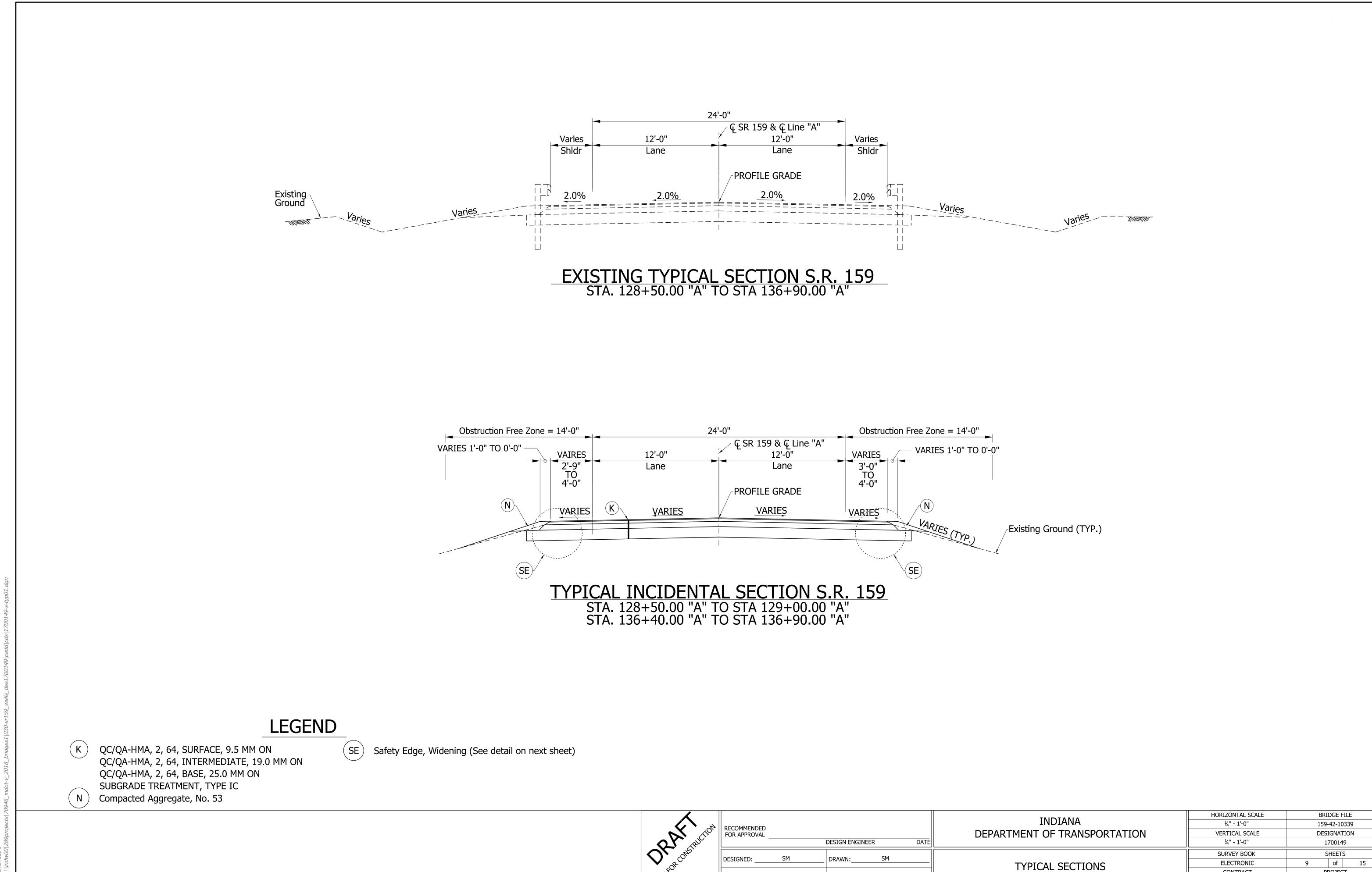




TATATA	HORIZONTAL SCALE	DESIGNATION
INDIANA	N/A	1700149
ARTMENT OF TRANSPORTATION	VERTICAL SCALE	
ARIMENT OF TRANSPORTATION	N/A	
ATTAN GONTROL DOLITH GUDITEN	SURVEY BOOK	SHEETS
CATION CONTROL ROUTE SURVEY	ELECTRONIC	7 of 15
	ELECTRONIC CONTRACT	
VEYOR'S REPORT & REFERENCES		7 of 15

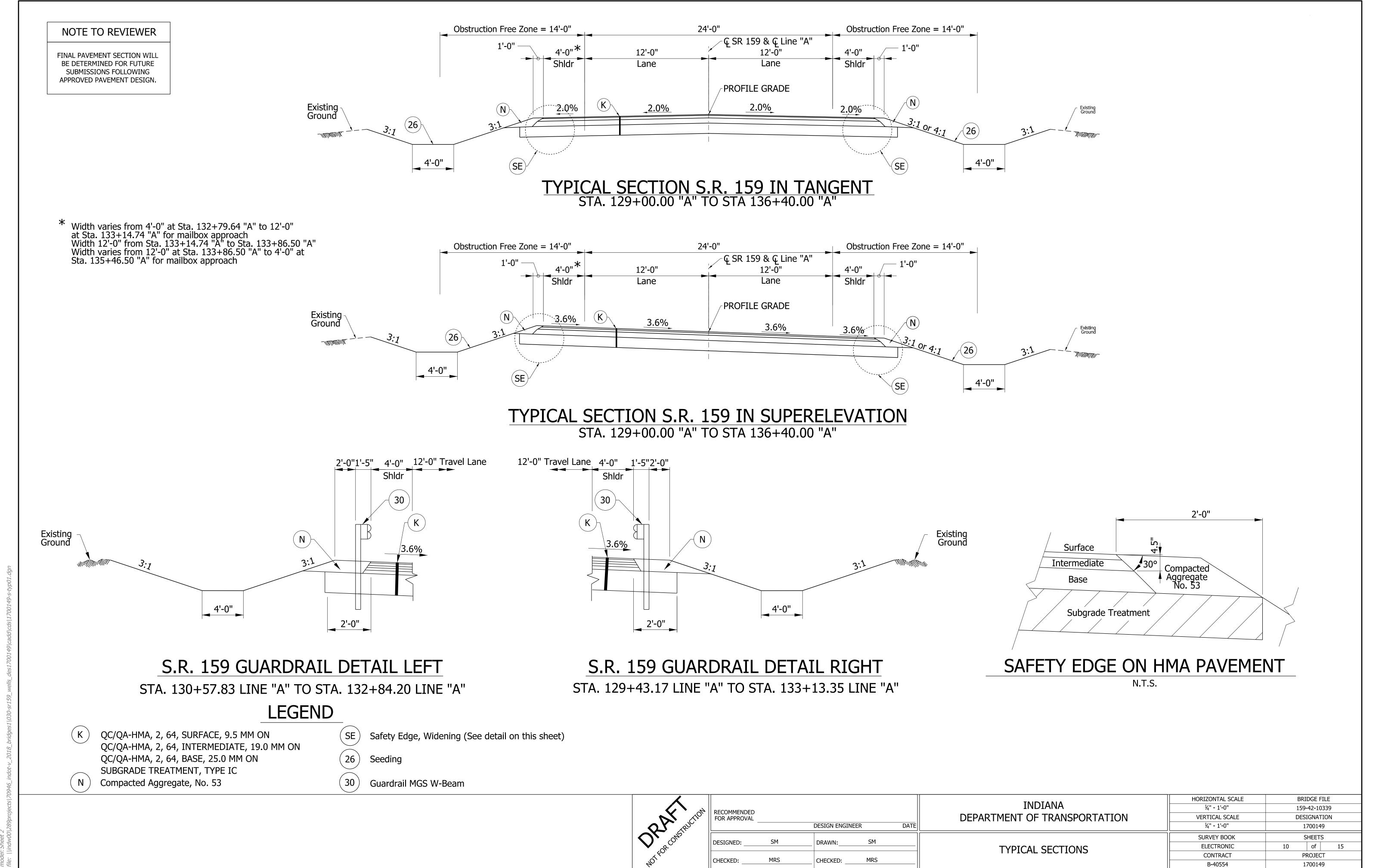


	RECOMMENDED FOR APPROVAL		DESIGN ENGINEER	DA	TE	
	DESIGNED:	AJG	DRAWN:	AJG		
A COL	CHECKED:	MEW	CHECKED:	MEW		

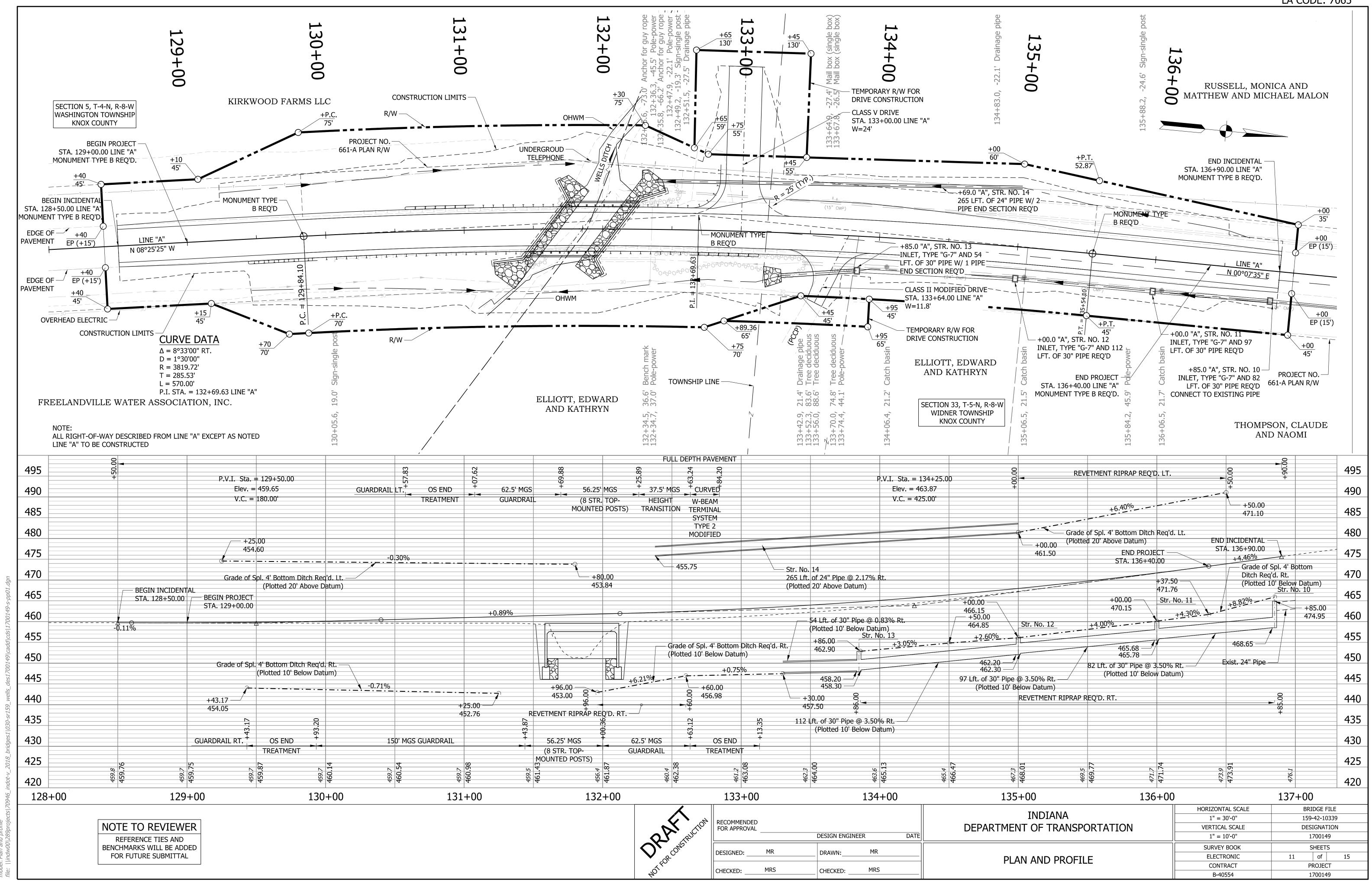


RAT RUCTION	RECOMMENDED FOR APPROVAL		DESIGN ENGINEER		DATE	
	DESIGNED:	SM	DRAWN:	SM		
NOTES	CHECKED:	MRS	CHECKED:	MRS		

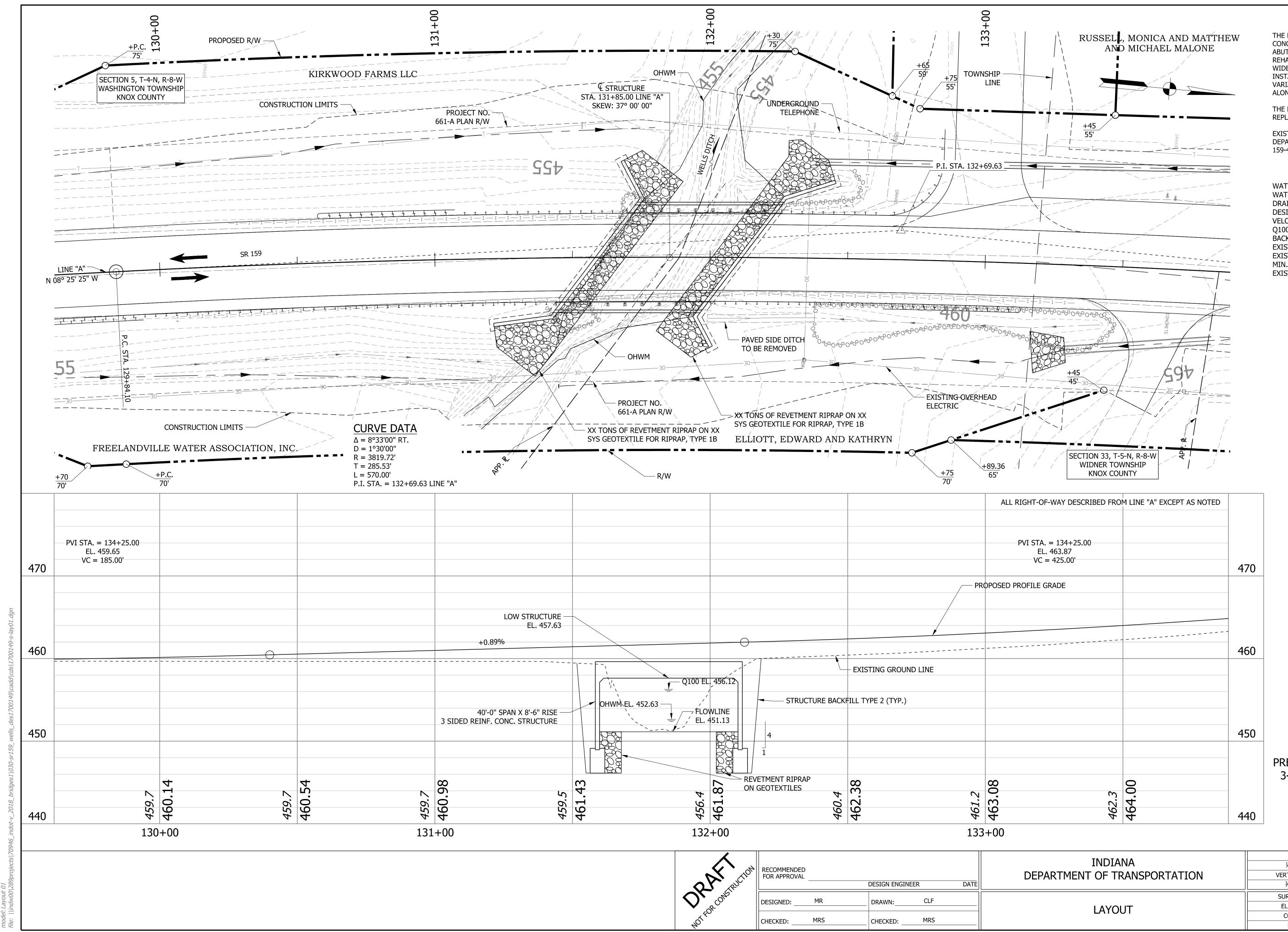
	HORIZONTAL SCALE	BRIDGE FILE				
INDIANA	1/4" - 1'-0"	159-42-10339				
DEPARTMENT OF TRANSPORTATION	VERTICAL SCALE	DESIGNATION				
	<u>1700149</u>					
	SURVEY BOOK	SHEETS				
TYPICAL SECTIONS	ELECTRONIC	9 of 15				
THICAL SECTIONS	CONTRACT	PROJECT				
	B-40554	1700149				



OR AND RUCTION	RECOMMENDED FOR APPROVAL		DESIGN ENGINEER	DATI	
O ^{CORD}	DESIGNED:	SM	DRAWN:	SM	
	CHECKED:	MRS	CHECKED:	MRS	



ekahram 9/2/2020 model: Pl





|--|

THE EXISTING STRUCTURE WAS BUILT IN 1925 AS A CONCRETE BOX BEAM BRIDGE BUILT ON CONCRETE ABUTMENTS. IN 1980 THE STRUCTURE WAS REHABILITATED. THE CONCRETE ABUTMENTS WERE WIDENED, AND ADDITIONAL BOX BEAMS WERE INSTALLED. A NEW DECK WAS PLACED, WITH VARIABLE DEPTH FROM 5" AT THE CURB TO 7" ALONG THE BRIDGE CENTERLINE.

THE EXISTING STRUCTURE IS TO BE REMOVED AND REPLACED.

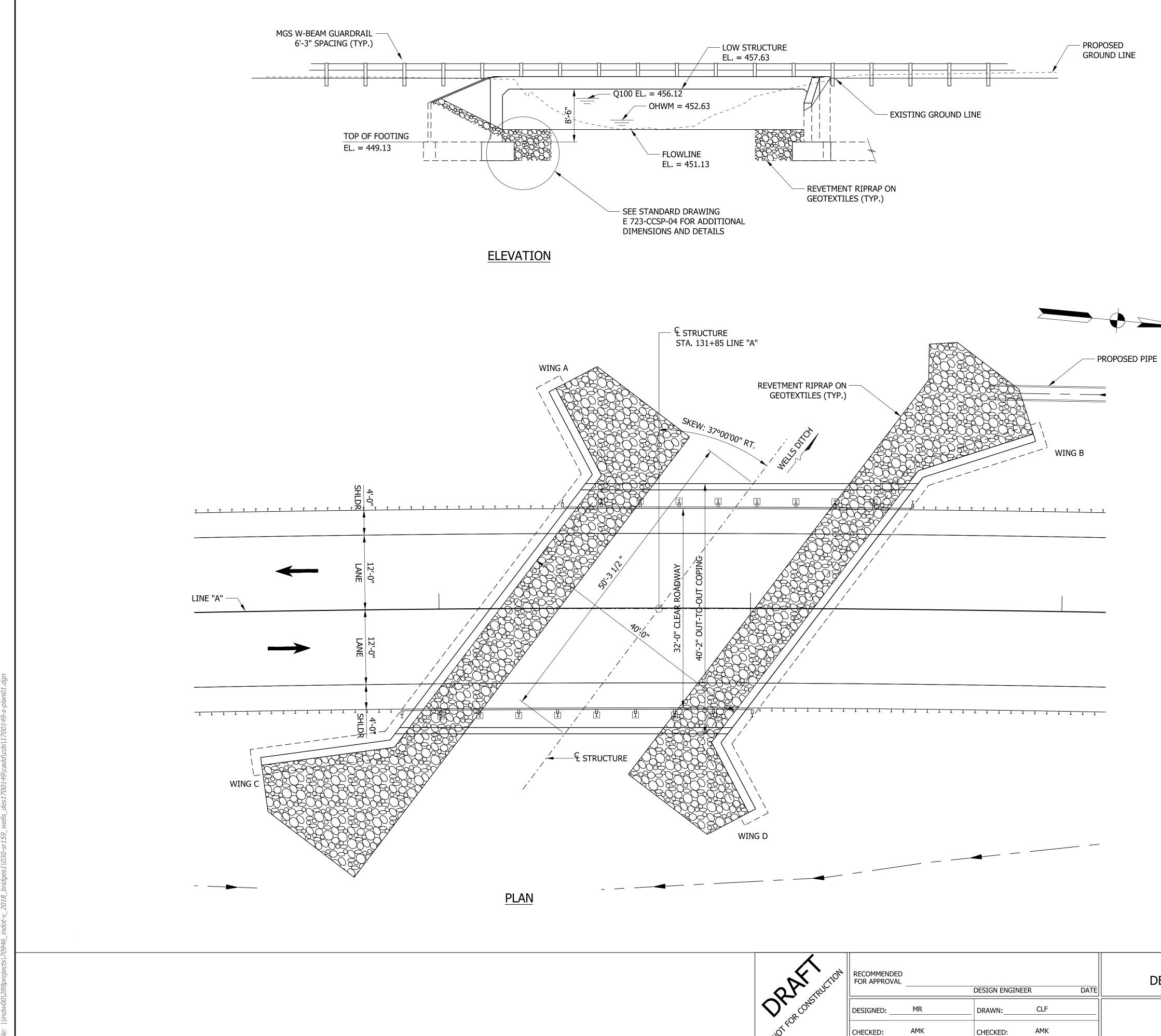
EXISTING PLANS ARE ON FILE WITH THE INDIANA DEPARTMENT OF TRANSPORTATION AS FILE NO. 159-42-6350 B.

HYDRAULIC DATA

WATERWAY OPENING REQUIRED	199.6	
WATERWAY OPENING PROVIDED	199.6	-
DRAINAGE AREA	2.01	SQ MI
DESIGN DISCHARGE, Q100	1,000	
VELOCITY	3.92	FT/S
Q100 ELEV.	456.12	FT
BACKWATER AT Q100	1.21	FT
EXISTING WATERWAY OPENING	99.6	SFT
EXISTING BACKWATER	1.92	FT
MIN. LOW STRUCTURE ELEV. REQ.	457.63	FT
EXISTING LOW STRUCTURE ELEV.	456.69	FT

PRECAST REINFORCED CONCRETE
3-SIDED FLAT TOP STRUCTURE
40'-0" SPAN, 8'-6" RISE
32'-0" CLEAR ROADWAY
SKEW: 37°00'00" RT.
SR 159 OVER WELLS DITCH
KNOX COUNTY

	SCALE	BRIDGE FILE
INDIANA	1/16"=1'-0"	159-42-10339
DEPARTMENT OF TRANSPORTATION	VERTICAL SCALE	DESIGNATION
	³ ₁₆ "=1"−0"	1700149
	SURVEY BOOK	SHEETS
LAYOUT	ELECTRONIC	12 of 15
LATOOT	CONTRACT	PROJECT
	B-40554	1700149



A JUCTION	RECOMMENDED FOR APPROVAL	DESIGN ENGINEER DATE	INDIANA DEPARTMENT OF TRANSPORTATION	HORIZONTAL SCALE $\frac{1}{8}$ " = 1'-0" VERTICAL SCALE $\frac{1}{8}$ " = 1'-0"	BRIDGE FILE 159-42-10339 DESIGNATION 1700149
A CHETT	DESIGNED: MR			SURVEY BOOK	SHEETS
	DESIGNED:MR	DRAWN:CLF	GENERAL PLAN	ELECTRONIC	13 of 15
A ^Y	CHECKED: AMK	CHECKED: AMK		CONTRACT	PROJECT
2				B-40554	1700149

GENERAL NOTES

SURFACE SEAL SHALL BE APPLIED TO ALL EXPOSED FACES OF HEADWALLS, WINGWALLS, AND FACE OF STRUCTURE SECTIONS. SURFACE SEAL MAY BE APPLIED TO PRECAST CONCRETE MEMBERS IN THE SHOP OR IN THE FIELD

A THREE-SIDED ARCH-TOPPED OR TRUE-ARCH STRUCTURE WILL NOT BE PERMITTED AT THIS LOCATION.

FOOTING DIMENSIONS SHALL BE DETERMINED BY THE PRECAST UNIT MANUFACTURER.

ALL DIMENSIONS AND ELEVATIONS ARE IN FEET (FT.), EXCEPT AS NOTED.

MAXIMUM NOMINAL SOIL BEARING RESISTANCE = XXXX PSF.

DESIGN DATA

LIVE LOAD

STRUCTURE SHALL BE DESIGNED FOR HL-93 AND PEDESTRIAN LOADING, IN ACCORDANCE WITH AASHTO LRFD BRIDGE DESIGN SPECIFICATIONS, 8TH EDITION, 2017 AND ITS SUBSEQUENT INTERIMS.

<u>DEAD LOAD</u> DESIGN FOR ACTUAL WEIGHT PLUS 35 PSF FOR FUTURE WEARING SURFACE.

DESIGN STRENGTHS

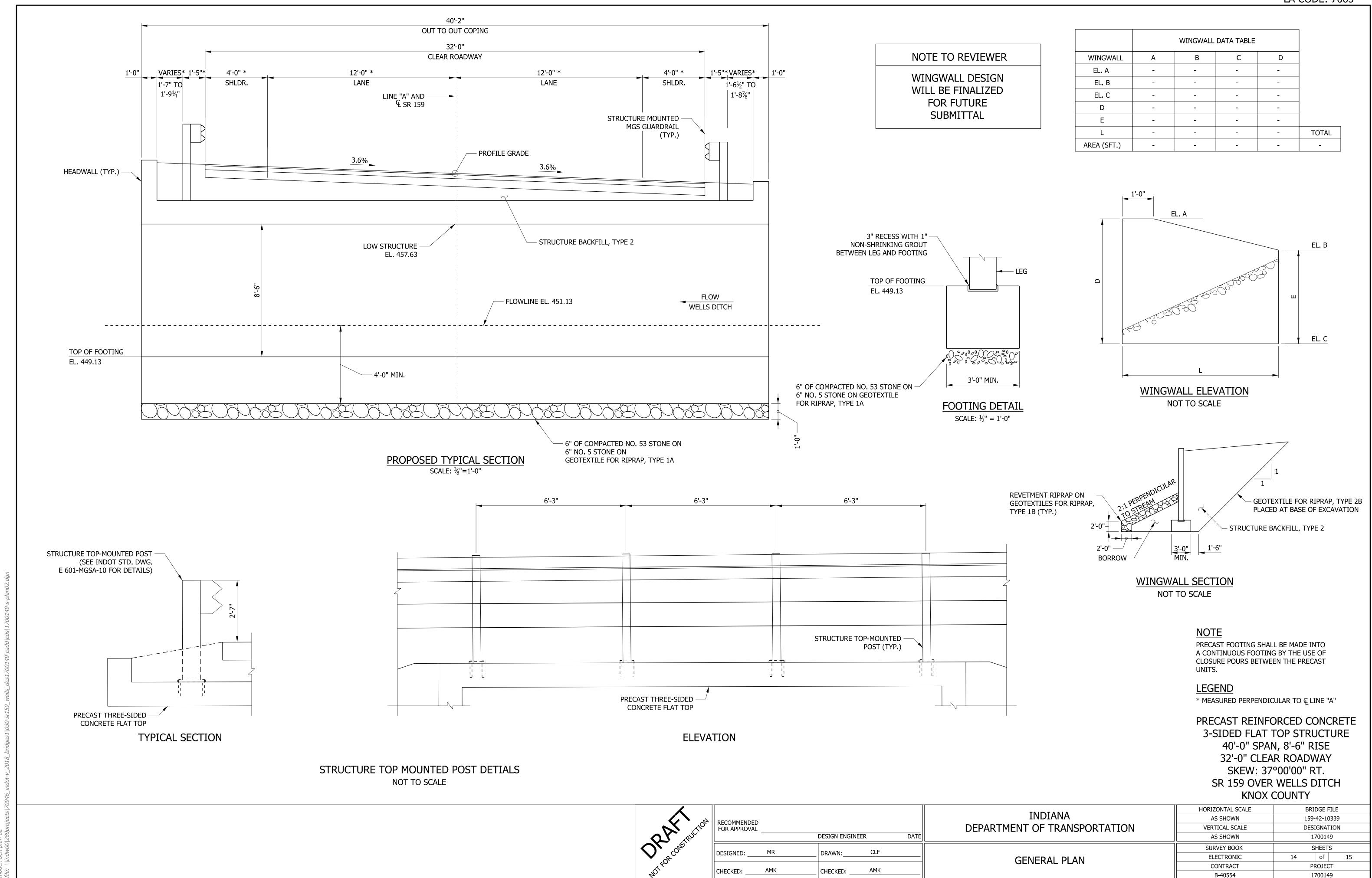
THE MINIMUM DESIGN CONCRETE COMPRESSIVE STRNGTH FOR STRUCTURE SECTIONS SHALL BE 5000 PSI. FOR WINGWALLS, HEADWALLS, AND SPANDREL WALLS, IT SHALL BE 4000 PSI.

REINFORCING BARS fy = 60,000 PSI

NOTE TO REVIEWER

WINGWALL DESIGN WILL BE FINALIZED FOR FUTURE SUBMITTAL

> PRECAST REINFORCED CONCRETE 3-SIDED FLAT TOP STRUCTURE 40'-0" SPAN, 8'-6" RISE 32'-0" CLEAR ROADWAY SKEW: 37°00'00" RT. SR 159 OVER WELLS DITCH KNOX COUNTY



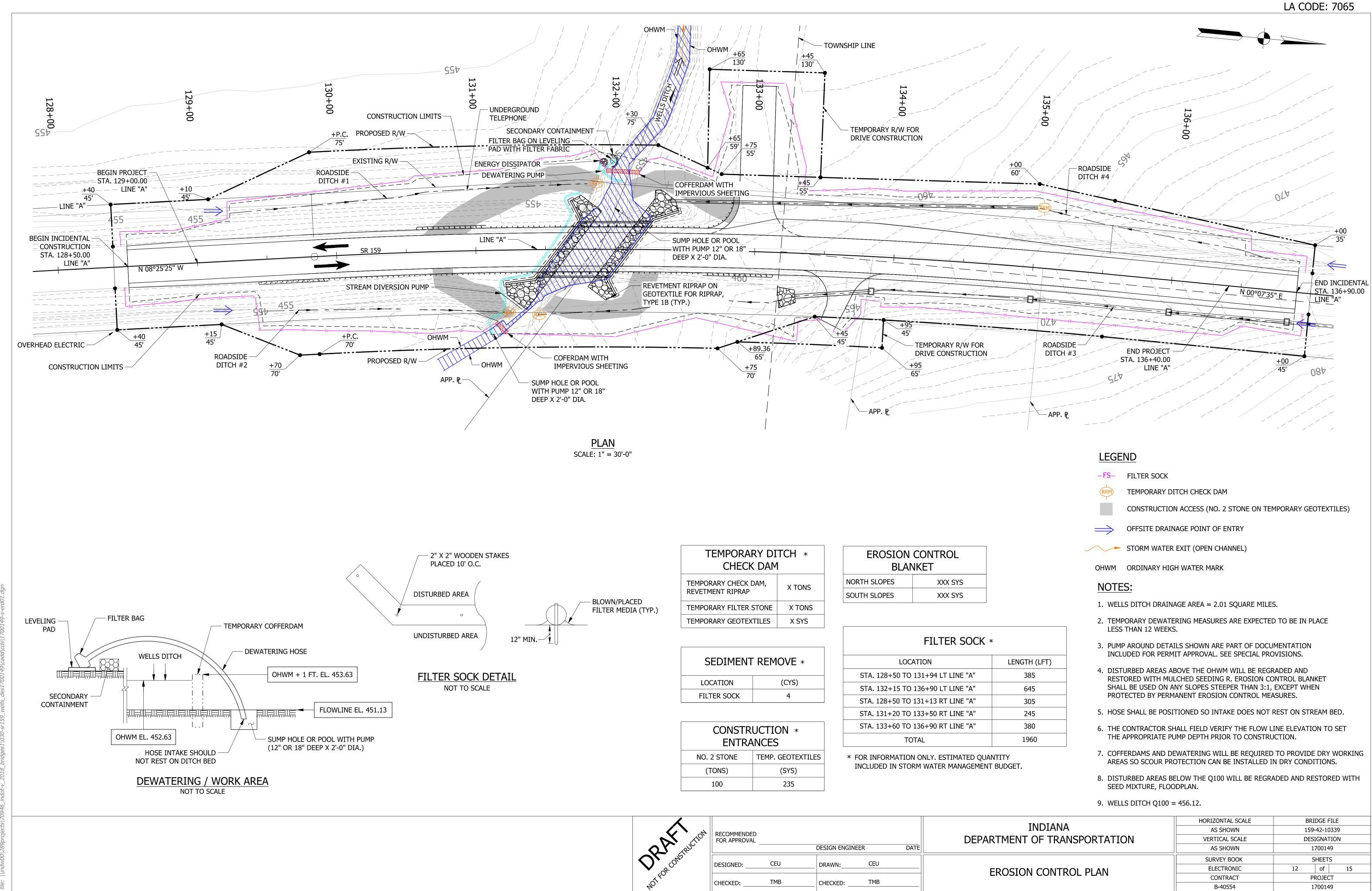
A RUCTION	RECOMMENDED FOR APPROVAL		DESIGN ENGINEE	2	DATE	
OP CONSTRUCT	DESIGNED:	MR	DRAWN:	CLF		
	CHECKED:	АМК	CHECKED:	AMK		

						SURFACE BEYOND R/W LINE																			HMA E		IALS	HMA MATERIA FOR:			E		IC		SINUSOIDAL	23	
LOCATION	DESCRIPTION (APPROACH TYPE OR CLASS)	WIDTH	LENGTH	RADII	DISTANCE BEYOND R/W LINE	TED AGGREGATE BASE	НМА	CONCRETE		GRA	ADE		EXCAVA	ATION	LEAR ZONE AT DRIVE	3, 70, SURFACE 9.5 mr	3, 70, INTERMD. 19.0 m	3, 64, BASE 25.0 mm	PRIME COAT	TACK COAT	JOINT ADHESIVE, SURFACE	ADHESIVE, INTERMEDIA	LIQUID ASPHALT SEALANT	RADE TREATMENT, TYPE J	MILLING, ASPHALT, 1 1/2"	CORREGATIONS,	acted aggregate, no.	REMARKS									
					DIS	COMPAC									5	L	BS. PER S	/D.				JOINT		SUBGI	ω	ED HMA	COMP										
						8			1	2	3	4	CUT	FILL		165	275	880								MILL											
		FT	FT	FT	FT	SYS	SYS	SYS	%	%	%	%	CYS	CYS	FT	SYS	SYS	SYS	SYS	SYS	LFT	LFT	LFT	SYS	SYS	LFT	TONS										
TA. 128+50.00 TO 136+90.00 LINE "A"													X	Х		X	X	X		X	X	X	X	X	X	X	X										
STA. 133+00.00 LT. LINE "A"	CLASS V DRIVE	24	107.0	25	64				2.6	-7.38	0.007				20																						
STA. 133+64.00 RT. LINE "A"	CLASS V DRIVE	11.8	41.0	25	7				3.6 -3.6	7.30	6.4				30 30																						
		11.0	11.0	25	,				5.0	7.51	0.1																										
TOTAL													X	Х		X	X	X		X	X	X	Х	X	X	Х	X										

NOTE TO REVIEWER

ADDITIONAL SUMMARY TABLES WILL BE UPDATED IN FUTURE SUBMITTALS.

DA TRUCTION	RECOMMENDED FOR APPROVAL	DESIGN ENGINEER DATE	INDIANA DEPARTMENT OF TRANSPORTATION	HORIZONTAL SCALE N/A VERTICAL SCALE N/A	BRIDGE FILE 159-42-10339 DESIGNATION 1700149
	DESIGNED: ALM	DRAWN: ALM		SURVEY BOOK	SHEETS
			SUMMARY TABLES	ELECTRONIC	15 of 15
	CHECKED: MRS	CHECKED: MRS	JUNINART TADLEJ	CONTRACT	PROJECT
	CHECKED: MRS			B-40554	1700149



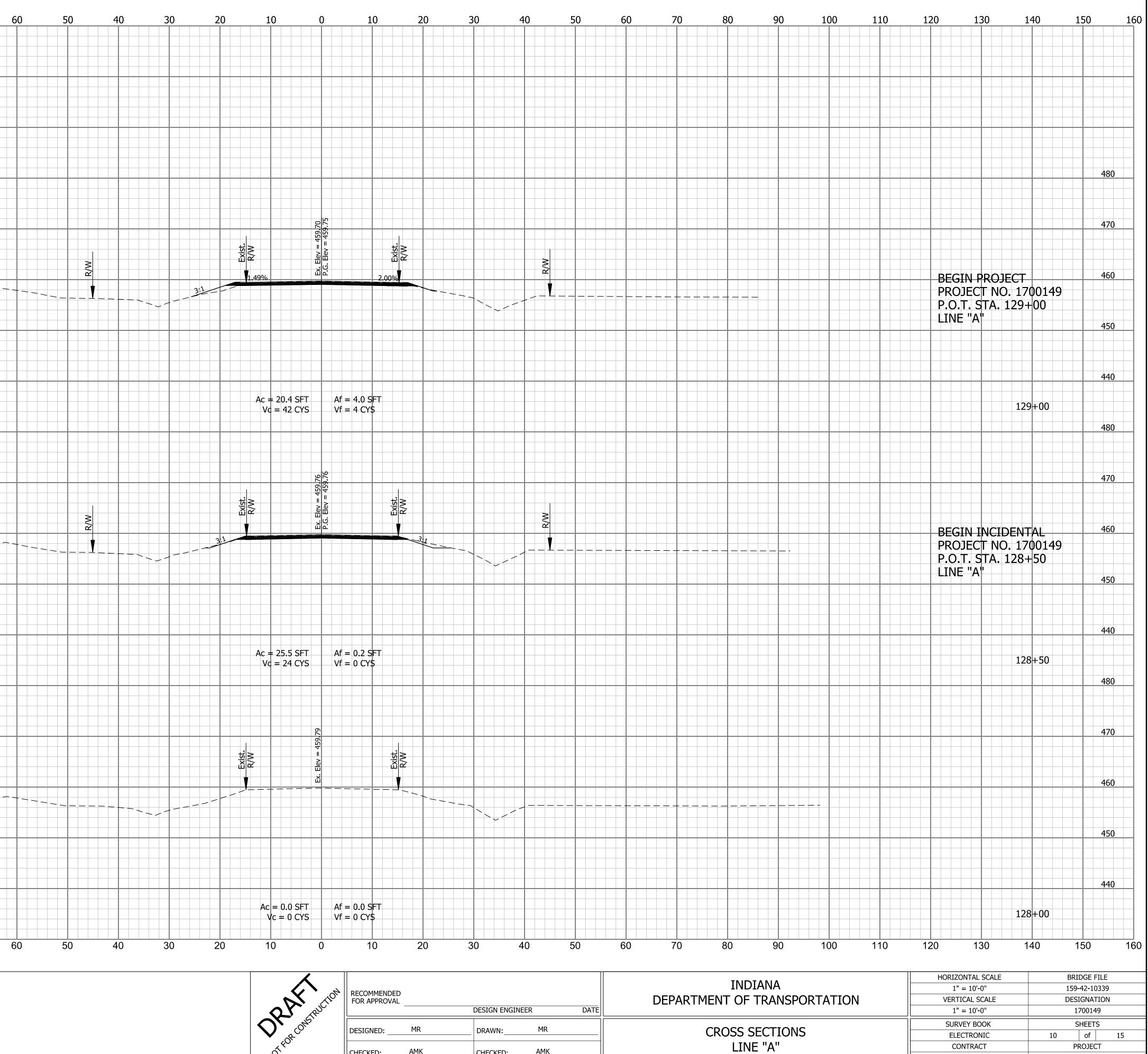


A RUCTION	RECOMMENDED FOR APPROVAL		DESIGN ENGINEER	DATE	
OK CONSTI	DESIGNED:	CEU	DRAWN:	CEU	
	CHECKED:	ТМВ	CHECKED:	ТМВ	

		SOIL CLASSIFICATION	IS
Je getter	MAP SYMBOL	MAP UNIT NAM	
and the second s	AnB	Alvine fine sandy loam, 2 to ! percent slopes	5
The state	Bd	Birds silt loam, rarely flooded	
	EkA	Elkinsville silt loam, 0 to 2	
		percent slopes Hosmer silt loam, 2 to 5	
and the second	HoB2	Percent slopes, eroded Hosmer silt loam, 5 to 10	
and the second se	HoC3	Hosmer silt loam, 5 to 10 percent slopes, severely erod Hosmer silt loam, 10 to 18	ed
and the second sec	HoD3	Hosmer silt loam, 10 to 18 percent slopes, severely erod	ed
	Pb	Patton silt loam	
		Wakeland silt loam, 0 to 2 pe	rcent slopes,
	Wa	frequently flooded	
INDIANA		HORIZONTAL SCALE 1"=100'	BRIDGE FILE 159-42-10339

	HORIZONTAL SCALE	BRIDGE FILE				
INDIANA	1"=100'	159	-42-103	339		
DEPARTMENT OF TRANSPORTATION	VERTICAL SCALE DESIG			ION		
	1"=100' 170014)		
	SURVEY BOOK	9	HEETS			
EROSION CONTROL SOILS MAP	ELECTRONIC	12 of		15		
LRUSION CONTROL SUILS MAP	CONTRACT	PROJECT		г		
	B-40554	1	700149)		

	150	140	130	120	110	100	90	80	70
400									
480									
470									
460									
450									
440									
480									
470									
460									
450									
440									
480									
470									
460									
					+_ +_				
450									
440									
)	150	140	130	120	110	100	90	80	70
)ΤΕ ΤΟ Γ	REVIEWE	R



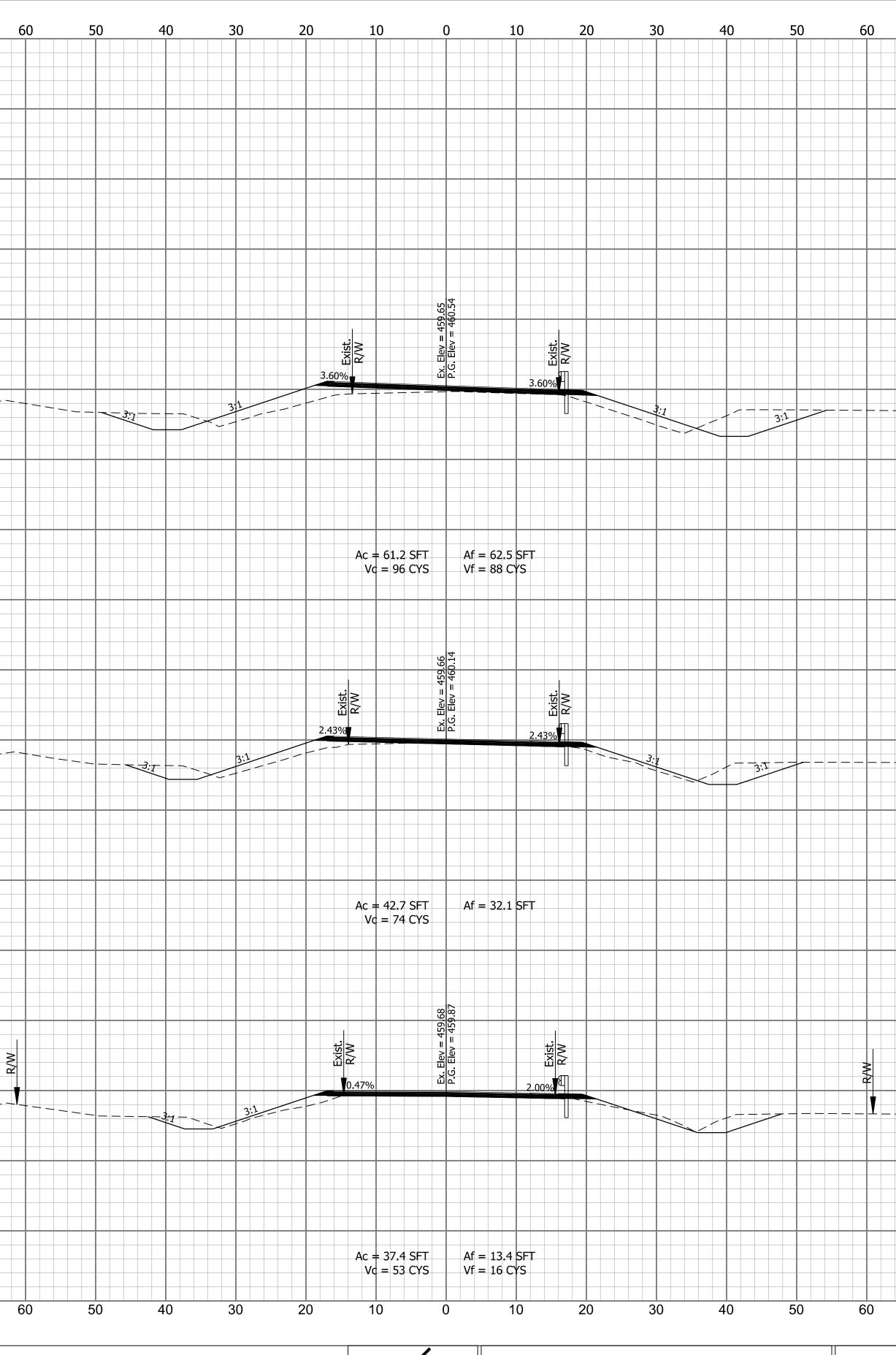
RATERUCTION	RECOMMENDED FOR APPROVAL		DESIGN ENGINEER	DATE	
	DESIGNED:	MR	DRAWN:	MR	
NOTFOT	CHECKED:	АМК	CHECKED:	АМК	

1700149

B-40554

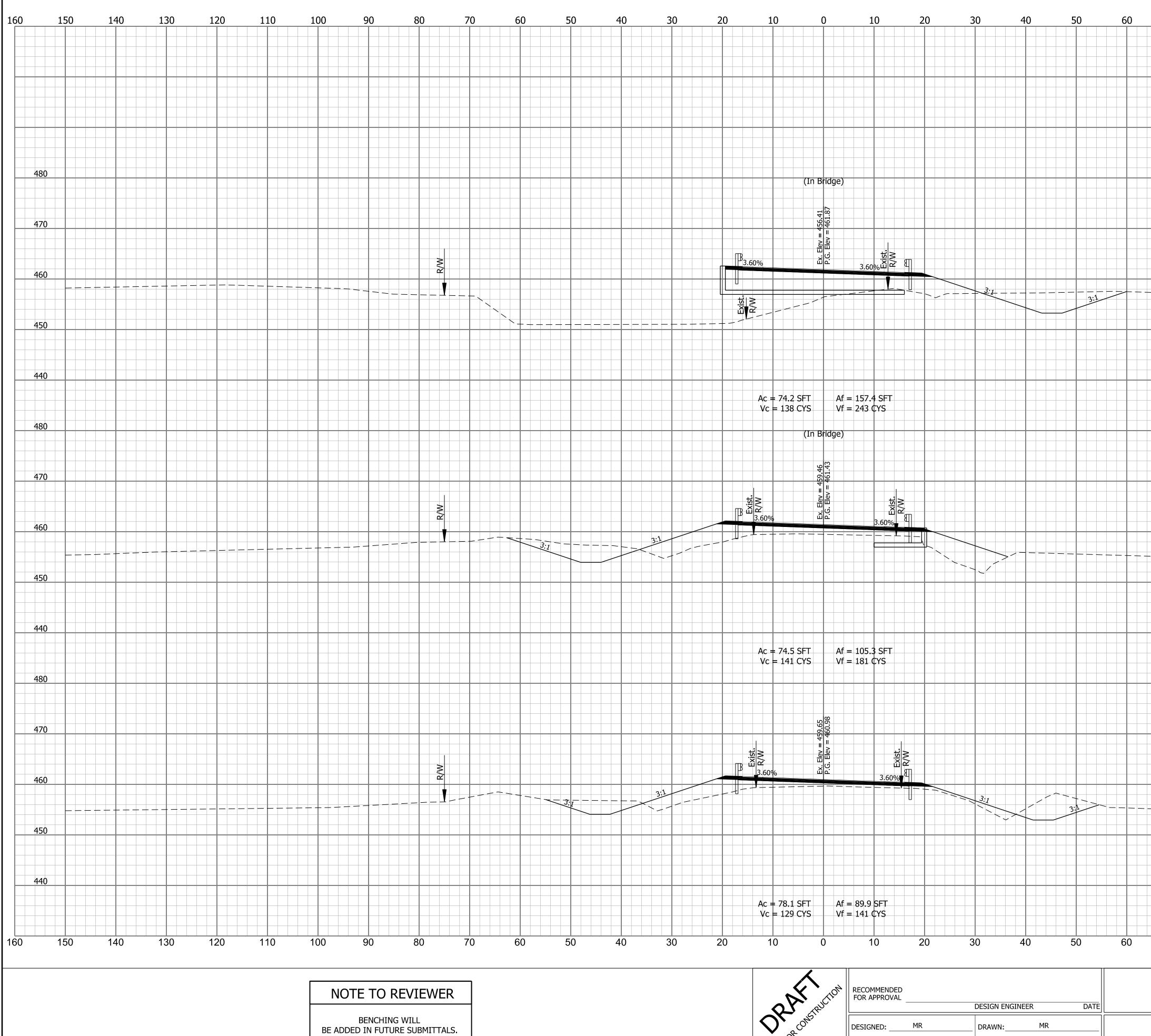
cboothe 9/8/2020 11:36:48 am model: Sheet 2 file: |\indw00\289projects\70946_indot-v_2018_bridges1\030-sr159_wells_des170014.

	150	140	130	120	110	100	90	80	70
480									
470									
								3	
460								R/W	
		+++++	+ + + + - + - + - + - + - + - + - + - +			+ +			
450									
440									
480									
470									
								>	
460								R/W	
450									
440									
480									
470									
460									
									+_ +
450									
A 4 C									
440									
	150	140	130	120	110	100	90	80	70
							דב דר י	REVIEWE	
							BENCHIN	GWILI	



0 A TRUCTION	RECOMMENDED FOR APPROVAL		DESIGN ENGINEER	DATE	
D	DESIGNED:	MR	DRAWN:	MR	
NOTED	CHECKED:	АМК	CHECKED:	АМК	

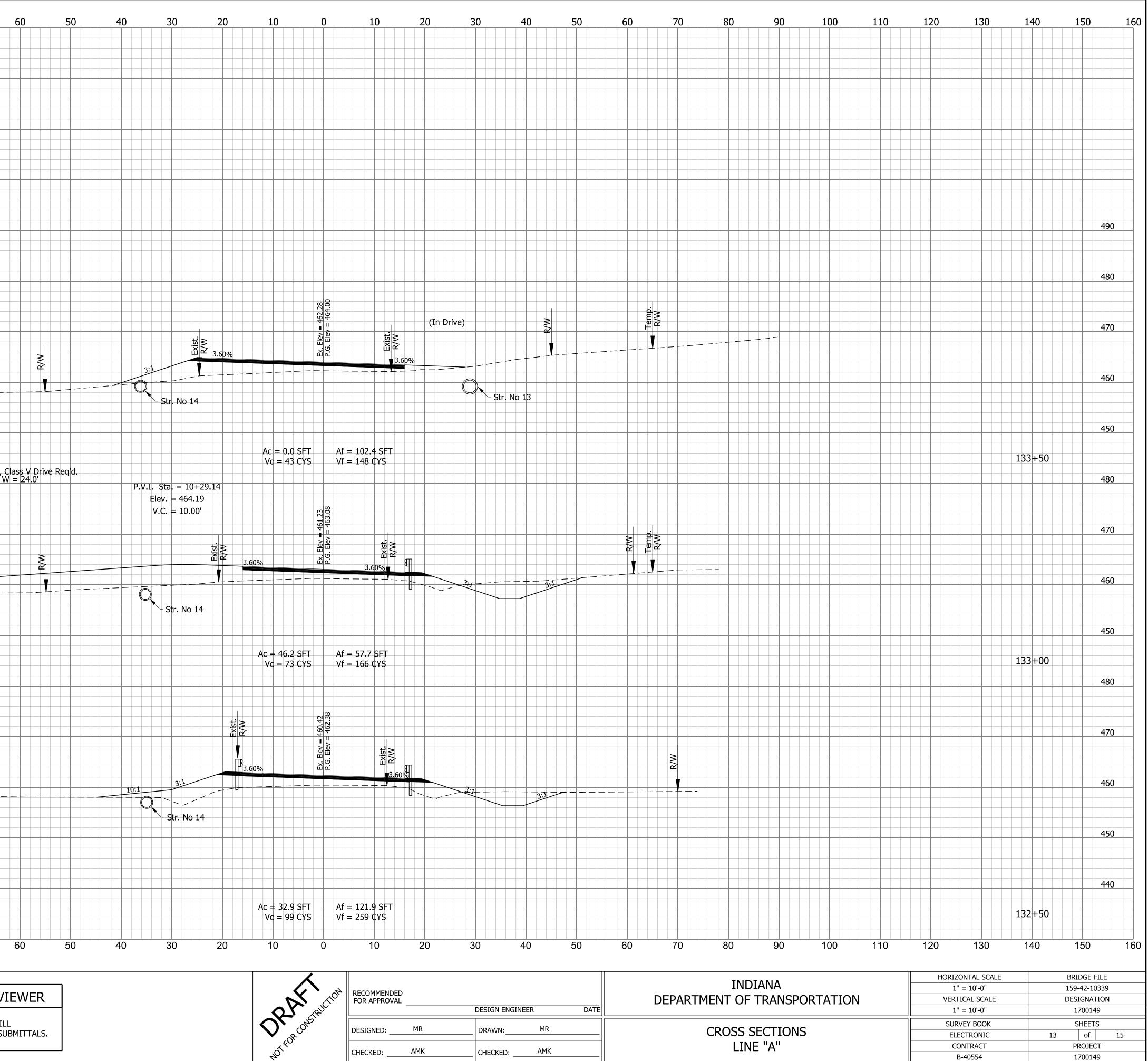
0	70	80	90	100	110	120	130	140	150	160
									4	80
									4	70
	× ×								4	60
									4	50
										40
								130+50		20
									<u></u>	80
										70
									4	70
	R/W									
									4	60
									4.	50
									4	40
								130+00		
									4;	80
									4	70
									4	60
		<u> </u>								
									4	50
									4	40
								129+50		
	70			400		400			450	
)	70	80	90	100	110	120	130	140	150	160
			[ANA				CONTAL SCALE " = 10'-0"		BRIDGE FILE 159-42-10339	
	DEPARTN	IENT OF	TRANSPO	ORTATIO	N		TICAL SCALE " = 10'-0"		DESIGNATIO 1700149	N
		CROSS S		5			RVEY BOOK ECTRONIC	11	SHEETS	15
		LIN	Ξ "Α"				ONTRACT B-40554		PROJECT 1700149	



ORAF ONSTRUCTION	RECOMMENDED FOR APPROVAL		DESIGN ENGINEER	DATE	
O r CONS.	DESIGNED:	MR	DRAWN:	MR	
NOTED	CHECKED:	АМК	CHECKED:	АМК	

	70		80		90		100		11()	 120)	130	1	40	15	0	160
	+										+							
	-										-							
																	480	
	+										+						470	
	>																	
	¶ N N																460	
																	450	
																	440	
														107	2+00			
																	480	
	+																	
	+										+						470	
	× ×																460	
											+							
	-																	
																	」450	
																	440	
														131	.+50			
																	480	
																	470	
	NN NN																	
	2																460	
	-																	
																	450	
	+																	
																	440	
	+																	
	+													131	.+00			
	70		80		90		100		11()	120)	130	1	40	15) C	160
												HORIZ	ZONTAL SCALE			BRIDG	E FILE	
			1	[NDIA	NA							1	" = 10'-0"				-10339	
	Þ۷۲	зтм				P ∩D1	ΔΤΤ	JN				VFR	LICAL SCALE	I		DESTG	NATION	
DE	PAF	RTM		OF TI		PORT	ATI	NC				1	TICAL SCALE " = 10'-0"			170	NATION 0149	
DE	PAF			OF TH SS SEC	RANS CTIO							1 SUF EL			12	1700 SHE	0149 ETS of	15

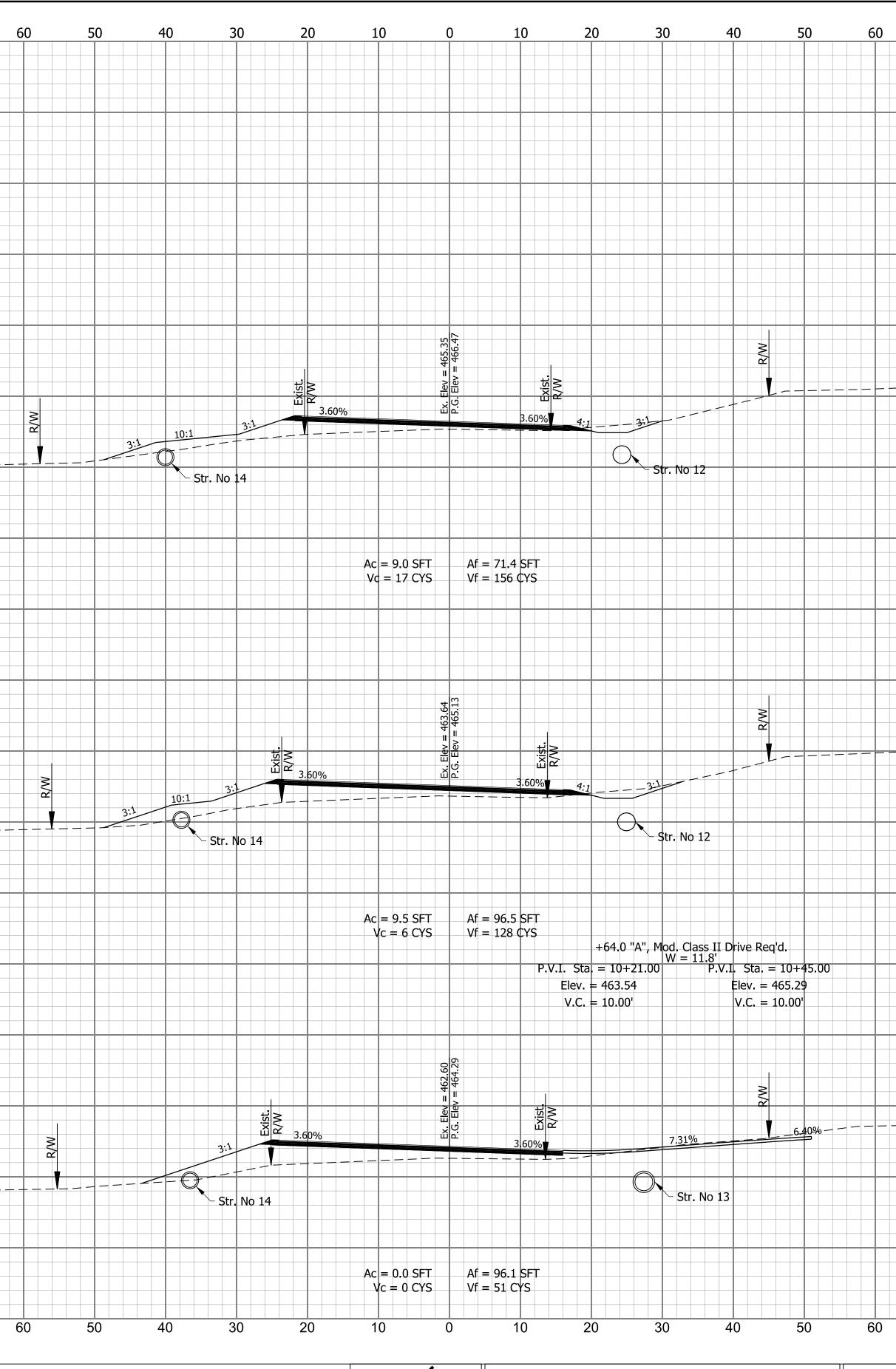
0	150	140	130	120	110	100	90	80	70	6
490										
480										
470										
460										
450										
480									+00.0 "4	\", Clas W =
				Elev. =	= 11+14.14 457.92					
470				V.C. =	10.00'					
			Temp. R/W						7 2006	
460									<u>-7.38%</u>	
450										
480										
470										
									R/W	
460										
450										
440										
	150	140	130	120	110	100	90	80	70	6
								NOT	TE TO RE	EVIE'
								BE ADDE	BENCHING \ D IN FUTURE	SUBM



EWER	A VETION	RECOMMENDED FOR APPROVAL				DATE	
BMITTALS.	R CONSTRUCT	DESIGNED:	MR	DESIGN ENGINEER	MR	DATE	
	NOTE	CHECKED:	АМК	CHECKED:	АМК		

cboothe 9/8/2020 11:36:48 am model:Sheet 5 file: ||indw00\289projects\70946_indot-v_2018_bridges1\030-sr159_wells_des1700149

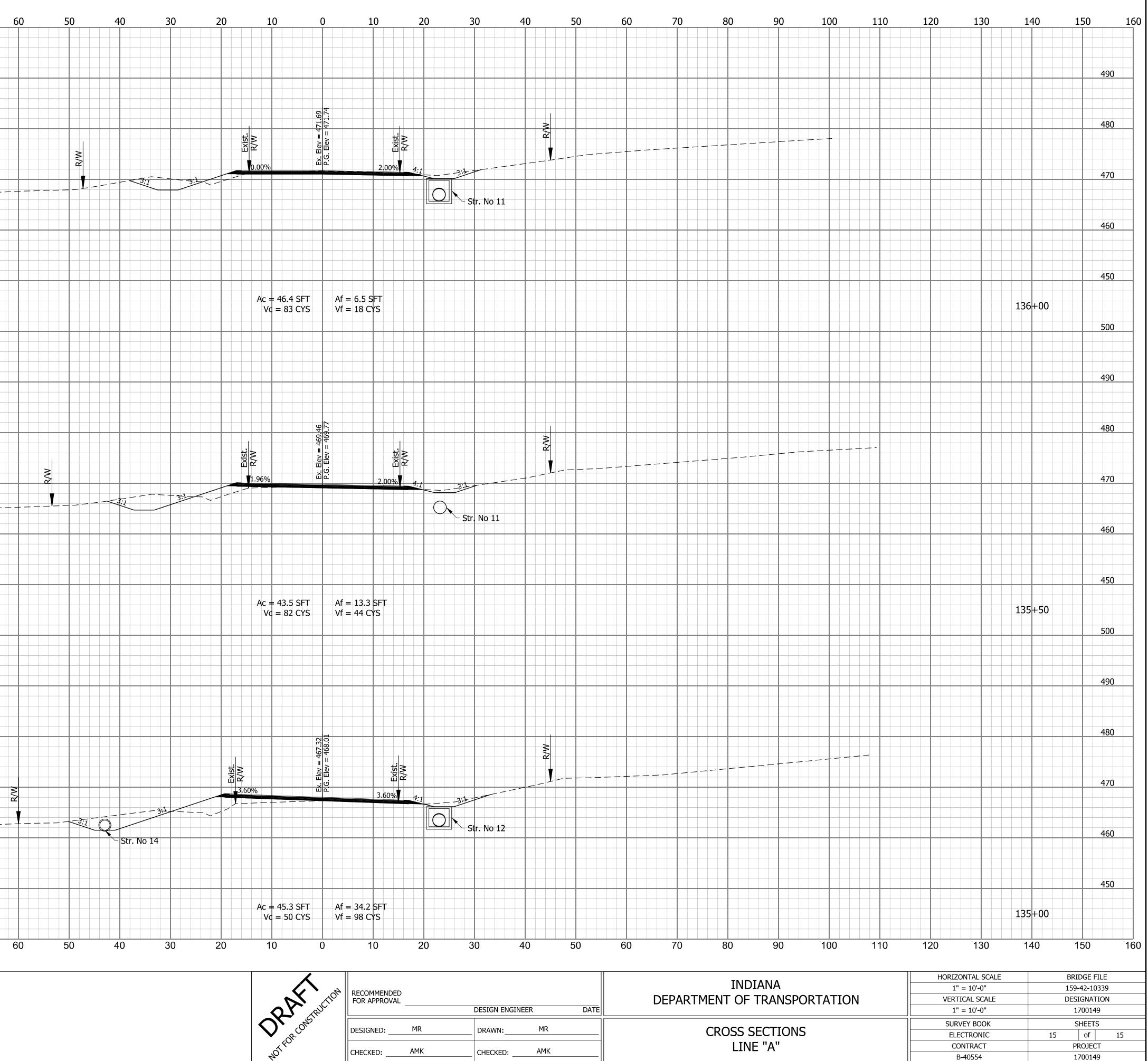
	150	140	130	120	110	100	90	80	70		
500											
490											
480											
470											
460											
450											
400											
490											
480											
470											
460											
450											
490											
480											
470											
460											
450											
	150	140	130	120	110	100	90	80	70		
						NC		REVIEWE	R		
							NOTE TO REVIEWER BENCHING WILL				



0 AF TRUCTION	RECOMMENDED FOR APPROVAL		DESIGN ENGINEER	DATE	
OR CONSTI	DESIGNED:	MR	DRAWN:	MR	
NOTED	CHECKED:	АМК	CHECKED:	АМК	

60	70	80	90	100	110	120	130	140	150	160
									500	
									490)
									480)
									470)
									460)
									450	
								134+50		
									490	
									480)
									470)
									460)
									450)
								134+00		
									490	
									480	
	Temp. R/WP.								470	
·	<u> </u>								470	
									460	
									460	
									450	
								133+64		
60	70	80	90	100	110	120	130	140	150	16
		IND	IANA				ZONTAL SCALE " = 10'-0"		BRIDGE FILE 159-42-10339	
	DEPARTN			ORTATION	N	VER	TICAL SCALE " = 10'-0"		DESIGNATION 1700149	
			SECTIONS	5		SUF	RVEY BOOK ECTRONIC	14	SHEETS	15
		LIN	E "A"			C	ONTRACT B-40554		PROJECT 1700149	

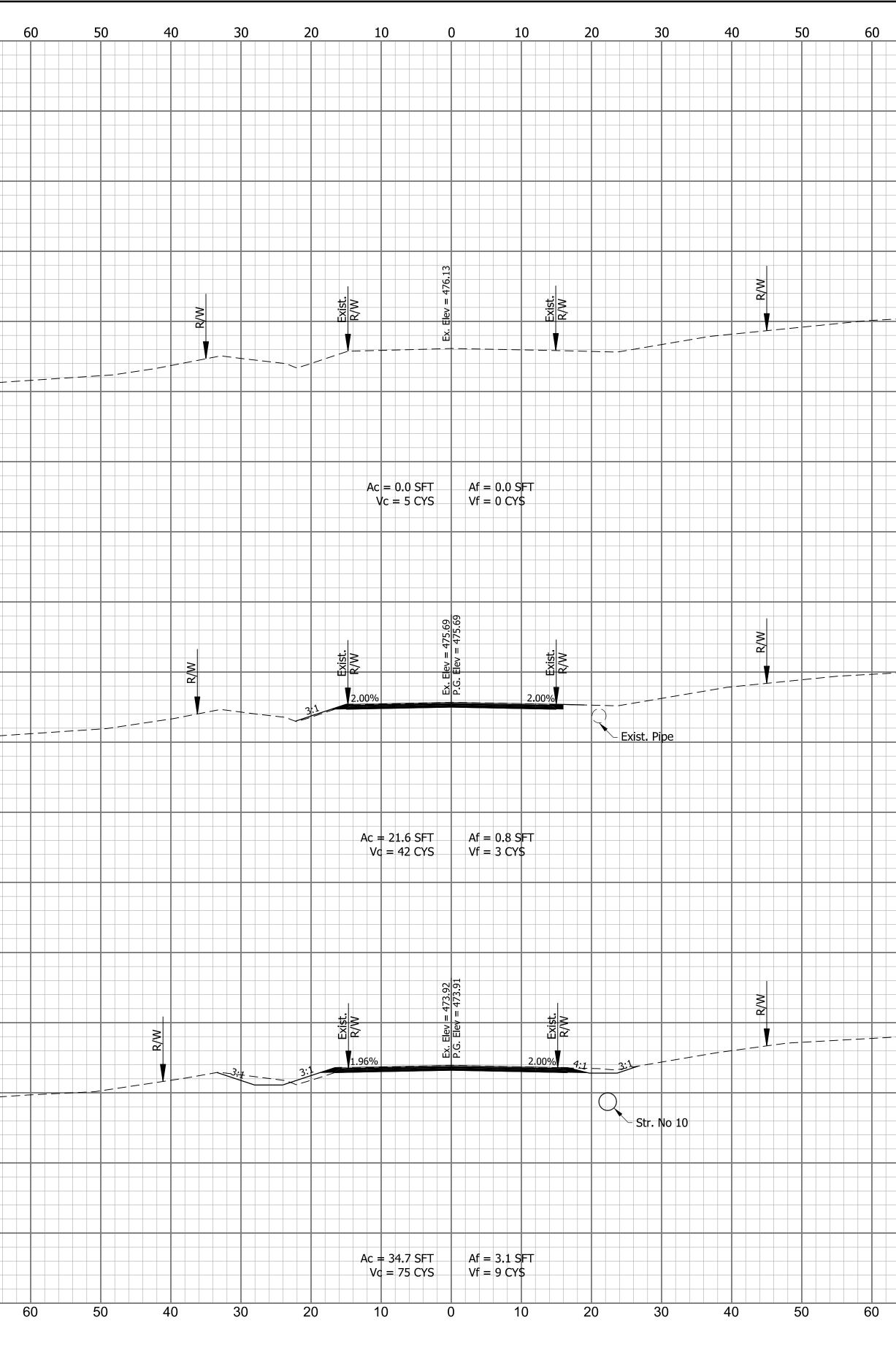
	150	140	130	120	110	100	90	80	70
400									
490									
480									
470									
460									
450									
500									
490									
480									
470									
470									
									+_ +
460									
450									
500									
490									
480									
470									
460									
450									
450									
)	150	140	130	120	110	100	90	80	70
)TF TO I	REVIEWE	R



ORA CONSTRUCTION	RECOMMENDED FOR APPROVAL		DESIGN ENGINEER	DATE	
O ^R CONS ¹	DESIGNED:	MR	DRAWN:	MR	
NOTE	CHECKED:	АМК	CHECKED:	АМК	

cboothe 9/8/2020 11:36:48 am model: Sheet 7 file: ||indw00|289projects|70946_indot-v_2018_bridges1\030-sr159_wells_des170014

	0	150	140	130	120	110	100	90	80	70
										
	500									
	490									
	480									
	470									
	470					= = =				
	460									
	500									
	100									
	490									
	480									
	470									
	460									
	+00									
	500									
	490									
	490									
	470									
150 140 130 120 110 100 90 80 70	460									
150 140 130 120 110 100 90 80 70										
0 150 140 130 120 110 100 90 80 70	ፈናበ									
NOTE TO REVIEWER	J	150	140	130	120	110	100	90	80	70
NOTE TO REVIEWER										
									REVIE/W/F	R
BENCHING WILL										



OPAC ONSTRUCTION	RECOMMENDED FOR APPROVAL		DESIGN ENGINEER	R DATI	<u>_</u>
O RCONS.	DESIGNED:	MR	DRAWN:	MR	-
NOTED	CHECKED:	АМК	CHECKED:	АМК	

	480
	480
	470
	470
	470
	460
	460
	460
	500
	500
	500
	100
	490
	480
PROJECT NO. 1700149	
P.O.T. STA. 136+90	
LINE "A"	470
	460
136+90	
	500
	490
	480
	470
END PROJECT PROJECT NO. 1700149	
P.O.T. STA. 136+40	
LINE "A"	460
	450
136+50	
70 80 90 100 110 120 130 140 15	50 10
	GE FILE
	i2-10339 GNATION
1" = 10'-0" 170	00149
CROSS SECTIONSSURVEY BOOKSHLINE "A"ELECTRONIC15CONTRACTPRO	IEETS

LINE "A"

1700149

B-40554

SR 159 over Wells Ditch Bridge Replacement Knox County, Indiana Des. No. 1700149

Appendix C: Re-Coordination

Good morning, Mr. Connolly:

This increase in right-of-way for this project does not change any of the recommendations in our previous letter. All recommendations in our letter still apply.

Sincerely,

Christie L. Stanifer Environmental Coordinator Indiana Department of Natural Resources Division of Fish & Wildlife 402 West Washington St, Room W273 Indianapolis, IN 46204 Direct: (317) 232-8163 www.dnr.IN.gov

* Please let us know about the quality of our service by taking this brief customer survey.

From: Richard Connolly [mailto:rconnolly@HNTB.com]
Sent: Monday, September 14, 2020 10:18 AM
To: Stanifer, Christie <cstanifer@dnr.IN.gov>
Subject: ER-21976 SR 159 over Wells Ditch Coordination Revision

**** This is an EXTERNAL email. Exercise caution. DO NOT open attachments or click links from unknown senders or unexpected email. ****

Ms. Stanifer,

On November 6, 2019 our subconsultant Kaskaksia, sent you the initial early coordination letter for this project to which you responded on December 12, 2019 (see attached). The initial coordination letter stated that "The project would require the acquisition of 0.7 acre of permanent right-of-way. Proposed right-of-way widths along SR 159 would be 50 feet maximum to the west and 55 feet maximum to the east from centerline. The project limits would be approximately 750 feet in length."

Since then the ROW for the project has increased to a total of approximately 1.7 acres. Proposed ROW widths will now be 80' maximum to the east and 85' maximum to the west from the centerline of SR 159 and 880 feet in total length.

Please let me know if your agency has any additional comments or recommendations based on this

increase to the ROW foot print of this project.

Richard J. Connolly, CPESC

Science Project Manager Environmental Planning Tel (317) 917-5333 Cell (317) 627-5311 Email rconnolly@hntb.com

HNTB CORPORATION

111 Monument Circle Suite 1200, Indianapolis, IN 46204 | www.hntb.com

100+ YEARS OF INFRASTRUCTURE SOLUTIONS

У 🕨 in

This e-mail and any files transmitted with it are confidential and are intended solely for the use of the individual or entity to whom they are addressed. If you are NOT the intended recipient and receive this communication, please delete this message and any attachments. Thank you.



October 5, 2020

Virginia Flynn Kaskaski Engineering Group, LLC 323 Main Street, Suite E Evansville, Indiana 47708

Dear Ms. Flynn:

The revised project to replace the bridge that carries State Road 159 over Wells Ditch in Knox County, Indiana (Des No. 1700149), as referred to in your letter received November 6, 2019, will cause a conversion of prime farmland.

The attached packet of information is for your use completing Parts VI and VII of the AD-1106. After completion, the federal funding agency needs to forward one copy to NRCS for our records.

If you need additional information, please contact John Allen at 317-295-5859.

Sincerely,



RICK NEILSON State Soil Scientist

Enclosures

FA	U.S. Departmer	5		ATING								
PART I (To be completed by Federal Agency	PART I (To be completed by Federal Agency)				Date Of Land Evaluation Request							
Name of Project DES1700149_SR15	·											
Proposed Land Use					ndiana							
PART II (To be completed by NRCS)		Date Regi	uest Received		1	ompleting For	m:					
Does the site contain Prime, Unique, Statewic (If no, the FPPA does not apply - do not comp	? YI	YES NO Acres Irrigated A				Farm Size						
Major Crop(s)	Farmable Land In Govt.	Jurisdiction		Amount of F	armland As	Defined in FP	'PA					
Corn	Acres: 296184 % 88	5		Acres: 258	320-% 7	7						
Name of Land Evaluation System Used LESA	Name of State or Local S	ite Assessn	nent System	Date Land Evaluation Returned by NRCS 10/5/2020								
PART III (To be completed by Federal Agence	;y)			Alternative Site Rating								
A. Total Acres To Be Converted Directly				Site A 0.02	Site B	Site C	Site D					
B. Total Acres To Be Converted Indirectly				0.02								
C. Total Acres In Site				0.78								
PART IV (To be completed by NRCS) Land	Evaluation Information			0.70								
A. Total Acres Prime And Unique Farmland				0.61								
B. Total Acres Statewide Important or Local Ir	mportant Farmland			0.61								
C. Percentage Of Farmland in County Or Loc	•			<0.00								
D. Percentage Of Farmland in Govt. Jurisdicti	ve Value		80									
PART V (To be completed by NRCS) Land E	PART V (To be completed by NRCS) Land Evaluation Criterion											
Relative Value of Farmland To Be Converted (Scale of 0 to 100 Points) PART VI (To be completed by Federal Agency) Site Assessment Criteria			Maximum	64 Site A	Site B	Site C	Site D					
(Criteria are explained in 7 CFR 658.5 b. For Co 1. Area In Non-urban Use	orridor project use form NRCS-	CPA-106)	Points (15)	15								
2. Perimeter In Non-urban Use			(10)	10								
3. Percent Of Site Being Farmed			(20)	16								
4. Protection Provided By State and Local Go	overnment		(20)	0								
5. Distance From Urban Built-up Area			(15)	15								
6. Distance To Urban Support Services			(15)	10								
7. Size Of Present Farm Unit Compared To A	Average		(10)	5								
8. Creation Of Non-farmable Farmland			(10)	0								
9. Availability Of Farm Support Services			(5)	3								
10. On-Farm Investments			(20)	15								
11. Effects Of Conversion On Farm Support S	Services		(10)	0								
12. Compatibility With Existing Agricultural Us	se		(10)	0								
TOTAL SITE ASSESSMENT POINTS		160	89	0	0	0						
PART VII (To be completed by Federal Ag	PART VII (To be completed by Federal Agency)											
Relative Value Of Farmland (From Part V)		100	64	0	0	0						
Total Site Assessment (From Part VI above o	r local site assessment)		160	89	0	0	0					
TOTAL POINTS (Total of above 2 lines)			260	153	0	0 ment Used?	0					
Site Selected: A	Date Of Selection 10/6/202	20		Yes								
Reason For Selection:												

Date: 10/6/2020

SR 159 over Wells Ditch Bridge Replacement Knox County, Indiana Des. No. 1700149

Appendix D: Public Involvement

(Appendix to be populated after PI requirements are completed)

SR 159 over Wells Ditch Bridge Replacement Knox County, Indiana Des. No. 1700149

Appendix E: Additional Information

From:	Engstrom, Maryssa H
To:	Richard Connolly
Cc:	Rehder, Crystal
Subject:	RE: Des 1700149 Waters Report - Revised area
Date:	Wednesday, September 16, 2020 2:50:33 PM
Attachments:	image002.png

Hello Richard,

Thanks for giving us a chance to comment. We also reviewed the area and agree that the area investigated is representative of the entire area due to topography causing water to drain to the investigated stream and we believe WOTUS does demonstrate ROW is mowed with uniform veg. This is slightly unusual, but in this case we agree the approved WOTUS can be used moving forward.

Thanks again!

Maryssa H. Engstrom Vincennes District, Ecology and Waterway Permitting Office INDOT Environmental Services 100 N Senate Ave, Room 642-ES Indianapolis, IN 46204 Phone: (317).234.5241

From: Richard Connolly <rconnolly@HNTB.com>
Sent: Tuesday, September 15, 2020 3:14 PM
To: Engstrom, Maryssa H <MEngstrom@indot.IN.gov>
Subject: Des 1700149 Waters Report - Revised area

**** This is an EXTERNAL email. Exercise caution. DO NOT open attachments or click links from unknown senders or unexpected email. ****

Maryssa,

Good afternoon. I've got a Waters Report question I'd like to run by you regarding the project area shown on the Approved Waters Report.

This waters report was approved by Nick Cooper back in February 2020. Since approval of the Waters Report the projects construction limits, right-of-way, and project area have expanded somewhat from what was shown in the waters report as the "investigated area". See attached pdfs for the project area in the initial Waters Report and a sketch of the revised project limits. The red "investigated area" shown in the graphic is from the waters report. The yellow is the current construction limits.

I'm trying to determine whether an amendment or revision will be required for this increase. Based on the photos in the initial waters report and a look through the google earth street view it doesn't look like there are any additional features within the construction limits. Additionally, any

From:	Foheybreting, Nicole K
То:	Richard Connolly
Subject:	RE: Des 1700149 RFI Project area
Date:	Tuesday, September 15, 2020 2:20:51 PM
Attachments:	image004.png
	image005.png
	image006.png
	image007.png
	image008.png
	image009.png
	image011.png

Greetings Richard -

It does not appear as though significant project changes have occurred and additional recommendations are not needed. An addendum is not warranted and the updates can be summarized in the environmental document.

Sincerely, Nicole

Nicole Fohey-Breting

Site Assessment & Management (SAM) Specialist 100 North Senate Avenue RM N642 Indianapolis, Indiana 46204 Office: (317) 232-0626 Email: NFoheyBreting@indot.in.gov

The Site Assessment and Management (SAM) Manual can be found at http://www.in.gov/indot/2523.htm

Be sure to refer to the updated information in the SAM Manual for document preparation and submission.

From: Richard Connolly <rconnolly@HNTB.com>
Sent: Tuesday, September 15, 2020 1:45 PM
To: Foheybreting, Nicole K <NFoheyBreting@indot.IN.gov>
Subject: Des 1700149 RFI Project area

**** This is an EXTERNAL email. Exercise caution. DO NOT open attachments or click links from unknown senders or unexpected email. ****

Nicole,

Good afternoon. I've got a RFI question I'd like to run by you regarding the project area shown on the RFI.

You had approved the RFI for this project back in December of 2019. Since approval of the RFI the projects construction limits, right-of-way, and project area have expanded somewhat from what was shown in the RFI as the "project area". See attached pdfs for the initial RFI project area and a sketch of the revised project limits. The red "investigated area" shown in the graphic is from the waters report. The yellow is the current construction limits.

I'm trying to determine whether an amendment will be required for this increase. The only thing that would change in an amendment is the distances to the closest resource, no additional resources would be within the project area.

Let me know what you think or call if you would like to discuss further.

Thanks. **Richard J. Connolly, CPESC** Science Project Manager Environmental Planning **Tel** (317) 917-5333 **Cell** (317) 627-5311 **Email** <u>rconnolly@hntb.com</u>

HNTB CORPORATION

111 Monument Circle Suite 1200, Indianapolis, IN 46204 | www.hntb.com

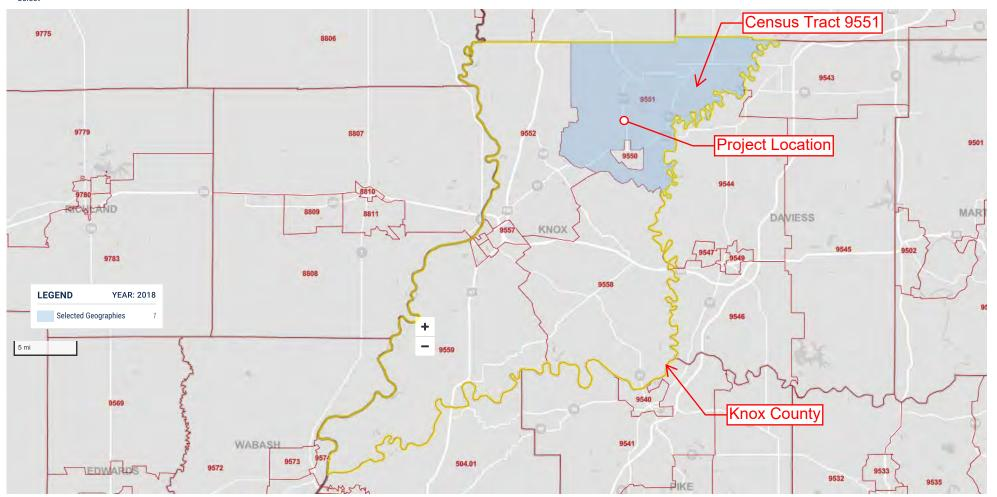
100+ YEARS OF INFRASTRUCTURE SOLUTIONS



This e-mail and any files transmitted with it are confidential and are intended solely for the use of the individual or entity to whom they are addressed. If you are NOT the intended recipient and receive this communication, please delete this message and any attachments. Thank you.



Select



HISPANIC OR LATINO ORIGIN BY RACE



Note: This is a modified view of the original table produced by the U.S. Census Bureau. This download or printed version may have missing information from the original table.

	Knox County, Indiana	Census Tract 9551, Knox County, Indiana	
Label	Estimate	Estimate	
✓ Total:	37,409	3,050	
✓ Not Hispanic or Latino:	36,692	3,021	
White alone	34,727	3,006	
Black or African American alone	1,070	0	
American Indian and Alaska Native alone	36	0	
Asian alone	299	2	
Native Hawaiian and Other Pacific Islander alone	47	0	
Some other race alone	16	0	
✓ Two or more races:	497	13	
Two races including Some other race	0	0	
Two races excluding Some other race, and three or more races	497	13	
✓ Hispanic or Latino:	717	29	
White alone	508	29	
Black or African American alone	12	0	
American Indian and Alaska Native alone	0	0	
Asian alone	0	0	
Native Hawaiian and Other Pacific Islander alone	10	0	
Some other race alone	171	0	
· · · -		~	

HISPANIC OR LATINO ORIGIN BY RACE

Survey/Program: American Community Survey Universe: Total population Year: 2018 Estimates: 5-Year Table ID: B03002

Although the American Community Survey (ACS) produces population, demographic and housing unit estimates, it is the Census Bureau's Population Estimates Program that produces and disseminates the official estimates of the population for the nation, states, counties, cities, and towns and estimates of housing units for states and counties.

Source: U.S. Census Bureau, 2014-2018 American Community Survey 5-Year Estimates

Data are based on a sample and are subject to sampling variability. The degree of uncertainty for an estimate arising from sampling variability is represented through the use of a margin of error. The value shown here is the 90 percent margin of error. The margin of error can be interpreted roughly as providing a 90 percent probability that the interval defined by the estimate minus the margin of error and the estimate plus the margin of error (the lower and upper confidence bounds) contains the true value. In addition to sampling variability, the ACS estimates are subject to nonsampling error (for a discussion of nonsampling variability, see ACS Technical Documentation). The effect of nonsampling error is not represented in these tables.

While the 2014-2018 American Community Survey (ACS) data generally reflect the February 2013 Office of Management and Budget (OMB) definitions of metropolitan and micropolitan statistical areas; in certain instances the names, codes, and boundaries of the principal cities shown in ACS tables may differ from the OMB definitions due to differences in the effective dates of the geographic entities.

Estimates of urban and rural populations, housing units, and characteristics reflect boundaries of urban areas defined based on Census 2010 data. As a result, data for urban and rural areas from the ACS do not necessarily reflect the results of ongoing urbanization.

Explanation of Symbols:

An "**" entry in the margin of error column indicates that either no sample observations or too few sample observations were available to compute a standard error and thus the margin of error. A statistical test is not appropriate.

An "-" entry in the estimate column indicates that either no sample observations or too few sample observations were available to compute an estimate, or a ratio of medians cannot be calculated because one or both of the median estimates falls in the lowest interval or upper interval of an open-ended distribution, or the margin of error associated with a median was larger than the median itself.

An "-" following a median estimate means the median falls in the lowest interval of an open-ended distribution.

An "+" following a median estimate means the median falls in the upper interval of an open-ended distribution.

An "***" entry in the margin of error column indicates that the median falls in the lowest interval or upper interval of an open-ended distribution. A statistical test is not appropriate.

An "*****" entry in the margin of error column indicates that the estimate is controlled. A statistical test for sampling variability is not appropriate.

An "N" entry in the estimate and margin of error columns indicates that data for this geographic area cannot be displayed because the number of sample cases is too small.

An "(X)" means that the estimate is not applicable or not available.

Supporting documentation on code lists, subject definitions, data accuracy, and statistical testing can be found on the American Community Survey website in the Technical Documentation section.

Sample size and data quality measures (including coverage rates, allocation rates, and response rates) can be found on the American Community Survey website in the Methodology section.

POVERTY STATUS IN THE PAST 12 MONTHS BY SEX BY AGE



Note: This is a modified view of the original table produced by the U.S. Census Bureau. This download or printed version may have missing information from the original table.

	Knox County, Indiana	Census Tract 9551, Knox County, Indiana
Label	Estimate	Estimate
✓ Total:	34,977	2,983
➤ Income in the past 12 months below poverty level:	6,009	203
✓ Male:	2,811	91
Under 5 years	459	12
5 years	72	2
6 to 11 years	376	0
12 to 14 years	119	0
15 years	26	0
16 and 17 years	60	8
18 to 24 years	503	12
25 to 34 years	301	1
35 to 44 years	178	2
45 to 54 years	342	18
55 to 64 years	268	15
65 to 74 years	73	13
75 years and over	34	8
✓ Female:	3,198	112
Under 5 years	179	2
-		~

POVERTY STATUS IN THE PAST 12 MONTHS BY SEX BY AGE

Survey/Program:

American Community Survey Universe: Population for whom poverty status is determined Year: 2018 Estimates: 5-Year Table ID: B17001

Although the American Community Survey (ACS) produces population, demographic and housing unit estimates, it is the Census Bureau's Population Estimates Program that produces and disseminates the official estimates of the population for the nation, states, counties, cities, and towns and estimates of housing units for states and counties.

Source: U.S. Census Bureau, 2014-2018 American Community Survey 5-Year Estimates

Data are based on a sample and are subject to sampling variability. The degree of uncertainty for an estimate arising from sampling variability is represented through the use of a margin of error. The value shown here is the 90 percent margin of error. The margin of error can be interpreted roughly as providing a 90 percent probability that the interval defined by the estimate minus the margin of error and the estimate plus the margin of error (the lower and upper confidence bounds) contains the true value. In addition to sampling variability, the ACS estimates are subject to nonsampling error (for a discussion of nonsampling variability, see ACS Technical Documentation). The effect of nonsampling error is not represented in these tables.

While the 2014-2018 American Community Survey (ACS) data generally reflect the February 2013 Office of Management and Budget (OMB) definitions of metropolitan and micropolitan statistical areas; in certain instances the names, codes, and boundaries of the principal cities shown in ACS tables may differ from the OMB definitions due to differences in the effective dates of the geographic entities.

Estimates of urban and rural populations, housing units, and characteristics reflect boundaries of urban areas defined based on Census 2010 data. As a result, data for urban and rural areas from the ACS do not necessarily reflect the results of ongoing urbanization.

Explanation of Symbols:

An "**" entry in the margin of error column indicates that either no sample observations or too few sample observations were available to compute a standard error and thus the margin of error. A statistical test is not appropriate.

An "-" entry in the estimate column indicates that either no sample observations or too few sample observations were available to compute an estimate, or a ratio of medians cannot be calculated because one or both of the median estimates falls in the lowest interval or upper interval of an open-ended distribution, or the margin of error associated with a median was larger than the median itself.

An "-" following a median estimate means the median falls in the lowest interval of an open-ended distribution.

An "+" following a median estimate means the median falls in the upper interval of an open-ended distribution.

An "***" entry in the margin of error column indicates that the median falls in the lowest interval or upper interval of an open-ended distribution. A statistical test is not appropriate.

An "*****" entry in the margin of error column indicates that the estimate is controlled. A statistical test for sampling variability is not appropriate.

An "N" entry in the estimate and margin of error columns indicates that data for this geographic area cannot be displayed because the number of sample cases is too small.

An "(X)" means that the estimate is not applicable or not available.

Supporting documentation on code lists, subject definitions, data accuracy, and statistical testing can be found on the American Community Survey website in the Technical Documentation section.

Sample size and data quality measures (including coverage rates, allocation rates, and response rates) can be found on the American Community Survey website in the Methodology section.

Table: Minority and Low-income Data (US Census Bureau - 2018)		Percent Minority				Percent Low-Income						
		AC: Census Tract 9551, Knox County,	Total Population	White Alone	Minority Population	Total Population	White Alone	Minority Population	Total Population	Below Poverty Level	Total Population (Census	Below Poverty Level
	COC: Knox County	Indiana	(County)	(County)	(County)	(Census Tract)	(Census Tract)	(Census Tract)	(County)	(County)	Tract)	(Census Tract)
Percent Minority	7.2	1.4	37409	34727	2682	3050	3006	44	34977	6009	2983	203
125 percent of COC	9.0											
EJ Population of Concern		No										
Percent Low-Income	17.2	6.8										
125 percent of COC	21.5											
EJ Population of Concern		No										