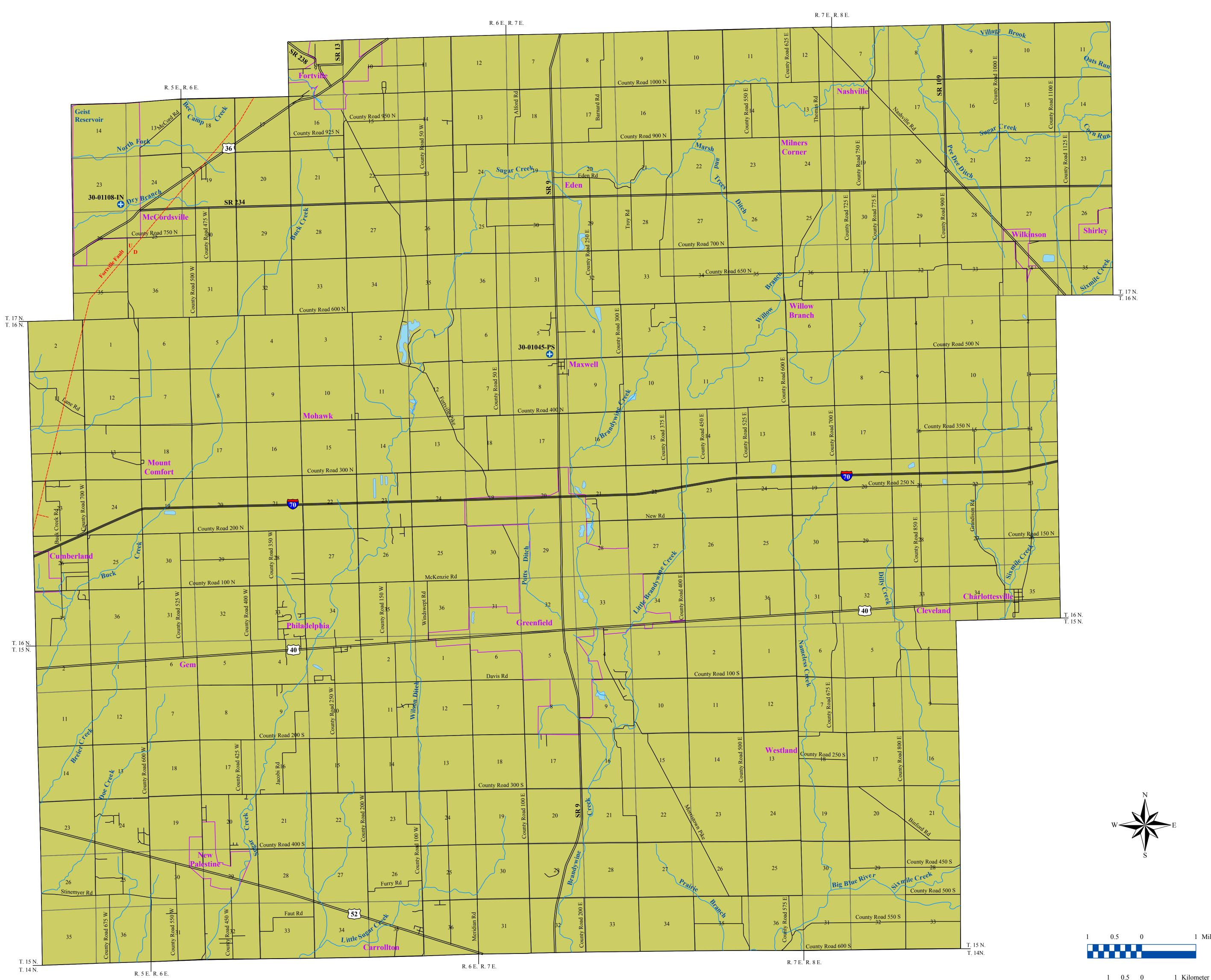
## BEDROCK AQUIFER SYSTEMS OF HANCOCK COUNTY, INDIANA



Map Use and Disclaimer Statement We request that the following agency be acknowledged in products derived from this map: Indiana Department of Natural Resources, Division of Water.

Map generated by Jennifer K. Mc Millan and Joseph L. Phillips

is intended for use only at the published scale.

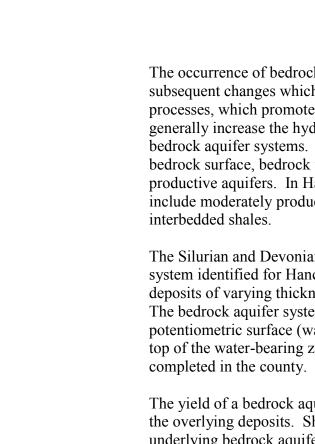
IDNR, Division of Water, Resource Assessment Section

Division of Water

This map was compiled by staff of the Indiana Department of Natural Resources, Division of Water using data believed to be reasonably accurate. However, a degree of error is inherent in all maps. This product is distributed "as is" without warranties of any kind, either expressed or implied. This map

This map was created from several existing shapefiles. Township and Range Lines of Indiana (line shapefile, 20020621), Land Survey Lines of Indiana (polygon shapefile, 20020621), County Boundaries of Indiana (polygon shapefile, 20020621) was from the Indiana Geological Survey and based on a 1:24,000 scale, except the Bedrock Geology of Indiana (polygon shapefile, 20020318), which was at a 1:500,000 scale. Draft road shapefiles, System1 and System2 (line shapefiles, 2003), were from the Indiana Department of Transportation and based on a 1:24,000 scale. Populated Areas in Indiana 2000 (polygon shapefile, 20021000) was from the U.S. Census Bureau and based on a 1:100,000 scale. Streams27 (line shapefile, 20000420) was from the Center for Advanced Applications in GIS at Purdue University. Managed Areas 96 (polygon shapefile, various dates) was from IDNR.









1 Mile

.....

**Bedrock Aquifer Systems of Hancock County, Indiana** 

The occurrence of bedrock aquifers depends on the original composition of the rocks and subsequent changes which influence the hydraulic properties. Post-depositional processes, which promote jointing, fracturing, and solution activity of exposed bedrock, generally increase the hydraulic conductivity (permeability) of the upper portion of bedrock aquifer systems. Because permeability in many places is greatest near the bedrock surface, bedrock units within the upper 100 feet are commonly the most productive aquifers. In Hancock County, rock types exposed at the bedrock surface include moderately productive limestones and dolomites with small amounts of

The Silurian and Devonian Carbonates Aquifer System is the only bedrock aquifer system identified for Hancock County. This system is overlain by unconsolidated deposits of varying thickness ranging from approximately 50 feet to greater than 300 feet. The bedrock aquifer system is under confined conditions. In other words, the potentiometric surface (water level) in most wells completed in bedrock rises above the top of the water-bearing zone. Bedrock wells represent only about 5% of all wells

The yield of a bedrock aquifer depends on its hydraulic characteristics and the nature of the overlying deposits. Shale and glacial till act as aquitards, restricting recharge to underlying bedrock aquifers. However, fracturing and/or jointing may occur in aquitards, which can increase recharge to the underlying aquifers. Hydraulic properties of the bedrock aquifers are highly variable.

Silurian and Devonian Carbonates Aquifer System

In Hancock County this aquifer system consists primarily of middle Devonian age carbonates of the Muscatatuck Group and underlying Silurian carbonates. However, along the eastern edge of the county in a buried pre-glacial valley and a few other isolated areas where rocks of the Muscatatuck Group have been removed by erosion the system is composed of only Silurian carbonates. Because individual units of the Silurian and Devonian systems are composed of similar carbonate rock types and cannot easily be distinguished on the basis of water well records, they are considered as a single waterbearing system. Total thickness of the Silurian and Devonian Carbonates Aquifer System in Hancock County generally ranges from 100 to 200 feet.

Wells penetrating this system have reported depths ranging from 57 to 390 feet, but are commonly 150 to 250 feet deep. The amount of rock penetrated in the Silurian and Devonian Carbonate Aquifer System typically ranges from 10 to 60 feet.

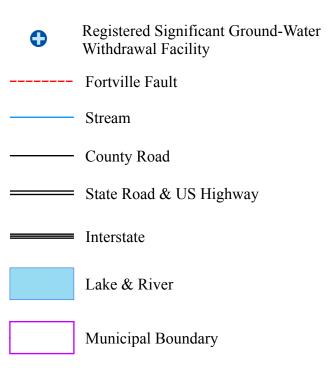
Water wells in the Silurian and Devonian Carbonates Aquifer System are generally capable of meeting the needs of domestic and some high-capacity users. In this county, most domestic well yields typically range from 10 to 30 gallons per minute (gpm). There are 2 registered significant water withdrawal facilities (2 wells) with reported yields of 80 and 100 gpm. However, this aquifer system is less productive along the eastern border due to thick unconsolidated deposits limiting recharge. In addition, a few dry holes have been reported just across the county line in Henry County. Static water levels typically range from 15 to 40 feet below land surface. A few flowing wells have been reported for this bedrock system in the county.

The quality of water in the Silurian and Devonian Carbonates Aquifer System in Hancock County is generally acceptable for domestic use. The susceptibility of bedrock aquifer systems to surface contamination is largely dependent on the type and thickness of the overlying sediments. This aquifer system is not very susceptible to contamination due to thick clay deposits over most of the county. However, the aquifer system is moderately susceptible in the Big Blue River valley where the unconsolidated materials are thin and clay aquitards are absent in some places.



Location Map

**EXPLANATION** 



by Glenn E. Grove Division of Water, Resource Assessment Section

November 2005