

Map generated by Scott H. Dean IDNR, Division of Water, Resource Assessment Section

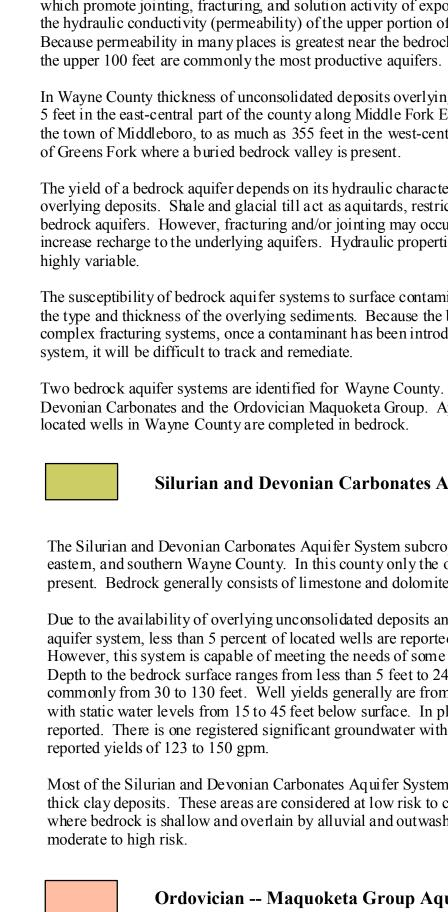
Division of Water



Map Use and Disclaimer Statement

We request that the following agency be acknowledged in products derived from this map: Indiana Department of Natural Resources, Division of Water.

This map was compiled by staff of the Indiana Department of Natural Resources, Division of Water using data believed to be reasonably accurate. However, a degree of error is inherent in all maps. This product is distributed "as is" without warranties of any kind, either expressed or implied. This map is intended for use only at the published scale.



In Wayne County, the Maquoketa Group is considered a limited groundwater resource. Large diameter bucket wells are often used where overlying unconsolidated sands and gravels are limited and bedrock is shallow. Depth to the bedrock surface ranges from 4 to 290 feet but is typically 25 to 140 feet. Total well depths are commonly 50 to 165 feet. The amount of penetration into the Maquoketa Group is generally from 8 to 70 feet. Well yields are commonly 2 to 9 gpm with static water levels from 20 to 55 feet below surface. Also, significant drawdowns and dry holes are reported in this system. Most of the Maquoketa Group Aquifer System in Wayne County is overlain by thick clay

considered at high risk to contamination.



This map was created from several existing shapefiles. Township and Range Lines of Indiana (line shapefile, 20020621), Land Survey Lines of Indiana (polygon shapefile, 20020621), and County Boundaries of Indiana (polygon shapefile, 20050621) were all from the Indiana Geological Survey and based on a 1:24,000 scale, except the Bedrock Geology of Southwestern Indiana (polygon shapefile, 20001124), which was at a 1:500,000 scale. System1 and System2 were from the Indiana Department of Transportation (line shapefile, 2003) and based on a 1:24,000 scale. Managed Areas96 (polygon shapefile, various dates) was from IDNR. City Areas in Southwestern Indiana (polygon shapefile, 1999) was from ESRI and based on a 1:100,000 scale. Streams27 (line shapefile, 20000420) was from the Center for Advanced Applications in GIS at Purdue University.

The occurrence of bedrock aquifers depends on the original composition of the rocks and subsequent changes which influence the hydraulic properties. Post-depositional processes, which promote jointing, fracturing, and solution activity of exposed bedrock, generally increase the hydraulic conductivity (permeability) of the upper portion of bedrock aquifer systems. Because permeability in many places is greatest near the bedrock surface, bedrock units within

In Wayne County thickness of unconsolidated deposits overlying bedrock ranges from less than 5 feet in the east-central part of the county along Middle Fork East Fork Whitewater River near the town of Middleboro, to as much as 355 feet in the west-central part of the county southwest

The yield of a bedrock aquifer depends on its hydraulic characteristics and the nature of the overlying deposits. Shale and glacial till act as aquitards, restricting recharge to underlying bedrock aquifers. However, fracturing and/or jointing may occur in aquitards, which can increase recharge to the underlying aquifers. Hydraulic properties of the bedrock aquifers are

The susceptibility of bedrock aquifer systems to surface contamination is largely dependent on the type and thickness of the overlying sediments. Because the bedrock aquifer systems have complex fracturing systems, once a contaminant has been introduced into a bedrock aquifer

Two bedrock aquifer systems are identified for Wayne County. They are the Silurian and Devonian Carbonates and the Ordovician Maquoketa Group. Approximately 19 percent of all

Silurian and Devonian Carbonates Aquifer System

The Silurian and Devonian Carbonates Aquifer System subcrops along portions of northern, eastern, and southern Wayne County. In this county only the older Silurian age carbonates are present. Bedrock generally consists of limestone and dolomite with some shale.


Due to the availability of overlying unconsolidated deposits and the limited extent of the bedrock aquifer system, less than 5 percent of located wells are reported in this system in Wayne County. However, this system is capable of meeting the needs of some domestic and high-capacity users. Depth to the bedrock surface ranges from less than 5 feet to 240 feet. Total well depths are commonly from 30 to 130 feet. Well yields generally are from 1 to 12 gallons per minute (gpm) with static water levels from 15 to 45 feet below surface. In places, dry holes have been reported. There is one registered significant groundwater withdrawal facility (3 wells) with

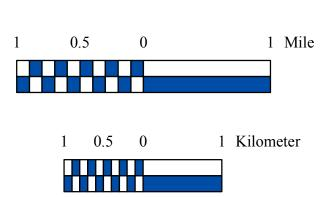
Most of the Silurian and Devonian Carbonates Aquifer System in Wavne County is overlain by thick clay deposits. These areas are considered at low risk to contamination. However, areas where bedrock is shallow and overlain by alluvial and outwash deposits are considered at

Ordovician -- Maquoketa Group Aquifer System

The outcrop/subcrop area of the Maquoketa Group includes most of Wayne County. The Maguoketa Group consists of the Kope, the Dillsboro, and the Whitewater Formations. However, in Wayne County, only the Dillsboro and Whitewater Formations are present. This bedrock aquifer system includes mostly shale with some interbedded limestone units.

deposits. These areas are considered at low risk to contamination. However, in some places clay deposits are thin and/or sands and gravels directly overlie the bedrock surface. These areas are





EXPLANATION

Registered Significant Ground-Water Withdrawal Facility Stream County Road State Road & US Highway Interstate



Municipal Boundary State Managed Property

Lake & River

Bedrock Aquifer Systems of Wayne County, Indiana

Randal D. Maier

Division of Water, Resource Assessment Section

July, 2011