

State of Indiana

Department of Natural Resources Division of Oil and Gas





Monthly Report 3/31/2019

DEPARTMENT OF NATURAL RESOURCES DIVISION OF OIL AND GAS

Russell Retherford, Director

INDIANAPOLIS CENTRAL OFFICE: (317) 232-4055 FAX (317) 232-1550 402 W. Washington St., Rm. 293 Indianapolis, IN 46204

Compliance and Enforcement

Assistant Director: Jim AmRhein
Orphan Well Manager Brian Royer
Inspector: John White

Underground Injection, Permitting, and Technical Service

Assistant Director: Beth Hernly

Petroleum Geologists: Greg Schrader

Alicia Rosales Codi Weiler

Office and Records

Manager: Jamie Adams
Administrative Assistant: Christy Cook
Clerical Assistants: Janet Smock

Michaela Denman

EVANSVILLE FIELD OFFICE: (812) 853-8640 FAX (812) 853-8648

8215 Pollack Ave.

Evansville, IN 47715

Field Services

Field Supervisor: Kevin York

Inspectors: Tim Higginbottom

Doug Kearby Rick Tenison Jon Limbach Glenn Bohlen


Ian Doss

Damian Schmelz

Randy Rich

ACTIVITY BY COUNTY

Well Completions by Type




Permits issued in Pools

Gibson	county	3	
Knox	county	1	
Posey	county	33	

Permits issued as Wildcats

Production During 2019								
Month	Oil (BBLS)	Gas (MCF)						
January	139,252.00	582,261.00						
February	120,174.00	330,974.00						
March	139,291.00	381,457.00						
April	0.00	0.00						
May	0.00	0.00						
June	0.00	0.00						
July	0.00	0.00						
August	0.00	0.00						
September	0.00	0.00						
October	0.00	0.00						
November	0.00	0.00						
December	0.00	0.00						
Year to Dat	398,717.00	1,294,692.00						

Production figures are reported to the division by the Indiana Department of Revenue and reflect the most current information available. Adjustments may be made at any time for figures previously reported.



Permits Issued

From 3/1/2019 To 3/31/2019

Nichols Operating, LLC 8157 S 100 W Fort Branch IN 47648-(812) 753-3600 was issued a(n) Oil permit on 3/14/2019. The # 2-13 NW Owensville Unit permit no. Section 13 T 2 S , R 12 W 55758 is located in Gibson County, 350 S 280 E NE SW .surface elevation 389 feet. This Vertical New well, located in the Owensville North Consolidate pool is permitted to the Salem feet. at an estimated depth of 2950

Campbell Energy LLC 1327 County Rd. 800 N. 62821-(618) 382-3939 Carmi Ш was issued a(n) Oil permit on 3/29/2019. The # 16 Ribeyre permit no. 55762 is located in Posey Section 17 T 5 S , R 14 W 330 N 27 E NE NW County, surface elevation 365 feet. This Vertical New well, located in the Griffin Consolidated pool is permitted to the Fort Payne at an estimated depth of 4200 feet.

62821-Campbell Energy LLC 1327 County Rd. 800 N. Carmi Ш (618) 382-3939 permit on 3/29/2019. The # 18 was issued a(n) Oil Ribeyre permit no. T 5 S , R 14 W 55763 is located in Posey Section 8 389 N 441 W NW SE County, surface elevation 361 feet. This Vertical New well, located in the Griffin Consolidated pool is permitted to the Fort Payne at an estimated depth of feet.

Campbell Energy LLC 1327 County Rd. 800 N. Carmi 62821-(618) 382-3939 was issued a(n) Oil permit on 3/29/2019. The # 19 Ribeyre permit no. T5 S, R14 W 55764 is located in Posey County, Section 8 325 S 330 W NW SE surface elevation 369 feet. This Vertical well, located in the Griffin Consolidated New pool is permitted to the Fort Payne at an estimated depth of 4200 feet.

Campbell Energy LLC 1327 County Rd. 800 N. 62821-(618) 382-3939 Carmi was issued a(n) Oil permit on 3/29/2019. The # 20 Ribeyre permit no. T 5 S , R 14 W SW SE 55765 is located in Posey County, Section 8 374 N 330 W .surface elevation 366 feet. This Vertical New well, located in the Griffin Consolidated pool is permitted to the Fort Payne at an estimated depth of 4200 feet.

Carmi Campbell Energy LLC 1327 County Rd. 800 N. Ш 62821-(618) 382-3939 permit on 3/29/2019. The # 21 was issued a(n) Oil Ribevre permit no. SW SE 55766 is located in Posey County. Section 8 T5 S. R14 W 329 S 330 W .surface elevation 366 feet. This Vertical New well, located in the Griffin Consolidated pool is permitted to the Fort Payne at an estimated depth of 4200 feet.

Campbell Energy LLC 1327 County Rd. 800 N. 62821-(618) 382-3939 Carmi IL was issued a(n) Oil permit on 3/29/2019. The # 24 permit no. Ribeyre 55767 is located in Posey County, Section 8 T 5 S , R 14 W 0 N 0 E NW SW SE surface elevation 366 feet. This Vertical New well, located in the Griffin Consolidated pool is permitted to the Fort Payne at an estimated depth of 4200 feet.

Campbell Energy LLC 1327 County Rd. 800 N. Carmi IL 62821-(618) 382-3939 permit on 3/29/2019. The # 25 permit no. was issued a(n) Oil Ribeyre 55768 is located in Posey Section 8 T5 S, R14 W NW SW SE County, 0 S 0 E surface elevation 363 feet. This Vertical New well, located in the Griffin Consolidated pool is permitted to the Fort Payne feet. at an estimated depth of 4200

Campbell Energy LLC 1327 County Rd. 800 N. Carmi 62821-(618) 382-3939 was issued a(n) Oil permit on 3/29/2019. The # 26 Ribeyre permit no. 55769 is located in Posey County, Section 8 T 5 S , R 14 W 9 S 0 E SW SW SF surface elevation 362 feet. This Vertical New well, located in the Griffin Consolidated pool is permitted to the Fort Payne at an estimated depth of 4200 feet.

Campbell Energy LLC 1327 County Rd. 800 N. Carmi IL 62821-(618) 382-3939 was issued a(n) Oil permit on 3/29/2019. The # 34 Ribeyre permit no. 55770 is located in Posev County. Section 8 T 5 S , R 14 W 387 N 0 F NF SF ,surface elevation 366 feet. This Vertical New well, located in the Griffin Consolidated pool is permitted to the Fort Payne at an estimated depth of 4200 feet.

62821-(618) 382-3939 Campbell Energy LLC 1327 County Rd. 800 N. Carmi IL was issued a(n) Oil permit on 3/29/2019. The #35 Ribeyre permit no. 55771 is located in Posev Section 8 T5 S. R14 W 329 S NE SE County. 0 W ,surface elevation 367 feet. This Vertical well, located in the Griffin Consolidated New pool is permitted to the Fort Payne at an estimated depth of 4200 feet.

Carmi Campbell Energy LLC 1327 County Rd. 800 N. Ш 62821-(618) 382-3939 was issued a(n) Oil permit on 3/29/2019. The #39 Rievre permit no. SW SW 55772 is located in Posev County. Section 9 T 5 S . R 14 W 333 S 177 W .surface elevation 365 feet. This Vertical New well, located in the Griffin Consolidated pool is permitted to the Fort Payne at an estimated depth of 4200 feet.

Campbell Energy LLC 1327 County Rd. 800 N. 62821-(618) 382-3939 Carmi Ш was issued a(n) Oil permit on 3/29/2019. The # 41 permit no. Ribeyre SW SW 55773 is located in Posey County, Section 9 T 5 S , R 14 W 331 N 96 W surface elevation 367 feet. This Vertical New well, located in the Griffin Consolidated pool is permitted to the Fort Payne at an estimated depth of 4200 feet.

Campbell Energy LLC 1327 County Rd. 800 N. Carmi IL 62821-(618) 382-3939 permit on 3/29/2019. The # 43 permit no. was issued a(n) Oil Ribeyre 55774 is located in Posey Section 9 T5 S, R14 W SE NW SW County, 0 N 0 W surface elevation well, located in the Griffin Consolidated 366 feet. This Vertical New pool is permitted to the Fort Payne feet. at an estimated depth of 4200

Campbell Energy LLC 1327 County Rd. 800 N. Carmi 62821-(618) 382-3939 was issued a(n) Oil permit on 3/29/2019. The # 44 Ribeyre permit no. 55775 is located in Posey County, Section 9 T5 S , R14 W 0 S 680 W NW SW surface elevation 365 feet. This Vertical New well, located in the Griffin Consolidated pool is permitted to the Fort Payne at an estimated depth of 4200 feet.

62821-Campbell Energy LLC 1327 County Rd. 800 N. Carmi IL (618) 382-3939 was issued a(n) Oil permit on 3/29/2019. The # 47 Ribeyre permit no. 55776 is located in Posev County. Section 9 T 5 S , R 14 W 63 S 330 F SW NW ,surface elevation 368 feet. This Vertical New well, located in the Griffin Consolidated pool is permitted to the Fort Payne at an estimated depth of 4200 feet.

62821-(618) 382-3939 Campbell Energy LLC 1327 County Rd. 800 N. Carmi ш was issued a(n) Oil permit on 3/29/2019. The # 48 Ribeyre permit no. 55777 is located in Posev Section 9 T5 S. R14 W 332 S 330 E NE NW SW County. ,surface elevation 368 feet. This Vertical well, located in the Griffin Consolidated New pool is permitted to the Fort Payne at an estimated depth of 4200 feet.

Campbell Energy LLC 1327 County Rd. 800 N. Ш 62821-(618) 382-3939 Carmi permit on 3/29/2019. The # 49 was issued a(n) Oil Ribevre permit no. NW SW 55778 is located in Posey County. Section 9 T5 S. R14 W 268 S 330 E ,surface elevation 368 feet. This Vertical New well, located in the Griffin Consolidated pool is permitted to the Fort Payne at an estimated depth of 4200 feet.

Campbell Energy LLC 1327 County Rd. 800 N. 62821-(618) 382-3939 Carmi Ш was issued a(n) Oil permit on 3/29/2019. The # 68 permit no. Ribeyre 55779 is located in Posey County, Section 3 T 5 S , R 14 W 330 N 400 W NE SW surface elevation 371 feet. This Vertical New well, located in the Griffin Consolidated pool is permitted to the Fort Payne at an estimated depth of 4200 feet.

Campbell Energy LLC 1327 County Rd. 800 N. Carmi IL 62821-(618) 382-3939 permit on 3/29/2019. The #69 permit no. was issued a(n) Oil Ribeyre 55780 is located in Posey Section 3 T5 S, R14 W 341 S SE NE SW County, 362 W surface elevation 364 feet. This Vertical New well, located in the Griffin Consolidated pool is permitted to the Fort Payne feet. at an estimated depth of 4200

Campbell Energy LLC 1327 County Rd. 800 N. Carmi 62821-(618) 382-3939 was issued a(n) Oil permit on 3/29/2019. The # 70 Ribeyre permit no. 55781 is located in Posey County, Section 3 T 5 S , R 14 W 344 N 330 W NE SE SW surface elevation 367 feet. This Vertical New well, located in the Griffin Consolidated pool is permitted to the Fort Payne at an estimated depth of 4200 feet.

Campbell Energy LLC 1327 County Rd. 800 N. Carmi IL 62821-(618) 382-3939 was issued a(n) Oil permit on 3/29/2019. The #71 Ribeyre permit no. 55782 is located in Posev County. Section 3 T 5 S , R 14 W 309 S 330 W SF SW ,surface elevation 367 feet. This Vertical New well, located in the Griffin Consolidated pool is permitted to the Fort Payne at an estimated depth of 4200 feet.

62821-(618) 382-3939 Campbell Energy LLC 1327 County Rd. 800 N. Carmi ш was issued a(n) Oil permit on 3/29/2019. The #72 Ribeyre permit no. 55783 is located in Posev Section 10 T 5 S . R 14 W 337 N 330 W NE NW County. ,surface elevation 367 feet. This Vertical well, located in the Griffin Consolidated New pool is permitted to the Fort Payne at an estimated depth of 4200 feet.

Campbell Energy LLC 1327 County Rd. 800 N. Ш 62821-(618) 382-3939 Carmi permit on 3/29/2019. The #73 was issued a(n) Oil Ribevre permit no. NE NW 55784 is located in Posev County. Section 10 T 5 S . R 14 W 330 S 330 W ,surface elevation 367 feet. This Vertical New well, located in the Griffin Consolidated pool is permitted to the Fort Payne at an estimated depth of 4200 feet. Campbell Energy LLC 1327 County Rd. 800 N. 62821-(618) 382-3939 Carmi IL was issued a(n) Oil permit on 3/29/2019. The #74 permit no. Ribeyre 55785 is located in Posey County, Section 3 T 5 S , R 14 W 0 S 23 E NE SW surface elevation 368 feet. This Vertical New well, located in the Griffin Consolidated pool is permitted to the Fort Payne at an estimated depth of 4200 feet. Campbell Energy LLC 1327 County Rd. 800 N. Carmi IL 62821-(618) 382-3939 permit on 3/29/2019. The #75 permit no. was issued a(n) Oil Ribeyre 55786 is located in Posey Section 3 T5 S, R14 W SE NE SW County, 0 S 0 E surface elevation 368 feet. This Vertical New well, located in the Griffin Consolidated pool is permitted to the Fort Payne feet. at an estimated depth of 4200 Campbell Energy LLC 1327 County Rd. 800 N. Carmi 62821-(618) 382-3939 was issued a(n) Oil permit on 3/29/2019. The # 76 Ribeyre permit no. 55787 is located in Posey County, Section 3 T5 S, R14 W 0 S 5 E NE SE SW surface elevation 367 feet. This Vertical New well, located in the Griffin Consolidated pool is permitted to the Fort Payne at an estimated depth of 4200 feet. 62821-Campbell Energy LLC 1327 County Rd. 800 N. Carmi IL (618) 382-3939 was issued a(n) Oil permit on 3/29/2019. The #77 Ribeyre permit no. 55788 is located in Posev County. Section 3 T 5 S , R 14 W 0 S 0 F SF SW ,surface elevation 365 feet. This Vertical New well, located in the Griffin Consolidated pool is permitted to the Fort Payne at an estimated depth of 4200 feet. 62821-(618) 382-3939 Campbell Energy LLC 1327 County Rd. 800 N. Carmi IL was issued a(n) Oil permit on 3/29/2019. The #78 Ribeyre permit no. 55789 is located in Posev Section 3 T5 S. R14 W 28 N 0 E NE NW County.

New

4200

feet.

at an estimated depth of

,surface elevation

pool is permitted to the Fort Payne

364 feet. This Vertical

well, located in the Griffin Consolidated

Campbell Energy LLC 1327 County Rd. 800 N. Ш 62821-(618) 382-3939 Carmi permit on 3/29/2019. The #79 was issued a(n) Oil Ribevre permit no. SW NE 55790 is located in Posev County. Section 3 T 5 S . R 14 W 589 N 348 W .surface elevation 372 feet. This Vertical New well, located in the Griffin Consolidated pool is permitted to the Fort Payne at an estimated depth of 4200 feet.

Campbell Energy LLC 1327 County Rd. 800 N. 62821-(618) 382-3939 Carmi Ш permit on 3/29/2019. The # 80 permit no. was issued a(n) Oil Ribeyre 55791 is located in Posey County, Section 3 T 5 S , R 14 W 452 S 423 W SW NE 371 feet. This Vertical surface elevation New well, located in the Griffin Consolidated pool is permitted to the Fort Payne at an estimated depth of 4200 feet.

Campbell Energy LLC 1327 County Rd. 800 N. Carmi IL 62821-(618) 382-3939 permit on 3/29/2019. The #81 was issued a(n) Oil Ribeyre permit no. Section 3 S , R 14 W SW NE 55792 is located in Posey County, T 5 32 S 330 W .surface elevation 369 feet. This Vertical New well, located in the Griffin Consolidated pool is permitted to the Fort Payne at an estimated depth of 4200 feet.

Campbell Energy LLC 1327 County Rd. 800 N. Carmi 62821-(618) 382-3939 was issued a(n) Oil permit on 3/29/2019 . The # 84 Ribeyre permit no. 55793 is located in Posey County, Section 3 T5 S , R14 W 624 N 0 W NE SW NE surface elevation 371 feet. This Vertical New well, located in the Griffin Consolidated pool is permitted to the Fort Payne at an estimated depth of 4200 feet.

8700 Crownhill Blvd Ste 804 Siskiyou Energy LLC San Antonio, TX 78209-(210) 332-5073 was issued a(n) Saltwater Disposal permit on 3/1/2019 . The # 2 Small-Clark Unit permit no. 330 NE 55317 is located in Knox County. Donation 167 T 2 N . R 9 W 1650 SE ,surface elevation 436 feet. This Vertical Conversion well, located in the Monroe City Consolidated pool is permitted to the Cypress at an estimated depth of 1370 feet.

4480 Mt Hope Road Suite B 49690-Ally Exploration LLC Williamsburg, М (231) 929-7171 was issued a(n) Saltwater Disposal permit on 3/18/2019. The # 15-23S LC permit no. 44327 is located in Gibson Section 23 T 2 S . R 9 W 330 E NE SW SE County. 330 S ,surface elevation 446 feet. This Vertical Conversion well, located in the Francisco North Consolidated pool is permitted to the Cypress at an estimated depth of 1512 feet. Bethel at an estimated depth of 1580 feet. Aux Vases at an estimated depth of 1647 feet. Ste. Genevieve at an estimated depth of 1792 feet.

Countrymark Energy Resources, LLC 7116 Eagle Crest Blvd., Suite C (812) 759-9440 Evansville IN 47715-3/6/2019 . The #3 was issued a(n) Oil permit on Oeth Ferdinand permit no. 55468 is located in Posey County, Section 36 T 6 S , R 14 W 346 S 217 E SE NW SE ,surface elevation 418 feet. This Vertical Renewal well, located in the Mt. Vernon Consolidated pool is permitted to the Mansfield at an estimated depth of 1700 feet.

Nichols Operating, LLC 8157 S 100 W Fort Branch IN 47648-(812) 753-3600 was issued a(n) Enhanced Recovery permit on 3/29/2019. The #4 John Braselton etal permit no. Section 13 T 2 S , R 12 W SW SW 36189 is located in Gibson County, 330 N 330 W well, located in the Owensville North Consolidate ,surface elevation 389 feet. This Vertical Conversion pool is permitted to the Salem at an estimated depth of 2876 feet.



Wells Completed


From 3/1/2019 To 3/31/2019

Sunrise Production Inc 3693 W. Oregon Church Road Terre Haute IN 47802has reported completion of the Bowling Green West Community U permit number 55715. This Oil # SPD 7 well, completed on 3/26/2019 in Clay Section 23 Т 11 N , R 6 W 360 feet from the S and 300 feet from the E was drilled to a total depth of 1326 se sw nw

Jack W. Racer 5900 S. County Road 575 E. IN 47383-9602 has reported completion of the Selma # 2 permit number 55469. This Oil well, completed on Conner 3/18/2018 20 N , R 11 E 174 feet from the N 256 feet from the E in Delaware county. Section 10 T and nw se was drilled to a total depth of 952

Siskiyou Energy LLC 8700 Crownhill Blvd Ste 804 San Antonio, TX 78209has reported completion of the # 1 Matick/Butch Cassidy permit number 55411. This Oil well, completed on 3/26/2018 330 feet from the N in Knox Section 29 Т 2 N , R 8 W and 332 feet from the W county, sw ne was drilled to a total depth of 2986

To obtain additional completion details please contact the division by phone at 317-232-4055 via E-mail at dogmail@dnr.state.in.us or via regular mail at 402 W. Washington St., Rm. 293, Indianapolis, IN 46204.



Wells Plugged- Sorted By Date

From 3/1/2019 To 3/31/2019

Permi	Operator Name		Well Number and Name	F	ΓWP	J	RGE	Land Gri	Plugged
19118		2	Crawford, Vaughn E.	2	s	11	W	Section 17	3/6/2019
36591	Francis L. Beard	1	Wiley, Horace	2	S	11	W	Section 8	3/19/2019
138735		Unkno	Underwood	18	N	6	E	Section 29	3/20/2019
36167	Citizens Gas & Coke Utility	1	G. & P. Powell	8	N	7	W	Section 35	3/27/2019
6384	Pioneer Oil Co., Inc.	3	Corilla Thompson	9	N	10	W	Section 5	3/27/2019